#### +NOTICE!!

These documents have been scanned!

Do not place un-scanned documents beneath this notice!

Do not remove this notice from this file!

GPO Jacket No. 560-102 Print Order 61540 Rise Business Services, LLC Job=AZ15 9/11/2019



Box Number= AZ15231



Claim Begin-End: AMC445157-AMC445330

1 Initial Receipt



#### **United States Department of the Interior Bureau of Land Management**

Receipt

DIV OF LANDS, MINRLS & ENERGY ONE N CENTRAL AVE PHOENIX, AZ 85004 -4427 Phone: 602-417-9200

No:

3920296

Transaction #: 4029789 **Date of Transaction:** 08/03/2017

**CUSTOMER:** 

PHOENIX CEMENT CO

PO BOX 428

CLARKDALE, AZ 86324-0428 US



LINE #	QTY	DESCRIPTION	REMARKS	UNIT PRICE	TOTAL
		LOCATABLE MINERALS / MINING CLAIMS-			
		NEW,UNADJUD, ONE OR MORE AUTH NOS /			
		NEW MINING CLAIM PROCESSING FEE			
		CASES: AMC445157/\$20.00, AMC445158/\$20.00,			
= 1		AMC445159/\$20.00, AMC445160/\$20.00,			
	· ·	AMC445161/\$20.00, AMC445162/\$20.00,			2
		AMC445163/\$20.00, AMC445164/\$20.00,			
		AMC445165/\$20.00, AMC445166/\$20.00,		38	
		AMC445167/\$20.00, AMC445168/\$20.00,			
		AMC445169/\$20.00, AMC445170/\$20.00,			
	` `	AMC445171/\$20.00, AMC445172/\$20.00,			3000
		AMC445173/\$20.00, AMC445174/\$20.00,			
	-	AMC445175/\$20.00, AMC445176/\$20.00,			
		AMC445177/\$20.00, AMC445178/\$20.00,			18 18
	- *	AMC445179/\$20.00, AMC445180/\$20.00,			
		AMC445181/\$20.00, AMC445182/\$20.00,			
		AMC445183/\$20.00, AMC445184/\$20.00,			
	= =	AMC445185/\$20.00, AMC445186/\$20.00,			
		AMC445187/\$20.00, AMC445188/\$20.00,		*	
		AMC445189/\$20.00, AMC445190/\$20.00,	1,- 1,- 1,- 1		
		AMC445191/\$20.00, AMC445192/\$20.00,			2
		AMC445193/\$20.00, AMC445194/\$20.00,			
		AMC445195/\$20.00, AMC445196/\$20.00,		1 =	
		AMC445197/\$20.00, AMC445198/\$20.00,			
		AMC445199/\$20.00, AMC445200/\$20.00,			
		AMC445201/\$20.00, AMC445202/\$20.00,			
		AMC445203/\$20.00, AMC445204/\$20.00,			
	-	AMC445205/\$20.00, AMC445206/\$20.00,			
		AMC445207/\$20.00, AMC445208/\$20.00,			
		AMC445209/\$20.00, AMC445210/\$20.00,			
		AMC445211/\$20.00, AMC445212/\$20.00,			

1 .	11		п	ti	u d
		AMC445213/\$20.00, AMC445214/\$20.00,			l
		AMC445215/\$20.00, AMC445216/\$20.00,			
	*	AMC445217/\$20.00, AMC445218/\$20.00,			
		AMC445219/\$20.00, AMC445220/\$20.00,			
		AMC445221/\$20.00, AMC445222/\$20.00,			.
		AMC445223/\$20.00, AMC445224/\$20.00,			
-		AMC445225/\$20.00, AMC445226/\$20.00,			
		AMC445227/\$20.00, AMC445228/\$20.00,	·		
		AMC445229/\$20.00, AMC445230/\$20.00,			
		AMC445231/\$20.00, AMC445232/\$20.00,			
		AMC445233/\$20.00, AMC445234/\$20.00,	<u> </u>		
		AMC445235/\$20.00, AMC445236/\$20.00,			
		AMC445237/\$20.00, AMC445238/\$20.00,			
		AMC445239/\$20.00, AMC445240/\$20.00,			
		AMC445241/\$20.00, AMC445242/\$20.00,			]
		AMC445243/\$20.00, AMC445244/\$20.00,			·
		AMC445245/\$20.00, AMC445246/\$20.00,			<u> </u>
		AMC445247/\$20.00, AMC445248/\$20.00,			
		AMC445249/\$20.00, AMC445250/\$20.00,			
		AMC445251/\$20.00, AMC445252/\$20.00,		!	l ii
		AMC445253/\$20.00, AMC445254/\$20.00,			
		AMC445255/\$20.00, AMC445256/\$20.00,			
		AMC445257/\$20.00, AMC445258/\$20.00,			
		AMC445259/\$20.00, AMC445260/\$20.00,	!		
1	174.00	AMC445261/\$20.00, AMC445262/\$20.00,		- n/a -	3480.00
1	174.00	AMC445263/\$20.00, AMC445264/\$20.00,		- 11/a -	3480.00
		AMC445265/\$20.00, AMC445266/\$20.00,			
		AMC445267/\$20.00, AMC445268/\$20.00,			
		AMC445269/\$20.00, AMC445270/\$20.00,			.
		AMC445271/\$20.00, AMC445272/\$20.00,			
		AMC445273/\$20.00, AMC445274/\$20.00,		ll i	
		AMC445275/\$20.00, AMC445276/\$20.00,			
		AMC445277/\$20.00, AMC445278/\$20.00,		,	
		AMC445279/\$20.00, AMC445280/\$20.00,			
		AMC445281/\$20.00, AMC445282/\$20.00,			
		AMC445283/\$20.00, AMC445284/\$20.00,			
		AMC445285/\$20.00, AMC445286/\$20.00, AMC445287/\$20.00, AMC445288/\$20.00,			
		AMC445289/\$20.00, AMC445290/\$20.00, AMC445290/\$20.00,			
		AMC445291/\$20.00, AMC445290/\$20.00, AMC445292/\$20.00,			[
		AMC445293/\$20.00, AMC445294/\$20.00, AMC445294/\$20.00,			
		AMC445295/\$20.00, AMC445296/\$20.00, AMC445296/\$20.00,		1	
		AMC445297/\$20.00, AMC445298/\$20.00,			
		AMC445299/\$20.00, AMC445298/\$20.00, AMC445300/\$20.00,			
		AMC445301/\$20.00, AMC445300/\$20.00, AMC445302/\$20.00,			
		AMC445303/\$20.00, AMC445304/\$20.00,			
		AMC445305/\$20.00, AMC445306/\$20.00,			]
		AMC445307/\$20.00, AMC445308/\$20.00,			
		AMC445309/\$20.00, AMC445310/\$20.00,			
		AMC445311/\$20.00, AMC445312/\$20.00,			
		, <del>.</del> ,	II		

	AMC445313/\$20.00, AMC445314/\$20.00, AMC445315/\$20.00, AMC445316/\$20.00, AMC445317/\$20.00, AMC445318/\$20.00, AMC445319/\$20.00, AMC445320/\$20.00, AMC445321/\$20.00, AMC445322/\$20.00, AMC445323/\$20.00, AMC445324/\$20.00, AMC445325/\$20.00, AMC445326/\$20.00, AMC445327/\$20.00, AMC445328/\$20.00, AMC445329/\$20.00, AMC445330/\$20.00		
2	LOCATABLE MINERALS / MINING CLAIMS-NEW, UNADJUD, ONE OR MORE AUTH NOS / NEW MINING CLAIMS LOCATION FEE CASES: AMC445157/\$37.00, AMC445158/\$37.00, AMC445169/\$37.00, AMC445163/\$37.00, AMC445162/\$37.00, AMC445163/\$37.00, AMC445166/\$37.00, AMC445166/\$37.00, AMC445166/\$37.00, AMC445166/\$37.00, AMC445166/\$37.00, AMC445166/\$37.00, AMC445169/\$37.00, AMC445170/\$37.00, AMC445179/\$37.00, AMC445172/\$37.00, AMC445173/\$37.00, AMC445172/\$37.00, AMC445173/\$37.00, AMC445174/\$37.00, AMC445173/\$37.00, AMC445176/\$37.00, AMC445178/\$37.00, AMC445178/\$37.00, AMC445180/\$37.00, AMC445187/\$37.00, AMC445180/\$37.00, AMC4451818/\$37.00, AMC445188/\$37.00, AMC445188/\$37.00, AMC445188/\$37.00, AMC445188/\$37.00, AMC445189/\$37.00, AMC445190/\$37.00, AMC445191/\$37.00, AMC445190/\$37.00, AMC445193/\$37.00, AMC445196/\$37.00, AMC445195/\$37.00, AMC445196/\$37.00, AMC445197/\$37.00, AMC445196/\$37.00, AMC445197/\$37.00, AMC445197/\$37.00, AMC445196/\$37.00, AMC445197/\$37.00, AMC445196/\$37.00, AMC445197/\$37.00, AMC445197/\$37.00, AMC445197/\$37.00, AMC445197/\$37.00, AMC445197/\$37.00, AMC445197/\$37.00, AMC445197/\$37.00, AMC445207/\$37.00, AMC445207/\$37.00, AMC445207/\$37.00, AMC445207/\$37.00, AMC445207/\$37.00, AMC445218/\$37.00, AMC445217/\$37.00, AMC445218/\$37.00, AMC445217/\$37.00, AMC445218/\$37.00, AMC445217/\$37.00, AMC445218/\$37.00, AMC445217/\$37.00, AMC445218/\$37.00, AMC445217/\$37.00, AMC445218/\$37.00, AMC445218/\$37.00, AMC445218/\$37.00, AMC445218/\$37.00, AMC445218/\$37.00, AMC445218/\$37.00, AMC445218/\$37.00, AMC445221/\$37.00, AMC445221		

AMC445233/\$37.00, AMC445234/\$37.00, AMC445235/\$37.00, AMC445236/\$37.00, AMC445239/\$37.00, AMC445239/\$37.00, AMC445242/\$37.00, AMC445241/\$37.00, AMC445242/\$37.00, AMC445243/\$37.00, AMC445243/\$37.00, AMC445243/\$37.00, AMC445245/\$37.00, AMC445246/\$37.00, AMC445245/\$37.00, AMC445246/\$37.00, AMC445249/\$37.00, AMC445248/\$37.00, AMC445250/\$37.00, AMC445251/\$37.00, AMC445250/\$37.00, AMC445251/\$37.00, AMC445252/\$37.00, AMC445255/\$37.00, AMC445255/\$37.00, AMC445255/\$37.00, AMC445256/\$37.00, AMC445257/\$37.00, AMC445258/\$37.00, AMC445259/\$37.00, AMC445263/\$37.00, AMC445263/\$37.00, AMC445263/\$37.00, AMC445263/\$37.00, AMC445263/\$37.00, AMC445263/\$37.00, AMC445263/\$37.00, AMC445263/\$37.00, AMC445263/\$37.00, AMC445269/\$37.00, AMC445269/\$37.00, AMC445271/\$37.00, AMC445271/\$37.00, AMC445271/\$37.00, AMC445278/\$37.00, AMC445271/\$37.00, AMC445278/\$37.00, AMC445279/\$37.00, AMC445279/\$37.00, AMC445279/\$37.00, AMC445279/\$37.00, AMC445279/\$37.00, AMC445281/\$37.00, AMC445283/\$37.00, AMC445293/\$37.00, AMC445308/\$37.00, AMC445308/\$3	- n/a -	6438.00
AMC445291/\$37.00, AMC445292/\$37.00, AMC445293/\$37.00, AMC445294/\$37.00, AMC445295/\$37.00, AMC445296/\$37.00, AMC445297/\$37.00, AMC445298/\$37.00, AMC445299/\$37.00, AMC445300/\$37.00, AMC445301/\$37.00, AMC445302/\$37.00, AMC445303/\$37.00, AMC445304/\$37.00, AMC445305/\$37.00, AMC445306/\$37.00,		
AMC445319/\$37.00, AMC445320/\$37.00, AMC445321/\$37.00, AMC445322/\$37.00, AMC445323/\$37.00, AMC445324/\$37.00, AMC445325/\$37.00, AMC445326/\$37.00, AMC445327/\$37.00, AMC445328/\$37.00, AMC445329/\$37.00, AMC445330/\$37.00		

		NEW,UNADJUD, ONE OR MORE AUTH NOS / NEW MINING CLAIMS MAINTENANCE FEE CASES: AMC445157/\$155.00, AMC445158/\$155.00,				
		AMC445159/\$155.00, AMC445160/\$155.00, AMC445161/\$155.00, AMC445162/\$155.00,				
		AMC445163/\$155.00, AMC445164/\$155.00,				
		AMC445165/\$155.00, AMC445166/\$155.00, AMC445167/\$155.00, AMC445168/\$155.00,				
		AMC445169/\$155.00, AMC445170/\$155.00,			,	
		AMC445171/\$155.00, AMC445172/\$155.00,				
		AMC445173/\$155.00, AMC445174/\$155.00,				
	i	AMC445175/\$155.00, AMC445176/\$155.00,				
		AMC445177/\$155.00, AMC445178/\$155.00,				
		AMC445179/\$155.00, AMC445180/\$155.00,				
÷		AMC445181/\$155.00, AMC445182/\$155.00,				
		AMC445183/\$155.00, AMC445184/\$155.00,				
		AMC445185/\$155.00, AMC445186/\$155.00,				
		AMC445187/\$155.00, AMC445188/\$155.00,				
		AMC445189/\$155.00, AMC445190/\$155.00,				
		AMC445191/\$155.00, AMC445192/\$155.00,				
		AMC445193/\$155.00, AMC445194/\$155.00,				
		AMC445195/\$155.00, AMC445196/\$155.00,				
		AMC445197/\$155.00, AMC445198/\$155.00,				
		AMC445199/\$155.00, AMC445200/\$155.00,				
3	$\ _{174.00}$	AMC445201/\$155.00, AMC445202/\$155.00,			- n/a -	26970.00
	1.00	$\ AMC445203/5155.00, AMC445204/5155.00,$			11/4	20770.00
		AMC445205/\$155.00, AMC445206/\$155.00,				
		AMC445207/\$155.00, AMC445208/\$155.00,				
		AMC445209/\$155.00, AMC445210/\$155.00,				
		AMC445211/\$155.00, AMC445212/\$155.00,				
		AMC445213/\$155.00, AMC445214/\$155.00,				
		AMC445215/\$155.00, AMC445216/\$155.00,				
		AMC445217/\$155.00, AMC445218/\$155.00,				
		AMC445219/\$155.00, AMC445220/\$155.00,				
		AMC445221/\$155.00, AMC445222/\$155.00, AMC445223/\$155.00, AMC445224/\$155.00,				
		AMC445225/\$155.00, AMC445226/\$155.00,		İ		
		AMC445227/\$155.00, AMC445228/\$155.00,				
		AMC445229/\$155.00, AMC445230/\$155.00,				
		AMC445231/\$155.00, AMC445232/\$155.00,				
		AMC445233/\$155.00, AMC445234/\$155.00,				
		AMC445235/\$155.00, AMC445236/\$155.00,				
		AMC445237/\$155.00, AMC445238/\$155.00,				
		AMC445239/\$155.00, AMC445240/\$155.00,				
		AMC445241/\$155.00, AMC445242/\$155.00,				
		AMC445243/\$155.00, AMC445244/\$155.00,				
		AMC445245/\$155.00, AMC445246/\$155.00,				
		AMC445247/\$155.00, AMC445248/\$155.00,				
•		AMC445249/\$155.00, AMC445250/\$155.00,				
		AMC445251/\$155.00, AMC445252/\$155.00,				
	ll .		1		l	

h n n	11	11
AMC445253/\$155.00, AMC445254/\$155.00,		· · · · · ·
AMC445255/\$155.00, AMC445256/\$155.00,		
AMC445257/\$155.00, AMC445258/\$155.00,		.
AMC445259/\$155.00, AMC445260/\$155.00,		
AMC445261/\$155.00, AMC445262/\$155.00,		
AMC445273/\$155.00, AMC445274/\$155.00,		
AMC445275/\$155.00, AMC445276/\$155.00,		·
AMC445279/\$155.00, AMC445280/\$155.00,		
AMC445281/\$155.00, AMC445282/\$155.00,		
AMC445283/\$155.00, AMC445284/\$155.00,		
AMC445285/\$155.00, AMC445286/\$155.00,		
AMC445287/\$155.00, AMC445288/\$155.00,		
AMC445289/\$155.00, AMC445290/\$155.00,		
AMC445291/\$155.00, AMC445292/\$155.00,		
AMC445293/\$155.00, AMC445294/\$155.00,		
AMC445295/\$155.00, AMC445296/\$155.00,		
AMC445297/\$155.00, AMC445298/\$155.00,		
AMC445299/\$155.00, AMC445300/\$155.00,		
AMC445301/\$155.00, AMC445302/\$155.00,		
AMC445303/\$155.00, AMC445304/\$155.00,		
AMC445305/\$155.00, AMC445306/\$155.00,		
AMC445307/\$155.00, AMC445308/\$155.00,		
AMC445309/\$155.00, AMC445310/\$155.00,		
AMC445311/\$155.00, AMC445312/\$155.00,	:	
AMC445313/\$155.00, AMC445314/\$155.00,		
AMC445315/\$155.00, AMC445316/\$155.00,		
AMC445317/\$155.00, AMC445318/\$155.00,	·	
AMC445319/\$155.00, AMC445320/\$155.00,		
AMC445321/\$155.00, AMC445322/\$155.00,		
AMC445323/\$155.00, AMC445324/\$155.00,		
AMC445325/\$155.00, AMC445326/\$155.00,	.	
AMC445327/\$155.00, AMC445328/\$155.00,		
AMC445329/\$155.00, AMC445330/\$155.00		
	TOTAL T	026 000 00
	TOTAL:	\$36,888.00

		PAYMENT INFORMATION		
1	AMOUNT:	36888.00	POSTMARKED:	N/A
	TYPE:	CHECK	RECEIVED:	08/03/2017
	CHECK NO:	035002		
		PHOENIX CEMENT CO 8800 E CHAPARRAL RD SUITE 155		

SCOTTSDALE AZ 85250 US	
REMARKS	

This receipt was generated by the automated BLM Collections and Billing System and is a paper representation of a portion of the official electronic record contained therein.

#### **NOTICE!!**

These documents have been scanned!

Do not place un-scanned documents beneath this notice!

Do not remove this notice from this file!

GPO Jacket No. 560-102 Print Order 61540 Rise Business Services, LLC Job=AZ15 9/11/2019



Box Number= AZ15231



Claim Begin-End: AMC445157-AMC445330

2 Correspondence





### United States Department of the Interior

BUREAU OF LAND MANAGEMENT Arizona State Office One North Central Avenue, Suite 800 Phoenix, Arizona 85004-4427 www.blm.gov/az/

MAY 0 1 2019

In Reply Refer To: 3800 (9200) PB AMC445157

Addieras on \$19119 and due By 616119

CERTIFIED MAIL – RETURN RECEIPT REQUESTED NO. 9214 8901 9403 8382 5083 87

NOTICE

PHOENIX CEMENT CO PO BOX 428

CLARKDALE, AZ 86324-0428

This Notice Affects the Claims Shown in the Block Below.

AMC445191, AMC445196, AMC445241, AMC445286, AMC445297, AMC445299 WHITE CLIFFS 35, WHITE CLIFFS 40, WHITE CLIFFS 85, WHITE CLIFFS 130, WHITE CLIFFS 141, WHITE CLIFFS 143

#### Mining Claim Location Notices – Amendments Required

Pursuant to Title 43 Code of Federal Regulations (CFR) 3832.1, the Bureau of Land Management (BLM), Arizona State Office, received your notices of location for recording mining claims. In accordance with 43 CFR 3832.12, the claims listed above cannot be accepted as filed and must be amended as noted below.

The legal land description listed on the Mining Claim Location Notices do not match what is depicted on the Map.

An amendment must be filed for each mining claim listed in the block above to correct the defects identified. There is a \$15 BLM processing fee for each amendment. The amendments must be recorded with the county prior to filing with the BLM. We must receive the amendments within 30 days of your receipt of this notice. If the amendments are not received within the 30-day timeframe, the mining claims will be declared null and void ab initio.

If additional information is required, please contact Pauline Brown at 602-417-9360. Please include your AMC serial number(s) on all correspondence.

Rick Selbach

Acting Deputy State Director

Lands, Minerals and Energy Division

US Department of the Interior Bureau of Land Management 1 N Central Ave Ste 800 Phoenix, AZ 85004



9214 8901 9403 8382 5083 87

PHOENIX CEMENT CO PO Box 428 CLARKDALE AZ 86324-0428



Date Produced: 05/13/2019

ConnectSuite Inc.:

The following is the delivery information for Certified Mail™/RRE item number 9214 8901 9403 8382 5083 87. Our records indicate that this item was delivered on 05/07/2019 at 10:21 a.m. in CLARKDALE, AZ 86324. The scanned image of the recipient information is provided below.

Signature of Recipient : (Authorized Agent)

Red Local

428

Address of Recipient:

Thank you for selecting the Postal Service for your mailing needs. If you require additional assistance, please contact your local post office or Postal Service representative.

Sincerely, United States Postal Service

The customer reference number shown below is not validated or endorsed by the United States Postal Service. It is solely for customer use.

#### **NOTICE!!**

These documents have been scanned!

Do not place un-scanned documents beneath this notice!

Do not remove this notice from this file!

GPO Jacket No. 560-102
Print Order 61540
Rise Business Services, LLC
Job=AZ15 9/11/2019



Box Number= AZ15231



Claim Begin-End: AMC445157-AMC445330

3 Transfers



# NO DOCUMENTS FOUND

NO DOCUMENTS FOUND NO DOCUMENTS FOUND

#### **NOTICE!!**

These documents have been scanned!

Do not place un-scanned documents beneath this notice!

Do not remove this notice from this file!

GPO Jacket No. 560-102 Print Order 61540 Rise Business Services, LLC Job=AZ15 9/11/2019




Box Number = AZ15231



Claim Begin-End: AMC445157-AMC445330

**4 Annual Filings** 





After recording, return to: Phoenix Cement Company Attn: Brett Lindsay P.O. Box 428 Clarkdale, AZ 86324

STATE OF ARIZONA } ss.
County of Yavapai }

## AFFIDAVIT OF CLAIM MAINTENANCE FEE PAYMENT AND NOTICE OF INTENT TO HOLD MINING CLAIMS

Brett A. Lindsay being duly sworn, deposes and says that:

- 1. I am a citizen of the United States and I am at least eighteen (18) years of age and reside in Cottonwood, Yavapai County, Arizona;
- 2. I am an authorized agent of Phoenix Cement Company, a Division of the Salt River Pima Maricopa Indian Community, a Federally-recognized Indian tribe ("Phoenix Cement Company" or "PCC"), whose current mailing address is: P.O. Box 428, Clarkdale, AZ 86324;
- 3. Phoenix Cement Company owns and maintains certain unpatented lode mining claims, placer mining claims, mill sites, and/or tunnel sites situated in the Mammoth Mining District, Pinal County, Arizona more particularly described in Exhibit A attached hereto and incorporated by this reference (the "Claim(s)");
- 4. I am personally acquainted with the Claims;
- 5. All state and federal regulations were met for the Claims for the assessment year ending noon September 1, 2020;
- 6. Payment of the annual claim maintenance fee ("Maintenance Fee") of \$165.00 for every lode mining claim, mill site, and tunnel site, and \$165.00 for every 20 acres or portion thereof contained in each placer mining claim has been made as evidenced by the Bureau of Land Management receipt, a copy of which is attached hereto and incorporated herein by this reference;

AUG 20 2020

BY:

WU

Signature on following page]

2020 AUG 12 A 8: 25

- 7. Payment of the Maintenance fee has been made in lieu of recording an affidavit of performance of annual assessment work in compliance with applicable federal and state mining laws and regulations, PCC hereby expresses its intent to maintain, develop and hold its right, title, and interest in and to each of the Claims since its date of location through the end of the assessment year ending and noon September 1, 2021; and
- 8. All such maintenance fees are paid by and on behalf of PCC.

Dated this 31 5 day of July, 2020.

Brett A. Lindsay, authorized agent

Phoenix Cement Company

The forgoing instrument was acknowledged before me this 3/5 day of July, 2020 by Brett A. Lindsay, agent of Phoenix Cement Company, for and on behalf of the company.

IN WITNESS WHEREOF, I hereunto set my hand and official seal.

Denitza Larrazolo
Notary Public
Yavepsi County, Arizona
My Comm. Expires 03-13-2022

Danita Langule Notary Public

My commission expires: 03 (13/2022

2021 NOIH Mammoth Mining District

20072 of 22 Page 24 of 22 A 8: 25

Exhibit A
Unpatented Mining Claims located in the Mammoth Mining District, Pinal County, Arizona
Recorded in the Pinal County Recorder's Office

No.	Claim Name	Township, Range, Section	BLM AMC#	Pinal County Fee <sup>3</sup> No.	Amendment Pinal County Fee No.
1	White Cliffs 9	T9S,R17E,S13	445165	2017-057729	n/a
2	White Cliffs 10	T9S,R17E,S13	445166	2017-057730	n/a
3	White Cliffs 11	T9S,R17E,S13	445167	2017-057731	n/a
4	White Cliffs 12	T9S,R17E,S13	445168	2017-057732	n/a
5	White Cliffs 13	T9S,R17E,S13	445169	2017-057733	n/a
6	White Cliffs 14	T9S,R17E,S13	445170	2017-057734	n/a
7	White Cliffs 15	T9S,R17E,S13	445171	2017-057735	n/a
8	White Cliffs 16	T9S,R17E,S13	445172	2017-057736	n/a
9	White Cliffs 17	T9S,R17E,S13	445173	2017-057737	n/a
10	White Cliffs 18	T9S,R17E,S13	445174	2017-057738	n/a
11	White Cliffs 19	T9S,R17E,S13	445175	2017-057739	n/a
12	White Cliffs 20	T9S,R17E,S13	445176	2017-057740	n/a
13	White Cliffs 21	T9S,R17E,S13	445177	2017-057741	n/a
14	White Cliffs 22	T9S,R17E,S13	445178	2017-057742	n/a
15	White Cliffs 23	T9S,R17E,S13	445179	2017-057743	n/a
16	White Cliffs 24	T9S,R17E,S13	445180	2017-057744	n/a
17	White Cliffs 25	T9S,R17E,S13	445181	2017-057745	n/a
18	White Cliffs 26	T9S,R17E,S13	445182	2017-057746	n/a
19	White Cliffs 27	T9S,R17E,S13	445183	2017-057747	n/a
20	White Cliffs 28	T9S,R17E,S13	445184	2017-057748	n/a
21	White Cliffs 29	T9S,R17E,S13	445185	2017-057749	n/a
22	White Cliffs 30	T9S,R17E,S13	445186	2017-057750	n/a
23	White Cliffs 31	T9S,R17E,S13	445187	2017-057751	n/a
24	White Cliffs 32	T9S,R17E,S13	445188	2017-057752	n/a
25	White Cliffs 33	T9S,R17E,S24	445189	2017-057753	n/a
26	White Cliffs 34	T9S,R17E,S24	445190	2017-057754	n/a
27	White Cliffs 35	T9S,R17E,S24	445191	2017-057755	2019-028756
28	White Cliffs 36	T9S,R17E,S24	445192	2017-057756	n/a 📜
29	White Cliffs 37	T9S,R17E,S24	445193	2017-057757	<b>F</b> a ₹

Exhibit A
Unpatented Mining Claims located in the Mammoth Mining District, Pinal County, Arizona
Recorded in the Pinal County Recorder's Office

No:	Claim Name	Township, Range, Section	BLM AMC#	Pinal County Fee No.	Amendment Pinal County Fee No.
30	White Cliffs 38	T9S,R17E,S24	445194	2017-057758	n/a
31	White Cliffs 39	T9S,R17E,S24	445195	2017-057759	n/a
32	White Cliffs 40	T9S,R17E,S24	445196	2017-057760	2019-028757
33	White Cliffs 41	T9S,R17E,S24	445197	2017-057761	n/a
34	White Cliffs 42	T9S,R17E,S24	445198	2017-057762	n/a
35	White Cliffs 43	T9S,R17E,S24	445199	2017-057763	n/a
36	White Cliffs 44	T9S,R17E,S24	445200	2017-057764	n/a
37	White Cliffs 53	T9S,R18E,S18	445209	2017-057773	2019-028758
38	White Cliffs 61	T9S,R18E,S18	445217	2017-057781	2019-028759
39	White Cliffs 73	T9S,R18E,S18	445229	2017-057793	2019-028760
40	White Cliffs 74	T9S,R18E,S18	445230	2017-057794	2019-028761
41	White Cliffs 75	T9S,R18E,S18	445231	2017-057795	2019-028762
42	White Cliffs 76	T9S,R18E,S18	445232	2017-057796	2019-028763
43	White Cliffs 77	T9S,R18E,S18	445233	2017-057797	2019-028764
44	White Cliffs 78	T9S,R18E,S18	445234	2017-057798	2019-028765
45	White Cliffs 79	T9S,R18E,S18	445235	2017-057799	2019-028766
46	White Cliffs 80	T9S,R18E,S18	445236	2017-057800	2019-028767
47	White Cliffs 81	T9S,R18E,S17	445237	2017-057801	2019-028768
48	White Cliffs 85	T9S,R18E,S19	445241	2017-057805	2019-028769
49	White Cliffs 86	T9S,R18E,S19	445242	2017-057806	2019-028770
50	White Cliffs 87	T9S,R18E,S19	445243	2017-057807	2019-028771
51	White Cliffs 88	T9S,R18E,S19	445244	2017-057808	2019-028772
52	White Cliffs 89	T9S,R18E,S19	445245	2017-057809	2019-028773
53	White Cliffs 90	T9S,R18E,S19	445246	2017-057810	2019-028774
54	White Cliffs 91	T9S,R18E,S19	445247	2017-057811	2019-028775
55	White Cliffs 92	T9S,R18E,S19	445248	2017-057812	2019-028776
56	White Cliffs 93	T9S,R18E,S20	445249	2017-057813	2019-028777
57	White Cliffs 94	T9S,R18E,S20	445250	2017-057814	2019-028778
58	White Cliffs 101	T9S,R18E,S19	445257	2017-057822	2019-028779

Exhibit A
Unpatented Mining Claims located in the Mammoth Mining District, Pinal County, Arizona
Recorded in the Pinal County Recorder's Office

No	Claim Name	Township, Range, Section	BLM AMC#	Pinal County Fee No.	Amendment Pinal County Fee No.
59	White Cliffs 102	T9S,R18E,S19	445258	2017-057823	2019-028780
60	White Cliffs 103	T9S,R18E,S19	445259	2017-057824	2019-028781
61	White Cliffs 104	T9S,R18E,S19	445260	2017-057825	2019-028782
62	White Cliffs 105	T9S,R18E,S19	445261	2017-057826	2019-028783
63	White Cliffs 106	T9S,R18E,S19	445262	2017-057827	2019-028784
64	White Cliffs 107	T9S,R18E,S19	445263	2017-057828	2019-028785
65	White Cliffs 108	T9S,R18E,S19	445264	2017-057829	2019-028786
66	White Cliffs 109	T9S,R18E,S20	445265	2017-057830	2019-028787
67	White Cliffs 117	T9S,R18E,S19	445273	2017-057838	2019-028788
68	White Cliffs 118	T9S,R18E,S19	445274	2017-057839	2019-028789
69	White Cliffs 119	T9S,R18E,S19	445275	2017-057840	2019-028790
70	White Cliffs 120	T9S,R18E,S19	445276	2017-057841	2019-028791
71	White Cliffs 121	T9S,R18E,S19	445277	2017-057842	2019-028792
72	White Cliffs 127	T9S,R18E,S20	445283	2017-057848	2019-028793
73	White Cliffs 128	T9S,R18E,S20	445284	2017-057849	2019-028794
74	White Cliffs 129	T9S,R18E,S19	445285	2017-057850	2019-028795
75	White Cliffs 130	T9S,R18E,S19	445286	2017-057851	2019-028796
76	White Cliffs 131	T9S,R18E,S19	445287	2017-057852	2019-028797
77	White Cliffs 132	T9S,R18E,S19	445288	2017-057853	2019-028798
78	White Cliffs 133	T9S,R18E,S19	445289	2017-057854	2019-028799
79	White Cliffs 134	T9S,R18E,S19	445290	2017-057855	2019-028800
80	White Cliffs 135	T9S,R18E,S19	445291	2017-057856	2019-028801
81	White Cliffs 136	T9S,R18E,S19	445292	2017-057857	2019-028802
82	White Cliffs 137	T9S,R18E,S20	445293	2017-057858	2019-028803
83	White Cliffs 138	T9S,R18E,S20	445294	2017-057859	2019-028804
84	White Cliffs 139	T9S,R18E,S20	445295	2017-057860	2019-028805
85	White Cliffs 140	T9S,R18E,S20	445296	2017-057861	2019-028806
86	White Cliffs 141	T9S,R18E,S30	445297	2017-057862	2019-028807
87	White Cliffs 142	T9S,R18E,S30	445298	2017-057863	2019-028808

Pag Jug 12 A 8: 2

Exhibit A
Unpatented Mining Claims located in the Mammoth Mining District, Pinal County, Arizona
Recorded in the Pinal County Recorder's Office

No.	Claim Name	Township, Range, Section	BLM AMC#	Pinal County Fee No.	Amendment Pinal County Fee No.
88	White Cliffs 143	T9S,R18E,S30	445299	2017-057864	2019-028809
89	White Cliffs 144	T9S,R18E,S30	445300	2017-057865	2019-028810
90	White Cliffs 145	T9S,R18E,S30	445301	2017-057866	2019-028811
91	White Cliffs 146	T9S,R18E,S30	445302	2017-057867	2019-028812
92	White Cliffs 147	T9S,R18E,S30	445303	2017-057868	2019-028813
93	White Cliffs 148	T9S,R18E,S30	445304	2017-057869	2019-028814
94	White Cliffs 149	T9S,R18E,S29	445305	2017-057870	2019-028815

94 claims @ \$165 = \$15,510.00

200 A Z STATE OF THE STATE OF T

#### **United States Department of the Interior Bureau of Land Management**

Receipt

DIV OF LANDS, MINRLS & ENERGY ONE N CENTRAL AVE PHOENIX, AZ 85004 -4427 Phone: 602-417-9200

No:

4780156

Transaction #: 4907144

Date of Transaction: 08/13/2020

CUSTOMER:

PHOENIX CEMENT COMPANY

PO BOX 428


CLARKDALE, AZ 86324-0428 US

LINE #	QTY	DESCRIPTION	REMARKS	UNIT PRICE	TOTAL
1	1.00	LOCATABLE MINERALS / MINING CLAIMS-NOT NEW- UNADJUD,ONE AUTH NO. ONLY / MINING CLAIM MONEY RECEIVED CASES: AMC207544/\$27390.00	MAINT 2021		27390.00
			TOTAI	.: \$2	7,390.

		PAYMENT INFO	RMATION			
1	AMOUNT:	11880.00	POSTMARKED:	N/A		
	TYPE:	CHECK	RECEIVED:	08/12/2020		
	CHECK NO:	059774				
	NAME:	PHOENIX CEMENT COMPANY,				
2	AMOUNT:	15510.00	POSTMARKED:	N/A		
	TYPE:	CHECK	RECEIVED:	08/12/2020		
	CHECK NO:	: 059775				
	NAME:	PHOENIX CEMENT COMPANY,				

REMARKS						

This receipt was generated by the automated BLM Collections and Billing System and is a paper representation of a portion of the official electronic record contained therein.



**Express Envelope** 

BLM ALCEIVE TAZA AUG 12 A 8 25 PHOEMIX, ARIZONA

#### **Extremely Urgent**

This envelope is for use with the following services: UPS Next Day Air\*
UPS Worldwide Express\*

UPS Worldwide Express UPS 2nd Day Air

Visit ups.com® or call 1-800-PICK-UPS® (1-800-742-5 to schedule a pickup or find a drop off location near ye

#### **Domestic Shipments**

 To qualify for the Letter rate, UPS Express Envelopes may only contain correspondence, urgent documents, and/or electronic media, and must weigh 8 oz. or less. UPS Express Envelopes containing items other than those listed or weighing more than 8 oz. will be billed by weight.

#### **International Shipments**

- The UPS Express Envelope may be used only for documents of no commodule. Certain countries consider electronic media as documents. Visit ups.com/importexport to verify if your shipment is classified as a document.
- To qualify for the Letter rate, the UPS Express Envelope must weigh 8 oz. (
  UPS Express Envelopes weighing more than 8 oz. will be billed by weight.

Note: Express Envelopes are not recommended for shipments of electronic containing sensitive personal information or breakable items. Do not send or cash equivalent.

BRETT & SHERRI LINDSAY (928) 583-0209 THE UPS STORE #5840 STE 103 625 W DEER VALLEY RD PHOENIX AZ 85027-2168

SHIP BUREAU OF LAND MANAGEMENT TO: STE 800 1 N CENTRAL AVE

0.2 LBS LTR 1 OF 1 Insert shipping documents

SHP MT: LTR
DATE: 97 AUG 2020 under window from the top.

Do not use this envelope for:

UPS Ground
UPS Standard
UPS 3 Day Select®
UPS Worldwide Expedited®

PHOENIX AZ 85004-4427



AZ 850 9-1



UPS NEXT DAY AIR



BILLING: P/P

#### Window Envelope

Use this envelope with shipping documents printed from a or inkjet printer on plain paper.

ISH 13.00H ZZP 450 31.EU 07/20:

Serving you for more than 100 years United Parcel Service.







After recording, return to: Phoenix Cement Company Attn: Brett Lindsay P.O. Box 428 Clarkdale, AZ 86324

445157

STATE OF ARIZONA }
Ss.
County of Yavapai }

## AFFIDAVIT OF CLAIM MAINTENANCE FEE PAYMENT AND NOTICE OF INTENT TO HOLD MINING CLAIMS

Brett A. Lindsay being duly sworn, deposes and says that:

- 1. I am a citizen of the United States and I am at least eighteen (18) years of age and reside in Cottonwood, Yavapai County, Arizona;
- 2. I am an authorized agent of Phoenix Cement Company, a Division of the Salt River Pima Maricopa Indian Community, a Federally-recognized Indian tribe ("Phoenix Cement Company" or "PCC"), whose current mailing address is: P.O. Box 428, Clarkdale, AZ 86324;
- 3. Phoenix Cement Company owns and maintains certain unpatented lode mining claims, placer mining claims, mill sites, and/or tunnel sites situated in the Mammoth Mining District, Pinal County, Arizona more particularly described in Exhibit A attached hereto and incorporated by this reference (the "Claim(s)");
- 4. I am personally acquainted with the Claims;
- 5. All state and federal regulations were met for the Claims for the assessment year ending noon September 1, 2019;
- 6. Payment of the annual claim maintenance fee ("Maintenance Fee") of \$165.00 for every lode mining claim, mill site, and tunnel site, and \$165.00 for every 20 acres or portion thereof contained in each placer mining claim has been made as evidenced by the Bureau of Land Management receipt, a copy of which is attached hereto and incorporated Herein by this reference;

[Signature on following page]



- 7. Payment of the Maintenance fee has been made in lieu of recording an affidavit of performance of annual assessment work in compliance with applicable federal and state mining laws and regulations, PCC hereby expresses its intent to maintain, develop and hold its right, title, and interest in and to each of the Claims since its date of location through the end of the assessment year ending and noon September 1, 2020; and
- 8. All such maintenance fees are paid by and on behalf of PCC.

Dated this 29 day of July, 2019.

Brett A. Lindsay, authorized agent

Phoenix Cement Company

The forgoing instrument was acknowledged before me this 29<sup>th</sup>day of July, 2019 by Brett A. Lindsay, agent of Phoenix Cement Company, for and on behalf of the company.

IN WITNESS WHEREOF, I hereunto set my hand and official seal.

Penitza Larrazolo
Notary Public
Yavapai County, Arizona
My Comm. Expires 03-13-2022

Notary Public

My commission expires: 03/13/2022

HOEN

ARIZONA

1019 AUG -9 A 10: 56

Exhibit A
Unpatented Mining Claims located in the Mammoth Mining District, Pinal County, Arizona
Recorded in the Pinal County Recorder's Office

No.	Claim Name	Township, Range, Section	BLM AMC#	Pinal County Fee No.	Amendment Pinal County Fee No.
1	White Cliffs 9	T9S,R17E,S13	445165	2017-057729	n/a
2	White Cliffs 10	T9S,R17E,S13	445166	2017-057730	n/a
3	White Cliffs 11	T9S,R17E,S13	445167	2017-057731	n/a
4	White Cliffs 12	T9S,R17E,S13	445168	2017-057732	n/a
5	White Cliffs 13	T9S,R17E,S13	445169	2017-057733	n/a
6	White Cliffs 14	T9S,R17E,S13	445170	2017-057734	n/a
7	White Cliffs 15	T9S,R17E,S13	445171	2017-057735	n/a
8	White Cliffs 16	T9S,R17E,S13	445172	2017-057736	n/a
9	White Cliffs 17	T9S,R17E,S13	445173	2017-057737	n/a
10	White Cliffs 18	T9S,R17E,S13	445174	2017-057738	n/a
11	White Cliffs 19	T9S,R17E,S13	445175	2017-057739	n/a
12	White Cliffs 20	T9S,R17E,S13	445176	2017-057740	n/a
13	White Cliffs 21	T9S,R17E,S13	445177	2017-057741	n/a
14	White Cliffs 22	T9S,R17E,S13	445178	2017-057742	n/a
15	White Cliffs 23	T9S,R17E,S13	445179	2017-057743	n/a
16	White Cliffs 24	T9S,R17E,S13	445180	2017-057744	n/a
17	White Cliffs 25	T9S,R17E,S13	445181	2017-057745	n/a
18	White Cliffs 26	T9S,R17E,S13	445182	2017-057746	n/a
19	White Cliffs 27	T9S,R17E,S13	445183	2017-057747	n/a
20	White Cliffs 28	T9S,R17E,S13	445184	2017-057748	n/a
21	White Cliffs 29	T9S,R17E,S13	445185	2017-057749	n/a
22	White Cliffs 30	T9S,R17E,S13	445186	2017-057750	n/a
23	White Cliffs 31	T9S,R17E,S13	445187	2017-057751	n/a
24	White Cliffs 32	T9S,R17E,S13	445188	2017-057752	n/a
25	White Cliffs 33	T9S,R17E,S24	445189	2017-057753	n/a
26	White Cliffs 34	T9S,R17E,S24	445190	2017-057754	n/a
27	White Cliffs 35	T9S,R17E,S24	445191	2017-057755	2019-028756
28	White Cliffs 36	T9S,R17E,S24 NOZINY 'X	1448192	2017-057756	n/a
29	White Cliffs 37	T9S,R17E,S24	445193 - 90V 6102	2017-057757	n/a

Page 1 of 4

RECEIVED PETICE

# Exhibit A Unpatented Mining Claims located in the Mammoth Mining District, Pinal County, Arizona Recorded in the Pinal County Recorder's Office

No.	Claim Name	Township, Range, Section	BLM AMC#	Pinal County Fee No.	Amendment Pinal County Fee No.
30	White Cliffs 38	T9S,R17E,S24	445194	2017-057758	n/a
31	White Cliffs 39	T9S,R17E,S24	445195	2017-057759	n/a
32	White Cliffs 40	T9S,R17E,S24	445196	2017-057760	2019-028757
33	White Cliffs 41	T9S,R17E,S24	445197	2017-057761	n/a
34	White Cliffs 42	T9S,R17E,S24	445198	2017-057762	n/a
35	White Cliffs 43	T9S,R17E,S24	445199	2017-057763	n/a
36	White Cliffs 44	T9S,R17E,S24	445200	2017-057764	n/a
37	White Cliffs 53	T9S,R18E,S18	445209	2017-057773	2019-028758
38	White Cliffs 61	T9S,R18E,S18	445217	2017-057781	2019-028759
39	White Cliffs 73	T9S,R18E,S18	445229	2017-057793	2019-028760
40	White Cliffs 74	T9S,R18E,S18	445230	2017-057794	2019-028761
41	White Cliffs 75	T9S,R18E,S18	445231	2017-057795	2019-028762
42	White Cliffs 76	T9S,R18E,S18	445232	2017-057796	2019-028763
43	White Cliffs 77	T9S,R18E,S18	445233	2017-057797	2019-028764
44	White Cliffs 78	T9S,R18E,S18	445234	2017-057798	2019-028765
45	White Cliffs 79	T9S,R18E,S18	445235	2017-057799	2019-028766
46	White Cliffs 80	T9S,R18E,S18	445236	2017-057800	2019-028767
47	White Cliffs 81	T9S,R18E,S17	445237	2017-057801	2019-028768
48	White Cliffs 85	T9S,R18E,S19	445241	2017-057805	2019-028769
49	White Cliffs 86	T9S,R18E,S19	445242	2017-057806	2019-028770
50	White Cliffs 87	T9S,R18E,S19	445243	2017-057807	2019-028771
51	White Cliffs 88	T9S,R18E,S19	445244	2017-057808	2019-028772
52	White Cliffs 89	T9S,R18E,S19	445245	2017-057809	2019-028773
53	White Cliffs 90	T9S,R18E,S19	445246	2017-057810	2019-028774
54	White Cliffs 91	T9S,R18E,S19	445247	2017-057811	2019-028775
55	White Cliffs 92	T9S,R18E,S19	445248	2017-057812	2019-028776
56	White Cliffs 93	T9S,R18E,S20	445249	2017-057813	2019-028777
57	White Cliffs 94	T9S,R18E,S20 VN0718	445250	2017-057814	2019-028778
58	White Cliffs 101	T9S,R18E,S19	445257	2017-057822	2019-028779

1 LS :01 A P - 2UA 2105

2020 NOIH Mammoth Mining District

Page 2 of 4

RECEIVED

Exhibit A
Unpatented Mining Claims located in the Mammoth Mining District, Pinal County, Arizona
Recorded in the Pinal County Recorder's Office

No.	Claim Name	Township, Range, Section	BLM AMC#	Pinal County Fee No.	Amendment Pinal County Fee No.
59	White Cliffs 102	T9S,R18E,S19	445258	2017-057823	2019-028780
60	White Cliffs 103	T9S,R18E,S19	445259	2017-057824	2019-028781
61	White Cliffs 104	T9S,R18E,S19	445260	2017-057825	2019-028782
62	White Cliffs 105	T9S,R18E,S19	445261	2017-057826	2019-028783
63	White Cliffs 106	T9S,R18E,S19	445262	2017-057827	2019-028784
. 64	White Cliffs 107	T9S,R18E,S19	445263	2017-057828	2019-028785
65	White Cliffs 108	T9S,R18E,S19	445264	2017-057829	2019-028786
66	White Cliffs 109	T9S,R18E,S20	445265	2017-057830	2019-028787
67	White Cliffs 117	T9S,R18E,S19	445273	2017-057838	2019-028788
68	White Cliffs 118	T9S,R18E,S19	445274	2017-057839	2019-028789
69	White Cliffs 119	T9S,R18E,S19	445275	2017-057840	2019-028790
70	White Cliffs 120	T9S,R18E,S19	445276	2017-057841	2019-028791
71	White Cliffs 121	T9S,R18E,S19	445277	2017-057842	2019-028792
72	White Cliffs 127	T9S,R18E,S20	445283	2017-057848	2019-028793
73	White Cliffs 128	T9S,R18E,S20	445284	2017-057849	2019-028794
74	White Cliffs 129	T9S,R18E,S19	445285	2017-057850	2019-028795
75	White Cliffs 130	T9S,R18E,S19	445286	2017-057851	2019-028796
76	White Cliffs 131	T9S,R18E,S19	445287	2017-057852	2019-028797
77	White Cliffs 132	T9S,R18E,S19	445288	2017-057853	2019-028798
78	White Cliffs 133	T9S,R18E,S19	445289	2017-057854	2019-028799
79	White Cliffs 134	T9S,R18E,S19	445290	2017-057855	2019-028800
80	White Cliffs 135	T9S,R18E,S19	445291	2017-057856	2019-028801
81	White Cliffs 136	T9S,R18E,S19	445292	2017-057857	2019-028802
82	White Cliffs 137	T9S,R18E,S20	445293	2017-057858	2019-028803
83	White Cliffs 138	T9S,R18E,S20	445294	2017-057859	2019-028804
84	White Cliffs 139	T9S,R18E,S20	445295	2017-057860	2019-028805
85	White Cliffs 140	T9S,R18E,S20	445296	2017-057861	2019-028806
86	White Cliffs 141	T9S,R18E,S30 VNOZINV	445297	2017-057862	2019-028807
8.7	White Cliffs 142	T9S,R18E,S30	445298	2017-057863	2019-028808

Page 3 of 4

SECEINED

Exhibit A
Unpatented Mining Claims located in the Mammoth Mining District, Pinal County, Arizona
Recorded in the Pinal County Recorder's Office

No.	Claim Name	Township, Range, Section	BLM AMC#	Pinal County Fee No.	Amendment Pinal County Fee No.
88	White Cliffs 143	T9S,R18E,S30	445299	2017-057864	2019-028809
89	White Cliffs 144	T9S,R18E,S30	445300	2017-057865	2019-028810
90	White Cliffs 145	T9S,R18E,S30	445301	2017-057866	2019-028811
91	White Cliffs 146	T9S,R18E,S30	445302	2017-057867	2019-028812
92	White Cliffs 147	T9S,R18E,S30	445303	2017-057868	2019-028813
93	White Cliffs 148	T9S,R18E,S30	445304	2017-057869	2019-028814
94	White Cliffs 149	T9S,R18E,S29	445305	2017-057870	2019-028815

94 claims @ \$165 = \$15,510.00

2019 AUG -9 A 10: 57

NO. OF CLAIMS 94.

AMOUNT 15510

RECEIPT NO. 4578209

INIT: PER.

\*\* BLM-ASO\*\*

#### **United States Department of the Interior Bureau of Land Management**

DIV OF LANDS, MINRLS & ENERGY ONE N CENTRAL AVE PHOENIX, AZ 85004 -4427 Phone: 602-417-9200

	Receipt					
No:	4528209					

**Transaction #: 4649026** 

**Date of Transaction:** 08/09/2019

#### CUSTOMER:

PHOENIX CEMENT CO 8800 E CHAPARRAL RD STE 155 SCOTTSDALE,AZ 85250-2606 US

LINE #	QTY	DESCRIPTION	REMARKS	UNIT PRICE	TOTAL
1	1	LOCATABLE MINERALS / MINING CLAIMS- NOT NEW-UNADJUD,ONE AUTH NO. ONLY / MINING CLAIM MONEY RECEIVED CASES: AMC445165/\$15510.00	2020 MAINT/94	- n/a -	15510.00
			TOT	AL: \$1	5,510.00

1	AMOUNT:	PAYMENT INFORMATION 15510.00	POSTMARKED:	N/A
		CHECK	RECEIVED:	
	CHECK NO:	051252		
		PHOENIX CEMENT CO 8800 E CHAPARRAL RD STE 155 SCOTTSDALE AZ 85250-2606 US		

# REMARKS

This receipt was generated by the automated BLM Collections and Billing System and is a paper representation of a portion of the official electronic record contained therein.



After recording, return to: Phoenix Cement Company Attn: Brett Lindsay P.O. Box 428 Clarkdale, AZ 86324

STATE OF ARIZONA

} ss.

County of Yavapai

#### AFFIDAVIT OF CLAIM MAINTENACE FEE PAYMENT AND NOTICE OF INTENT TO HOLD MINING CLAIMS

Brett A. Lindsay being duly sworn, deposes and says that:

- 1. I am a citizen of the United States and I am at least eighteen (18) years of age and reside in Cottonwood, Yavapai County, Arizona;
- 2. I am an authorized agent of Phoenix Cement Company, a Division of the Salt River Pima Maricopa Indian Community, a Federally-recognized Indian tribe ("Phoenix Cement Company" or "PCC"), whose current mailing address is: P.O. Box 428, Clarkdale, AZ 86324;
- 3. Phoenix Cement Company owns and maintains certain unpatented lode mining claims, placer mining claims, mill sites, and/or tunnel sites situated in the Mammoth Mining District, Pinal County, Arizona more particularly described in Exhibit A attached hereto and incorporated by this reference (the "Claim(s)");
- 4. I am personally acquainted with the Claims;
- 5. All state and federal regulations were met for the Claims for the assessment year ending noon September 1, 2018;
- 6. Payment of the annual claim maintenance fee ("Maintenance Fee") of \$155.00 for every lode mining claim, mill site, and tunnel site, and \$155.00 for every 20 acres or portion thereof contained in each placer mining claim has been made as evidenced by the Bureau of Land Management receipt, a copy of which is attached hereto and incorporated herein by this reference;

[Signature on following page]

PHOENIX, ARIZONA

NO. OF CLAIMS **AMOUNT** 

RECEIPT NO. INIT

2018 AUG 21 P 12: 38

- 7. Payment of the Maintenance fee has been made in lieu of recording an affidavit of performance of annual assessment work in compliance with applicable federal and state mining laws and regulations, PCC hereby expresses its intent to maintain, develop and hold its right, title, and interest in and to each of the Claims since its date of location through the end of the assessment year ending and noon September 1, 2019; and
- 8. All such maintenance fees are paid by and on behalf of PCC.

Dated this  $20^{TH}$  day of August, 2018.

Brett A. Lindsay, authorized agent

Phoenix Cement Company

The forgoing instrument was acknowledged before me this 20<sup>TH</sup> day of August, 2018 by Brett A. Lindsay, agent of Phoenix Cement Company, for and on behalf of the company.

IN WITNESS WHEREOF, I hereunto set my hand and official seal.

BARBARA EVANS
NOTARY PUBLIC – ARIZONA
YAVAPAI COUNTY
My Commission Expires
July 17, 2020

Barban Evans Notary Public

My commission expires:  $\frac{7}{17}/2 \circ 20$ 

PHOENIX. ARIZONA Page 2

BLM AZ STATE OFFIC

Exhibit A
Unpatented Mining Claims located in the Mammoth Mining District, Pinal County, Arizona
Recorded in the Pinal County Recorder's Office

Nō.	Claim Name	Township, Range, Section.	BLMs AMC#	Pinal ** County-Fee No **	Amendment Book/Page
1	White Cliffs 9	T9S,R17E,S13	445165	2017-057729	n/a
2	White Cliffs 10	T9S,R17E,S13	445166	2017-057730	n/a
3	White Cliffs 11	T9S,R17E,S13	445167	2017-057731	n/a
4	White Cliffs 12	T9S,R17E,S13	445168	2017-057732	n/a
5	White Cliffs 13	T9S,R17E,S13	445169	2017-057733	n/a
6	White Cliffs 14	T9S,R17E,S13	445170	2017-057734	n/a
7	White Cliffs 15	T9S,R17E,S13	445171	2017-057735	n/a
8	White Cliffs 16	T9S,R17E,S13	445172	2017-057736	n/a
9	White Cliffs 17	T9S,R17E,S13	445173	2017-057737	n/a
10	White Cliffs 18	T9S,R17E,S13	445174	2017-057738	n/a
11	White Cliffs 19	T9S,R17E,S13	445175	2017-057739	n/a
12	White Cliffs 20	T9S,R17E,S13	445176	2017-057740	n/a
13	White Cliffs 21	T9S,R17E,S13	445177	2017-057741	n/a
14	White Cliffs 22	T9S,R17E,S13	445178	2017-057742	n/ <del>a o</del>
15	White Cliffs 23	T9S,R17E,S13	445179	2017-057743	n/80
16	White Cliffs 24	T9S,R17E,S13	445180	2017-057744	11/2 <del>=  </del>
17	White Cliffs 25	T9S,R17E,S13	445181	2017-057745	n/a
18	White Cliffs 26	T9S,R17E,S13	445182	2017-057746	n/a <sup>TD</sup>
19	White Cliffs 27	T9S,R17E,S13	445183	2017-057747	n/ <b>@</b>
20	White Cliffs 28	T9S,R17E,S13	445184	2017-057748	n/æ
21	White Cliffs 29	T9S,R17E,S13	445185	2017-057749	n/a
22	White Cliffs 30	T9S,R17E,S13	445186	2017-057750	n/a
23	White Cliffs 31	T9S,R17E,S13	445187	2017-057751	n/a
24	White Cliffs 32	T9S,R17E,S13	445188	2017-057752	n/a
25	White Cliffs 33	T9S,R17E,S24	445189	2017-057753	n/a
26	White Cliffs 34	T9S,R17E,S24	445190	2017-057754	n/a
27	White Cliffs 35	T9S,R17E,S24	445191	2017-057755	n/a
28	White Cliffs 36	T9S,R17E,S24	445192	2017-057756	n/a
29	White Cliffs 37	T9S,R17E,S24	445193	2017-057757	n/a
30	White Cliffs 38	T9S,R17E,S24	445194	2017-057758	n/a

Exhibit A
Unpatented Mining Claims located in the Mammoth Mining District, Pinal County, Arizona
Recorded in the Pinal County Recorder's Office

No.	Glaim Name	Township, Range, Secti	(0)1.	BLM* AVG#	Pinal County Fee No. 8	Amenament Book/Page
31	White Cliffs 39	T9S,R17E,S24	[	445195	2017-057759	n/a
32	White Cliffs 40	T9S,R17E,S24		445196	2017-057760	n/a
33	White Cliffs 41	T9S,R17E,S24		445197	2017-057761	n/a
34	White Cliffs 42	T9S,R17E,S24		445198	2017-057762	n/a
35	White Cliffs 43	T9S,R17E,S24		445199	2017-057763	n/a
36	White Cliffs 44	T9S,R17E,S24	L	445200	2017-057764	n/a
37	White Cliffs 53	T9S,R18E,S18		445209	2017-057773	n/a
38	White Cliffs 61	T9S,R18E,S18		445217	2017-057781	n/a
39	White Cliffs 73	T9S,R18E,S18	<u></u>	445229	2017-057793	n/a
40	White Cliffs 74	T9S,R18E,S18	-1	445230	2017-057794	n/a
41	White Cliffs 75	T9S,R18E,S18		445231	2017-057795	n/a
42	White Cliffs 76	T9S,R18E,S18		445232	2017-057796	n/a
43	White Cliffs 77	T9S,R18E,S18		445233	2017-057797	n/a
44	White Cliffs 78	T9S,R18E,S18		445234	2017-057798	n/a
45	White Cliffs 79	T9S,R18E,S18		445235	2017-057799	n/a
46	White Cliffs 80	T9S,R18E,S18		445236	2017-057800	n/a
47	White Cliffs 81	T9S,R18E,S17,S18,S20	L	445237	2017-057801	n/a
48	White Cliffs 85	T9S,R18E,S19	٦	445241	2017-057805	n/a
49	White Cliffs 86	T9S,R18E,S19		445242	2017-057806	n/a
50	White Cliffs 87	T9S,R18E,S19		445243	2017-057807	n/a
51	White Cliffs 88	T9S,R18E,S19		445244	2017-057808	n/a 🚆
52	White Cliffs 89	T9S,R18E,S19		445245	2017-057809	n∕a 🛱
53	White Cliffs 90	T9S,R18E,S19		445246	2017-057810	n/a ≍
54	White Cliffs 91	T9S,R18E,S19		445247	2017-057811	n/a →
55	White Cliffs 92	T9S,R18E,S19,S20		445248	2017-057812	n/a R
56	White Cliffs 93	T9S,R18E,S20		445249	2017-057813	n/a Q n/a A
57	White Cliffs 94	T9S,R18E,S20	L	445250	2017-057814	n/a ⊃
58	White Cliffs 101	T9S,R18E,S19	Γ	445257	2017-057822	n/a
59	White Cliffs 102	T9S,R18E,S19		445258	2017-057823	n/a
60	White Cliffs 103	T9S,R18E,S19		445259	2017-057824	n/a

Exhibit A
Unpatented Mining Claims located in the Mammoth Mining District, Pinal County, Arizona
Recorded in the Pinal County Recorder's Office

Nos	Claim Name	* Township, Range, Sec	iion.	BLM AM€#	Pinal County Fee	Amendment, Book/Page
61	White Cliffs 104	T9S,R18E,S19		445260	<b>No.</b> 2017-057825	n/a
62	White Cliffs 105	T9S,R18E,S19		445261	2017-057826	n/a
63	White Cliffs 106	T9S,R18E,S19		445262	2017-057827	n/a
64	White Cliffs 107	T9S,R18E,S19	<u></u>	445263	2017-057827	
65	White Cliffs 108	T9S,R18E,S19,S20		445264	2017-057829	n/a
66	White Cliffs 109	T9S,R18E,S20	1	445265	<del></del>	n/a
67	White Cliffs 117	T9S,R18E,S19	ب	<del> </del>	2017-057830	n/a
68	White Cliffs 118	T9S,R18E,S19		445273	2017-057838	n/a
69	White Cliffs 119	<del></del>		445274	2017-057839	n/a
70	White Cliffs 120	T9S,R18E,S19		445275	2017-057840	n/a
71		T9S,R18E,S19		445276	2017-057841	n/a
<u> </u>	White Cliffs 121	T9S,R18E,S19	<u></u>	445277	2017-057842	n/a
72	White Cliffs 127	T9S,R18E,S20	<u></u> [	445283	2017-057848	n/a
73	White Cliffs 128	T9S,R18E,S20		445284	2017-057849	n/a
74	White Cliffs 129	T9S,R18E,S19		445285	2017-057850	n/a
75	White Cliffs 130	T9S,R18E,S19		445286	2017-057851	n/a =
76	White Cliffs 131	T9S,R18E,S19		445287	2017-057852	
77	White Cliffs 132	T9S,R18E,S19		445288	2017-057853	n <b>a</b> G
78	White Cliffs 133	T9S,R18E,S19		445289	2017-057854	n/a -
79	White Cliffs 134	T9S,R18E,S19		445290	2017-057855	n <del>Že</del> 7
80	White Cliffs 135	T9S,R18E,S19		445291	2017-057856	n <b>0</b>
81	White Cliffs 136	T9S,R18E,S19		445292	2017-057857	n/zer L
82	White Cliffs 137	T9S,R18E,S19,S20		445293	2017-057858	n/a
83	White Cliffs 138	T9S,R18E,S20		445294	2017-057859	n/a
84	White Cliffs 139	T9S,R18E,S20		445295	2017-057860	n/a
85	White Cliffs 140	T9S,R18E,S20		445296	2017-057861	n/a
86	White Cliffs 141	T9S,R18E,S19,S30		445297	2017-057862	n/a
87	White Cliffs 142	T9S,R18E,S19,S30		445298	2017-057863	n/a
88	White Cliffs 143	T9S,R18E,S19,S30		445299	2017-057864	n/a
89	White Cliffs 144	T9S,R18E,S19,S30		445300	2017-057865	n/a
90	White Cliffs 145	T9S,R18E,S19,S30	L-	445301	2017-057866	n/a

Exhibit A
Unpatented Mining Claims located in the Mammoth Mining District, Pinal County, Arizona
Recorded in the Pinal County Recorder's Office

No.	Claim Name	Township, Range, Section	BLM AMC#	Pinal County Fee No.	Amendment Book/Page
91	White Cliffs 146	T9S,R18E,S19,S30	445302	2017-057867	n/a
92	White Cliffs 147	T9S,R18E,S19,S30	445303	2017-057868	n/a
93	White Cliffs 148	T9S,R18E,S19,S30	445304	2017-057869	n/a
94	White Cliffs 149	T9S,R18E,S19,S20,S29,S30	445305	2017-057870	n/a

94 claims @ \$155 = \$14,570.00

PHOENIX, ARIZONA

#### United States Department of the Interior Bureau of Land Management

Receipt

DIV OF LANDS, MINRLS & ENERGY ONE N CENTRAL AVE PHOENIX, AZ 85004 -4427 Phone: 602-417-9200

No:

4240765

**Transaction #:** 4356175

Date of Transaction: 08/21/2018

**CUSTOMER:** 

PHOENIX CEMENT CO

PO BOX 428

CLARKDALE,AZ 86324-0428 US

LINE #	QTY	DESCRIPTION	REMARKS	UNIT PRICE	TOTAL			
1	1.00	LOCATABLE MINERALS / MINING CLAIMS- NOT NEW-UNADJUD,ONE AUTH NO. ONLY / MINING CLAIM MONEY RECEIVED CASES: AMC445165/\$14570.00	2019 MAINT (94) - n/a -		14570.00			
	TOTAL: \$14,570.00							

PAYMENT INFORMATION								
1	AMOUNT:	14570.00	POSTMARKED:	N/A				
	TYPE:	CHECK	RECEIVED:	08/21/2018				
	CHECK NO:	043581						
		PHOENIX CEMENT CO 8800 E CHAPARRAL RD SUITE 155 SCOTTSDALE AZ 85250 US						

REMARKS	

This receipt was generated by the automated BLM Collections and Billing System and is a paper representation of a portion of the official electronic record contained therein.

After recording, return to: Phoenix Cement Company Attn: Brett Lindsay P.O. Box 428 Clarkdale, AZ 86324

STATE OF ARIZONA } ss. County of Yavapai }

## AFFIDAVIT OF CLAIM MAINTENACE FEE PAYMENT AND NOTICE OF INTENT TO HOLD MINING CLAIMS

Brett A. Lindsay being duly sworn, deposes and says that:

- 1. I am a citizen of the United States and I am at least eighteen (18) years of age and reside in Cottonwood, Yavapai County, Arizona;
- 2. I am an authorized agent of Phoenix Cement Company, a Division of the Salt River Pima Maricopa Indian Community, a Federally-recognized Indian tribe ("Phoenix Cement Company" or "PCC"), whose current mailing address is: P.O. Box 428, Clarkdale, AZ 86324;
- 3. Phoenix Cement Company owns and maintains certain unpatented lode mining claims, placer mining claims, mill sites, and/or tunnel sites situated in the Mammoth Mining District, Pinal County, Arizona more particularly described in Exhibit A attached hereto and incorporated by this reference (the "Claim(s)");
- 4. I am personally acquainted with the Claims;
- 5. All state and federal regulations were met for the Claims for the assessment year ending noon September 1, 2017;
- 6. Payment of the annual claim maintenance fee ("Maintenance Fee") of \$155.00 for every lode mining claim, mill site, and tunnel site, and \$155.00 for every 20 acres or portion thereof contained in each placer mining claim has been made as evidenced by the Bureau of Land Management receipt, a copy of which is attached hereto and incorporated herein by this reference;

[Signature on following page]

PHOENIX, ARIZONA

- F 4 1 1 3UA F105



- 7. Payment of the Maintenance fee has been made in lieu of recording an affidavit of performance of annual assessment work in compliance with applicable federal and state mining laws and regulations, PCC hereby expresses its intent to maintain, develop and hold its right, title, and interest in and to each of the Claims since its date of location through the end of the assessment year ending and noon September 1, 2018; and
- 8. All such maintenance fees are paid by and on behalf of PCC.

	Dated	this	8	day	of Augus	t, 2017
--	-------	------	---	-----	----------	---------

Brett A. Lindsay, authorized agent

Phoenix Cement Company

The forgoing instrument was acknowledged before me this day of August, 2017 by Brett A. Lindsay, agent of Phoenix Cement Company, for and on behalf of the company.

IN WITNESS WHEREOF, I hereunto set my hand and official seal.

Nitosha D Richle
Notary Public
Yavapai County, Arizona
My Comm. Expires 10-03-17

Notary Public

My commission expires: 0ct. 03, 2017

BLM AZ STATE OFFICE

2011 AUG 11 A 9: 47

PHOENIX, ARIZONA

Exhibit A
Unpatented Mining Claims located in the Mammoth Mining District, Pinal County, Arizona
Recorded in the Pinal County Recorder's Office

No.	Claim Name	Township, Range, Section	BEM AMC#	Original Location Book/Page	Amendment Book/Page
1	White Cliffs 1	T9S,R17E,S13	445157	n/a	n/a
2	White Cliffs 2	T9S,R17E,S13	445158	n/a	n/a
3	White Cliffs 3	T9S,R17E,S13	445159	n/a	n/a
4	White Cliffs 4	T9S,R17E,S13	445160	n/a	n/a
5	White Cliffs 5	T9S,R17E,S13	445161	n/a	n/a
6	White Cliffs 6	T9S,R17E,S13	445162	n/a	n/a
7	White Cliffs 7	T9S,R17E,S13	445163	n/a	n/a
8	White Cliffs 8	T9S,R17E,S13	445164	n/a	n/a
9	White Cliffs 9	T9S,R17E,S13	445165	n/a	n/a
10	White Cliffs 10	T9S,R17E,S13	445166	n/a	n/a
11	White Cliffs 11	T9S,R17E,S13	445167	n/a	n/a
12	White Cliffs 12	T9S,R17E,S13	445168	n/a	n/a
13	White Cliffs 13	T9S,R17E,S13	445169	n/a	n/a
14	White Cliffs 14	T9S,R17E,S13	445170	n/a	n/a
15	White Cliffs 15	T9S,R17E,S13	445171	n/a	n/a
16	White Cliffs 16	T9S,R17E,S13	445172	n/a	n/a 📆
17	White Cliffs 17	T9S,R17E,S13	445173	n/a	H 25 13
18	White Cliffs 18	T9S,R17E,S13	445174	n/a	A2 0
19	White Cliffs 19	T9S,R17E,S13	445175	n/a	× n/a St
20	White Cliffs 20	T9S,R17E,S13	445176	n/a	
21	White Cliffs 21	T9S,R17E,S13	445177	n/a	7 n/a ⊆ □
22	White Cliffs 22	T9S,R17E,S13	445178	n/a	ON A
23	White Cliffs 23	T9S,R17E,S13	445179	n/a	n/a
24	White Cliffs 24	T9S,R17E,S13	445180	n/a	n/a
25	White Cliffs 25	T9S,R17E,S13	445181	n/a	n/a
26	White Cliffs 26	T9S,R17E,S13	445182	n/a	n/a
27	White Cliffs 27	T9S,R17E,S13	445183	n/a	n/a
28	White Cliffs 28	T9S,R17E,S13	445184	n/a	n/a
29	White Cliffs 29	T9S,R17E,S13	445185	n/a	n/a
30	White Cliffs 30	T9S,R17E,S13	445186	n/a	n/a

Page 1 of 6

Exhibit A
Unpatented Mining Claims located in the Mammoth Mining District, Pinal County, Arizona
Recorded in the Pinal County Recorder's Office

Nøs	Claim Name	Township, Range, Sections	BLM AMC#	Original Location Book/Page	Amendment Book/Page
31	White Cliffs 31	T9S,R17E,S13	445187	n/a	n/a
32	White Cliffs 32	T9S,R17E,S13	445188	n/a	n/a
33	White Cliffs 33	T9S,R17E,S24	445189	n/a	n/a
34	White Cliffs 34	T9S,R17E,S24	445190	n/a	n/a
35	White Cliffs 35	T9S,R17E,S24	445191	n/a	n/a
36	White Cliffs 36	T9S,R17E,S24	445192	n/a	n/a
37	White Cliffs 37	T9S,R17E,S24	445193	n/a	n/a
38	White Cliffs 38	T9S,R17E,S24	445194	n/a	n/a
39	White Cliffs 39	T9S,R17E,S24	445195	n/a	n/a
40	White Cliffs 40	T9S,R17E,S24	445196	n/a	n/a
41	White Cliffs 41	T9S,R17E,S24	445197	n/a	n/a
42	White Cliffs 42	T9S,R17E,S24	445198	n/a	n/a
43	White Cliffs 43	T9S,R17E,S24	445199	n/a	n/a
44	White Cliffs 44	T9S,R17E,S24	445200	n/a	n/a
45	White Cliffs 45	T9S,R18E,S18	445201	n/a	n/a
46	White Cliffs 46	T9S,R18E,S18	445202	n/a	n/a
47	White Cliffs 47	T9S,R18E,S18	445203	n/a	P # P # N
48	White Cliffs 48	T9S,R18E,S18	445204	n/a	n n√a ⊳
49	White Cliffs 49	T9S,R18E,S18	445205	n/a	
50	White Cliffs 50	T9S,R18E,S18	445206	n/o	n/a 2
51	White Cliffs 51	T9S,R18E,S18	445207		n)Aar
52	White Cliffs 52	T9S,R18E,S18	445208		2 nA
53	White Cliffs 53	T9S,R18E,S18	445209		D 1/2 C
54	White Cliffs 54	T9S,R18E,S18	445210	n/a	n/a
55	White Cliffs 55	T9S,R18E,S18	445211	n/a	n/a
56	White Cliffs 56	T9S,R18E,S18	445212	n/a	n/a
57	White Cliffs 57	T9S,R18E,S18	445213	n/a	n/a
58	White Cliffs 58	T9S,R18E,S18	445214	n/a	n/a
59	White Cliffs 59	T9S,R18E,S18	445215	n/a	n/a
60	White Cliffs 60	T9S,R18E,S18	445216	n/a	n/a

Exhibit A
Unpatented Mining Claims located in the Mammoth Mining District, Pinal County, Arizona
Recorded in the Pinal County Recorder's Office

No.	Claim Name.	Township, Range, Section.	BEM AMC#	Original . Locations . Book/Page	Amendment Book/Page
61	White Cliffs 61	T9S,R18E,S18 5	445217	n/a	n/a
62	White Cliffs 62	T9S,R18E,S18	445218	n/a	n/a
63	White Cliffs 63	T9S,R18E,S18	445219	n/a	n/a
64	White Cliffs 64	T9S,R18E,S18	445220	n/a	n/a
65	White Cliffs 65	T9S,R18E,S18	445221	n/a	n/a
66	White Cliffs 66	T9S,R18E,S18	445222	n/a	n/a
67	White Cliffs 67	T9S,R18E,S18	445223	n/a	n/a
68	White Cliffs 68	T9S,R18E,S18	445224	n/a	n/a
69	White Cliffs 69	T9S,R18E,S17,S18	445225	n/a	n/a
70	White Cliffs 70	T9S,R18E,S17	445226	n/a	n/a
71	White Cliffs 71	T9S,R18E,S17	445227	n/a	n/a
72	White Cliffs 72	T9S,R18E,S17	445228	n/a	n/a 🐯
73	White Cliffs 73	T9S,R18E,S18	445229	n/a	
74	White Cliffs 74	T9S,R18E,S18	445230	n/a	1 AZ S
75	White Cliffs 75	T9S,R18E,S18	445231	n/a	× 11/4a S
76	White Cliffs 76	T9S,R18E,S18	445232	n/a	n/a
77	White Cliffs 77	T9S,R18E,S18	445233	n/a	7 n/a ⊆
78	White Cliffs 78	T9S,R18E,S18	445234	n/a	
79	White Cliffs 79	T9S,R18E,S18	445235	n/a	197a 📉
80	White Cliffs 80	T9S,R18E,S18	445236	n/a	n/a
81	White Cliffs 81	T9S,R18E,S17,S18,S20	445237	n/a	n/a
82	White Cliffs 82	T9S,R18E,S17,S20	445238	n/a	n/a
83	White Cliffs 83	T9S,R18E,S17,S20	445239	n/a	n/a
84	White Cliffs 84	T9S,R18E,S17,S20	445240	n/a	n/a
85	White Cliffs 85	T9S,R18E,S19	445241	n/a	n/a
86	White Cliffs 86	T9S,R18E,S19	445242	n/a	n/a
87	White Cliffs 87	T9S,R18E,S19	445243	n/a	n/a
88	White Cliffs 88	T9S,R18E,S19	445244	n/a	n/a
89	White Cliffs 89	T9S,R18E,S19	445245	n/a	n/a
90	White Cliffs 90	T9S,R18E,S19	445246	n/a	n/a

Exhibit A
Unpatented Mining Claims located in the Mammoth Mining District, Pinal County, Arizona
Recorded in the Pinal County Recorder's Office

No.	Claim Name	Township, Range, Section	BLM AMC#	Original Location Book/Page	Amendment Book/Page
91	White Cliffs 91	T9S,R18E,S19	445247	n/a	n/a
92	White Cliffs 92	T9S,R18E,S19,S20	445248	n/a	n/a
93	White Cliffs 93	T9S,R18E,S20	445249	n/a	n/a
94	White Cliffs 94	T9S,R18E,S20	445250	n/a	n/a
95	White Cliffs 95	T9S,R18E,S20	445251	n/a	n/a
96	White Cliffs 96	T9S,R18E,S20	445252	n/a	n/a
97	White Cliffs 97	T9S,R18E,S20	445253	n/a	n/a
98	White Cliffs 98	T9S,R18E,S20	445254	n/a	n/a
99	White Cliffs 99	T9S,R18E,S20	445255	n/a	n/a
100	White Cliffs 100	T9S,R18E,S20	445256	n/a	n/a
101	White Cliffs 101	T9S,R18E,S19	445257	n/a	n/a
102	White Cliffs 102	T9S,R18E,S19	445258	n/a	n/a
103	White Cliffs 103	T9S,R18E,S19	445259	n/a	n/a
104	White Cliffs 104	T9S,R18E,S19	445260	n/a	n/a
105	White Cliffs 105	T9S,R18E,S19	445261	n/a	n/a
106	White Cliffs 106	T9S,R18E,S19	445262	n/a	A Z
107	White Cliffs 107	T9S,R18E,S19	445263	n/a	₽n/a ≧
108	White Cliffs 108	T9S,R18E,S19,S20	445264	n/a 🔀	_n/a
109	White Cliffs 109	T9S,R18E,S20	445265	n/a ≥	n/a
110	White Cliffs 110	T9S,R18E,S20	445266	n/a	Pn/a
111	White Cliffs 111	T9S,R18E,S20	445267	n/a	i/a
112	White Cliffs 112	T9S,R18E,S20	445268	n/a	on/a
113	White Cliffs 113	T9S,R18E,S20	445269	n/a	n/a
114	White Cliffs 114	T9S,R18E,S20	445270	n/a	n/a
115	White Cliffs 115	T9S,R18E,S20	445271	n/a	n/a
116	White Cliffs 116	T9S,R18E,S20	445272	n/a	n/a
117	White Cliffs 117	T9S,R18E,S19	445273	n/a	n/a
118	White Cliffs 118	T9S,R18E,S19	445274	n/a	n/a
119	White Cliffs 119	T9S,R18E,S19	445275	n/a	n/a
120	White Cliffs 120	T9S,R18E,S19	445276	n/a	n/a

Exhibit A
Unpatented Mining Claims located in the Mammoth Mining District, Pinal County, Arizona
Recorded in the Pinal County Recorder's Office

Női	Claim Name	Township, Range, Sections	BLM AMC#	Original Location Book/Page	Amendments Book/Page
121	White Cliffs 121	T9S,R18E,S19 <b>T</b>	445277	n/a	n/a
122	White Cliffs 122	T9S,R18E,S19	445278	n/a	n/a
123	White Cliffs 123	T9S,R18E,S19	445279	n/a	n/a
124	White Cliffs 124	T9S,R18E,S19,S20	445280	n/a	n/a
125	White Cliffs 125	T9S,R18E,S19,S20	445281	n/a	n/a
126	White Cliffs 126	T9S,R18E,S20	445282	n/a	n/a
127	White Cliffs 127	T9S,R18E,S20	445283	n/a	n/a
128	White Cliffs 128	T9S,R18E,S20	445284	n/a	n/a
129	White Cliffs 129	T9S,R18E,S19	445285	n/a	n/a
130	White Cliffs 130	T9S,R18E,S19	445286	n/a	n/a
131	White Cliffs 131	T9S,R18E,S19	445287	n/a	n/a
132	White Cliffs 132	T9S,R18E,S19	445288	n/a	n/a
133	White Cliffs 133	T9S,R18E,S19	445289	n/a	n/a
134	White Cliffs 134	T9S,R18E,S19	445290	n/a	n/a
135	White Cliffs 135	T9S,R18E,S19	445291	n/a	n/a
136	White Cliffs 136	T9S,R18E,S19	445292	n/a	n/a
137	White Cliffs 137	T9S,R18E,S19,S20	445293	n/a	n Pa√a □
138	White Cliffs 138	T9S,R18E,S20	445294	n∕a ∂	π/a ≟
139	White Cliffs 139	T9S,R18E,S20	445295	n/a	
140	White Cliffs 140	T9S,R18E,S20	445296	n/a	n/a
141	White Cliffs 141	T9S,R18E,S19,S30	445297	n/a	nya 📑
142	White Cliffs 142	T9S,R18E,S19,S30	445298	n/a	ııda 🖺
143	White Cliffs 143	T9S,R18E,S19,S30	445299	n/a	-1143M
144	White Cliffs 144	T9S,R18E,S19,S30	445300	n/a	n/a
145	White Cliffs 145	T9S,R18E,S19,S30	445301	n/a	n/a
146	White Cliffs 146	T9S,R18E,S19,S30	445302	n/a	n/a
147	White Cliffs 147	T9S,R18E,S19,S30	445303	n/a	n/a
148	White Cliffs 148	T9S,R18E,S19,S30	445304	n/a	n/a
149	White Cliffs 149	T9S,R18E,S19,S20,S29,S30	445305	n/a	n/a
150	White Cliffs 150	T9S,R18E,S20,S29	445306	n/a	n/a

Exhibit A
Unpatented Mining Claims located in the Mammoth Mining District, Pinal County, Arizona
Recorded in the Pinal County Recorder's Office

No.	Claim Name	Township, Range, Section	BLM AMC#	Original Location Book/Page	Amendment Book/Page
151	White Cliffs 151	T9S,R18E,S20,S29	445307	n/a	n/a
152	White Cliffs 152	T9S,R18E,S20,S29	445308	n/a	n/a
153	White Cliffs 153	T9S,R18E,S30	445309	n/a	n/a
154	White Cliffs 154	T9S,R18E,S30	445310	n/a	n/a
155	White Cliffs 155	T9S,R18E,S30	445311	n/a	n/a
156	White Cliffs 156	T9S,R18E,S30	445312	n/a	n/a
157	White Cliffs 157	T9S,R18E,S30	445313	n/a	n/a
158	White Cliffs 158	T9S,R18E,S30	445314	n/a	n/a
159	White Cliffs 159	T9S,R18E,S30	445315	n/a	n/a
160	White Cliffs 160	T9S,R18E,S30	445316	n/a	n/a
161	White Cliffs 161	T9S,R18E,S29,S30	445317	n/a	n/a
162	White Cliffs 162	T9S,R18E,S29	445318	n/a	n/a
163	White Cliffs 163	T9S,R18E,S29	445319	n/a	n/a
164	White Cliffs 164	T9S,R18E,S29	445320	n/a	n/a
165	White Cliffs 165	T9S,R18E,S30	445321	n/a	n/a
166	White Cliffs 166	T9S,R18E,S30	445322	n/a	n/a
167	White Cliffs 167	T9S,R18E,S30	445323	n/a	n/a
168	White Cliffs 168	T9S,R18E,S30	445324	n/a	n/a
169	White Cliffs 169	T9S,R18E,S29,S30	445325	n/a	n/a
170	White Cliffs 170	T9S,R18E,S29	445326	n/a	n/a
171	White Cliffs 171	T9S,R18E,S29	445327	n/a	n/a
172	White Cliffs 172	T9S,R18E,S29	445328	n/a	n/a
173	White Cliffs 173	T9S,R18E,S29	445329	n/a	n/a
174	White Cliffs 174	T9S,R18E,S29	445330	n/a	n/a

174 claims @ \$155 = \$26,970.00

NO. OF CLAIMS

AMOUNT RECEIPT NO.

INIT.

\*\* BLM-ASO\*\*

Page 6 of 6

PHOENIX, ARIZONA

2018 NOIH Mammoth Mining District

9η : ∀ II 9NY L101

BLM AZ STATE OFFICE

## **United States Department of the Interior Bureau of Land Management**

Receipt

DIV OF LANDS, MINRLS & ENERGY ONE N CENTRAL AVE PHOENIX, AZ 85004 -4427 Phone: 602-417-9200

No:

3932365

Transaction #: 4041936
Date of Transaction: 08/11/2017

CUSTOMER:

PHOENIX CEMENT CO
PO BOX 428
CLARKDALE,AZ 86324-0428 US

LINE #	QTY	DESCRIPTION	REMARKS	UNIT PRICE	TOTAL
1	1.00	LOCATABLE MINERALS / MINING CLAIMS- NOT NEW-UNADJUD,ONE AUTH NO. ONLY / MINING CLAIM MONEY RECEIVED CASES: AMC445157/\$26970.00	2018 MAINT (174)	- n/a -	26970.00
			TOT	AL: \$2	6,970.00

	PAYMENT INFORMATION							
1	AMOUNT:	26970.00	POSTMARKED:	N/A				
	TYPE:	CHECK	RECEIVED:	08/11/2017				
	CHECK NO:	035004		,				
		PHOENIX CEMENT CO 8800 E CHAPARRAL RD SUITE 155 SCOTTSDALE AZ 85250 US						

REMARKS	

This receipt was generated by the automated BLM Collections and Billing System and is a paper representation of a portion of the official electronic record contained therein.

#### **NOTICE!!**

These documents have been scanned!

Do not place un-scanned documents beneath this notice!

Do not remove this notice from this file!

GPO Jacket No. 560-102 Print Order 61540 Rise Business Services, LLC Job=AZ15 9/11/2019



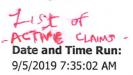
Box Number= AZ15231



Claim Begin-End: AMC445157-AMC445330

5 Miscellaneous





## DEPARTMENT OF THE INTERIOR BUREAU OF LAND MANAGEMENT

#### **Mining Claims**

#### **SERIAL NUMBER INDEX REPORT**

Admin State: AZ

County:	PIN	IAL				
Serial Number	Case Type	Claim Name	Claimant Name	Mer Twn Rng Sec	Subdiv	Count
AMC445165	PLACER	WHITE CLIFFS 9	PHOENIX CEMENT CO DBA SALT RIVER MATERIALS GROUP	14 0090S 0170E 013	NW	PINAL
AMC445166	PLACER	WHITE CLIFFS 10	PHOENIX CEMENT CO DBA SALT RIVER MATERIALS GROUP	14 0090S 0170E 013	NW	PINAL
AMC445167	PLACER	WHITE CLIFFS 11	PHOENIX CEMENT CO DBA SALT RIVER MATERIALS GROUP	14 0090S 0170E 013	NW	PINAL
AMC445168	PLACER	WHITE CLIFFS 12	PHOENIX CEMENT CO DBA SALT RIVER MATERIALS GROUP	14 0090S 0170E 013	NW	PINAL
AMC445169	PLACER	WHITE CLIFFS 13	PHOENIX CEMENT CO DBA SALT RIVER MATERIALS GROUP	14 0090S 0170E 013	NE	PINAL
AMC445170	PLACER	WHITE CLIFFS 14	PHOENIX CEMENT CO DBA SALT RIVER MATERIALS GROUP	14 0090S 0170E 013	NE	PINAL
AMC445171	PLACER	WHITE CLIFFS 15	PHOENIX CEMENT CO DBA SALT RIVER MATERIALS GROUP	14 0090S 0170E 013	NE	PINAL
AMC445172	PLACER	WHITE CLIFFS 16	PHOENIX CEMENT CO DBA SALT RIVER MATERIALS GROUP	14 0090S 0170E 013	NE	PINAL
AMC445173	PLACER	WHITE CLIFFS 17	PHOENIX CEMENT CO DBA SALT RIVER MATERIALS GROUP	14 0090S 0170E 013	SW	PINAL
AMC445174	PLACER	WHITE CLIFFS 18	PHOENIX CEMENT CO DBA SALT RIVER MATERIALS GROUP	14 0090S 0170E 013	SW	PINAL
AMC445175	PLACER	WHITE CLIFFS 19	PHOENIX CEMENT CO DBA SALT RIVER MATERIALS GROUP	14 0090S 0170E 013	SW	PINAL
AMC445176	PLACER	WHITE CLIFFS 20	PHOENIX CEMENT CO DBA SALT RIVER MATERIALS GROUP	14 0090S 0170E 013	SW	PINAL
AMC445177	PLACER	WHITE CLIFFS 21	PHOENIX CEMENT CO DBA SALT RIVER MATERIALS GROUP	14 0090S 0170E 013	SE	PINAL
AMC445178	PLACER	WHITE CLIFFS 22	PHOENIX CEMENT CO DBA SALT RIVER MATERIALS GROUP	14 0090S 0170E 013	SE	PINAL
AMC445179	PLACER	WHITE CLIFFS 23	PHOENIX CEMENT CO DBA SALT RIVER MATERIALS GROUP	14 0090S 0170E 013	SE	PINAL
AMC445180	PLACER		PHOENIX CEMENT CO DBA SALT RIVER MATERIALS GROUP	14 0090S 0170E 013	SE	PINAL

		WHITE CLIFFS 24				
AMC445181	PLACER	WHITE CLIFFS 25	PHOENIX CEMENT CO DBA SALT RIVER MATERIALS GROUP	14 0090S 0170E 013	SW	PINAL
AMC445182	PLACER	WHITE CLIFFS 26	PHOENIX CEMENT CO DBA SALT RIVER MATERIALS GROUP	14 0090S 0170E 013	SW	PINAL
AMC445183	PLACER	WHITE CLIFFS 27	PHOENIX CEMENT CO DBA SALT RIVER MATERIALS GROUP	14 0090S 0170E 013	SW	PINAL
AMC445184	PLACER	WHITE CLIFFS 28	PHOENIX CEMENT CO DBA SALT RIVER MATERIALS GROUP	14 0090S 0170E 013	SW	PINAL
AMC445185	PLACER	WHITE CLIFFS 29	PHOENIX CEMENT CO DBA SALT RIVER MATERIALS GROUP	14 0090S 0170E 013	SE	PINAL
AMC445186	PLACER	WHITE CLIFFS 30	PHOENIX CEMENT CO DBA SALT RIVER MATERIALS GROUP	14 0090S 0170E 013	SE	PINAL
AMC445187	PLACER	WHITE CLIFFS 31	PHOENIX CEMENT CO DBA SALT RIVER MATERIALS GROUP	14 0090S 0170E 013	SE	PINAL
AMC445188	PLACER	WHITE CLIFFS 32	PHOENIX CEMENT CO DBA SALT RIVER MATERIALS GROUP	14 0090S 0170E 013	SE	PINAL
AMC445189	PLACER	WHITE CLIFFS 33	PHOENIX CEMENT CO DBA SALT RIVER MATERIALS GROUP	14 0090S 0170E 024	NW	PINAL
AMC445190	PLACER	WHITE CLIFFS 34	PHOENIX CEMENT CO DBA SALT RIVER MATERIALS GROUP	14 0090S 0170E 024	NW	PINAL
AMC445191	PLACER	WHITE CLIFFS 35	PHOENIX CEMENT CO DBA SALT RIVER MATERIALS GROUP	14 0090S 0170E 024	NW	PINAL
AMC445192	PLACER	WHITE CLIFFS 36	PHOENIX CEMENT CO DBA SALT RIVER MATERIALS GROUP	14 0090S 0170E 024	NW	PINAL
AMC445193	PLACER	WHITE CLIFFS 37	PHOENIX CEMENT CO DBA SALT RIVER MATERIALS GROUP	14 0090S 0170E 024	NE	PINAL
AMC445194	PLACER	WHITE CLIFFS 38	PHOENIX CEMENT CO DBA SALT RIVER MATERIALS GROUP	14 0090S 0170E 024	NE	PINAL
AMC445195	PLACER	WHITE CLIFFS 39	PHOENIX CEMENT CO DBA SALT RIVER MATERIALS GROUP	14 0090S 0170E 024	NE	PINAL
AMC445196	PLACER	WHITE CLIFFS 40	PHOENIX CEMENT CO DBA SALT RIVER MATERIALS GROUP	14 0090S 0170E 024	NE	PINAL
AMC445197	PLACER	WHITE CLIFFS 41	PHOENIX CEMENT CO DBA SALT RIVER MATERIALS GROUP	14 0090S 0170E 024	NE	PINAL
AMC445198	PLACER	WHITE CLIFFS 42	PHOENIX CEMENT CO DBA SALT RIVER MATERIALS GROUP	14 0090S 0170E 024	NE	PINAL
AMC445199	PLACER	WHITE CLIFFS 43	PHOENIX CEMENT CO DBA SALT RIVER MATERIALS GROUP	14 0090S 0170E 024	NE	PINAL
AMC445200	PLACER	WHITE CLIFFS 44	PHOENIX CEMENT CO DBA SALT RIVER MATERIALS GROUP	14 0090S 0170E 024	NE	PINAL

AMC445209	PLACER	WHITE CLIFFS 53	PHOENIX C	CEMENT CO	DBA SALT R	IVER MA	TERIALS GROUP	14 0090S 0180	E 018	NW,SW	PINAL
AMC445217	PLACER	WHITE CLIFFS 61	PHOENIX C	CEMENT CO	DBA SALT R	IVER MA	TERIALS GROUP	14 0090S 0180	E 018	SW	PINAL
AMC445229	PLACER	WHITE CLIFFS 73	PHOENIX C	CEMENT CO	DBA SALT R	IVER MA	TERIALS GROUP	14 0090S 0180	E 018	SW	PINAL
AMC445230	PLACER	WHITE CLIFFS 74	PHOENIX C	CEMENT CO	DBA SALT R	IVER MA	TERIALS GROUP	14 0090S 0180	E 018	SW	PINAL
AMC445231	PLACER	WHITE CLIFFS 75	PHOENIX C	CEMENT CO	DBA SALT R	IVER MA	TERIALS GROUP	14 0090S 0180	E 018	SW	PINAL
AMC445232	PLACER	WHITE CLIFFS 76	PHOENIX C	CEMENT CO	DBA SALT R	IVER MA	TERIALS GROUP	14 0090S 0180	E 018	SW	PINAL
		CLIFFS 77					TERIALS GROUP				PINAL
		CLIFFS 78					TERIALS GROUP				PINAL
		CLIFFS 79					TERIALS GROUP				PINAL
		CLIFFS 80					TERIALS GROUP				PINAL
AMC445237	PLACER	WHITE CLIFFS 81	PHOENIX C	CEMENT CO	DBA SALT R	IVER MA	TERIALS GROUP	14 0090S 0180 14 0090S 0180 14 0090S 0180	E 018	SE	PINAL PINAL PINAL
AMC445241	PLACER	WHITE CLIFFS 85	PHOENIX C	CEMENT CO	DBA SALT R	IVER MA	TERIALS GROUP	14 0090S 0180	E 019	NW	PINAL
		CLIFFS 86					TERIALS GROUP				PINAL
		CLIFFS 87					TERIALS GROUP				PINAL
		CLIFFS 88					TERIALS GROUP				PINAL
		CLIFFS 89					TERIALS GROUP				PINAL
		CLIFFS 90					TERIALS GROUP				PINAL
		CLIFFS 91					TERIALS GROUP				PINAL
		CLIFFS 92						14 0090S 0180	E 020	NW	PINAL PINAL
		CLIFFS 93					TERIALS GROUP				PINAL
AMC445250	PLACER	WHITE CLIFFS 94	PHOENIX C	EMENT CO I	DBA SALT R	IVER MA	TERIALS GROUP	14 0090S 0180	E 020	NW	PINAL

AMC445257	PLACER	WHITE CLIFFS 101	PHOENIX CEMENT CO DBA SALT RIVER MATERIALS GROUP	14 0090S 0180E 019	NW	PINAL
AMC445258	PLACER	WHITE CLIFFS 102	PHOENIX CEMENT CO DBA SALT RIVER MATERIALS GROUP	14 0090S 0180E 019	NW	PINAL
AMC445259	PLACER	WHITE CLIFFS 103	PHOENIX CEMENT CO DBA SALT RIVER MATERIALS GROUP	14 0090S 0180E 019	NW	PINAL
AMC445260	PLACER	WHITE CLIFFS 104	PHOENIX CEMENT CO DBA SALT RIVER MATERIALS GROUP	14 0090S 0180E 019	NE,NW	PINAL
AMC445261	PLACER	WHITE CLIFFS 105	PHOENIX CEMENT CO DBA SALT RIVER MATERIALS GROUP	14 0090S 0180E 019	NE	PINAL
AMC445262	PLACER	WHITE CLIFFS 106	PHOENIX CEMENT CO DBA SALT RIVER MATERIALS GROUP	14 0090S 0180E 019	NE	PINAL
AMC445263	PLACER	WHITE CLIFFS 107	PHOENIX CEMENT CO DBA SALT RIVER MATERIALS GROUP	14 0090S 0180E 019	NE	PINAL
AMC445264	PLACER	WHITE CLIFFS	PHOENIX CEMENT CO DBA SALT RIVER MATERIALS GROUP	14 0090S 0180E 019 14 0090S 0180E 020		PINAL PINAL
AMC445265	PLACER		PHOENIX CEMENT CO DBA SALT RIVER MATERIALS GROUP	14 0090S 0180E 020	NW,SW	PINAL
AMC445273	PLACER	WHITE CLIFFS 117	PHOENIX CEMENT CO DBA SALT RIVER MATERIALS GROUP	14 0090S 0180E 019	NW,SW	PINAL
AMC445274	PLACER	WHITE CLIFFS 118	PHOENIX CEMENT CO DBA SALT RIVER MATERIALS GROUP	14 0090S 0180E 019	NW,SW	PINAL
AMC445275	PLACER	WHITE CLIFFS 119	PHOENIX CEMENT CO DBA SALT RIVER MATERIALS GROUP	14 0090S 0180E 019	NW,SW	PINAL
AMC445276	PLACER	WHITE CLIFFS 120	PHOENIX CEMENT CO DBA SALT RIVER MATERIALS GROUP	14 0090S 0180E 019	NE,NW,SW,SE	PINAL
AMC445277	PLACER	WHITE CLIFFS 121	PHOENIX CEMENT CO DBA SALT RIVER MATERIALS GROUP	14 0090S 0180E 019	NE,SE	PINAL
AMC445283	PLACER	WHITE CLIFFS 127	PHOENIX CEMENT CO DBA SALT RIVER MATERIALS GROUP	14 0090S 0180E 020	SW	PINAL
AMC445284	PLACER	WHITE CLIFFS 128	PHOENIX CEMENT CO DBA SALT RIVER MATERIALS GROUP	14 0090S 0180E 020	SW	PINAL
AMC445285	PLACER	WHITE CLIFFS 129	PHOENIX CEMENT CO DBA SALT RIVER MATERIALS GROUP	14 0090S 0180E 019	SW	PINAL
AMC445286	PLACER	WHITE CLIFFS 130	PHOENIX CEMENT CO DBA SALT RIVER MATERIALS GROUP	14 0090S 0180E 019	SW	PINAL
AMC445287	PLACER	WHITE CLIFFS 131	PHOENIX CEMENT CO DBA SALT RIVER MATERIALS GROUP	14 0090S 0180E 019	SW	PINAL
		CLIFFS 132	PHOENIX CEMENT CO DBA SALT RIVER MATERIALS GROUP			PINAL
AMC445289	PLACER	WHITE CLIFFS 133	PHOENIX CEMENT CO DBA SALT RIVER MATERIALS GROUP	14 0090S 0180E 019	SW,SE	PINAL
AMC445290	PLACER		PHOENIX CEMENT CO DBA SALT RIVER MATERIALS GROUP	14 0090S 0180E 019	SE	PINAL

		WHITE CLIFFS 134											
AMC445291	PLACER	WHITE CLIFFS 135	PHOENIX	CEMENT (	CO DBA S	ALT RI	iver ma	ERIALS GROU	JP 1	.4 0090S 0180E 01	9 SE		PINAL
AMC445292	PLACER	WHITE CLIFFS 136	PHOENIX	CEMENT (	CO DBA S	ALT RI	iver ma <sup>-</sup>	ERIALS GROU	JP 1	.4 0090S 0180E 01	9 SE		PINAL
AMC445293	PLACER	CLIFFS	PHOENIX	CEMENT (	CO DBA S	ALT RI	IVER MA	ERIALS GROU		14 0090S 0180E 01 14 0090S 0180E 02			PINAL PINAL
AMC445294	PLACER	WHITE CLIFFS 138	PHOENIX	CEMENT (	CO DBA S	SALT RI	iver ma	ERIALS GROU	JP 1	14 0090S 0180E 02	0 SW	I	PINAL
AMC445295	PLACER	WHITE CLIFFS 139	PHOENIX	CEMENT (	CO DBA S	ALT RI	IVER MA	ERIALS GROU	JP 1	14 0090S 0180E 02	0 SW	I	PINAL
AMC445296	PLACER	WHITE CLIFFS 140	PHOENIX	CEMENT (	CO DBA S	SALT RI	iver ma	TERIALS GROU	JP 1	14 0090S 0180E 02	0 SW	1	PINAL
AMC445297	PLACER	WHITE CLIFFS	PHOENIX	CEMENT (	CO DBA S	ALT RI	IVER MA	TERIALS GROU		14 0090S 0180E 01 14 0090S 0180E 03			PINAL PINAL
AMC445298	PLACER		PHOENIX	CEMENT (	CO DBA S	SALT RI	IVER MA	TERIALS GROU		14 0090S 0180E 01 14 0090S 0180E 03			PINAL PINAL
AMC445299	PLACER		PHOENIX	CEMENT (	CO DBA S	SALT RI	IVER MA	TERIALS GROU		14 0090S 0180E 01 14 0090S 0180E 03			PINAL PINAL
AMC445300	PLACER		PHOENIX	CEMENT (	CO DBA S	SALT RI	IVER MA	TERIALS GROU		14 0090S 0180E 01 14 0090S 0180E 03			PINAL PINAL
AMC445301	PLACER		PHOENIX	CEMENT (	CO DBA S	SALT RI	IVER MA	TERIALS GROU		14 0090S 0180E 01 14 0090S 0180E 03			PINAL PINAL
AMC445302	PLACER		PHOENIX	CEMENT (	CO DBA S	SALT RI	IVER MA	TERIALS GROU		14 0090S 0180E 01 14 0090S 0180E 03			PINAL PINAL
AMC445303	PLACER		PHOENIX	CEMENT (	CO DBA S	SALT RI	IVER MA	TERIALS GROU		14 0090S 0180E 01 14 0090S 0180E 03			PINAL PINAL
AMC445304	PLACER		PHOENIX	CEMENT (	CO DBA S	SALT RI	IVER MA	TERIALS GROU		14 0090S 0180E 01 14 0090S 0180E 03			PINAL PINAL
AMC445305	PLACER		PHOENIX	CEMENT (	CO DBA S	SALT RI	IVER MA	TERIALS GROU		14 0090S 0180E 01 14 0090S 0180E 02			PINAL PINAL
		נדד.								14 0090S 0180E 02 14 0090S 0180E 03			PINAL PINAL

NO WARRANTY IS MADE BY BLM FOR USE OF THE DATA FOR PURPOSES NOT INTEN

AMC 445157

# UNITED STATES DEPARTMENT OF INTERIOR BUREAU OF LAND MANAGEMENT

#### Relinquishment of Arizona Mining Claim(s)

n	-	Alizona Willing C	. ,		
I(We) Print name	rett Lindsay, Director, En	vironmental & Energy,	Phoenix C	ement Com	pany
Signature	Met dis				
Hereby relinquish an	d abandon all right, title, an	d interest in the following	g described	mining clain	n(s):
AMC Number	Legal description of claim location: (Township, Range, Section and quarter section)	Dates of Original locations	where re County	e and Page ecorded: of	
445157-164					
445201-208	(See Exh	ibit A)			
445210-216	(See Exil	ibit A)			
445218-228					
445238-240		The state of the s		-0 =	2
445251-256				OE N	AZR
445266-272				6 2 3	ECE!
445278 - 282; Date: August 23	445306-330 , 2018	AC 311 ENTERED AUG	2 3 2010	HOENIX, ARIZONA	VED OFFICE
State of:Arizona	ı		2 3 2010	NA OB	CE
County of:Marico	opa				
On this 23rd	Day of Augus	t, in the y	year201	.8	
		, a notary			eared
Brett Lindsay	1	, known to me (or p			
NA	to be the pers	on whose name is subscri	ibed to the	within instru	ment,
and acknowledged tha	nt he (she or they) executed	the same.			
Motary Mai My Cor	ember 11, 2021 W	athy M= Co	State of	_	
		Arizona			
	Cou	inty of Marica	Ma_		
My commission expire	es: Lent 11 208				

Exhibit A
Relinquished Unpatented Mining Claims located in the Mammoth Mining District, Pinal County, Arizona
Recorded in the Pinal County Recorder's Office

No.	Claim Name	Township, Range, Section	BLM AMC#	Pinal County Fee No.	Amendment Book/Page
1	White Cliffs 1	T9S,R17E,S13	445157	2017-057721	n/a
2	White Cliffs 2	T9S,R17E,S13	445158	2017-057722	n/a
3	White Cliffs 3	T9S,R17E,S13	445159	2017-057723	n/a
4	White Cliffs 4	T9S,R17E,S13	445160	2017-057724	n/a
5	White Cliffs 5	T9S,R17E,S13	445161	2017-057725	n/a
6	White Cliffs 6	T9S,R17E,S13	445162	2017-057726	n/a
7	White Cliffs 7	T9S,R17E,S13	445163	2017-057727	n/a
8	White Cliffs 8	T9S,R17E,S13	445164	2017-057728	n/a
9	White Cliffs 45	T9S,R18E,S18	445201	2017-057765	n/a
10	White Cliffs 46	T9S,R18E,S18	445202	2017-057766	n/a
11	White Cliffs 47	T9S,R18E,S18	445203	2017-057767	n/a
12	White Cliffs 48	T9S,R18E,S18	445204	2017-057768	n/a
13	White Cliffs 49	T9S,R18E,S18	445205	2017-057769	n/a
14	White Cliffs 50	T9S,R18E,S18	445206	2017-057770	n/a
15	White Cliffs 51	T9S,R18E,S18	445207	2017-057771	n/a
16	White Cliffs 52	T9S,R18E,S18	445208	2017-057772	n/a
17	White Cliffs 54	T9S,R18E,S18	445210	2017-057774	n/a
18	White Cliffs 55	T9S,R18E,S18	445211	2017-057775	n/a
19	White Cliffs 56	T9S,R18E,S18	445212	2017-057776	n/a
20	White Cliffs 57	T9S,R18E,S18	445213	2017-057777	n/a
21	White Cliffs 58	T9S,R18E,S18	445214	2017-057778	n/a
22	White Cliffs 59	T9S,R18E,S18	445215	2017-057779	n/a
23	White Cliffs 60	T9S,R18E,S18	445216	2017-057780	n/a
24	White Cliffs 62	T9S,R18E,S18	445218 \	2017-057782	n/a
25	White Cliffs 63	T9S,R18E,S18	445219	2017-057783	n/a
26	White Cliffs 64	T9S,R18E,S18	445220	2017-057784	n/a
27	White Cliffs 65	T9S,R18E,S18	445221	2017-057785	n/a
28	White Cliffs 66	T9S,R18E,S18	445222	2017-057786	n/a
29	White Cliffs 67	T9S,R18E,S18	445223	2017-057787	n/a
30	White Cliffs 68	T9S,R18E,S18	445224	2017-057788	n/a

Page 1 of 3

PHOEMIX, ARIZONA

1010 VIC 53 V 10: 03

FINAL AZ STATE OFFICE RECEIVED

Exhibit A
Relinquished Unpatented Mining Claims located in the Mammoth Mining District, Pinal County, Arizona
Recorded in the Pinal County Recorder's Office

No.	Claim Name	Township, Range, Section	BLM AMC#	Pinal County Fee No.	Amendment Book/Page
31	White Cliffs 69	T9S,R18E,S17,S18	445225	2017-057789	n/a
32	White Cliffs 70	T9S,R18E,S17	445226	2017-057790	n/a
33	White Cliffs 71	T9S,R18E,S17	445227	2017-057791	n/a
34	White Cliffs 72	T9S,R18E,S17	445228	2017-057792	n/a
35	White Cliffs 82	T9S,R18E,S17,S20	445238	2017-057802	n/a
36	White Cliffs 83	T9S,R18E,S17,S20	445239	2017-057803	n/a
37	White Cliffs 84	T9S,R18E,S17,S20	445240	2017-057804	n/a
38	White Cliffs 95	T9S,R18E,S20	445251	2017-057815	n/a
39	White Cliffs 96	T9S,R18E,S20	445252	2017-057816	n/a
40	White Cliffs 97	T9S,R18E,S20	445253	2017-057817	n/a
41	White Cliffs 98	T9S,R18E,S20	445254	2017-057818	n/a
42	White Cliffs 99	T9S,R18E,S20	445255	2017-057819	n/a
43	White Cliffs 100	T9S,R18E,S20	445256	2017-057820	n/a
44	White Cliffs 110	T9S,R18E,S20	445266	2017-057831	n/a
45	White Cliffs 111	T9S,R18E,S20	445267	2017-057832	n/a
46	White Cliffs 112	T9S,R18E,S20	445268	2017-057833	n/a
47	White Cliffs 113	T9S,R18E,S20	445269	2017-057834	n/a
48	White Cliffs 114	T9S,R18E,S20	445270	2017-057835	n/a
49	White Cliffs 115	T9S,R18E,S20	445271	2017-057836	n/a
50	White Cliffs 116	T9S,R18E,S20	445272	2017-057837	n/a
51	White Cliffs 122	T9S,R18E,S19	445278	2017-057843	n/a
52	White Cliffs 123	T9S,R18E,S19	445279	2017-057844	n/a
53	White Cliffs 124	T9S,R18E,S19,S20	445280	2017-057845	n/a
54	White Cliffs 125	T9S,R18E,S19,S20	445281	2017-057846	n/a
55	White Cliffs 126	T9S,R18E,S20	445282	2017-057847	n/a
56	White Cliffs 150	T9S,R18E,S20,S29	445306 \	2017-057871	n/a
57	White Cliffs 151	T9S,R18E,S20,S29	445307	2017-057872	n/a
58	White Cliffs 152	T9S,R18E,S20,S29	445308	2017-057873	n/a
59	White Cliffs 153	T9S,R18E,S30	445309	2017-057874	n/a
60	White Cliffs 154	T9S,R18E,S30	445310	2017-057875	n/a

Page 2 of 3

PHOENIX, ARIZONA

1018 AUG 23 A 10: 03

BECEINED RECEICE

Exhibit A
Relinquished Unpatented Mining Claims located in the Mammoth Mining District, Pinal County, Arizona Recorded in the Pinal County Recorder's Office

No.	Claim Name	Township, Range, Section	BLM AMC#	Pinal County Fee No.	Amendment Book/Page
61	White Cliffs 155	T9S,R18E,S30	445311	2017-057876	n/a
62	White Cliffs 156	T9S,R18E,S30	445312	2017-057877	n/a
63	White Cliffs 157	T9S,R18E,S30	445313	2017-057878	n/a
64	White Cliffs 158	T9S,R18E,S30	445314	2017-057879	n/a
65	White Cliffs 159	T9S,R18E,S30	445315	2017-057880	n/a
66	White Cliffs 160	T9S,R18E,S30	445316	2017-057881	n/a
67	White Cliffs 161	T9S,R18E,S29,S30	445317	2017-057882	n/a
68	White Cliffs 162	T9S,R18E,S29	445318	2017-057883	n/a
69	White Cliffs 163	T9S,R18E,S29	445319	2017-057884	n/a
70	White Cliffs 164	T9S,R18E,S29	445320	2017-057885	n/a
71	White Cliffs 165	T9S,R18E,S30	445321	2017-057886	n/a
72	White Cliffs 166	T9S,R18E,S30	445322	2017-057887	n/a
73	White Cliffs 167	T9S,R18E,S30	445323	2017-057888	n/a
74	White Cliffs 168	T9S,R18E,S30	445324	2017-057889	n/a
75	White Cliffs 169	T9S,R18E,S29,S30	445325	2017-057890	n/a
76	White Cliffs 170	T9S,R18E,S29	445326	2017-057891	n/a
77	White Cliffs 171	T9S,R18E,S29	445327	2017-057892	n/a
78	White Cliffs 172	T9S,R18E,S29	445328	2017-057893	n/a
79	White Cliffs 173	T9S,R18E,S29	445329	2017-057894	n/a
80	White Cliffs 174	T9S,R18E,S29	445330	2017-057895	n/a

PHOENIX, ARIZONA

#### TOWNSHIP 9 SOUTH RANGE 17 EAST OF THE GILA AND SALT RIVER MERIDIAN, ARIZONA

PINAL COUNTY
TUCSON FIELD OFFICE

STATUS OF PUBLIC DOMAIN LAND AND MINERAL TITLES

4 39.26	3 39.72   2 40.01   1 40.31	4 40.48   3 40.50   2 40.52   1 40.54	4 40.52 3 40.45 2 40.38 1 40.31	40.27   3 40.28   2 40.30   1 40.31	4 40.36 3 40.38 2 40.41 1 40.43	4 40.41 3 40.29 2 40.18 1 40.06
	1 1		1	1072937 0/C AN MIN	_ + + + -	
5 39.86						
6 39,76	6	5	1131528 D/C 94364 4 278	3	2	1
				979034 0/C		
7 39.67						(Min Only) 02-87-0038
1 39.62			17 D/C 251	1.	SG 2/14/1912	1111089 D/C All Min
39.02				1		
2 39.63			101			
	7		99	810		
3 39.63	,	-8	9	10-1	. 11	12
4 39.64				1		
			1421 0/C 100	914391	02-85-0040 0/C	×
1 39.65			0/0 100	363 914391	0/0	75674
				1		1 7 3 5 6 7 8
2 39.67				PHX 086636		9 10 11 12 17 14 16
3 39.69	18	17	16	15 676	571	1 1 1 1
			,	538561 0/C	(Nn Only) 02-87-0038 1115334 0/C Al Min	17 18 19 20 21 22 23 24
4 39.71	(Nin Only) 02-87-0038			0/0	D/C AN MIN	000
# 49 D/C 1 39.74	1112869 D/C All Min		5G 2/14/1912	505233 D/C 624	514 1081891 D/C	25 26 28 29 30 31 32
	-				1	33 34 35 36 37 38 39 40
2 39.77						
3 39.80	19			817	425 07 291	41 42 43 44
3 39.60		20	21 .	22-	23	1 1 1 1
4 39.83			(Win lat Only)		(Nin Int Only)	859014 D/C
	200		(Min Int Only) 02-63-0045 D/C 06 1112859		(Min Int Only) 02-83-0045 0/t: 00	
1 39.82			1112859 D/C At Min		1108729 0/C AS Win 529	
2 39.79						009 0/C.
2 38.78						
3 39.75	30	29	28	27	26	551 461
				1		
4 39.72					(Min Int Only) 02-83-0045 0/C OS	(Min Int Only) 02-83-0045 0/C OG
1 39.62					1/11442 D/C AV Win	1115334 0/C AN Win 404
2 39.47	1					
	31					
3 39.31	1	32	33	34	35	36
4 39.16	(Min Int Only)		(Wh int Only)			
	(Win Int Only) 02-85-0049 1108729 0/C All Win		(Wh Int Only) 62-83-0045 0/C OG 1108729		(Nin Int Caly) (Nin Int Caly) 02-83-0045 02-83-0045 0/C OG 0/C OG	
L	D/C All Min	5G 2/14/1912	D/C All Was		1109038 1114102 D/C AN Win D/C AN Win	SG 2/14/1912

RESURVEY		ORIGINAL SURVEY			
TRACT NO	T	R	SEC	SUBDIVISION	
	-	-	1		
		-			
			-		
	-	-	-		
	-				

FOR ORDERS AFFECTING DISPOSAL OR USE OF UNIDENTIFIED LANDS WITHDRAWN FOR CLASSIFICATION, MINERALS, WATER AND/OR OTHER PUBLIC PURPOSES,
REFER TO INDEX OF MISCELLANEOUS DOCUMENTS.

SCALE in chains 10 5 0 10 20 50 6 WARRING STATEMENT
This plot is the Bureou's Record of Title, and should be used only as a graphic despity of the tentity burney data. Records hereand on a reflect little changes which may have been affected by lateral movements of rives or other bedies all valer. Relate to the couldyfull serveys the reflictal survey sitematics.

CURRENT TO NW GSR Mer
6-24-2014 ACAD . T 9 S
R 17 E

#### TOWNSHIP 9 SOUTH RANGE 18 EAST OF THE GILA AND SALT RIVER MERIDIAN, ARIZONA

PINAL COUNTY

STATUS OF PUBLIC DOMAIN LAND AND MINERAL TITLES

4 35.16   3 31.82   2 31.70   1 31.68   4 31.42   3 31.24   2 31.05   1 30.85   4 30.72   3 30.66   2 30.59   1 30.51	4 30.48   3 30.50   2 30.51   1 30.51   4 30.45   3 30.33   2 3	0.20   1.30.06   4.29.95   3.29.67   2.29.78   1.29.68
	+ + + + + + + + + + + + + + + + + + +	
5 44.25		
		02-06-0040 0/C
5 44.47 - 6 5	3 2	1
7 44.69		
	SG 1/24/11	45
1 44.72		
Z 44.55 —		( 21893
		0/t At Mh 12
3 44 39 - 7 8 9	10 11	
		A 21892
4 44.22		
1 43.82	If I	
	1 21221	
2 42 PE 1 1 1 1 1 1 1 1 1 1 1 1 1 1 1 1 1 1	A 21691	
55 JY 17 Ste 3 7 St (1 )		
3.41,69 1 18 17	15 14	13
		A 21892
(c) 32 2) (A) (5) (20 20 20 64 27) 12 72 14.90 (3.46.3) [8.46.97 17.45.82		
		15
13 74 15 76 77 73 77 80 1 4 8 33 88 SS 1/24/1945		
6 38 48   5 3900   4 3960   5 38,74   1 43.42		
82 82 82 48 34 40 11 12 45 46 42 40 64 73 44 12		
7 38.67 B 39.96 9 39.14 10 39.27 A 21991	*	
10 10 10 10 10 10 10 10 10 10 10 10 10 1	22 23*	24
1 38 88		2.
10 18 19 19 19 19 19 19 19 19 19 19 19 19 19		
2 38.88		
2 30.80 - 3 44.21 (4 45.35 4 45.75 5 45.86 6 45.92 ] 45.96 [2 45.92 ] 3 45.85 4 45.77		
38.90 cl 5 7 5 5 5 5 5 5 5 5 5 4 40.64 11 40.64		
103 1 S. 100 E 2 E 3 570 E 10 100 F 1004 10 30.16 1 30.60 72 35.82 73 36.00 74 36.17	- (	
3 30,990	27 ( 26	25
A 19149 TA ATOMA		
4 39.00		
4 39.00 PHIX 0868.36		
1 32.03		
833		
2 39.04 PHIX 006642		
3. 39.06 31 566 A 21969PT 32 33	34 35	36
(Vin Int Only) 02-83-0045  WD Recon As Win		
4 39.07	A 17846 30	
1114107 A 2136807 A7A 35716 D/C A8 Min 121 A8 Min 20 50 2/14/1912	02-85-0040	SG 1/24/1945

INDEX	10	SE	GREGA	TED TRACTS
RESURVEY		ORIGINAL SURVEY		
TRACT NO	Т	R	SEC	SUBDIVISION
	-			
	-	-	-	
	-	-	-	
	-	-	-	
	-		1	

FOR ORDERS AFFECTING DISPOSAL OF USE OF UNIVERTIFIED LANDS WITHOUTHAN FOR CLASSIFICATION, MINERALS, MATER AND/DR OTHER PUBLIC PURPOSES, REFER TO INDEX OF MISCELLAMEOUS DOCUMENTS.

32'35'56"N 110'26'54"W

SCALE in choins 10 5 0 10 20 30 60

WARRANG STATEMENT
This plot is the Bureou's Record of Rite, and should be used only as a graphic display of the toenship survey deta. Records haren do not reflect title changes which may have been effected by lateral movements of rivers or other backers.

CURRENT TO NW GSR Mer

5-8-2017 ACAD T 9 S
R 18 E

#### **NOTICE!!**

These documents have been scanned!

Do not place un-scanned documents beneath this notice!

Do not remove this notice from this file!

GPO Jacket No. 560-102 Print Order 61540 Rise Business Services, LLC Job=AZ15 9/11/2019



Box Number= AZ15231



Claim Begin-End: AMC445157-AMC445330

6 Location Notices-Amendments and Supporting Documents

## MINING CLAIM STATUS REPORT

Data Entered: 8/9/17 Ro	MTP Checked By: 8 9 17 RA
	GEO Checked By: 8/9/17 Rang
LEAD SERIAL NUMBER: AMC 4	45157 thru AMC 445330
NUMBER OF CLAIMS & TYPE:	CHARGES:
LODE	Processing Fee @ $$20 = $3480$
174 PLACER	Location Fee @ \$37 = \$ 6 438
ASSOCIATION PLACER	Maintenance Fee @ \$155 = $\frac{$26970}{}$
MILL SITE	Add'l Maint Fee for Assoc Placer = \$
TUNNEL SITE	SUBTOTAL \$3688
TOTAL ACREAGE: 20,00 P	Per ClaimOther Fees \$
(Placer Only)	Other Fees \$
NUMBER OF LOCATORS:	TOTAL \$
DOCUMENTS RECEIVED VIA: Over-the	e-Counter [X] Mail [] TIMELY FILED: Yes [X] No []  R 17 E SEC 13 24
T 95	R 18E SEC 18, 17, 20, 19, 30, 29
T	R SEC
T	R SEC F
BLM [ ] FOREST SERVICE [ WILDERNESS AREA [ ]	] SUBJ TO PL 359: Yes [ ] No [ ]
SPLIT ESTATE: N/A [ ] SX [ ] SRHA [ ] Was prope	PX [ ] OTHER [ ]er Notice filed if located on SHRA Land? Yes [ ] No [ ]
RECONVEYED MINERALS ON BLM LAND	REQUIRE OPENING ORDER FROM 1944 TO 1993:
Open to Entry On	N/A [ ]
	PARTIALLY VOID [ ] PVT MINERALS [ ] WITHDRAWN LANDS [ ]
[ ] Claimant acknowledges that portions o	of the following claim(s) site(s) may be void or voidable.
Printed Name of Claimant	Signature of Claimant
********	******FINAL ADJUDICATION************
	ATE Completed 5/8/18 INITIALS IN

## PHOENIX CEMENT CO

When recorded, Mail to: Robert Prouty Phoenix Cement Company P.O. Box 428 Clarkdale, AZ 86324

## **Notice of Mining Location - Placer Claim**

Notice is hereby given that the **WHITE CLIFFS 1** placer mining claim has been located by Phoenix Cement Company, a Division of the Salt River Pima Maricopa Indian Community, a Federally-recognized Indian Tribe, doing business as Salt River Materials Group whose current mailing address is: P.O. Box 428, Clarkdale, AZ 86324.

The claim is located in the Mammoth Mining District, Pinal County, Arizona, and lies within the northwest quarter of Section 13, Township 9 South, Range 17 East of the Gila and Salt River Meridian. The course of the claim is North to South.

The claim is marked by five substantial posts; one post at the location monument and one post at each corner. All monuments are appropriately labeled  $1 \frac{1}{2}$ " x  $1 \frac{1}{2}$ " wood posts extending 4 feet above the ground. The location monument is set inside the southeast corner of the claim, approximately 3.5 feet west of the East line and 3.5 feet north of the South line of the claim.

Commencing at a 1939 GLO brass cap at the southeast corner of said section 13, thence N89°42'59"W a distance of 4,698.49 feet along the south line of section 13; thence N00°00'00"W a distance of 3,825.26 feet to a post, the location monument; thence S45°00'00"E a distance of 5.00 feet to a post; the southeast corner of the claim and THE POINT OF BEGINNING; thence N00°57'29"W a distance of 1,274.16 feet to a post; thence S88°47'52"W a distance of 652.48 feet to a post; thence S00°51'24"E a distance of 1,269.55 feet to a post; thence N89°12'06"E a distance of 654.73 feet to a post, THE POINT OF BEGINNING. Said claim has an area of 19.08 Acres+/- more or less.

The undersigned agent claims the ground as described above and set forth on the attached map of White Cliffs 1 in Section 13, Township 9 South, Range 17 East of the Gila and Salt River Meridian.

Located and posted on the ground this  $\frac{23^{-4}}{}$  day of May, 201

Locator

Phoenix Cement Company (Owner)

Martin I State of Country

Martin T. Etcheverry, RLS (Agent)

BLM AZ STATE OFFIC

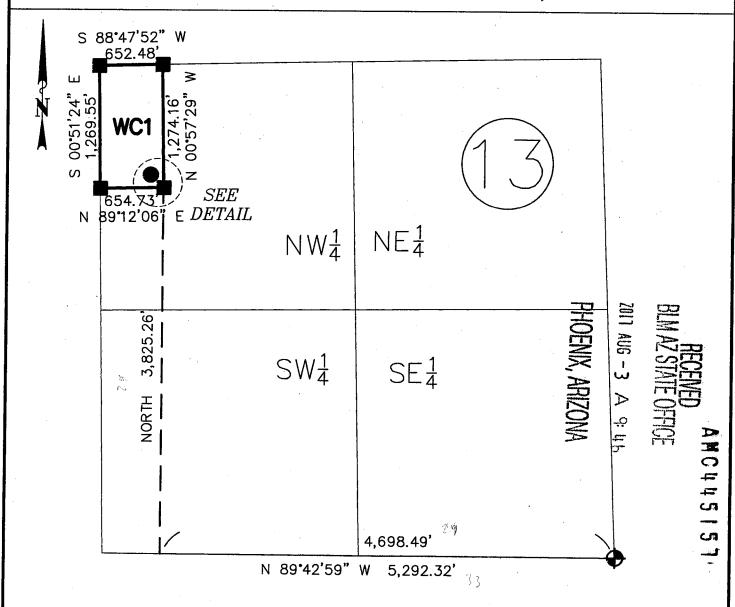
## WHITE CLIFFS 1

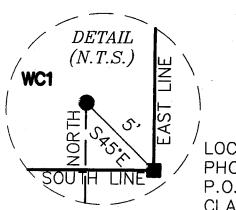
PLACER MINING CLAIM

MAMMOTH MINING DISTRICT, PINAL COUNTY, ARIZONA

LOCATED IN THE NW1, OF SECTION 13, TOWNSHIP 9 SOUTH, RANGE 17

EAST OF THE GILA AND SALT RIVER MERIDIAN, ARIZONA





#### \*\*\* *LEGEND* \*\*\*

- LOCATION MONUMENT 1.5"X1.5" POST WITH PLASTIC BOTTLE ATTACHED CONTAINING THE LOCATION NOTICE
- - 1.5"X1.5" WOOD POST
- → 1939 GLO BRASS CAP SE CORNER SECTION 13

CLAIM ACREAGE = 19.08+/- ACRES

LOCATOR
PHOENIX CEMENT COMPANY
P.O. BOX 428
CLARKDALE, ARIZONA 86324

SCALE: 1" = 1000' 0 500 1000 2000 When recorded, Mail to: Robert Prouty Phoenix Cement Company P.O. Box 428 Clarkdale, AZ 86324

## **Notice of Mining Location - Placer Claim**

Notice is hereby given that the **WHITE CLIFFS 2** placer mining claim has been located by Phoenix Cement Company, a Division of the Salt River Pima Maricopa Indian Community, a Federally-recognized Indian Tribe, doing business as Salt River Materials Group whose current mailing address is: P.O. Box 428, Clarkdale, AZ 86324.

The claim is located in the Mammoth Mining District, Pinal County, Arizona, and lies within the northwest quarter of Section 13, Township 9 South, Range 17 East of the Gila and Salt River Meridian. The course of the claim is North to South.

The claim is marked by five substantial posts; one post at the location monument and one post at each corner. All monuments are appropriately labeled  $1\,\%$ " x  $1\,\%$ " wood posts extending 4 feet above the ground. The location monument is set inside the southwest corner of the claim, approximately 3.5 feet east of the West line and 3.5 feet north of the South line of the claim.

The claim is 1,320 feet or less in the North South direction and 660 feet or less in the East West direction and more particularly described as follows:

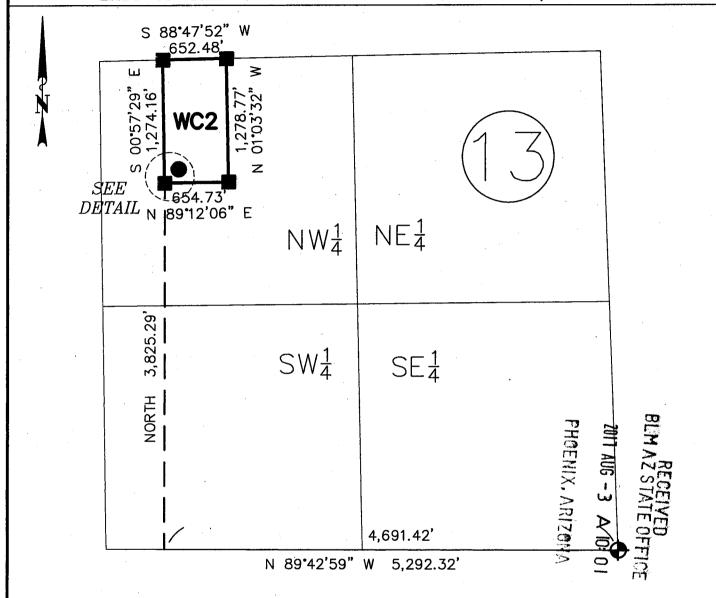
Commencing at a 1939 GLO brass cap at the southeast corner of said section 13, thence N89°42'59"W a distance of 4,691.42 feet along the south line of section 13 thence N00°00'00"W a distance of 3,825.29 feet to a post, the location monument, thence S45°00'00"W a distance of 5.00 feet to a post at the southwest corner of the claim and THE POINT OF BEGINNING; thence N89°12'06"E a distance of 654.73 feet to a post; thence N01°03'32"W a distance of 1,278.77 feet to a post; thence S88°47'52"W a distance of 652.48 feet to a post; thence S00°57'29"E a distance of 1,274.16 feet to THE POINT OF BEGINNING. Said claim has an area of 19.15 Acres+/- more or less.

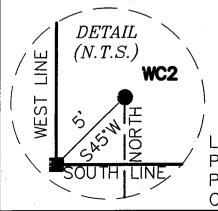
map of White Cliffs 2 in Section 13, Towns			
Meridian.	, and an arrange are a second and a second and a second are	PHO	3
		AUG EXII	AZ S
Located and posted on the ground this $2$	3 <u>rd</u> day of May, 2017	× -3	STAT
		RP >	
Locator	Witer to theyong	<u> </u>	T
Phoenix Cement Company (Owner)	Martin T. Etcheverry, RLS (Agent)	> 0	୍ଲ

#### WHITE CLIFFS 2

PLACER MINING CLAIM

MAMMOTH MINING DISTRICT, PINAL COUNTY, ARIZONA
LOCATED IN THE NW1, OF SECTION 13, TOWNSHIP 9 SOUTH, RANGE 17
EAST OF THE GILA AND SALT RIVER MERIDIAN, ARIZONA






#### \*\*\* LEGEND \*\*\*

- LOCATION MONUMENT 1.5"X1.5" POST WITH PLASTIC BOTTLE ATTACHED CONTAINING THE LOCATION NOTICE
- - 1.5"X1.5" WOOD POST
- → 1939 GLO BRASS CAP SE CORNER SECTION 13

CLAIM ACREAGE = 19.15+/- ACRES

LOCATOR
PHOENIX CEMENT COMPANY
P.O. BOX 428
CLARKDALE, ARIZONA 86324

SCALE: 1" = 1000



When recorded, Mail to: Robert Prouty Phoenix Cement Company P.O. Box 428 Clarkdale, AZ 86324

#### **Notice of Mining Location - Placer Claim**

Notice is hereby given that the **WHITE CLIFFS 3** placer mining claim has been located by Phoenix Cement Company, a Division of the Salt River Pima Maricopa Indian Community, a Federally-recognized Indian Tribe, doing business as Salt River Materials Group whose current mailing address is: P.O. Box 428, Clarkdale, AZ 86324.

The claim is located in the Mammoth Mining District, Pinal County, Arizona, and lies within the northwest quarter of Section 13, Township 9 South, Range 17 East of the Gila and Salt River Meridian. The course of the claim is North to South.

The claim is marked by five substantial posts; one post at the location monument and one post at each corner. All monuments are appropriately labeled  $1 \frac{1}{2}$ " x  $1 \frac{1}{2}$ " wood posts extending 4 feet above the ground. The location monument is set inside the southeast corner of the claim, approximately 3.5 feet west of the East line and 3.5 feet north of the South line of the claim.

The claim is 1,320 feet or less in the North South direction and 660 feet or less in the East West direction and more particularly described as follows:

Commencing at a 1939 GLO brass cap at the southeast corner of said section 13, thence N89°42'59"W a distance of 3,389.15 feet along the south line of section 13 thence N00°00'00"W a distance of 3,849.98 feet to a post, the location monument thence S45°00'00"E a distance of 5.00 feet to a post at the southeast corner of the claim and THE POINT OF BEGINNING; thence N01°09'32"W a distance of 1,283.38 feet to a post; thence S88°47'52"W a distance of 652.48 feet to a post; thence S01°03'32"E a distance of 1,278.77 feet to a post; thence N89°12'06"E a distance of 654.73 feet to THE POINT OF BEGINNING. Said claim has an area of 19.22 Acres+/- more or less.

The undersigned agent claims the ground as described above and set forth on the attached map of White Cliffs 3 in Section 13, Township 9 South, Range 17 East of the Gilaand Salt River Meridian.

Located and posted on the ground this 23<sup>rd</sup> day of May, 20

Locator

Phoenix Cement Company (Owner)

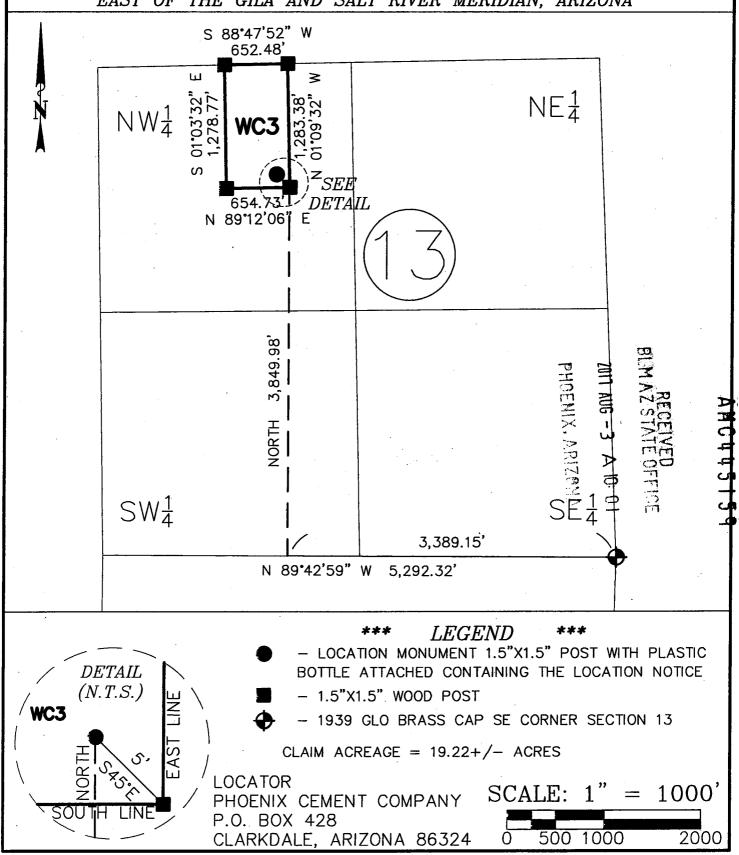
11 th 12/1

Martin T. Etcheverry, RLS (Agent)

## WHITE CLIFFS 3

PLACER MINING CLAIM

MAMMOTH MINING DISTRICT, PINAL COUNTY, ARIZONA
LOCATED IN THE NW1, OF SECTION 13, TOWNSHIP 9 SOUTH, RANGE 17
EAST OF THE GILA AND SALT RIVER MERIDIAN, ARIZONA



When recorded, Mail to: Robert Prouty Phoenix Cement Company P.O. Box 428 Clarkdale, AZ 86324

#### **Notice of Mining Location - Placer Claim**

Notice is hereby given that the **WHITE CLIFFS 4** placer mining claim has been located by Phoenix Cement Company, a Division of the Salt River Pima Maricopa Indian Community, a Federally-recognized Indian Tribe, doing business as Salt River Materials Group whose current mailing address is: P.O. Box 428, Clarkdale, AZ 86324.

The claim is located in the Mammoth Mining District, Pinal County, Arizona, and lies within the northwest quarter of Section 13, Township 9 South, Range 17 East of the Gila and Salt River Meridian. The course of the claim is North to South.

The claim is marked by five substantial posts; one post at the location monument and one post at each corner. All monuments are appropriately labeled 1 %" x 1 %" wood posts extending 4 feet above the ground. The location monument is set inside the southwest corner of the claim, approximately 3.5 feet east of the West line and 3.5 feet north of the South line of the claim.

The claim is 1,320 feet or less in the North South direction and 660 feet or less in the East West direction and more particularly described as follows:

Commencing at a 1939 GLO brass cap at the southeast corner of said section 13, thence N89°42'59"W a distance of 3,382.08 feet along the south line of section 13 thence N00°00'00"E a distance of 3,850.01 feet to a post, the location monument thence S45°00'00"W a distance of 5.00 feet to a post at the southwest corner of the claim and THE POINT OF BEGINNING; thence N89°12'06"E a distance of 654.73 feet to a post; thence N01°15'30"W a distance of 1,288.00 feet to a post; thence S88°47'52"W a distance of 652.48 feet to a post; thence S01°09'32"E a distance of 1,283.38 feet to THE POINT OF BEGINNING. Said claim has an area of 19.29 Acres+/-more or less.

The undersigned agent claims the ground as described above and set forth on the attached map of White Cliffs 4 in Section 13, Township 9 South, Range 17 East of the Gilatand Salt River Meridian.

Located and posted on the ground this 23rd day of May, 201

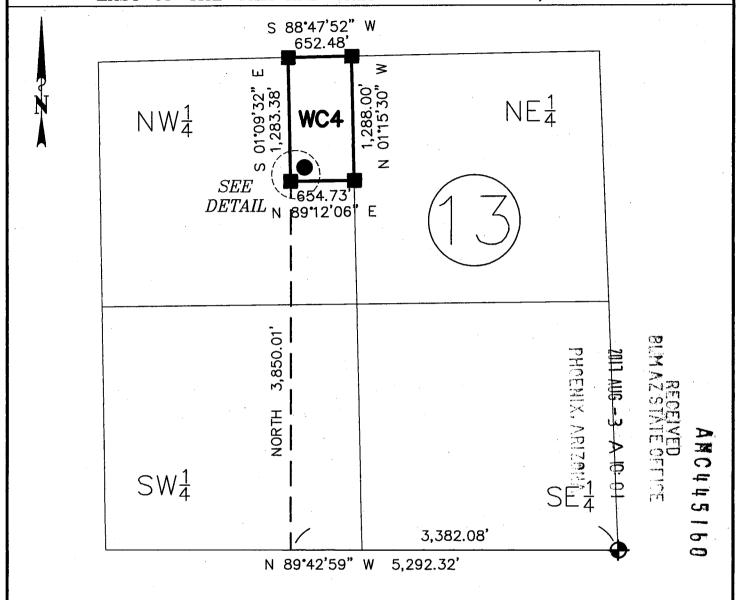
Locator
Phoenix Cement Company (Owner)

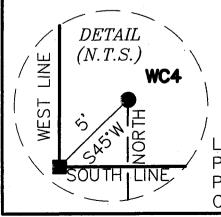
Martin T. Etcheverry, RLS (Agent)

### WHITE CLIFFS 4

PLACER MINING CLAIM

MAMMOTH MINING DISTRICT, PINAL COUNTY, ARIZONA LOCATED IN THE NW1, OF SECTION 13, TOWNSHIP 9 SOUTH, RANGE 17 EAST OF THE GILA AND SALT RIVER MERIDIAN, ARIZONA





#### 

- LOCATION MONUMENT 1.5"X1.5" POST WITH PLASTIC BOTTLE ATTACHED CONTAINING THE LOCATION NOTICE
- - 1.5"X1.5" WOOD POST
- → − 1939 GLO BRASS CAP SE CORNER SECTION 13

CLAIM ACREAGE = 19.29+/- ACRES

LOCATOR
PHOENIX CEMENT COMPANY
P.O. BOX 428
CLARKDALE, ARIZONA 86324

SCALE: 1" = 1000' 0 500 1000 2000 When recorded, Mail to: Robert Prouty Phoenix Cement Company P.O. Box 428 Clarkdale, AZ 86324

#### **Notice of Mining Location - Placer Claim**

Notice is hereby given that the **WHITE CLIFFS 5** placer mining claim has been located by Phoenix Cement Company, a Division of the Salt River Pima Maricopa Indian Community, a Federally-recognized Indian Tribe, doing business as Salt River Materials Group whose current mailing address is: P.O. Box 428, Clarkdale, AZ 86324.

The claim is located in the Mammoth Mining District, Pinal County, Arizona, and lies within the northeast quarter of Section 13, Township 9 South, Range 17 East of the Gila and Salt River Meridian. The course of the claim is North to South.

The claim is marked by five substantial posts; one post at the location monument and one post at each corner. All monuments are appropriately labeled 1 %" x 1 %" wood posts extending 4 feet above the ground. The location monument is set inside the southeast corner of the claim, approximately 3.5 feet west of the East line and 3.5 feet north of the South line of the claim.

The claim is 1,320 feet or less in the North South direction and 660 feet or less in the East West direction and more particularly described as follows:

Commencing at a 1939 GLO brass cap at the southeast corner of said section 13, thence N89°42'59"W a distance of 2,089.17 feet along the south line of section 13 thence N00°00'00"E a distance of 3,873.46 feet to a post, the location monument thence S45°00'00"E a distance of 5.00 feet to a post at the southeast corner of the claim and THE POINT OF BEGINNING; thence N01°29'41"W a distance of 1,291.54 feet to a post; thence S88°59'05"W a distance of 639.99 feet to a post; thence S01°15'30"E a distance of 1,288.00 feet to a post; thence N89°17'47"E a distance of 645.34 feet to THE POINT OF BEGINNING. Said claim has an area of 19.03 Acres+/more or less.

The undersigned agent claims the ground as described above and set forth on the attached map of White Cliffs 5 in Section 13, Township 9 South, Range 17 East of the Gila and Salt-River Meridian.

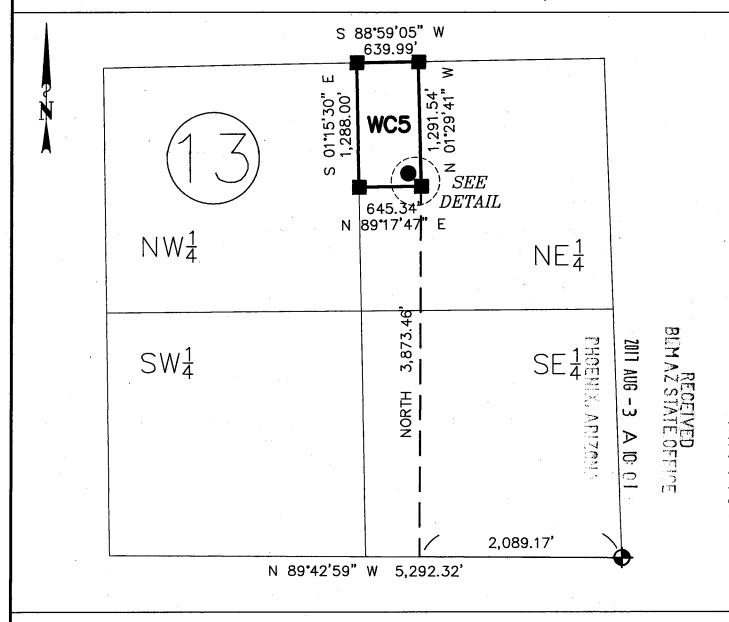
	NUG	AZ RE
Located and posted on the ground this 23 <sup>rd</sup> day of May, 2017	$\omega$	NEW SERVICE
Locator Meter T. Theren	$\nearrow$	SE CO
Phoenix Cement Company (Owner) Martin T. Etcheverry, RLS (Agent)	⊖ Ö	Ti Ti

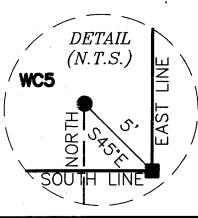
PLACER MINING CLAIM

MAMMOTH MINING DISTRICT, PINAL COUNTY, ARIZONA

LOCATED IN THE NE<sup>1</sup><sub>4</sub>, OF SECTION 13, TOWNSHIP 9 SOUTH, RANGE 17

EAST OF THE GILA AND SALT RIVER MERIDIAN, ARIZONA





#### 

- LOCATION MONUMENT 1.5"X1.5" POST WITH PLASTIC BOTTLE ATTACHED CONTAINING THE LOCATION NOTICE
- - 1.5"X1.5" WOOD POST
- → 1939 GLO BRASS CAP SE CORNER SECTION 13

CLAIM ACREAGE = 19.03+/- ACRES

LOCATOR
PHOENIX CEMENT COMPANY
P.O. BOX 428
CLARKDALE, ARIZONA 86324

SCALE: 1" = 1000'
0 500 1000 2000

## **Notice of Mining Location - Placer Claim**

Notice is hereby given that the **WHITE CLIFFS 6** placer mining claim has been located by Phoenix Cement Company, a Division of the Salt River Pima Maricopa Indian Community, a Federally-recognized Indian Tribe, doing business as Salt River Materials Group whose current mailing address is: P.O. Box 428, Clarkdale, AZ 86324.

The claim is located in the Mammoth Mining District, Pinal County, Arizona, and lies within the northeast quarter of Section 13, Township 9 South, Range 17 East of the Gila and Salt River Meridian. The course of the claim is North to South.

The claim is marked by five substantial posts; one post at the location monument and one post at each corner. All monuments are appropriately labeled 1%" x 1%" wood posts extending 4 feet above the ground. The location monument is set inside the southwest corner of the claim, approximately 3.5 feet east of the West line and 3.5 feet north of the South line of the claim.

The claim is 1,320 feet or less in the North South direction and 660 feet or less in the East West direction and more particularly described as follows:

Commencing at a 1939 GLO brass cap at the southeast corner of said section 13, thence N89°42'59"W a distance of 2,082.10 feet along the south line of section 13 thence N00°00'00"E a distance of 3,873.49 feet to a post, the location monument thence S45°00'00"W a distance of 5.00 feet to a post at the southwest corner of the claim and THE POINT OF BEGINNING; thence N89°17'47"E a distance of 645.34 feet to a post; thence N01°43'48"W a distance of 1,295.11 feet to a post; thence S88°59'05"W a distance of 639.99 feet to a post; thence S01°29'41"E a distance of 1,291.54 feet to THE POINT OF BEGINNING. Said claim has an area of 19.08 Acres+/more or less.

The undersigned agent claims the ground as described above and set forth on the attached map of White Cliffs 6 in Section 13, Township 9 South, Range 17 East of the Gila and Salt River Meridian.

Located and posted on the ground this 23 day of May, 2017

Locator
Phoenix Cement Company (Owner)

Martin T. Etcheverry, RLS (Agent)

# AMC445162

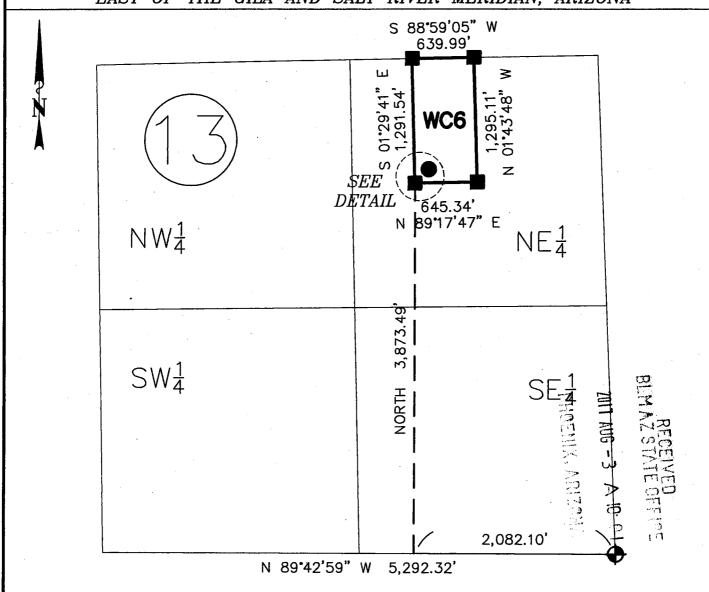
## WHITE CLIFFS 6

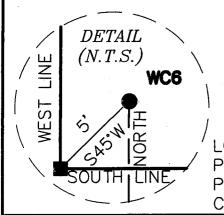
PLACER MINING CLAIM

MAMMOTH MINING DISTRICT, PINAL COUNTY, ARIZONA

LOCATED IN THE NW1, OF SECTION 13, TOWNSHIP 9 SOUTH, RANGE 17

EAST OF THE GILA AND SALT RIVER MERIDIAN, ARIZONA





#### \*\*\* LEGEND \*\*\*

- LOCATION MONUMENT 1.5"X1.5" POST WITH PLASTIC BOTTLE ATTACHED CONTAINING THE LOCATION NOTICE
- - 1.5"X1.5" WOOD POST
- 1939 GLO BRASS CAP SE CORNER SECTION 13

CLAIM ACREAGE = 19.08+/- ACRES

LOCATOR
PHOENIX CEMENT COMPANY
P.O. BOX 428
CLARKDALE, ARIZONA 86324

SCALE: 1" = 1000'
0 500 1000 2000

## **Notice of Mining Location - Placer Claim**

Notice is hereby given that the **WHITE CLIFFS 7** placer mining claim has been located by Phoenix Cement Company, a Division of the Salt River Pima Maricopa Indian Community, a Federally-recognized Indian Tribe, doing business as Salt River Materials Group whose current mailing address is: P.O. Box 428, Clarkdale, AZ 86324.

The claim is located in the Mammoth Mining District, Pinal County, Arizona, and lies within the northeast quarter of Section 13, Township 9 South, Range 17 East of the Gila and Salt River Meridian. The course of the claim is North to South.

The claim is marked by five substantial posts; one post at the location monument and one post at each corner. All monuments are appropriately labeled  $1 \frac{1}{2}$ " x  $1 \frac{1}{2}$ " wood posts extending 4 feet above the ground. The location monument is set inside the southeast corner of the claim, approximately 3.5 feet west of the East line and 3.5 feet north of the South line of the claim.

The claim is 1,320 feet or less in the North South direction and 660 feet or less in the East West direction and more particularly described as follows:

Commencing at a 1939 GLO brass cap at the southeast corner of said section 13,thence N89°42'59"W a distance of 798.57 feet along the south line of section 13 thence N00°00'00"E a distance of 3,895.69 feet to a post, the location monument thence S45°00'00"E a distance of 5.00 feet to a post at the southeast corner of the claim and THE POINT OF BEGINNING; thence N01°57'49"W a distance of 1,298.69 feet to a post; thence S88°59'05"W a distance of 639.99 feet to a post; thence S01°43'48"E a distance of 1,295.11 feet to a post; thence N89°17'47"E a distance of 645.34 feet to THE POINT OF BEGINNING. Said claim has an area of 19.13 Acres+/more or less.

The undersigned agent claims the ground as described above and set forth on the attached map of White Cliffs 7 in Section 13, Township 9 South, Range 17 East of the Gila and Salt River Meridian.

Located and posted on the ground this 23<sup>rd</sup> day of May, 2017

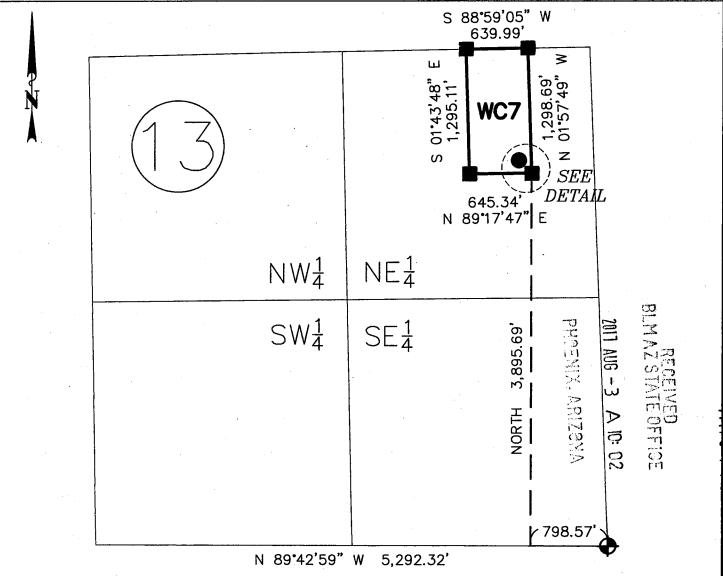
Locator

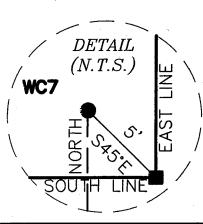
Phoenix Cement Company (Owner)

Martin T. Etcheverry, RLS (Agent)

PLACER MINING CLAIM

MAMMOTH MINING DISTRICT, PINAL COUNTY, ARIZONA
LOCATED IN THE NE<sup>1</sup>/<sub>4</sub>, OF SECTION 13, TOWNSHIP 9 SOUTH, RANGE 17
EAST OF THE GILA AND SALT RIVER MERIDIAN, ARIZONA





#### 

- LOCATION MONUMENT 1.5"X1.5" POST WITH PLASTIC BOTTLE ATTACHED CONTAINING THE LOCATION NOTICE
- - 1.5"X1.5" WOOD POST
- → 1939 GLO BRASS CAP SE CORNER SECTION 13

CLAIM ACREAGE = 19.13+/- ACRES

LOCATOR
PHOENIX CEMENT COMPANY
P.O. BOX 428
CLARKDALE, ARIZONA 86324

SCALE: 1" = 1000'

## **Notice of Mining Location - Placer Claim**

Notice is hereby given that the **WHITE CLIFFS 8** placer mining claim has been located by Phoenix Cement Company, a Division of the Salt River Pima Maricopa Indian Community, a Federally-recognized Indian Tribe, doing business as Salt River Materials Group whose current mailing address is: P.O. Box 428, Clarkdale, AZ 86324.

The claim is located in the Mammoth Mining District, Pinal County, Arizona, and lies within the northeast quarter of Section 13, Township 9 South, Range 17 East of the Gila and Salt River Meridian. The course of the claim is North to South.

The claim is marked by five substantial posts; one post at the location monument and one post at each corner. All monuments are appropriately labeled  $1\,\%$ " x  $1\,\%$ " wood posts extending 4 feet above the ground. The location monument is set inside the southwest corner of the claim, approximately 3.5 feet east of the West line and 3.5 feet north of the South line of the claim.

The claim is 1,320 feet or less in the North South direction and 660 feet or less in the East West direction and more particularly described as follows:

Commencing at a 1939 GLO brass cap at the southeast corner of said section 13, thence N89°42'59"W a distance of 791.50 feet along the south line of section 13 thence N00°00'00"E a distance of 3,895.73 feet to a post, the location monument thence S45°00'00"W a distance of 5.00 feet to a post at the southwest corner of the claim and THE POINT OF BEGINNING; thence N89°17'47"E a distance of 645.34 feet to a post; thence N02°11'47"W a distance of 1,302.30 feet to a post; thence S88°59'05"W a distance of 639.99 feet to a post; thence S01°57'49"E a distance of 1,298.69 feet to THE POINT OF BEGINNING. Said claim has an area of 19.18 Acres+/more or less.

The undersigned agent claims the ground as described above and set forth on the attached map of White Cliffs 8 in Section 13, Township 9 South, Range 17 East of the Gila and Salt River Meridian.

Located and posted on the ground this  $23^{rd}$  day of May, 2017

Locator

Phoenix Cement Company (Owner)

Martin T. Etcheverry, RLS (Agent)

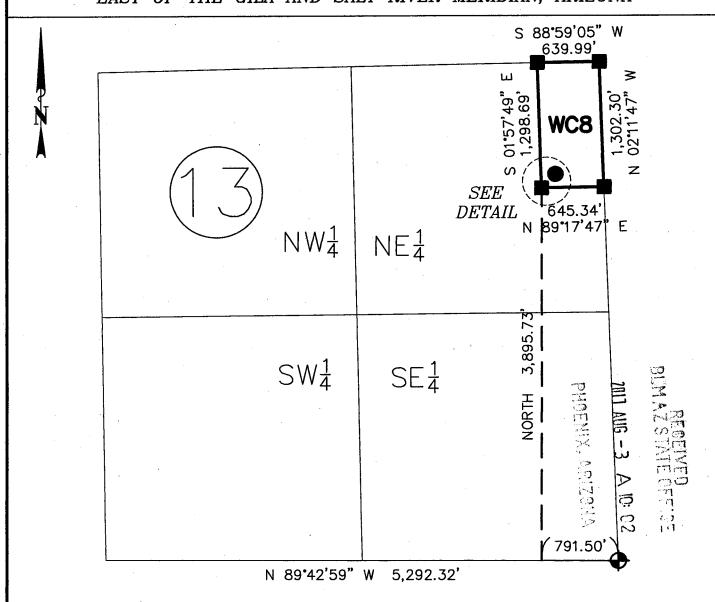
t) // 23

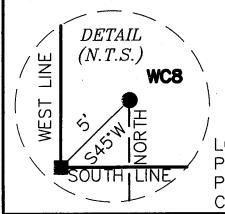
PLACER MINING CLAIM

MAMMOTH MINING DISTRICT, PINAL COUNTY, ARIZONA

LOCATED IN THE NE<sup>1</sup><sub>4</sub>, OF SECTION 13, TOWNSHIP 9 SOUTH, RANGE 17

EAST OF THE GILA AND SALT RIVER MERIDIAN, ARIZONA






#### \*\*\* LEGEND \*\*\*

- LOCATION MONUMENT 1.5"X1.5" POST WITH PLASTIC BOTTLE ATTACHED CONTAINING THE LOCATION NOTICE
- 1.5"X1.5" WOOD POST
- → 1939 GLO BRASS CAP SE CORNER SECTION 13

CLAIM ACREAGE = 19.18+/- ACRES

LOCATOR
PHOENIX CEMENT COMPANY
P.O. BOX 428
CLARKDALE, ARIZONA 86324

SCALE: 1" = 1000'



# **Notice of Mining Location - Placer Claim**

Notice is hereby given that the **WHITE CLIFFS 9** placer mining claim has been located by Phoenix Cement Company, a Division of the Salt River Pima Maricopa Indian Community, a Federally-recognized Indian Tribe, doing business as Salt River Materials Group whose current mailing address is: P.O. Box 428, Clarkdale, AZ 86324.

The claim is located in the Mammoth Mining District, Pinal County, Arizona, and lies within the northwest quarter of Section 13, Township 9 South, Range 17 East of the Gila and Salt River Meridian. The course of the claim is North to South.

The claim is marked by five substantial posts; one post at the location monument and one post at each corner. All monuments are appropriately labeled 1 %" x 1 %" wood posts extending 4 feet above the ground. The location monument is set inside the northeast corner of the claim, approximately 3.5 feet west of the East line and 3.5 feet south of the North line of the claim.

The claim is 1,320 feet or less in the North South direction and 660 feet or less in the East West direction and more particularly described as follows:

Commencing at a 1939 GLO brass cap at the southeast corner of said section 13, thence N89°42'59"W a distance of 4,698.49 feet along the south line of section 13 thence N00°00'00"W a distance of 3,818.19 feet to a post, the location monument thence N45°00'00"E a distance of 5.00 feet to a post at the northeast corner of the claim and THE POINT OF BEGINNING; thence S89°12'06"W a distance of 654.73 feet to a post; thence S00°51'24"E a distance of 1,269.55 feet to a post; thence N89°36'10"E a distance of 657.01 feet to a post; thence N00°57'29"W a distance of 1,274.16 feet to THE POINT OF BEGINNING. Said claim has an area of 19.15 Acres+/- more or less.

The undersigned agent claims the ground as described above and set forth on the attached map of White Cliffs 9 in Section 13, Township 9 South, Range 17 East of the Gila and Salt River Meridian.

Located and posted on the ground this 23<sup>rd</sup> day of May, 2017

Locator

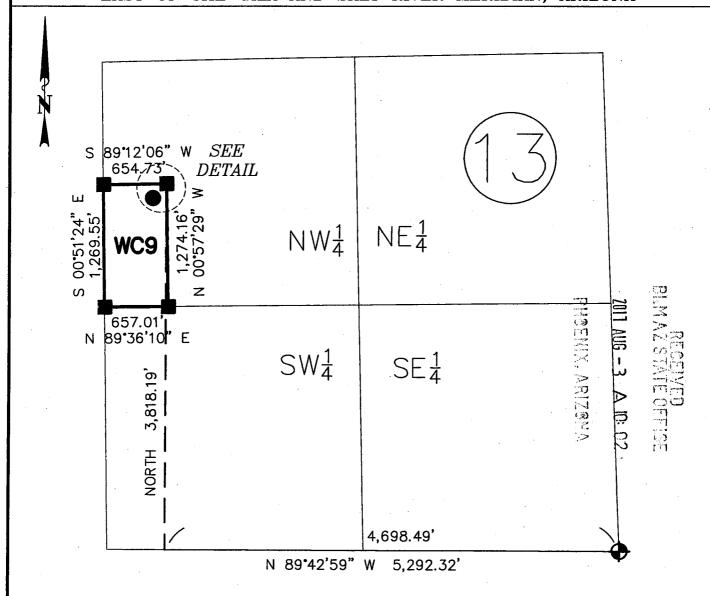
Phoenix Cement Company (Owner)

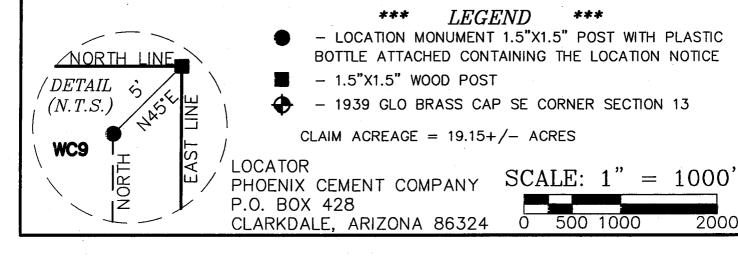
Martin T. Etcheverry, RLS (Agent)

2000

# WHITE CLIFFS 9

PLACER MINING CLAIM MAMMOTH MINING DISTRICT, PINAL COUNTY, ARIZONA LOCATED IN THE NW1, OF SECTION 13, TOWNSHIP 9 SOUTH, RANGE 17 EAST OF THE GILA AND SALT RIVER MERIDIAN, ARIZONA





## **Notice of Mining Location - Placer Claim**

Notice is hereby given that the **WHITE CLIFFS 10** placer mining claim has been located by Phoenix Cement Company, a Division of the Salt River Pima Maricopa Indian Community, a Federally-recognized Indian Tribe, doing business as Salt River Materials Group whose current mailing address is: P.O. Box 428, Clarkdale, AZ 86324.

The claim is located in the Mammoth Mining District, Pinal County, Arizona, and lies within the northwest quarter of Section 13, Township 9 South, Range 17 East of the Gila and Salt River Meridian. The course of the claim is North to South.

The claim is marked by five substantial posts; one post at the location monument and one post at each corner. All monuments are appropriately labeled  $1 \frac{1}{2}$ " x  $1 \frac{1}{2}$ " wood posts extending 4 feet above the ground. The location monument is set inside the northwest corner of the claim, approximately 3.5 feet east of the West line and 3.5 feet south of the North line of the claim.

The claim is 1,320 feet or less in the North South direction and 660 feet or less in the East West direction and more particularly described as follows:

Commencing at a 1939 GLO brass cap at the southeast corner of said section 13, thence N89°42'59"W a distance of 4,691.42 feet along the south line of section 13 thence N00°00'00"W a distance of 3,818.22 feet to a post, the location monument thence N45°00'00"W a distance of 5.00 feet to a post at the northwest corner of the claim and THE POINT OF BEGINNING; thence S00°57'29"E a distance of 1,274.16 feet to a post; thence N89°36'10"E a distance of 657.01 feet to a post; thence N01°03'32"W a distance of 1,278.77 feet to a post; thence S89°12'06"W a distance of 654.73 feet to THE POINT OF BEGINNING. Said claim has an area of 19.22 Acres+/- more or less.

The undersigned agent claims the ground as described above and set forth on the attached map of White Cliffs 10 in Section 13, Township 9 South, Range 17 East of the Gila and Salt River Meridian.

Located and posted on the ground this 23rd day of May, 2017

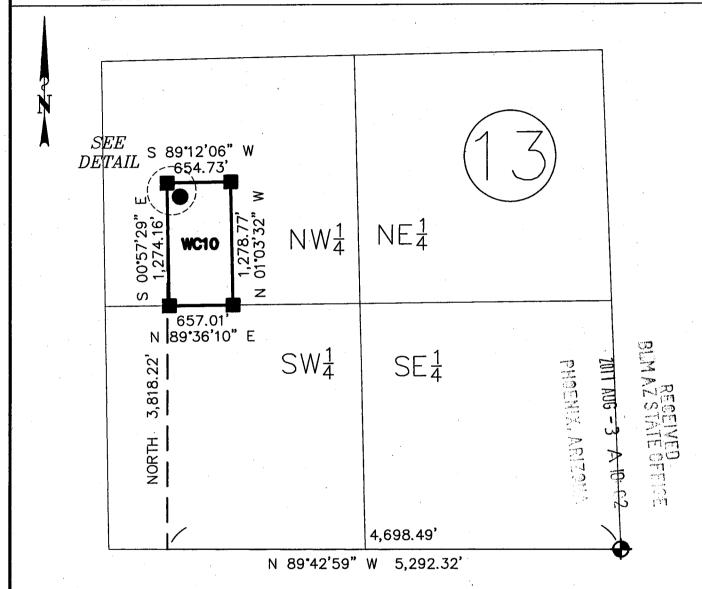
Locator
Phoenix Cement Company (Owner)

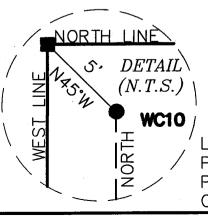
Martin T. Etcheverry, RLS (Agent)

2

PLACER MINING CLAIM

MAMMOTH MINING DISTRICT, PINAL COUNTY, ARIZONA
LOCATED IN THE NW1, OF SECTION 13, TOWNSHIP 9 SOUTH, RANGE 17
EAST OF THE GILA AND SALT RIVER MERIDIAN, ARIZONA





#### 

 LOCATION MONUMENT 1.5"X1.5" POST WITH PLASTIC BOTTLE ATTACHED CONTAINING THE LOCATION NOTICE

1000'

2000

- - 1.5"X1.5" WOOD POST
- → − 1939 GLO BRASS CAP SE CORNER SECTION 13

CLAIM ACREAGE = 19.22+/- ACRES

LOCATOR
PHOENIX CEMENT COMPANY
P.O. BOX 428
CLARKDALE, ARIZONA 86324

CLARKDALE, ARIZONA 86324

CLARKDALE, ARIZONA 86324

# **Notice of Mining Location - Placer Claim**

Notice is hereby given that the **WHITE CLIFFS 11** placer mining claim has been located by Phoenix Cement Company, a Division of the Salt River Pima Maricopa Indian Community, a Federally-recognized Indian Tribe, doing business as Salt River Materials Group whose current mailing address is: P.O. Box 428, Clarkdale, AZ 86324.

The claim is located in the Mammoth Mining District, Pinal County, Arizona, and lies within the northwest quarter of Section 13, Township 9 South, Range 17 East of the Gila and Salt River Meridian. The course of the claim is North to South.

The claim is marked by five substantial posts; one post at the location monument and one post at each corner. All monuments are appropriately labeled  $1\,\%$ " x  $1\,\%$ " wood posts extending 4 feet above the ground. The location monument is set inside the northeast corner of the claim, approximately 3.5 feet west of the East line and 3.5 feet south of the North line of the claim.

The claim is 1,320 feet or less in the North South direction and 660 feet or less in the East West direction and more particularly described as follows:

Commencing at a 1939 GLO brass cap at the southeast corner of said section 13, thence N89°42'59"W a distance of 3,389.15 feet along the south line of section 13 thence N00°00'00"W a distance of 3,842.91 feet to a post, the location monument thence N45°00'00"E a distance of 5.00 feet to a post at the northeast corner of the claim and THE POINT OF BEGINNING; thence S89°12'06"W a distance of 654.73 feet to a post; thence S01°03'32"E a distance of 1,278.77 feet to a post; thence N89°36'10"E a distance of 657.01 feet to a post; thence N01°09'32"W a distance of 1,283.38 feet to THE POINT OF BEGINNING. Said claim has an area of 19.29 Acres+/- more or less.

The undersigned agent claims the ground as described above and set forth on the attached map of White Cliffs 11 in Section 13, Township 9 South, Range 17 East of the Gila and Salt River Meridian.

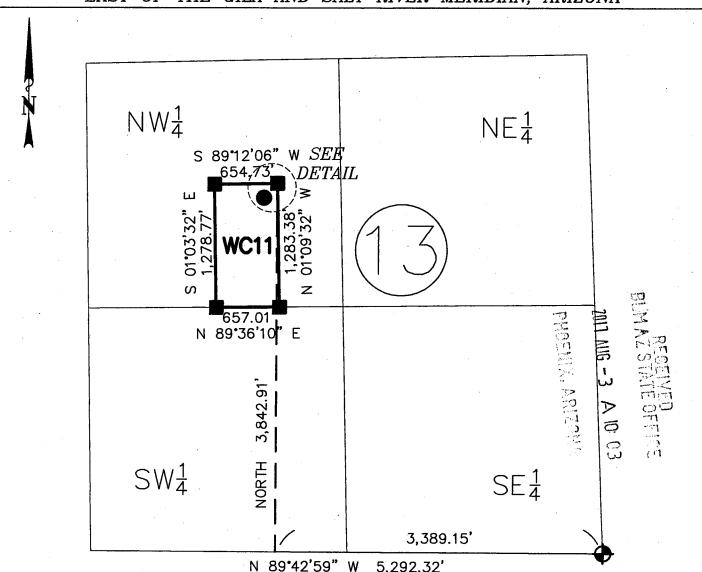
Located and posted on the ground this 23<sup>rd</sup> day of May, 201

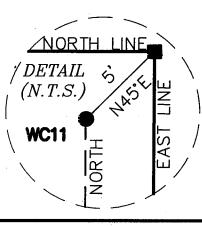
Locator
Phoenix Cement Company (Owner)

Martin T. Etcheverry, RLS (Agent)

PLACER MINING CLAIM

MAMMOTH MINING DISTRICT, PINAL COUNTY, ARIZONA
LOCATED IN THE NW1, OF SECTION 13, TOWNSHIP 9 SOUTH, RANGE 17
EAST OF THE GILA AND SALT RIVER MERIDIAN, ARIZONA





#### \*\*\* *LEGEND* \*\*\*

- LOCATION MONUMENT 1.5"X1.5" POST WITH PLASTIC BOTTLE ATTACHED CONTAINING THE LOCATION NOTICE
- - 1.5"X1.5" WOOD POST
- → 1939 GLO BRASS CAP SE CORNER SECTION 13

CLAIM ACREAGE = 19.29+/- ACRES

LOCATOR
PHOENIX CEMENT COMPANY
P.O. BOX 428
CLARKDALE, ARIZONA 86324

SCALE: 1" = 1000' 0 500 1000 2000

# **Notice of Mining Location - Placer Claim**

Notice is hereby given that the **WHITE CLIFFS 12** placer mining claim has been located by Phoenix Cement Company, a Division of the Salt River Pima Maricopa Indian Community, a Federally-recognized Indian Tribe, doing business as Salt River Materials Group whose current mailing address is: P.O. Box 428, Clarkdale, AZ 86324.

The claim is located in the Mammoth Mining District, Pinal County, Arizona, and lies within the northwest quarter of Section 13, Township 9 South, Range 17 East of the Gila and Salt River Meridian. The course of the claim is North to South.

The claim is marked by five substantial posts; one post at the location monument and one post at each corner. All monuments are appropriately labeled 1 %" x 1 %" wood posts extending 4 feet above the ground. The location monument is set inside the northwest corner of the claim, approximately 3.5 feet east of the West line and 3.5 feet south of the North line of the claim.

The claim is 1,320 feet or less in the North South direction and 660 feet or less in the East West direction and more particularly described as follows:

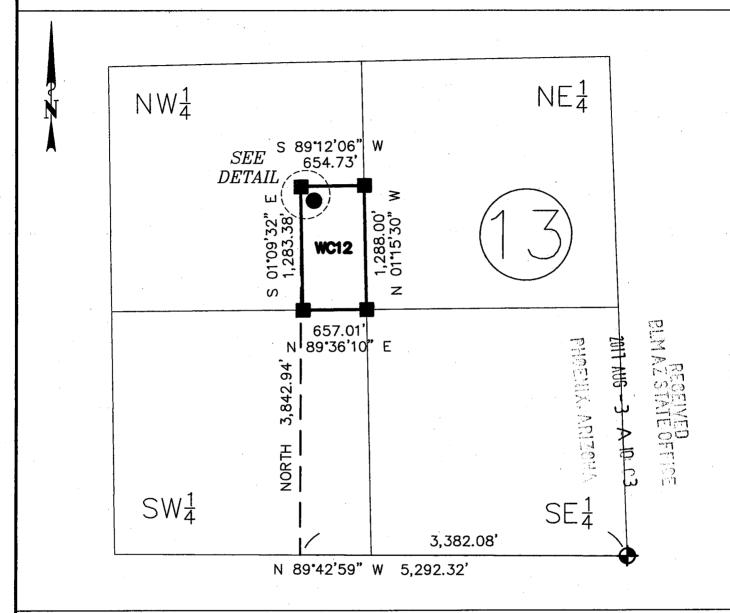
Commencing at a 1939 GLO brass cap at the southeast corner of said section 13, thence N89°42'59"W a distance of 3,382.08 feet along the south line of section 13 thence N00°00'00"W a distance of 3,842.94 feet to a post, the location monument thence N45°00'00"W a distance of 5.00 feet to a post at the northwest corner of the claim and THE POINT OF BEGINNING; thence S01°09'32"E a distance of 1,283.38 feet to a post; thence N89°36'10"E a distance of 657.01 feet to a post; thence N01°15'30"W a distance of 1,288.00 feet to a post; thence S89°12'06"W a distance of 654.73 feet to THE POINT OF BEGINNING. Said claim has an area of 19.36 Acres+/- more or less.

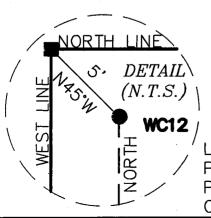
The undersigned agent claims the ground as described above and set forth on the attached map of White Cliffs 12 in Section 13, Township 9 South, Range 17 East of the Gila and Salt River Meridian.

	3	2011	
Located and posted on the ground this 23rd day of May, 2017		AUG	777
	7	ů	<u> </u>
Locator Mater C. Eller	21	_>	Min
Phoenix Cement Company (Owner) Martin T. Etcheverry, RLS (Agent)	्	$\Xi$	
		3	11

PLACER MINING CLAIM

MAMMOTH MINING DISTRICT, PINAL COUNTY, ARIZONA
LOCATED IN THE NW4, OF SECTION 13, TOWNSHIP 9 SOUTH, RANGE 17
EAST OF THE GILA AND SALT RIVER MERIDIAN, ARIZONA





#### \*\*\* LEGEND \*\*\*

- LOCATION MONUMENT 1.5"X1.5" POST WITH PLASTIC BOTTLE ATTACHED CONTAINING THE LOCATION NOTICE
- - 1.5"X1.5" WOOD POST
- → − 1939 GLO BRASS CAP SE CORNER SECTION 13

CLAIM ACREAGE = 19.22+/- ACRES

LOCATOR
PHOENIX CEMENT COMPANY
P.O. BOX 428
CLARKDALE, ARIZONA 86324

SCALE: 1" = 1000' 0 500 1000 2000

## **Notice of Mining Location - Placer Claim**

Notice is hereby given that the **WHITE CLIFFS 13** placer mining claim has been located by Phoenix Cement Company, a Division of the Salt River Pima Maricopa Indian Community, a Federally-recognized Indian Tribe, doing business as Salt River Materials Group whose current mailing address is: P.O. Box 428, Clarkdale, AZ 86324.

The claim is located in the Mammoth Mining District, Pinal County, Arizona, and lies within the northeast quarter of Section 13, Township 9 South, Range 17 East of the Gila and Salt River Meridian. The course of the claim is North to South.

The claim is marked by five substantial posts; one post at the location monument and one post at each corner. All monuments are appropriately labeled  $1 \frac{1}{2}$ " x  $1 \frac{1}{2}$ " wood posts extending 4 feet above the ground. The location monument is set inside the northeast corner of the claim, approximately 3.5 feet west of the East line and 3.5 feet south of the North line of the claim.

The claim is 1,320 feet or less in the North South direction and 660 feet or less in the East West direction and more particularly described as follows:

Commencing at a 1939 GLO brass cap at the southeast corner of said section 13, thence N89°42'59"W a distance of 2,089.17 feet along the south line of section 13 thence N00°00'00"W a distance of 3,866.39 feet to a post, the location monument thence N45°00'00"E a distance of 5.00 feet to a post at the northeast corner of the claim and THE POINT OF BEGINNING; thence S89°17'47"W a distance of 645.34 feet to a post; thence S01°15'30"E a distance of 1,288.00 feet to a post; thence N89°36'10"E a distance of 650.72 feet to a post; thence N01°29'41"W a distance of 1,291.54 feet to THE POINT OF BEGINNING. Said claim has an area of 19.19 Acres+/- more or less.

The undersigned agent claims the ground as described above and set forth on the attached map of White Cliffs 13 in Section 13, Township 9 South, Range 17 East of the Gila and Salt River Meridian.

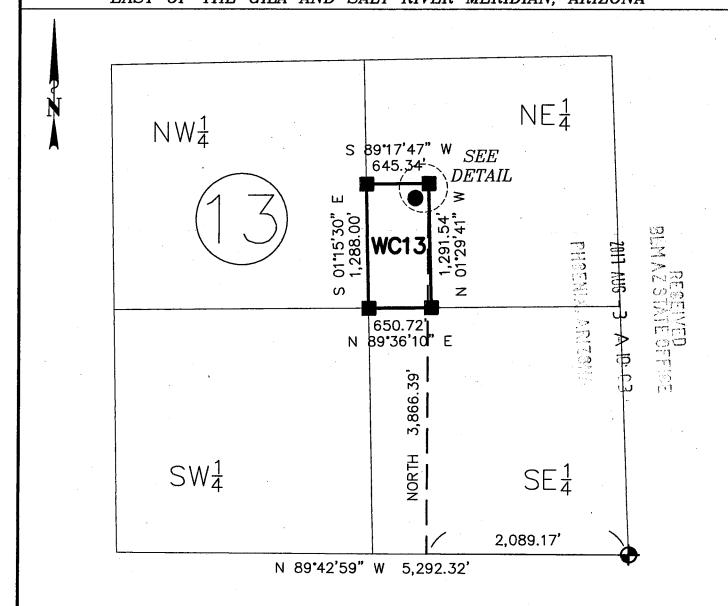
Located and posted on the ground this _2	23 <sup>rgi</sup> day of May, 2017	DH. C.	2017 // 106	EM AZ S
Locator	Matin C. Ether	no.	<u>ل</u> -	
Phoenix Cement Company (Owner)	Martin T. Etcheverry, RLS (Agent)	N	D (	

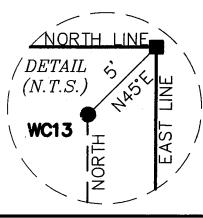
PLACER MINING CLAIM

MAMMOTH MINING DISTRICT, PINAL COUNTY, ARIZONA

LOCATED IN THE NE<sup>1</sup><sub>4</sub>, OF SECTION 13, TOWNSHIP 9 SOUTH, RANGE 17

EAST OF THE GILA AND SALT RIVER MERIDIAN, ARIZONA



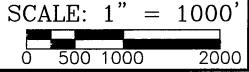


#### \*\*\* LEGEND \*\*\*

- LOCATION MONUMENT 1.5"X1.5" POST WITH PLASTIC BOTTLE ATTACHED CONTAINING THE LOCATION NOTICE
- - 1.5"X1.5" WOOD POST
- → − 1939 GLO BRASS CAP SE CORNER SECTION 13

CLAIM ACREAGE = 19.19+/- ACRES

LOCATOR
PHOENIX CEMENT COMPANY
P.O. BOX 428
CLARKDALE, ARIZONA 86324



## **Notice of Mining Location - Placer Claim**

Notice is hereby given that the **WHITE CLIFFS 14** placer mining claim has been located by Phoenix Cement Company, a Division of the Salt River Pima Maricopa Indian Community, a Federally-recognized Indian Tribe, doing business as Salt River Materials Group whose current mailing address is: P.O. Box 428, Clarkdale, AZ 86324.

The claim is located in the Mammoth Mining District, Pinal County, Arizona, and lies within the northeast quarter of Section 13, Township 9 South, Range 17 East of the Gila and Salt River Meridian. The course of the claim is North to South.

The claim is marked by five substantial posts; one post at the location monument and one post at each corner. All monuments are appropriately labeled  $1 \frac{1}{2}$ " x  $1 \frac{1}{2}$ " wood posts extending 4 feet above the ground. The location monument is set inside the northwest corner of the claim, approximately 3.5 feet east of the West line and 3.5 feet south of the North line of the claim.

The claim is 1,320 feet or less in the North South direction and 660 feet or less in the East West direction and more particularly described as follows:

Commencing at a 1939 GLO brass cap at the southeast corner of said section 13, thence N89°42'59"W a distance of 2,082.10 feet along the south line of section 13 thence N00°00'00"W a distance of 3,866.42 feet to a post, the location monument thence N45°00'00"W a distance of 5.00 feet to a post at the northwest corner of the claim and THE POINT OF BEGINNING; thence S01°29'41"E a distance of 1,291.54 feet to a post; thence N89°36'10"E a distance of 650.72 feet to a post; thence N01°43'48"W a distance of 1,295.11 feet to a post; thence S89°17'47"W a distance of 645.34 feet to THE POINT OF BEGINNING. Said claim has an area of 19.24 Acres+/- more or less.

The undersigned agent claims the ground as described above and set forth on the attached map of White Cliffs 14 in Section 13, Township 9 South, Range 17 East of the Gila and Salt River Meridian.

Located and posted on the ground this  $23^{rd}$  day of May, 2017

Locator
Phoenix Cement Company (Owner)

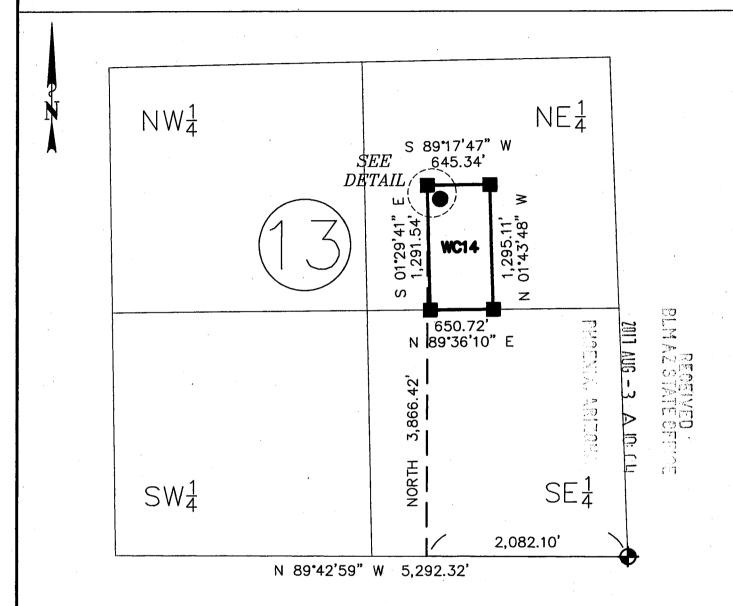
Martin T. Etcheverry, RLS (Agent)

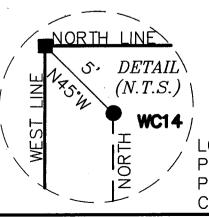
μĵ

PLACER MINING CLAIM

AMMOTH MINING DISTRICT PINAL COUNT

MAMMOTH MINING DISTRICT, PINAL COUNTY, ARIZONA
LOCATED IN THE NE<sup>1</sup>/<sub>4</sub>, OF SECTION 13, TOWNSHIP 9 SOUTH, RANGE 17
EAST OF THE GILA AND SALT RIVER MERIDIAN, ARIZONA






#### \*\*\* LEGEND \*\*\*

- LOCATION MONUMENT 1.5"X1.5" POST WITH PLASTIC BOTTLE ATTACHED CONTAINING THE LOCATION NOTICE
- - 1.5"X1.5" WOOD POST
- → 1939 GLO BRASS CAP SE CORNER SECTION 13

CLAIM ACREAGE = 19.24+/- ACRES

LOCATOR
PHOENIX CEMENT COMPANY
P.O. BOX 428
CLARKDALE, ARIZONA 86324

SCALE: 1" = 1000'



# **Notice of Mining Location - Placer Claim**

Notice is hereby given that the **WHITE CLIFFS 15** placer mining claim has been located by Phoenix Cement Company, a Division of the Salt River Pima Maricopa Indian Community, a Federally-recognized Indian Tribe, doing business as Salt River Materials Group whose current mailing address is: P.O. Box 428, Clarkdale, AZ 86324.

The claim is located in the Mammoth Mining District, Pinal County, Arizona, and lies within the northeast quarter of Section 13, Township 9 South, Range 17 East of the Gila and Salt River Meridian. The course of the claim is North to South.

The claim is marked by five substantial posts; one post at the location monument and one post at each corner. All monuments are appropriately labeled  $1 \frac{1}{2}$ " x  $1 \frac{1}{2}$ " wood posts extending 4 feet above the ground. The location monument is set inside the northeast corner of the claim, approximately 3.5 feet west of the East line and 3.5 feet south of the North line of the claim.

The claim is 1,320 feet or less in the North South direction and 660 feet or less in the East West direction and more particularly described as follows:

Commencing at a 1939 GLO brass cap at the southeast corner of said section 13, thence N89°42'59"W a distance of 798.57 feet along the south line of section 13 thence N00°00'00"W a distance of 3,888.62 feet to a post, the location monument, thence N45°00'00"E a distance of 5.00 feet to a post at the northeast corner of the claim and THE POINT OF BEGINNING; thence S89°17'47"W a distance of 645.34 feet to a post; thence S01°43'48"E a distance of 1,295.11 feet to a post; thence N89°36'10"E a distance of 650.72 feet to a post; thence N01°57'49"W a distance of 1,298.69 feet to THE POINT OF BEGINNING. Said claim has an area of 19.29 Acres+/more or less.

The undersigned agent claims the ground as described above and set forth on the attached map of White Cliffs 15 in Section 13, Township 9 South, Range 17 East of the Gila and Salt River Meridian.

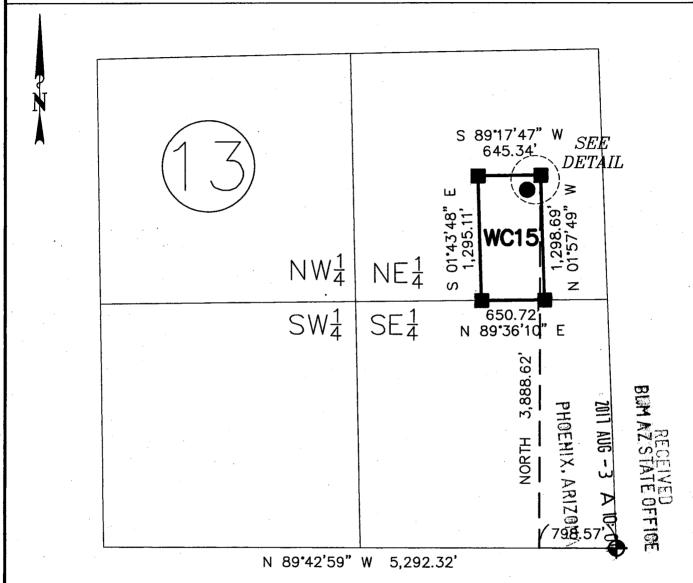
Located and posted on the ground this 23dd day of May, 2017

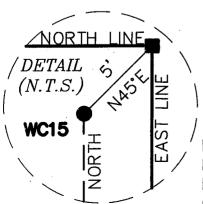
Locator Phoenix Cement Company (Owner)

MARKET AND AREA OF FEED Martin T. Etcheverry, RLS (Agent) AREA OF FEED Martin T. Etcheverry, RLS (Agent) AREA OF FEED Martin T. Etcheverry, RLS (Agent) AREA OF FEED MARKET AND OF

PLACER MINING CLAIM

MAMMOTH MINING DISTRICT, PINAL COUNTY, ARIZONA
LOCATED IN THE NE<sup>1</sup>/<sub>4</sub>, OF SECTION 13, TOWNSHIP 9 SOUTH, RANGE 17
EAST OF THE GILA AND SALT RIVER MERIDIAN, ARIZONA






#### \*\*\* LEGEND \*\*\*

- LOCATION MONUMENT 1.5"X1.5" POST WITH PLASTIC BOTTLE ATTACHED CONTAINING THE LOCATION NOTICE
- - 1.5"X1.5" WOOD POST
- → − 1939 GLO BRASS CAP SE CORNER SECTION 13

CLAIM ACREAGE = 19.29+/- ACRES

LOCATOR
PHOENIX CEMENT COMPANY
P.O. BOX 428
CLARKDALE, ARIZONA 86324

SCALE: 1'' = 1000'



## **Notice of Mining Location - Placer Claim**

Notice is hereby given that the **WHITE CLIFFS 16** placer mining claim has been located by Phoenix Cement Company, a Division of the Salt River Pima Maricopa Indian Community, a Federally-recognized Indian Tribe, doing business as Salt River Materials Group whose current mailing address is: P.O. Box 428, Clarkdale, AZ 86324.

The claim is located in the Mammoth Mining District, Pinal County, Arizona, and lies within the northeast quarter of Section 13, Township 9 South, Range 17 East of the Gila and Salt River Meridian. The course of the claim is North to South.

The claim is marked by five substantial posts; one post at the location monument and one post at each corner. All monuments are appropriately labeled 1 %" x 1 %" wood posts extending 4 feet above the ground. The location monument is set inside the northwest corner of the claim, approximately 3.5 feet east of the West line and 3.5 feet south of the North line of the claim.

The claim is 1,320 feet or less in the North South direction and 660 feet or less in the East West direction and more particularly described as follows:

Commencing at a 1939 GLO brass cap at the southeast corner of said section 13, thence N89°42'59"W a distance of 791.50 feet along the south line of section 13 thence N00°00'00"W a distance of 3,888.66 feet to a post, the location monument thence N45°00'00"W a distance of 5.00 feet to a post at the northwest corner of the claim and THE POINT OF BEGINNING; thence S01°57'49"E a distance of 1,298.69 feet to a post; thence N89°36'10"E a distance of 650.72 feet to a post; thence N02°11'47"W a distance of 1,302.30 feet to a post; thence S89°17'47"W a distance of 645.34 feet to THE POINT OF BEGINNING. Said claim has an area of 19.34 Acres+/-more or less.

The undersigned agent claims the ground as described above and set forth on the attached

Locator
Phoenix Cement Company (Owner)

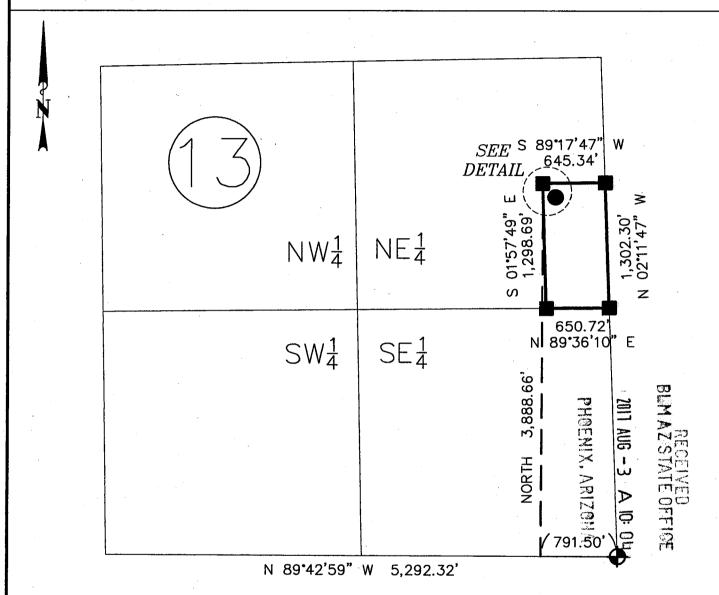
Martin T. Etcheverry, RLS (Agent

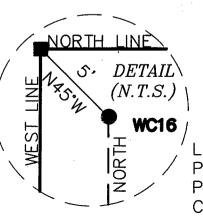
PLACER MINING CLAIM

MAMMOTH MINING DISTRICT, PINAL COUNTY, ARIZONA

LOCATED IN THE NE<sup>1</sup><sub>4</sub>, OF SECTION 13, TOWNSHIP 9 SOUTH, RANGE 17

EAST OF THE GILA AND SALT RIVER MERIDIAN, ARIZONA



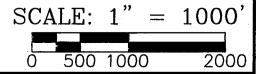


#### \*\*\* LEGEND \*\*\*

- LOCATION MONUMENT 1.5"X1.5" POST WITH PLASTIC BOTTLE ATTACHED CONTAINING THE LOCATION NOTICE
- - 1.5"X1.5" WOOD POST
- → − 1939 GLO BRASS CAP SE CORNER SECTION 13

CLAIM ACREAGE = 19.34+/- ACRES

LOCATOR
PHOENIX CEMENT COMPANY
P.O. BOX 428
CLARKDALE. ARIZONA 86324



## **Notice of Mining Location - Placer Claim**

Notice is hereby given that the **WHITE CLIFFS 17** placer mining claim has been located by Phoenix Cement Company, a Division of the Salt River Pima Maricopa Indian Community, a Federally-recognized Indian Tribe, doing business as Salt River Materials Group whose current mailing address is: P.O. Box 428, Clarkdale, AZ 86324.

The claim is located in the Mammoth Mining District, Pinal County, Arizona, and lies within the southwest quarter of Section 13, Township 9 South, Range 17 East of the Gila and Salt River Meridian. The course of the claim is North to South.

The claim is marked by five substantial posts; one post at the location monument and one post at each corner. All monuments are appropriately labeled  $1 \frac{1}{2}$ " x  $1 \frac{1}{2}$ " wood posts extending 4 feet above the ground. The location monument is set inside the southeast corner of the claim, approximately 3.5 feet west of the East line and 3.5 feet north of the South line of the claim.

The claim is 1,320 feet or less in the North South direction and 660 feet or less in the East West direction and more particularly described as follows:

Commencing at a 1939 GLO brass cap at the southeast corner of said section 13, thence N89°42'59"W a distance of 4,655.76 feet along the south line of section 13 thence N00°00'00"W a distance of 1,277.45 feet to a post, the location monument, thence S45°00'00"E a distance of 5.00 feet to a post at the southeast corner of the claim and THE POINT OF BEGINNING; thence N00°57'50"W a distance of 1,274.22 feet to a post; thence S89°36'10"W a distance of 657.01 feet to a post; thence S00°51'52"E a distance of 1,270.27 feet to a post; thence N89°56'39"E a distance of 659.26 feet to THE POINT OF BEGINNING. Said claim has an area of 19.22 Acres+/- more or less.

The undersigned agent claims the ground as described above and set forth on the attached map of White Cliffs 17 in Section 13, Township 9 South, Range 17 East of the Gila and Salt River Meridian.

Located and posted on the ground this  $23^{\circ}$  day

Locator

Phoenix Cement Company (Owner)

\_\_ day of May, 2017

Martin T. Etcheverry, RLS (Agent)

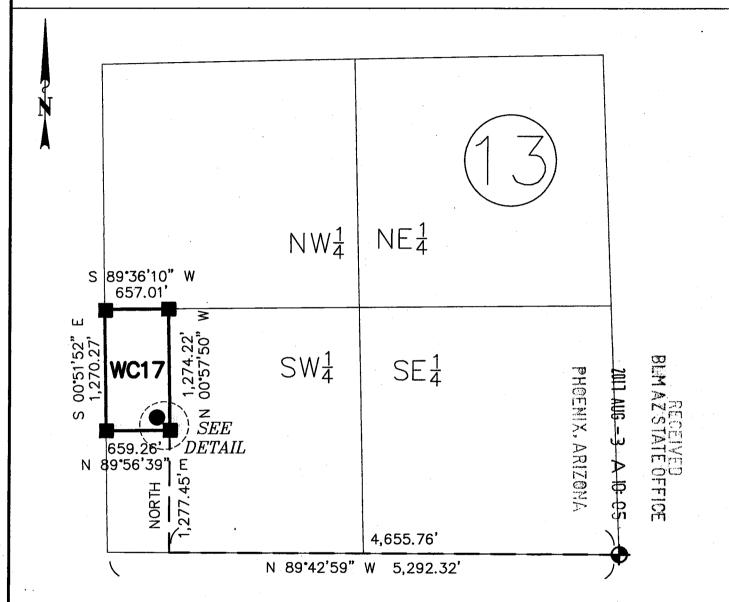
MAZSTATE OFFIC

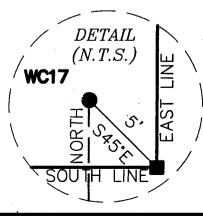
# A M G 4 4 5 1 7 3

## WHITE CLIFFS 17

PLACER MINING CLAIM

MAMMOTH MINING DISTRICT, PINAL COUNTY, ARIZONA
LOCATED IN THE SW1, OF SECTION 13, TOWNSHIP 9 SOUTH, RANGE 17
EAST OF THE GILA AND SALT RIVER MERIDIAN, ARIZONA





#### \*\*\* *LEGEND* \*\*\*

- LOCATION MONUMENT 1.5"X1.5" POST WITH PLASTIC BOTTLE ATTACHED CONTAINING THE LOCATION NOTICE
- - 1.5"X1.5" WOOD POST
- → − 1939 GLO BRASS CAP SE CORNER SECTION 13

CLAIM ACREAGE = 19.22+/- ACRES

LOCATOR
PHOENIX CEMENT COMPANY
P.O. BOX 428
CLARKDALE. ARIZONA 86324

SCALE: 1" = 1000' 0 500 1000 2000

## **Notice of Mining Location - Placer Claim**

Notice is hereby given that the **WHITE CLIFFS 18** placer mining claim has been located by Phoenix Cement Company, a Division of the Salt River Pima Maricopa Indian Community, a Federally-recognized Indian Tribe, doing business as Salt River Materials Group whose current mailing address is: P.O. Box 428, Clarkdale, AZ 86324.

The claim is located in the Mammoth Mining District, Pinal County, Arizona, and lies within the southwest quarter of Section 13, Township 9 South, Range 17 East of the Gila and Salt River Meridian. The course of the claim is North to South.

The claim is marked by five substantial posts; one post at the location monument and one post at each corner. All monuments are appropriately labeled 1 %" x 1 %" wood posts extending 4 feet above the ground. The location monument is set inside the southwest corner of the claim, approximately 3.5 feet east of the West line and 3.5 feet north of the South line of the claim.

The claim is 1,320 feet or less in the North South direction and 660 feet or less in the East West direction and more particularly described as follows:

Commencing at a 1939 GLO brass cap at the southeast corner of said section 13, thence N89°42'59"W a distance of 4,648.68 feet along the south line of section 13 thence N00°00'00"E a distance of 1,277.49 feet to a post, the location monument, thence S45°00'00"W a distance of 5.00 feet to a post at the southwest corner of the claim and THE POINT OF BEGINNING; thence N89°56'39"E a distance of 659.26 feet to a post; thence N01°03'45"W a distance of 1,278.17 feet to a post; thence S89°36'10"W a distance of 657.01 feet to a post; thence S00°57'50"E a distance of 1,274.22 feet to THE POINT OF BEGINNING. Said claim has an area of 19.28 Acres+/more or less.

The undersigned agent claims the ground as described above and set forth on the attached map of White Cliffs 18 in Section 13, Township 9 South, Range 17 East of the Gila and Salt River Meridian.

Located and posted on the ground this 23<sup>rd</sup> day of May, 201

Locator
Phoenix Cement Company (Owner)

Martin T. Etcheverry, RLS (Agent)

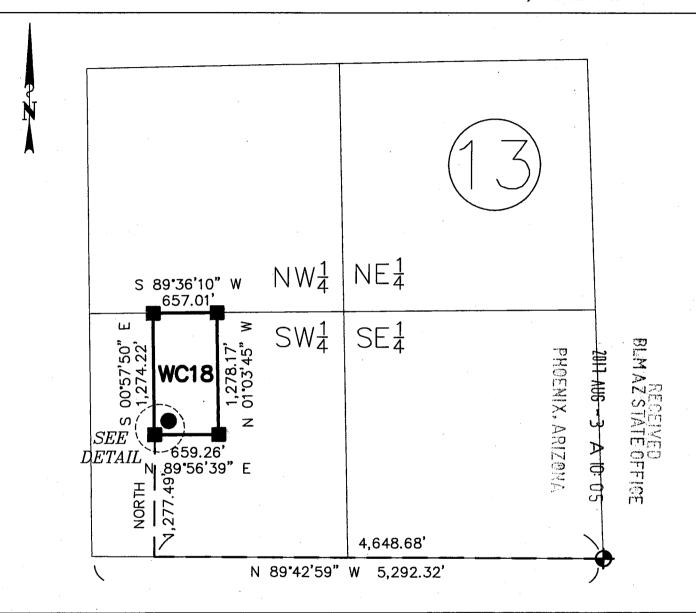
10:105 FFICE

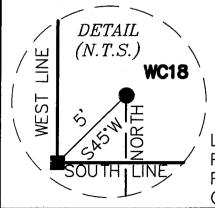
PLACER MINING CLAIM

MAMMOTH MINING DISTRICT, PINAL COUNTY, ARIZONA

LOCATED IN THE SW<sup>1</sup><sub>4</sub>, OF SECTION 13, TOWNSHIP 9 SOUTH, RANGE 17

EAST OF THE GILA AND SALT RIVER MERIDIAN, ARIZONA






#### \*\*\* LEGEND \*\*\*

- LOCATION MONUMENT 1.5"X1.5" POST WITH PLASTIC BOTTLE ATTACHED CONTAINING THE LOCATION NOTICE
- - 1.5"X1.5" WOOD POST
- → 1939 GLO BRASS CAP SE CORNER SECTION 13

CLAIM ACREAGE = 19..28+/- ACRES

LOCATOR
PHOENIX CEMENT COMPANY
P.O. BOX 428
CLARKDALE, ARIZONA 86324

SCALE: 1" = 1000'



# **Notice of Mining Location - Placer Claim**

Notice is hereby given that the **WHITE CLIFFS 19** placer mining claim has been located by Phoenix Cement Company, a Division of the Salt River Pima Maricopa Indian Community, a Federally-recognized Indian Tribe, doing business as Salt River Materials Group whose current mailing address is: P.O. Box 428, Clarkdale, AZ 86324.

The claim is located in the Mammoth Mining District, Pinal County, Arizona, and lies within the southwest quarter of Section 13, Township 9 South, Range 17 East of the Gila and Salt River Meridian. The course of the claim is North to South.

The claim is marked by five substantial posts; one post at the location monument and one post at each corner. All monuments are appropriately labeled  $1\,\%$ " x  $1\,\%$ " wood posts extending 4 feet above the ground. The location monument is set inside the southeast corner of the claim, approximately 3.5 feet west of the East line and 3.5 feet north of the South line of the claim.

The claim is 1,320 feet or less in the North South direction and 660 feet or less in the East West direction and more particularly described as follows:

Commencing at a 1939 GLO brass cap at the southeast corner of said section 13, thence N89°42'59"W a distance of 3,337.22 feet along the south line of section 13 thence N00°00'00"W a distance of 1,285.26 feet to a post, the location monument, thence S45°00'00"E a distance of 5.00 feet to a post at the southeast corner of the claim and THE POINT OF BEGINNING; thence N01°09'38"W a distance of 1,282.12 feet to a post; thence S89°36'10"W a distance of 657.01 feet to a post; thence S01°03'45"E a distance of 1,278.17 feet to a post; thence N89°56'39"E a distance of 659.26 feet to THE POINT OF BEGINNING. Said claim has an area of 19.34 Acres+/- more or less.

The undersigned agent claims the ground as described above and set forth on the attached map of White Cliffs 19 in Section 13, Township 9 South, Range 17 East of the Gila and Salt River Meridian.

Located and posted on the ground this 23<sup>rd</sup> day of May, 2017

Locator

Phoenix Cement Company (Owner)

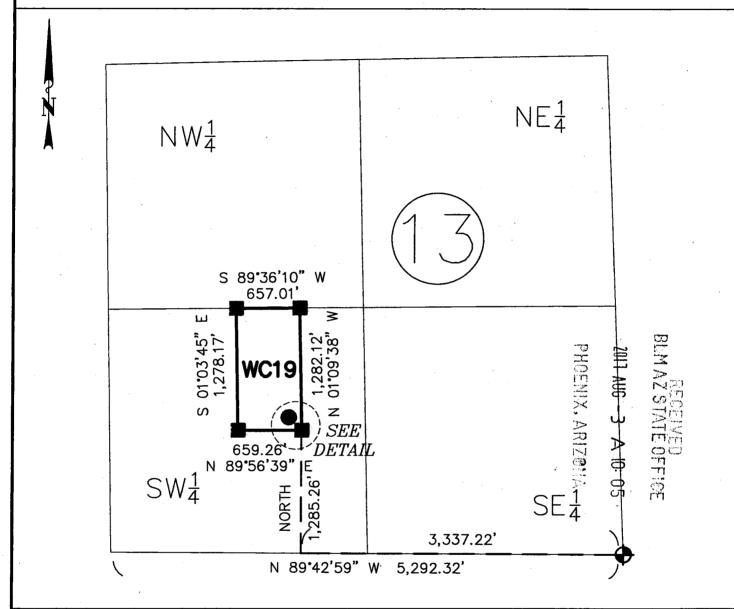
Melan a Mary

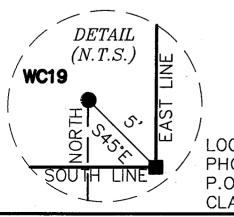
Martin T. Etcheverry, RLS (Agent)

AZ STATE OFF

PLACER MINING CLAIM

MAMMOTH MINING DISTRICT, PINAL COUNTY, ARIZONA
LOCATED IN THE SW1, OF SECTION 13, TOWNSHIP 9 SOUTH, RANGE 17
EAST OF THE GILA AND SALT RIVER MERIDIAN, ARIZONA



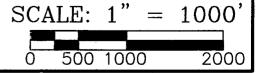


#### \*\*\* LEGEND \*\*\*

- LOCATION MONUMENT 1.5"X1.5" POST WITH PLASTIC BOTTLE ATTACHED CONTAINING THE LOCATION NOTICE
- - 1.5"X1.5" WOOD POST
- → 1939 GLO BRASS CAP SE CORNER SECTION 13

CLAIM ACREAGE = 19.34+/- ACRES

LOCATOR
PHOENIX CEMENT COMPANY
P.O. BOX 428
CLARKDALE, ARIZONA 86324



# **Notice of Mining Location - Placer Claim**

Notice is hereby given that the **WHITE CLIFFS 20** placer mining claim has been located by Phoenix Cement Company, a Division of the Salt River Pima Maricopa Indian Community, a Federally-recognized Indian Tribe, doing business as Salt River Materials Group whose current mailing address is: P.O. Box 428, Clarkdale, AZ 86324.

The claim is located in the Mammoth Mining District, Pinal County, Arizona, and lies within the southwest quarter of Section 13, Township 9 South, Range 17 East of the Gila and Salt River Meridian. The course of the claim is North to South.

The claim is marked by five substantial posts; one post at the location monument and one post at each corner. All monuments are appropriately labeled  $1\,\%$ " x  $1\,\%$ " wood posts extending 4 feet above the ground. The location monument is set inside the southwest corner of the claim, approximately 3.5 feet east of the West line and 3.5 feet north of the South line of the claim.

The claim is 1,320 feet or less in the North South direction and 660 feet or less in the East West direction and more particularly described as follows:

Commencing at a 1939 GLO brass cap at the southeast corner of said section 13, thence N89°42'59"W a distance of 3,330.15 feet along the south line of section 13 thence N00°00'00"E a distance of 1,285.30 feet to a post, the location monument, thence S45°00'00"W a distance of 5.00 feet to a post at the southwest corner of the claim and THE POINT OF BEGINNING; thence N89°56'39"E a distance of 659.26 feet to a post; thence N01°15'30"W a distance of 1,286.08 feet to a post; thence S89°36'10"W a distance of 657.01 feet to a post; thence S01°09'38"E a distance of 1,282.12 feet to THE POINT OF BEGINNING. Said claim has an area of 19.40 Acres+/-more or less.

The undersigned agent claims the ground as described above and set forth on the attached map of White Cliffs 20 in Section 13, Township 9 South, Range 17 East of the Gila and Salt River Meridian.

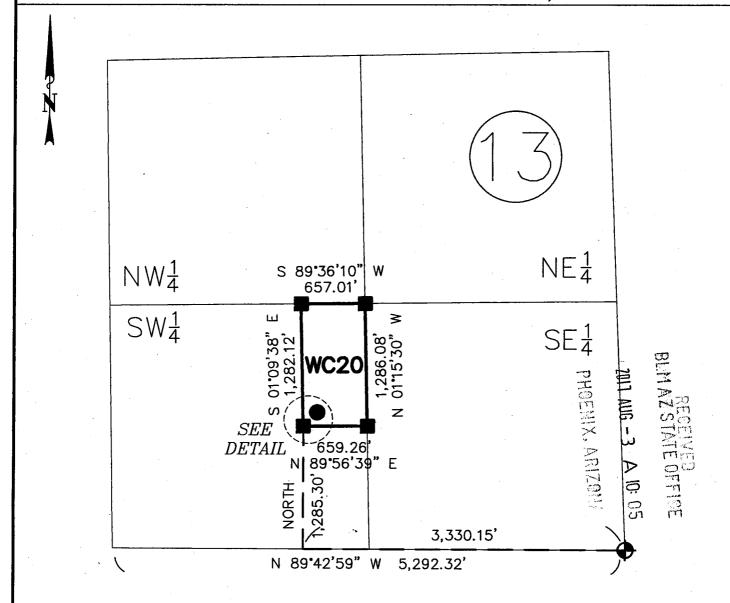
Located and posted on the ground this 23rd day of May, 2017	PHOEND	ZOIT AUG	LMAZS
Phoenix Cement Company (Owner)  Martin T. Etcheverry, RLS (Agent)	CARTONA	-3 A 10: 05	TATE OFFICE

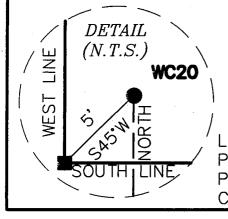
PLACER MINING CLAIM

MAMMOTH MINING DISTRICT, PINAL COUNTY, ARIZONA

LOCATED IN THE SW1, OF SECTION 13, TOWNSHIP 9 SOUTH, RANGE 17

EAST OF THE GILA AND SALT RIVER MERIDIAN, ARIZONA





#### 

- LOCATION MONUMENT 1.5"X1.5" POST WITH PLASTIC BOTTLE ATTACHED CONTAINING THE LOCATION NOTICE
- - 1.5"X1.5" WOOD POST
- → 1939 GLO BRASS CAP SE CORNER SECTION 13

CLAIM ACREAGE = 19.40+/- ACRES

LOCATOR
PHOENIX CEMENT COMPANY
P.O. BOX 428
CLARKDALE, ARIZONA 86324

SCALE: 1" = 1000' 0 500 1000 2000

# **Notice of Mining Location - Placer Claim**

Notice is hereby given that the **WHITE CLIFFS 21** placer mining claim has been located by Phoenix Cement Company, a Division of the Salt River Pima Maricopa Indian Community, a Federally-recognized Indian Tribe, doing business as Salt River Materials Group whose current mailing address is: P.O. Box 428, Clarkdale, AZ 86324.

The claim is located in the Mammoth Mining District, Pinal County, Arizona, and lies within the southeast quarter of Section 13, Township 9 South, Range 17 East of the Gila and Salt River Meridian. The course of the claim is North to South.

The claim is marked by five substantial posts; one post at the location monument and one post at each corner. All monuments are appropriately labeled 1 %" x 1 %" wood posts extending 4 feet above the ground. The location monument is set inside the southeast corner of the claim, approximately 3.5 feet west of the East line and 3.5 feet north of the South line of the claim.

The claim is 1,320 feet or less in the North South direction and 660 feet or less in the East West direction and more particularly described as follows:

Commencing at a 1939 GLO brass cap at the southeast corner of said section 13, thence N89°42'59"W a distance of 2,021.82 feet along the south line of section 13 thence N00°00'00"W a distance of 1,293.02 feet to a post, the location monument, thence S45°00'00"E a distance of 5.00 feet to a post at the southeast corner of the claim and THE POINT OF BEGINNING; thence N01°29'42"W a distance of 1,290.10 feet to a post; thence S89°36'13"W a distance of 650.73 feet to a post; thence S01°15'31"E a distance of 1,286.09 feet to a post; thence N89°56'46"E a distance of 656.12 feet to THE POINT OF BEGINNING. Said claim has an area of 19.32 Acres+/- more or less.

The undersigned agent claims the ground as described above and set forth on the attached map of White Cliffs 21 in Section 13, Township 9 South, Range 17 East of the Gila and Salt River Meridian.

Located and posted on the ground this 23rd day of May, 2017

Locator

Phoenix Cement Company (Owner)

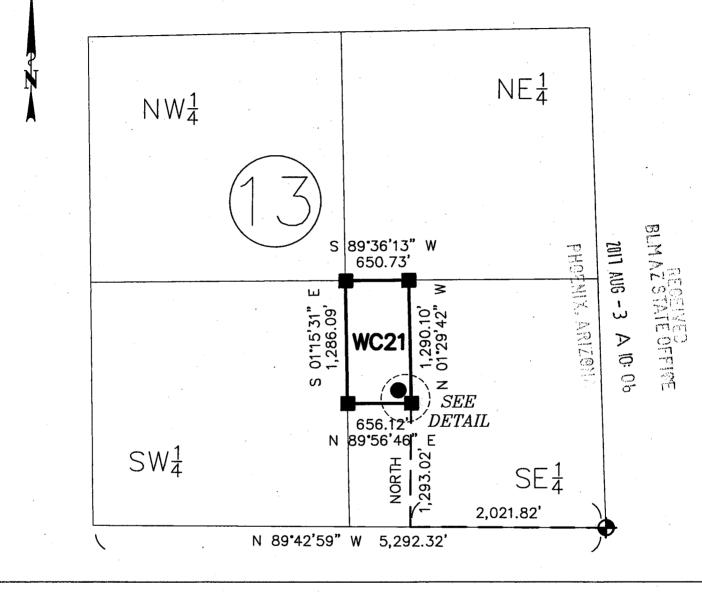
Martin T. Etcheverry, RLS (Agent)

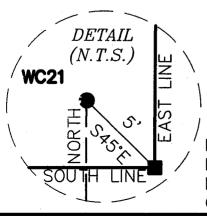
PLACER MINING CLAIM

MAMMOTH MINING DISTRICT, PINAL COUNTY, ARIZONA

LOCATED IN THE SW1, OF SECTION 13, TOWNSHIP 9 SOUTH, RANGE 17

EAST OF THE GILA AND SALT RIVER MERIDIAN, ARIZONA



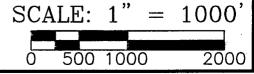


#### \*\*\* LEGEND \*\*\*

- LOCATION MONUMENT 1.5"X1.5" POST WITH PLASTIC BOTTLE ATTACHED CONTAINING THE LOCATION NOTICE
- - 1.5"X1.5" WOOD POST
- → 1939 GLO BRASS CAP SE CORNER SECTION 13

  CLAIM ACREAGE = 19.32+/- ACRES

LOCATOR
PHOENIX CEMENT COMPANY
P.O. BOX 428
CLARKDALE, ARIZONA 86324



# **Notice of Mining Location - Placer Claim**

Notice is hereby given that the **WHITE CLIFFS 22** placer mining claim has been located by Phoenix Cement Company, a Division of the Salt River Pima Maricopa Indian Community, a Federally-recognized Indian Tribe, doing business as Salt River Materials Group whose current mailing address is: P.O. Box 428, Clarkdale, AZ 86324.

The claim is located in the Mammoth Mining District, Pinal County, Arizona, and lies within the southeast quarter of Section 13, Township 9 South, Range 17 East of the Gila and Salt River Meridian. The course of the claim is North to South.

The claim is marked by five substantial posts; one post at the location monument and one post at each corner. All monuments are appropriately labeled 1% x 1% wood posts extending 4 feet above the ground. The location monument is set inside the southwest corner of the claim, approximately 3.5 feet east of the West line and 3.5 feet north of the South line of the claim.

The claim is 1,320 feet or less in the North South direction and 660 feet or less in the East West direction and more particularly described as follows:

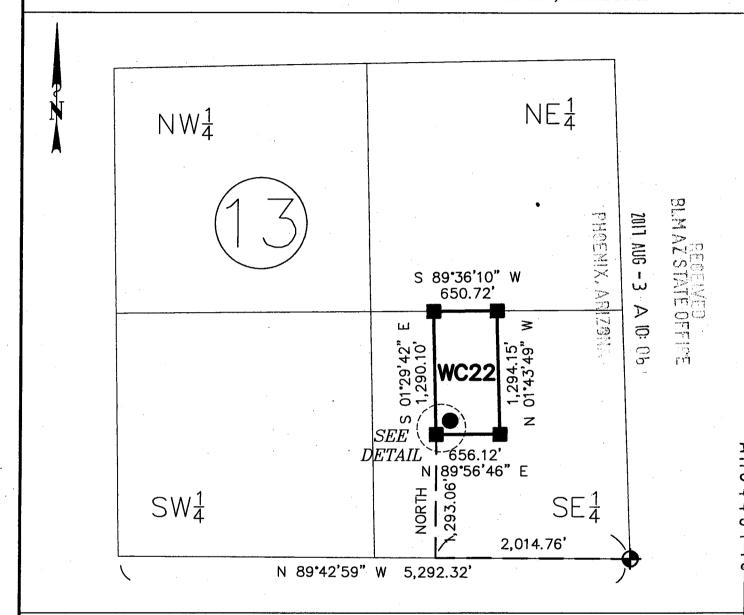
Commencing at a 1939 GLO brass cap at the southeast corner of said section 13, thence N89°42'59"W a distance of 2,014.76 feet along the south line of section 13 thence N00°00'00"E a distance of 1,293.06 feet to a post, the location monument, thence S45°00'00"W a distance of 5.00 feet to a post at the southwest corner of the claim and THE POINT OF BEGINNING; thence N89°56'46"E a distance of 656.12 feet to a post; thence N01°43'49"W a distance of 1,294.15 feet to a post; thence S89°36'10"W a distance of 650.72 feet to a post; thence S01°29'42"E a distance of 1,290.10 feet to THE POINT OF BEGINNING. Said claim has an area of 19.38 Acres+/more or less.

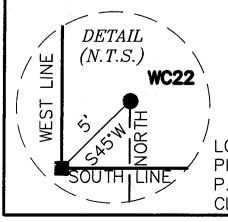
The undersigned agent claims the ground as described above and set forth on the attached map of White Cliffs 22 in Section 13, Township 9 South, Range 17 East of the Gila and Salt River Meridian.

		E		
Located and posted on the ground this _	23 <sup>rd</sup> day of May, 2017		AUG - 3	AZ STA
Locator Phoenix Cement Company (Owner)	Martin T. Etcheverry, RLS (Agent)	A R	_ <u>©</u>	
			<u>ු</u>	

PLACER MINING CLAIM

MAMMOTH MINING DISTRICT, PINAL COUNTY, ARIZONA
LOCATED IN THE SE<sup>1</sup>/<sub>4</sub>, OF SECTION 13, TOWNSHIP 9 SOUTH, RANGE 17
EAST OF THE GILA AND SALT RIVER MERIDIAN. ARIZONA



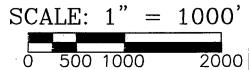


#### \*\*\* *LEGEND* \*\*\*

- LOCATION MONUMENT 1.5"X1.5" POST WITH PLASTIC BOTTLE ATTACHED CONTAINING THE LOCATION NOTICE
- - 1.5"X1.5" WOOD POST
- → 1939 GLO BRASS CAP SE CORNER SECTION 13

CLAIM ACREAGE = 19.38+/- ACRES

LOCATOR
PHOENIX CEMENT COMPANY
P.O. BOX 428
CLARKDALE, ARIZONA 86324



# **Notice of Mining Location - Placer Claim**

Notice is hereby given that the **WHITE CLIFFS 23** placer mining claim has been located by Phoenix Cement Company, a Division of the Salt River Pima Maricopa Indian Community, a Federally-recognized Indian Tribe, doing business as Salt River Materials Group whose current mailing address is: P.O. Box 428, Clarkdale, AZ 86324.

The claim is located in the Mammoth Mining District, Pinal County, Arizona, and lies within the southeast quarter of Section 13, Township 9 South, Range 17 East of the Gila and Salt River Meridian. The course of the claim is North to South.

The claim is marked by five substantial posts; one post at the location monument and one post at each corner. All monuments are appropriately labeled  $1\,\%$ " x  $1\,\%$ " wood posts extending 4 feet above the ground. The location monument is set inside the southeast corner of the claim, approximately 3.5 feet west of the East line and 3.5 feet north of the South line of the claim.

The claim is 1,320 feet or less in the North South direction and 660 feet or less in the East West direction and more particularly described as follows:

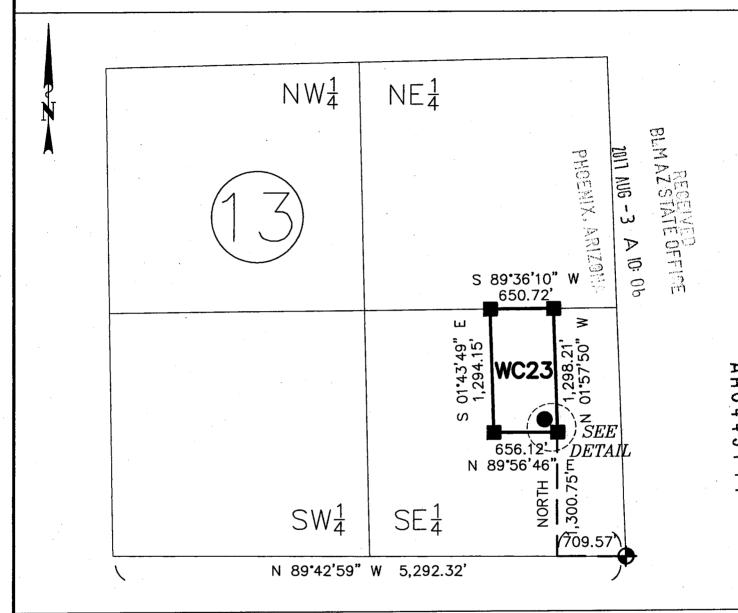
Commencing at a 1939 GLO brass cap at the southeast corner of said section 13, thence N89°42'59"W a distance of 709.57 feet along the south line of section 13 thence N00°00'00"W a distance of 1,300.75 feet to a post, the location monument, thence S45°00'00"E a distance of 5.00 feet to a post at the southeast corner of the claim and THE POINT OF BEGINNING; thence N01°57'50"W a distance of 1,298.21 feet to a post; thence S89°36'10"W a distance of 650.72 feet to a post; thence S01°43'49"E a distance of 1,294.15 feet to a post; thence N89°56'46"E a distance of 656.12 feet to THE POINT OF BEGINNING. Said claim has an area of 19.44 Acres+/more or less.

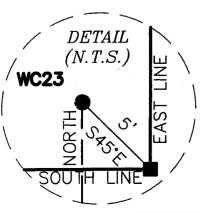
The undersigned agent claims the ground as described above and set forth on the attached map of White Cliffs 23 in Section 13, Township 9 South, Range 17 East of the Gila and Salt River Meridian.

	× × ×	(2)	တ
Located and posted on the ground this	23 <sup>rd</sup> day of May, 2017	ယ်	50
and posted on the ground this	uay of Iviay, 2017	$\triangleright$	m
Locator	Mitin to Thing	$\Box$	H
Phoenix Cement Company (Owner)	Martin T. Etcheverry, RLS (Agent)	<u></u>	A

PLACER MINING CLAIM

MAMMOTH MINING DISTRICT, PINAL COUNTY, ARIZONA
LOCATED IN THE SE<sup>1</sup><sub>4</sub>, OF SECTION 13, TOWNSHIP 9 SOUTH, RANGE 17
EAST OF THE GILA AND SALT RIVER MERIDIAN, ARIZONA





### \*\*\* LEGEND \*\*\*

- LOCATION MONUMENT 1.5"X1.5" POST WITH PLASTIC BOTTLE ATTACHED CONTAINING THE LOCATION NOTICE
- - 1.5"X1.5" WOOD POST
- → 1939 GLO BRASS CAP SE CORNER SECTION 13

CLAIM ACREAGE = 19.44+/- ACRES

LOCATOR
PHOENIX CEMENT COMPANY
P.O. BOX 428
CLARKDALE, ARIZONA 86324

### **Notice of Mining Location - Placer Claim**

Notice is hereby given that the **WHITE CLIFFS 24** placer mining claim has been located by Phoenix Cement Company, a Division of the Salt River Pima Maricopa Indian Community, a Federally-recognized Indian Tribe, doing business as Salt River Materials Group whose current mailing address is: P.O. Box 428, Clarkdale, AZ 86324.

The claim is located in the Mammoth Mining District, Pinal County, Arizona, and lies within the southeast quarter of Section 13, Township 9 South, Range 17 East of the Gila and Salt River Meridian. The course of the claim is North to South.

The claim is marked by five substantial posts; one post at the location monument and one post at each corner. All monuments are appropriately labeled  $1\,\%$ " x  $1\,\%$ " wood posts extending 4 feet above the ground. The location monument is set inside the southwest corner of the claim, approximately 3.5 feet east of the West line and 3.5 feet north of the South line of the claim.

The claim is 1,320 feet or less in the North South direction and 660 feet or less in the East West direction and more particularly described as follows:

Commencing at a 1939 GLO brass cap at the southeast corner of said section 13, thence N89°42'59"W a distance of 702.50 feet along the south line of section 13 thence N00°00'00"E a distance of 1,300.79 feet to a post, the location monument, thence S45°00'00"W a distance of 5.00 feet to a post at the southwest corner of the claim and THE POINT OF BEGINNING; thence N89°56'46"E a distance of 656.12 feet to a post; thence N02°11'47"W a distance of 1,302.30 feet to a post; thence S89°36'10"W a distance of 650.72 feet to a post; thence S01°57'50"E a distance of 1,298.21 feet to THE POINT OF BEGINNING. Said claim has an area of 19.49 Acres+/more or less.

The undersigned agent claims the ground as described above and set forth on the attached map of White Cliffs 24 in Section 13, Township 9 South, Range 17 East of the Gila and Salt River Meridian.

	S		
Located and posted on the ground this 23rd day of May, 2017	M	VIUG -	AZSI
	2	w	DI
Locator Mater to telling	20	$\triangleright$	me
Phoenix Cement Company (Owner) Martin T. Etcheverry, RLS (Agent)	(3)	$\stackrel{\hookleftarrow}{\supset}$	77
		$\sim$	15

# AMOU 45 188

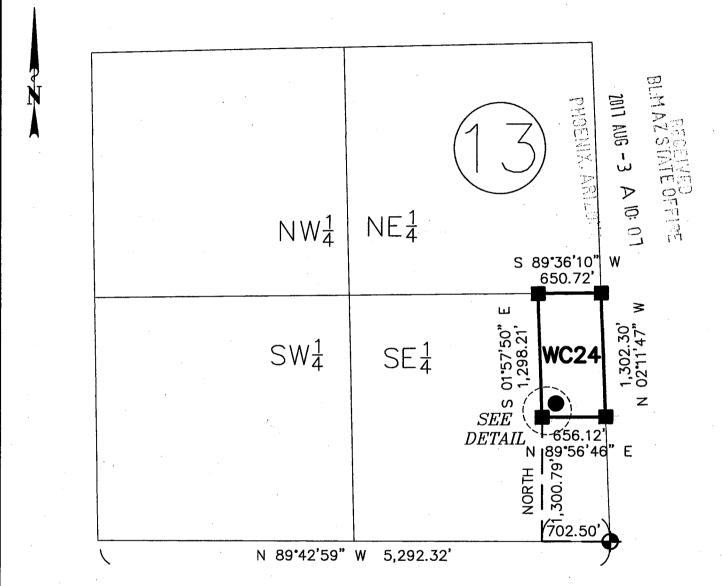
## WHITE CLIFFS 24

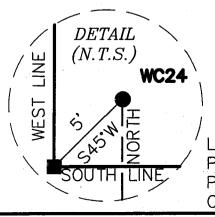
PLACER MINING CLAIM

MAMMOTH MINING DISTRICT, PINAL COUNTY, ARIZONA

CATED IN THE SE<sup>1</sup> OF SECTION 12 TOWNSHIP O SOUTH F

LOCATED IN THE SE<sup>1</sup><sub>4</sub>, OF SECTION 13, TOWNSHIP 9 SOUTH, RANGE 17 EAST OF THE GILA AND SALT RIVER MERIDIAN, ARIZONA





### \*\*\* *LEGEND* \*\*\*

- LOCATION MONUMENT 1.5"X1.5" POST WITH PLASTIC BOTTLE ATTACHED CONTAINING THE LOCATION NOTICE
- - 1.5"X1.5" WOOD POST
- → 1939 GLO BRASS CAP SE CORNER SECTION 13

CLAIM ACREAGE = 19.49+/- ACRES

LOCATOR
PHOENIX CEMENT COMPANY
P.O. BOX 428
CLARKDALE, ARIZONA 86324

### **Notice of Mining Location - Placer Claim**

Notice is hereby given that the **WHITE CLIFFS 25** placer mining claim has been located by Phoenix Cement Company, a Division of the Salt River Pima Maricopa Indian Community, a Federally-recognized Indian Tribe, doing business as Salt River Materials Group whose current mailing address is: P.O. Box 428, Clarkdale, AZ 86324.

The claim is located in the Mammoth Mining District, Pinal County, Arizona, and lies within the southwest quarter of Section 13, Township 9 South, Range 17 East of the Gila and Salt River Meridian. The course of the claim is North to South.

The claim is marked by five substantial posts; one post at the location monument and one post at each corner. All monuments are appropriately labeled 1 %" x 1 %" wood posts extending 4 feet above the ground. The location monument is set inside the southeast corner of the claim, approximately 3.5 feet west of the East line and 3.5 feet south of the North line of the claim.

The claim is 1,320 feet or less in the North South direction and 660 feet or less in the East West direction and more particularly described as follows:

Commencing at a 1939 GLO brass cap at the southeast corner of said section 13, thence N89°42'59"W a distance of 4,655.76 feet along the south line of section 13 thence N00°00'00"W a distance of 1,270.38 feet to a post, the location monument, thence N45°00'00"E a distance of 5.00 feet to a post at the northeast corner of the claim and THE POINT OF BEGINNING; thence S89°56'39"W a distance of 659.26 feet to a post; thence S01°25'12"E a distance of 1,270.57 feet to a post; thence S89°42'59"E a distance of 660.00 feet to a post; thence N01°26'55"W a distance of 1,274.50 feet to THE POINT OF BEGINNING. Said claim has an area of 19.26 Acres+/- more or less.

The undersigned agent claims the ground as described above and set forth on the attached map of White Cliffs 25 in Section 13, Township 9 South, Range 17 East of the Gila and Salt River Meridian.

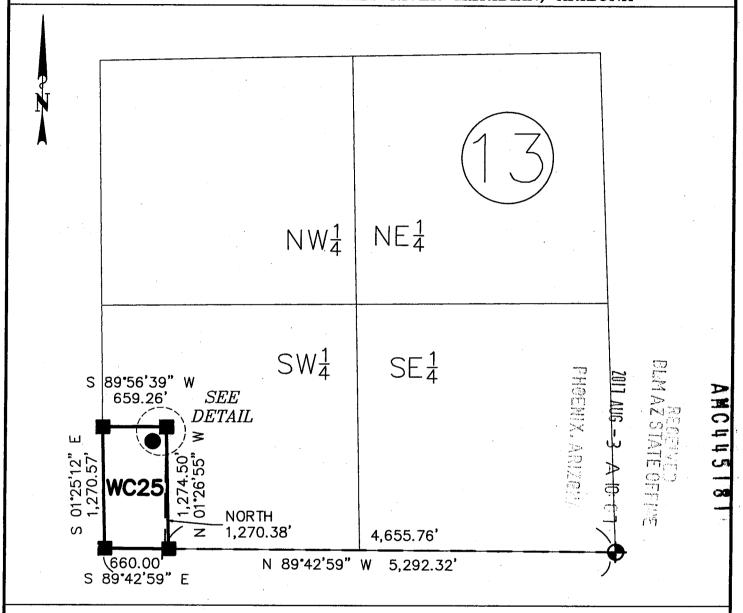
		2011	energy mends
Located and posted on the ground this $23^{rd}$ day of May, 2017	三	100 -	12.81
	<b>&gt;</b>	ù	
Locator Mayor to Mysses		$\geq$	TTI-
Phoenix Cement Company (Owner) Martin T. Etcheverry, RLS (Agent)	(3)	$\stackrel{\hookleftarrow}{\bigcirc}$	
		<u> </u>	755 F151

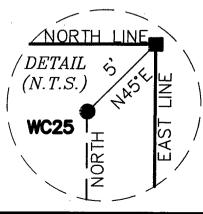
PLACER MINING CLAIM

MAMMOTH MINING DISTRICT, PINAL COUNTY, ARIZONA

LOCATED IN THE SW1, OF SECTION 13, TOWNSHIP 9 SOUTH, RANGE 17

EAST OF THE GILA AND SALT RIVER MERIDIAN. ARIZONA





### \*\*\* LEGEND \*\*\*

- LOCATION MONUMENT 1.5"X1.5" POST WITH PLASTIC BOTTLE ATTACHED CONTAINING THE LOCATION NOTICE
- 1.5"X1.5" WOOD POST
- → − 1939 GLO BRASS CAP SE CORNER SECTION 13

CLAIM ACREAGE = 19.26+/- ACRES

LOCATOR
PHOENIX CEMENT COMPANY
P.O. BOX 428
CLARKDALE, ARIZONA 86324

### **Notice of Mining Location - Placer Claim**

Notice is hereby given that the **WHITE CLIFFS 26** placer mining claim has been located by Phoenix Cement Company, a Division of the Salt River Pima Maricopa Indian Community, a Federally-recognized Indian Tribe, doing business as Salt River Materials Group whose current mailing address is: P.O. Box 428, Clarkdale, AZ 86324.

The claim is located in the Mammoth Mining District, Pinal County, Arizona, and lies within the southwest quarter of Section 13, Township 9 South, Range 17 East of the Gila and Salt River Meridian. The course of the claim is North to South.

The claim is marked by five substantial posts; one post at the location monument and one post at each corner. All monuments are appropriately labeled 1 ½" x 1 ½" wood posts extending 4 feet above the ground. The location monument is set inside the northwest corner of the claim, approximately 3.5 feet east of the West line and 3.5 feet south of the North line of the claim.

The claim is 1,320 feet or less in the North South direction and 660 feet or less in the East West direction and more particularly described as follows:

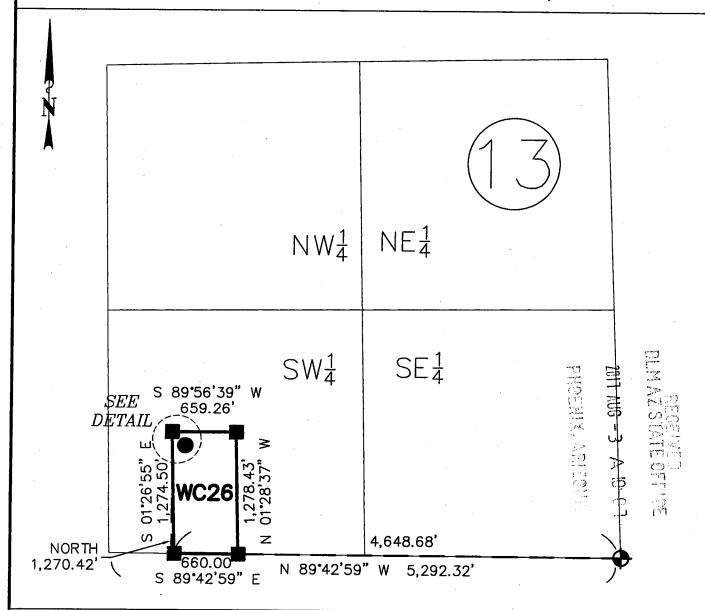
Commencing at a 1939 GLO brass cap at the southeast corner of said section 13, thence N89°42'59"W a distance of 4,648.68 feet along the south line of section 13 thence N00°00'00"W a distance of 1,270.42 feet to a post, the location monument; thence N45°00'00"W a distance of 5.00 feet to a post at the northwest corner of the claim and THE POINT OF BEGINNING; thence S01°26'55"E a distance of 1,274.50 feet to a post; thence S89°42'59"E a distance of 660.00 feet to a post; thence N01°28'37"W a distance of 1,278.43 feet to a post; thence S89°56'39"W a distance of 659.26 feet to THE POINT OF BEGINNING. Said claim has an area of 19.32 Acres+/- more or less.

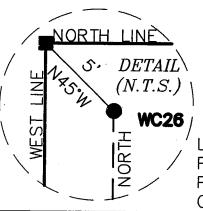
The undersigned agent claims the ground as described above and set forth on the attached map of White Cliffs 26 in Section 13, Township 9 South, Range 17 East of the Gila and Salt River Meridian.

		13		
	0.2-4	. 6777	5	N
Located and posted on the ground this	day of May, 2017		u	Si
	met Tell	.20	$\supset$	mig
Locator	Malin C. Elling		$\supset$	-17
Phoenix Cement Company (Owner)	Martin T. Etcheverry, RLS (Agent)		$\Box$	7

PLACER MINING CLAIM

MAMMOTH MINING DISTRICT, PINAL COUNTY, ARIZONA
LOCATED IN THE SW1, OF SECTION 13, TOWNSHIP 9 SOUTH, RANGE 17
EAST OF THE GILA AND SALT RIVER MERIDIAN, ARIZONA

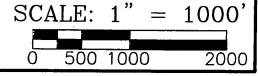




### \*\*\* LEGEND \*\*\*

- LOCATION MONUMENT 1.5"X1.5" POST WITH PLASTIC BOTTLE ATTACHED CONTAINING THE LOCATION NOTICE
- 1.5"X1.5" WOOD POST
- → 1939 GLO BRASS CAP SE CORNER SECTION 13

CLAIM ACREAGE = 19.32+/- ACRES



### **Notice of Mining Location - Placer Claim**

Notice is hereby given that the **WHITE CLIFFS 27** placer mining claim has been located by Phoenix Cement Company, a Division of the Salt River Pima Maricopa Indian Community, a Federally-recognized Indian Tribe, doing business as Salt River Materials Group whose current mailing address is: P.O. Box 428, Clarkdale, AZ 86324.

The claim is located in the Mammoth Mining District, Pinal County, Arizona, and lies within the southwest quarter of Section 13, Township 9 South, Range 17 East of the Gila and Salt River Meridian. The course of the claim is North to South.

The claim is marked by five substantial posts; one post at the location monument and one post at each corner. All monuments are appropriately labeled  $1 \frac{1}{2}$ " x  $1 \frac{1}{2}$ " wood posts extending 4 feet above the ground. The location monument is set inside the northeast corner of the claim, approximately 3.5 feet west of the East line and 3.5 feet south of the North line of the claim.

The claim is 1,320 feet or less in the North South direction and 660 feet or less in the East West direction and more particularly described as follows:

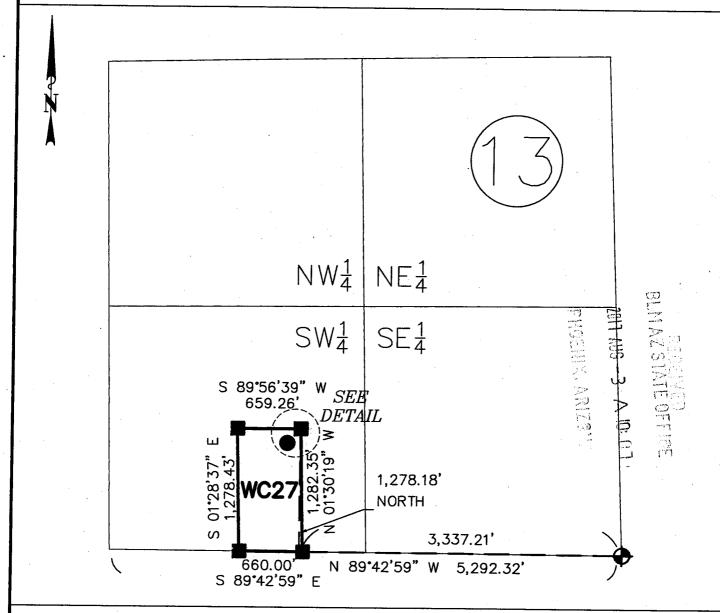
Commencing at a 1939 GLO brass cap at the southeast corner of said section 13, thence N89°42'59"W a distance of 3,337.21 feet along the south line of section 13; thence N00°00'00"E a distance of 1,278.18 feet to a post, the location monument; thence N44°51'47"E a distance of 5.00 feet to a post at the northeast corner of the claim and THE POINT OF BEGINNING; thence S89°56'39"W a distance of 659.26 feet to a post; thence S01°28'37"E a distance of 1,278.43 feet to a post; thence S89°42'59"E a distance of 660.00 feet to a post; thence N01°30'19"W a distance of 1,282.35 feet to THE POINT OF BEGINNING. Said claim has an area of 19.38 Acres+/more or less.

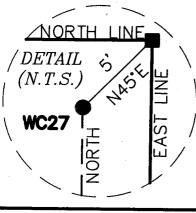
map of White Cliffs 27 in Section 13, Tow Meridian.	nship 9 South, Range 17 East of the	e Gila	and Sal	t River
			9nv I	AND SOLVER
Located and posted on the ground this _	23 rd day of May, 2017		$\dot{\omega}$	ameng d
Locator	ant to the		D	
Locator Phoenix Cement Company (Owner)	Martin T. Etcheverry, RLS (Agent)	nj	<u> </u>	r <del>d</del>

The undersigned agent claims the ground as described above and set forth on the attached

PLACER MINING CLAIM

MAMMOTH MINING DISTRICT, PINAL COUNTY, ARIZONA LOCATED IN THE SW1, OF SECTION 13, TOWNSHIP 9 SOUTH, RANGE 17 EAST OF THE GILA AND SALT RIVER MERIDIAN, ARIZONA





### \*\*\* *LEGEND* \*\*\*

- LOCATION MONUMENT 1.5"X1.5" POST WITH PLASTIC BOTTLE ATTACHED CONTAINING THE LOCATION NOTICE
- - 1.5"X1.5" WOOD POST
- → − 1939 GLO BRASS CAP SE CORNER SECTION 13

CLAIM ACREAGE = 19.38+/- ACRES

LOCATOR
PHOENIX CEMENT COMPANY
P.O. BOX 428
CLARKDALE, ARIZONA 86324

### **Notice of Mining Location - Placer Claim**

Notice is hereby given that the **WHITE CLIFFS 28** placer mining claim has been located by Phoenix Cement Company, a Division of the Salt River Pima Maricopa Indian Community, a Federally-recognized Indian Tribe, doing business as Salt River Materials Group whose current mailing address is: P.O. Box 428, Clarkdale, AZ 86324.

The claim is located in the Mammoth Mining District, Pinal County, Arizona, and lies within the southwest and southeast quarter of Section 13, Township 9 South, Range 17 East of the Gila and Salt River Meridian. The course of the claim is North to South.

The claim is marked by five substantial posts; one post at the location monument and one post at each corner. All monuments are appropriately labeled  $1 \frac{1}{2}$ " x  $1 \frac{1}{2}$ " wood posts extending 4 feet above the ground. The location monument is set inside the northwest corner of the claim, approximately 3.5 feet east of the West line and 3.5 feet south of the North line of the claim.

The claim is 1,320 feet or less in the North South direction and 660 feet or less in the East West direction and more particularly described as follows:

Commencing at a 1939 GLO brass cap at the southeast corner of said section 13, thence N89°42'59"W a distance of 3,330.14 feet along the south line of section 13; thence N00°00'00"W a distance of 1,278.22 feet to a post, the location monument; thence N44°59'17"W a distance of 5.01 feet to a post at the northwest corner of the claim and THE POINT OF BEGINNING; thence S01°30'19"E a distance of 1,282.35 feet to a post; thence S89°42'59"E a distance of 660.00 feet to a post; thence N01°31'59"W a distance of 1,286.27 feet to a post; thence S89°56'42"W a distance of 659.27 feet to THE POINT OF BEGINNING. Said claim has an area of 19.44 Acres+/- more or less.

The undersigned agent claims the ground as described above and set forth on the attached map of White Cliffs 28 in Section 13, Township 9 South, Range 17 East of the Gila and Salt River Meridian.

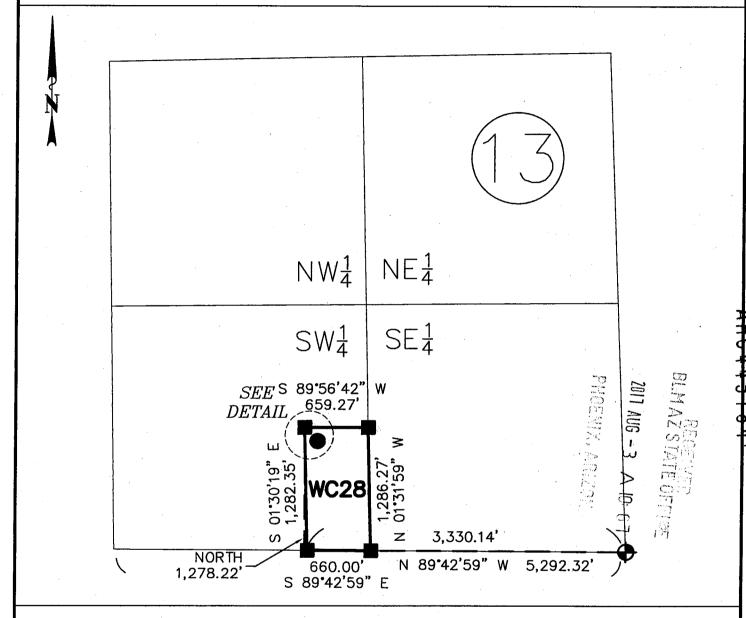
	179	3	829
Located and posted on the ground this _	23'9 day of May, 2017	ů	
	met = 11	D	(M)
Locator	Willen 1. Eluis	10	-77
Phoenix Cement Company (Owner)	Martin T. Etcheverry, RLS (Agent)		survey.

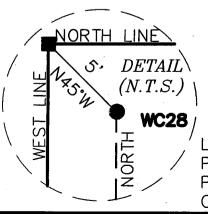
PLACER MINING CLAIM

MAMMOTH MINING DISTRICT, PINAL COUNTY, ARIZONA

LOCATED IN THE  $SW_4^1$  &  $SE_4^1$ , OF SECTION 13, TOWNSHIP 9 SOUTH,

RANGE 17 EAST OF THE GILA AND SALT RIVER MERIDIAN, ARIZONA

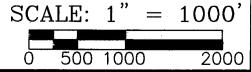




### \*\*\* LEGEND \*\*\*

- LOCATION MONUMENT 1.5"X1.5" POST WITH PLASTIC BOTTLE ATTACHED CONTAINING THE LOCATION NOTICE
- - 1.5"X1.5" WOOD POST
- → − 1939 GLO BRASS CAP SE CORNER SECTION 13

CLAIM ACREAGE = 19.44+/- ACRES



## **Notice of Mining Location - Placer Claim**

Notice is hereby given that the **WHITE CLIFFS 29** placer mining claim has been located by Phoenix Cement Company, a Division of the Salt River Pima Maricopa Indian Community, a Federally-recognized Indian Tribe, doing business as Salt River Materials Group whose current mailing address is: P.O. Box 428, Clarkdale, AZ 86324.

The claim is located in the Mammoth Mining District, Pinal County, Arizona, and lies within the southeast quarter of Section 13, Township 9 South, Range 17 East of the Gila and Salt River Meridian. The course of the claim is North to South.

The claim is marked by five substantial posts; one post at the location monument and one post at each corner. All monuments are appropriately labeled  $1\,\%$ " x  $1\,\%$ " wood posts extending 4 feet above the ground. The location monument is set inside the northeast corner of the claim, approximately 3.5 feet west of the East line and 3.5 feet south of the North line of the claim.

The claim is 1,320 feet or less in the North South direction and 660 feet or less in the East West direction and more particularly described as follows:

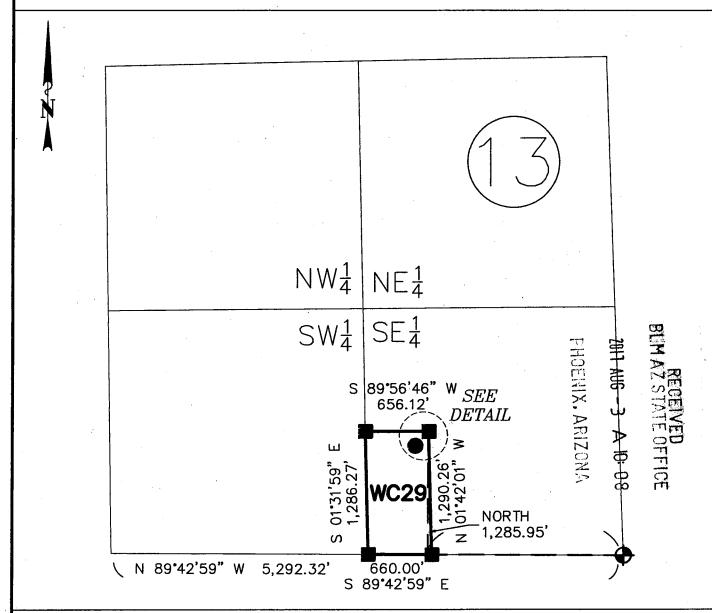
Commencing at a 1939 GLO brass cap at the southeast corner of said section 13; thence N89°42'59"W a distance of 2,021.82 feet along the south line of section 13; thence N00°00'00"W a distance of 1,285.95 feet to a post, the location monument; thence N45°00'00"E a distance of 5.00 feet to a post at the northeast corner of the claim and THE POINT OF BEGINNING; thence S89°56'46"W a distance of 656.12 feet to a post; thence S01°31'59"E a distance of 1,286.27 feet to a post; thence S89°42'59"E a distance of 660.00 feet to a post; thence N01°42'01"W a distance of 1,290.26 feet to THE POINT OF BEGINNING. Said claim has an area of 19.45 Acres+/- more or less.

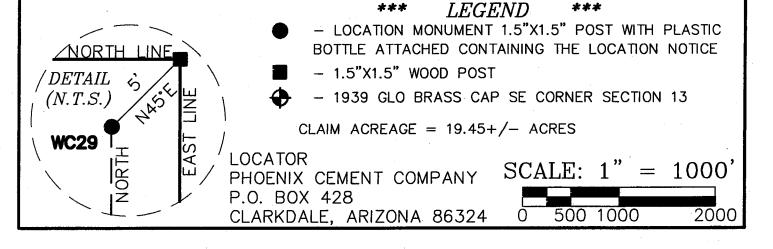
The undersigned agent claims the ground as described above and set forth on the attached map of White Cliffs 29 in Section 13, Township 9 South, Range 17 East of the Gila and Salt River Meridian.

	3		3
Located and posted on the ground this 23 day of May, 2017	E X	4 - 3 AV	AZ STA
Locator Phoenix Cement Company (Owner)  Martin T. Etcheverry, RLS (Agent)	D R	<u>,</u> ⊅	TE OFF
		60	$\odot$

PLACER MINING CLAIM

MAMMOTH MINING DISTRICT, PINAL COUNTY, ARIZONA
LOCATED IN THE SE<sup>1</sup><sub>4</sub>, OF SECTION 13, TOWNSHIP 9 SOUTH, RANGE 17
EAST OF THE GILA AND SALT RIVER MERIDIAN, ARIZONA





### **Notice of Mining Location - Placer Claim**

Notice is hereby given that the **WHITE CLIFFS 30** placer mining claim has been located by Phoenix Cement Company, a Division of the Salt River Pima Maricopa Indian Community, a Federally-recognized Indian Tribe, doing business as Salt River Materials Group whose current mailing address is: P.O. Box 428, Clarkdale, AZ 86324.

The claim is located in the Mammoth Mining District, Pinal County, Arizona, and lies within the southeast quarter of Section 13, Township 9 South, Range 17 East of the Gila and Salt River Meridian. The course of the claim is North to South.

The claim is marked by five substantial posts; one post at the location monument and one post at each corner. All monuments are appropriately labeled  $1 \frac{1}{2}$ " x  $1 \frac{1}{2}$ " wood posts extending 4 feet above the ground. The location monument is set inside the northwest corner of the claim, approximately 3.5 feet east of the West line and 3.5 feet south of the North line of the claim.

The claim is 1,320 feet or less in the North South direction and 660 feet or less in the East West direction and more particularly described as follows:

Commencing at a 1939 GLO brass cap at the southeast corner of said section 13; thence N89°42'59"W a distance of 2,014.75 feet along the south line of section 13; thence N00°00'00"W a distance of 1,285.98 feet to a post, the location monument; thence N45°00'00"W a distance of 5.00 feet to a post at the northeast corner of the claim and THE POINT OF BEGINNING; thence S01°42'01"E a distance of 1,290.26 feet to a post; thence S89°42'59"E a distance of 660.00 feet to a post; thence N01°52'01"W a distance of 1,294.27 feet to a post; thence S89°56'44"W a distance of 656.11 feet to THE POINT OF BEGINNING. Said claim has an area of 19.51 Acres+/- more or less.

The undersigned agent claims the ground as described above and set forth on the attached map of White Cliffs 30 in Section 13, Township 9 South, Range 17 East of the Gila and Salt River Meridian.

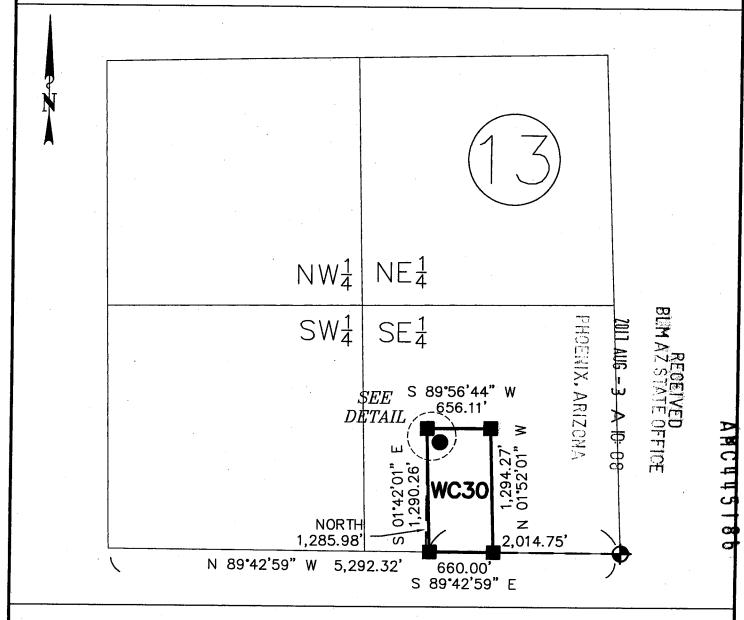
Located and posted on the ground this 23rd day	of May, 2017	2017	BLM/
Locator Phoenix Cement Company (Owner)  Martin T. Etcl	heverry, RLS (Agent)	AUG -3	RECEI 17 STAT
	MIZONA	A 10: 08	VED OBY

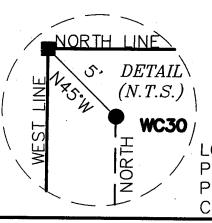
PLACER MINING CLAIM

MAMMOTH MINING DISTRICT, PINAL COUNTY, ARIZONA

LOCATED IN THE SE<sup>1</sup><sub>4</sub>, OF SECTION 13, TOWNSHIP 9 SOUTH, RANGE 17

EAST OF THE GILA AND SALT RIVER MERIDIAN, ARIZONA





#### 

- LOCATION MONUMENT 1.5"X1.5" POST WITH PLASTIC BOTTLE ATTACHED CONTAINING THE LOCATION NOTICE
- - 1.5"X1.5" WOOD POST
- → 1939 GLO BRASS CAP SE CORNER SECTION 13

CLAIM ACREAGE = 19.51+/- ACRES

LOCATOR
PHOENIX CEMENT COMPANY
P.O. BOX 428
CLARKDALE, ARIZONA 86324

## **Notice of Mining Location - Placer Claim**

Notice is hereby given that the **WHITE CLIFFS 31** placer mining claim has been located by Phoenix Cement Company, a Division of the Salt River Pima Maricopa Indian Community, a Federally-recognized Indian Tribe, doing business as Salt River Materials Group whose current mailing address is: P.O. Box 428, Clarkdale, AZ 86324.

The claim is located in the Mammoth Mining District, Pinal County, Arizona, and lies within the southeast quarter of Section 13, Township 9 South, Range 17 East of the Gila and Salt River Meridian. The course of the claim is North to South.

The claim is marked by five substantial posts; one post at the location monument and one post at each corner. All monuments are appropriately labeled  $1\,\%$ " x  $1\,\%$ " wood posts extending 4 feet above the ground. The location monument is set inside the northeast corner of the claim, approximately 3.5 feet west of the East line and 3.5 feet south of the North line of the claim.

The claim is 1,320 feet or less in the North South direction and 660 feet or less in the East West direction and more particularly described as follows:

Commencing at a 1939 GLO brass cap at the southeast corner of said section 13, thence N89°42'59"W a distance of 709.57 feet along the south line of section 13; thence N00°00'00"W a distance of 1,293.68 feet to a post, the location monument; thence N45°00'00"E a distance of 5.00 feet to a post at the northeast corner of the claim and THE POINT OF BEGINNING; thence S89°56'46"W a distance of 656.12 feet to a post; thence S01°52'01"E a distance of 1,294.27 feet to a post; thence S89°42'59"E a distance of 660.00 feet to a post; thence N02°01'56"W a distance of 1,298.28 feet to THE POINT OF BEGINNING. Said claim has an area of 19.57 Acres+/more or less.

map of White Cliffs 31 in Section 13, Township 9 South, Range 17 East of the Gila and Salt River Meridian.

Located and posted on the ground this 23 day of May, 2017

Locator Phoenix Cement Company (Owner)

Martin T. Etcheverry, RLS (Agent)

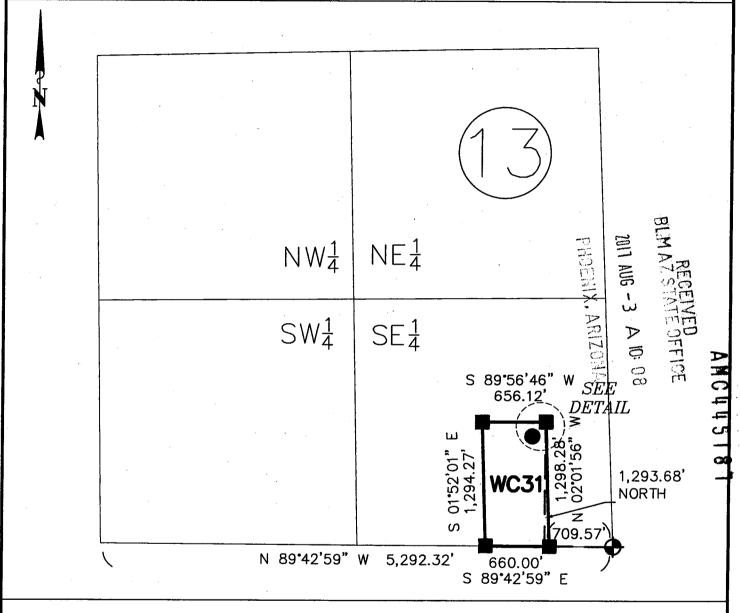
The undersigned agent claims the ground as described above and set forth on the attached

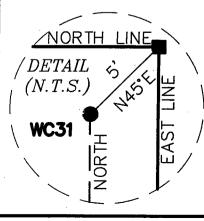
PLACER MINING CLAIM

MAMMOTH MINING DISTRICT, PINAL COUNTY, ARIZONA

LOCATED IN THE SE<sup>1</sup><sub>4</sub>, OF SECTION 13, TOWNSHIP 9 SOUTH, RANGE 17

EAST OF THE GILA AND SALT RIVER MERIDIAN, ARIZONA

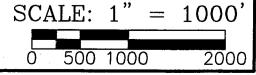




### \*\*\* *LEGEND* \*\*\*

- LOCATION MONUMENT 1.5"X1.5" POST WITH PLASTIC BOTTLE ATTACHED CONTAINING THE LOCATION NOTICE
- 1.5"X1.5" WOOD POST
- → − 1939 GLO BRASS CAP SE CORNER SECTION 13

CLAIM ACREAGE = 19.57+/- ACRES



## **Notice of Mining Location - Placer Claim**

Notice is hereby given that the **WHITE CLIFFS 32** placer mining claim has been located by Phoenix Cement Company, a Division of the Salt River Pima Maricopa Indian Community, a Federally-recognized Indian Tribe, doing business as Salt River Materials Group whose current mailing address is: P.O. Box 428, Clarkdale, AZ 86324.

The claim is located in the Mammoth Mining District, Pinal County, Arizona, and lies within the southeast quarter of Section 13, Township 9 South, Range 17 East of the Gila and Salt River Meridian. The course of the claim is North to South.

The claim is marked by five substantial posts; one post at the location monument and one post at each corner. All monuments are appropriately labeled  $1\,\%$ " x  $1\,\%$ " wood posts extending 4 feet above the ground. The location monument is set inside the northwest corner of the claim, approximately 3.5 feet east of the West line and 3.5 feet south of the North line of the claim.

The claim is 1,320 feet or less in the North South direction and 660 feet or less in the East West direction and more particularly described as follows:

Commencing at a 1939 GLO brass cap at the southeast corner of said section 13; thence N89°42'59"W a distance of 702.50 feet along the south line of section 13; thence N00°00'00"W a distance of 1,293.72 feet to a post, the location monument; thence N45°00'00"W a distance of 5.00 feet to a post at the northwest corner of the claim and THE POINT OF BEGINNING; thence S02°01'56"E a distance of 1,298.28 feet to a post; thence S89°42'59"E a distance of 660.00 feet 1939 GLO brass cap at the southeast corner of said section 13, thence N02°11'47"W a distance of 1,302.30 feet to a post; thence S89°56'46"W a distance of 656.12 feet to THE POINT OF BEGINNING. Said claim has an area of 19.63 Acres+/- more or less.

The undersigned agent claims the ground as described above and set forth on the attached map of White Cliffs 32 in Section 13, Township 9 South, Range 17 East of the Gila and Salt River Meridian.

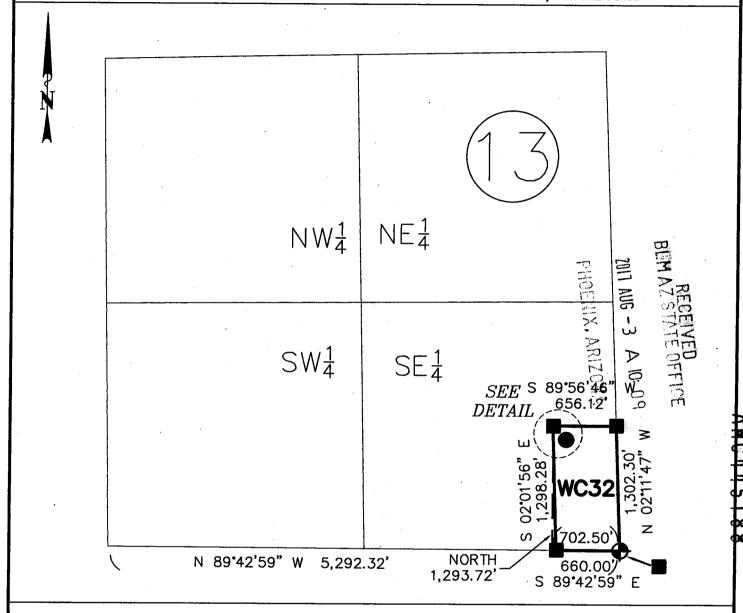
Located and posted on the ground this 23rd day of May, 2017

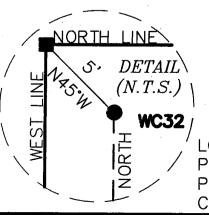
Locator
Phoenix Cement Company (Owner)

Martin T. Etcheverry, RLS (Agent)

PLACER MINING CLAIM

MAMMOTH MINING DISTRICT, PINAL COUNTY, ARIZONA
LOCATED IN THE SE<sup>1</sup><sub>4</sub>, OF SECTION 13, TOWNSHIP 9 SOUTH, RANGE 17
EAST OF THE GILA AND SALT RIVER MERIDIAN, ARIZONA

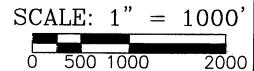




### \*\*\* LEGEND \*\*\*

- LOCATION MONUMENT 1.5"X1.5" POST WITH PLASTIC BOTTLE ATTACHED CONTAINING THE LOCATION NOTICE
- - 1.5"X1.5" WOOD POST
- → 1939 GLO BRASS CAP SE CORNER SECTION 13

CLAIM ACREAGE = 19.63+/- ACRES



## **Notice of Mining Location - Placer Claim**

Notice is hereby given that the **WHITE CLIFFS 33** placer mining claim has been located by Phoenix Cement Company, a Division of the Salt River Pima Maricopa Indian Community, a Federally-recognized Indian Tribe, doing business as Salt River Materials Group whose current mailing address is: P.O. Box 428, Clarkdale, AZ 86324.

The claim is located in the Mammoth Mining District, Pinal County, Arizona, and lies within the northwest quarter of Section 24, Township 9 South, Range 17 East of the Gila and Salt River Meridian. The course of the claim is North to South.

The claim is marked by five substantial posts; one post at the location monument and one post at each corner. All monuments are appropriately labeled  $1\,\%$ " x  $1\,\%$ " wood posts extending 4 feet above the ground. The location monument is set inside the southeast corner of the claim, approximately 3.5 feet west of the East line and 3.5 feet north of the South line of the claim.

The claim is 1,320 feet or less in the North South direction and 660 feet or less in the East West direction and more particularly described as follows:

Commencing at a 1939 GLO brass cap at the northeast corner of said section 24, thence N89°42'59"W a distance of 4,654.07 feet along the north line of section 24 thence S00°00'00"E a distance of 1,301.81 feet to a post, the location monument, thence S45°00'00"E a distance of 5.00 feet to a post at the southeast corner of the claim and THE POINT OF BEGINNING; thence N01°20'24"E a distance of 1,305.54 feet to a post; thence N89°42'59"W a distance of 660.00 feet to a post; thence S00°52'43"W a distance of 1,319.84 feet to a post; thence N89°00'31"E a distance of 649.79 feet to THE POINT OF BEGINNING. Said claim has an area of 19.73 Acres+/-more or less.

The undersigned agent claims the ground as described above and set forth on the attached map of White Cliffs 33 in Section 24, Township 9 South, Range 17 East of the Gila and Salt River Meridian.

Located and posted on the ground this 29th day of May, 2017

Locator
Phoenix Cement Company (Owner)

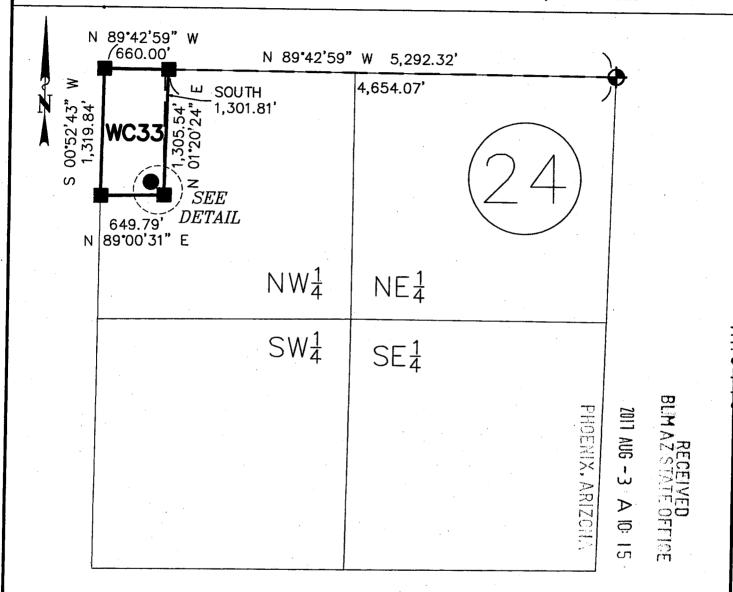
Martin T. Etcheverry, RLS (Agent)

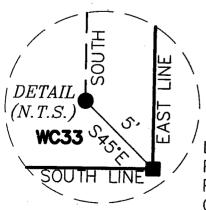
## ANCHESI89

## WHITE CLIFFS 35

PLACER MINING CLAIM

MAMMOTH MINING DISTRICT, PINAL COUNTY, ARIZONA LOCATED IN THE NW1, OF SECTION 24, TOWNSHIP 9 SOUTH, RANGE 17 EAST OF THE GILA AND SALT RIVER MERIDIAN, ARIZONA





### \*\*\* *LEGEND* \*\*\*

- LOCATION MONUMENT 1.5"X1.5" POST WITH PLASTIC BOTTLE ATTACHED CONTAINING THE LOCATION NOTICE
- - 1.5"X1.5" WOOD POST
  - 1939 GLO BRASS CAP NE CORNER SECTION 24

CLAIM ACREAGE = 19.73+/- ACRES

LOCATOR
PHOENIX CEMENT COMPANY
P.O. BOX 428
CLARKDALE, ARIZONA 86324

## **Notice of Mining Location - Placer Claim**

Notice is hereby given that the **WHITE CLIFFS 34** placer mining claim has been located by Phoenix Cement Company, a Division of the Salt River Pima Maricopa Indian Community, a Federally-recognized Indian Tribe, doing business as Salt River Materials Group whose current mailing address is: P.O. Box 428, Clarkdale, AZ 86324.

The claim is located in the Mammoth Mining District, Pinal County, Arizona, and lies within the northwest quarter of Section 24, Township 9 South, Range 17 East of the Gila and Salt River Meridian. The course of the claim is North to South.

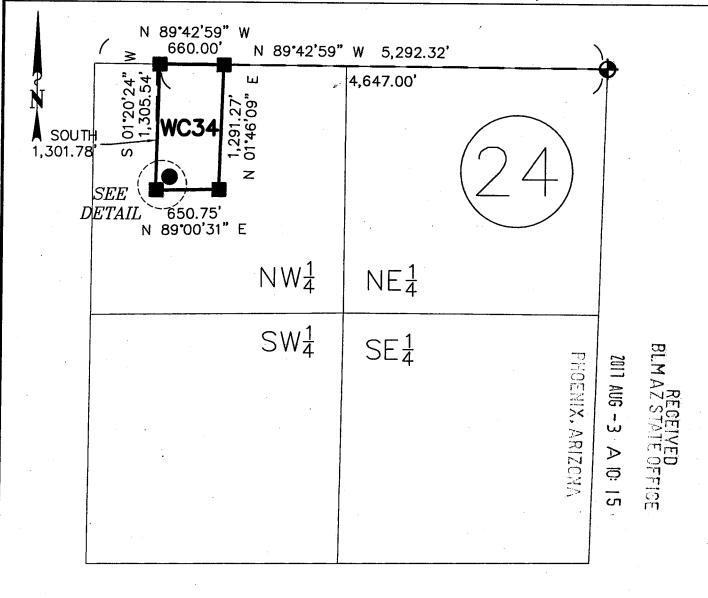
The claim is marked by five substantial posts; one post at the location monument and one post at each corner. All monuments are appropriately labeled  $1\,\%$ " x  $1\,\%$ " wood posts extending 4 feet above the ground. The location monument is set inside the southwest corner of the claim, approximately 3.5 feet east of the West line and 3.5 feet north of the South line of the claim.

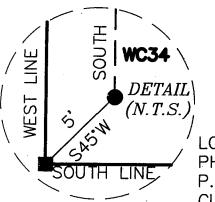
The claim is 1,320 feet or less in the North South direction and 660 feet or less in the East West direction and more particularly described as follows:

Commencing at a 1939 GLO brass cap at the northeast corner of said section 24, thence N89°42'59"W a distance of 4,647.00 feet along the north line of section 24 thence S00°00'00"E a distance of 1,301.78 feet to a post, the location monument, thence S45°00'00"W a distance of 5.00 feet to a post at the southwest corner of the claim and THE POINT OF BEGINNING; thence N89°00'31"E a distance of 650.75 feet to a post; thence N01°46'09"E a distance of 1,291.27 feet to a post; thence N89°42'59"W a distance of 660.00 feet to a post; thence S01°20'24"W a distance of 1,305.54 feet to THE POINT OF BEGINNING. Said claim has an area of 19.52 Acres+/more or less.

PLACER MINING CLAIM

MAMMOTH MINING DISTRICT, PINAL COUNTY, ARIZONA
LOCATED IN THE NW1, OF SECTION 24, TOWNSHIP 9 SOUTH, RANGE 17
EAST OF THE GILA AND SALT RIVER MERIDIAN, ARIZONA

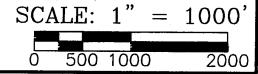


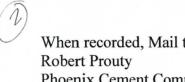


### \*\*\* LEGEND \*\*\*

- LOCATION MONUMENT 1.5"X1.5" POST WITH PLASTIC BOTTLE ATTACHED CONTAINING THE LOCATION NOTICE
- - 1.5"X1.5" WOOD POST
- → 1939 GLO BRASS CAP NE CORNER SECTION 24

CLAIM ACREAGE = 19.52+/- ACRES





RECEIVED BLM AZ STATE OFFICE

2019 MAY -9 P 3: 12

PHOENIX, ARIZONA



DATE/TIME:

04/17/2019 1700

FEE:

\$9.00

PAGES:

FEE NUMBER:

2 2019-028756

### Amended Notice of Mining Location – Placer Claim

Notice is hereby given that the WHITE CLIFFS 35 amended placer mining claim has been located by Phoenix Cement Company, a Division of the Salt River Pima Maricopa Indian Community, a Federally-recognized Indian Tribe, doing business as Salt River Materials Group whose current mailing address is: P.O. Box 428, Clarkdale, AZ 86324.

The claim is located in the Mammoth Mining District, Pinal County, Arizona, and lies within the northwest quarter of Section 24, Township 9 South, Range 17 East of the Gila and Salt River Meridian. The course of the claim is North to South.

The claim is marked by five substantial posts; one post at the location monument and one post at each corner. All monuments are appropriately labeled 1 ½" x 1 ½" wood posts extending 4 feet above the ground. The location monument is set inside the southeast corner of the claim, approximately 3.5 feet west of the East line and 3.5 feet north of the South line of the claim.

The claim is 1,320 feet or less in the North South direction and 660 feet or less in the East West direction and more particularly described as follows:

Commencing at a 1939 GLO brass cap at the northeast corner of said section 24, thence N89°42'59"W a distance of 3,334.25 feet along the north line of section 24 thence S00°00'00"E a distance of 1,272.44 feet to a post, the location monument, thence S45°00'00"E a distance of 5.00 feet to a post at the southeast corner of the claim and THE POINT OF BEGINNING; thence N01°22'45"E a distance of 1,276.18 feet to a post; thence N89°42'59"W a distance of 660.00 feet to a post; thence S01°21'34"W a distance of 1,290.86 feet to a post; thence N89°00'31"E a distance of 660.00 feet to THE POINT OF BEGINNING. Said claim has an area of 19.44 Acres+/- more or less.

This amended location is made for the purpose of correcting any defects which may exist in the original location or record thereof, hereby waiving no rights acquired under and by virtue of said original location. The original location notice is recorded in the Official Records of Pinal County Arizona, and filed with the Bureau of Land Management Arizona State Office as follows:

Claim Name

Date

Pinal County Fee #

BLM AMC#

White Cliffs 35

5/29/2017

2017-057755

AMC 445191

The undersigned agent claims the ground as described above and set forth on the attached map of White Cliffs 35 in Section 24, Township 9 South, Range 17 East of the Gila and Salt River Meridian.

Located and posted on the ground this 22 nd day of March, 2019

Locator

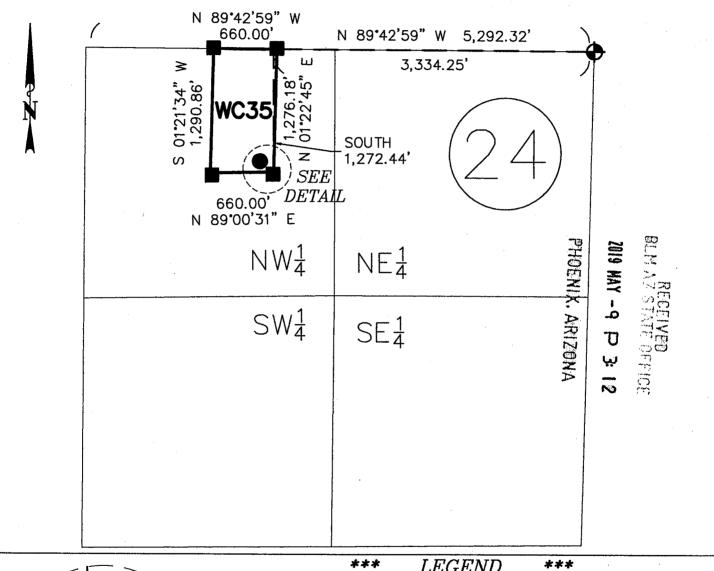
Phoenix Cement Company (Owner)

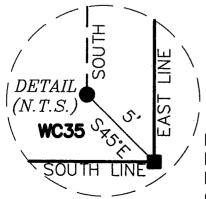
AMENDED PLACER MINING CLAIM MAMMOTH MINING DISTRICT, PINAL COUNTY, ARIZONA LOCATED IN THE NW1, OF SECTION 24, TOWNSHIP 9 SOUTH, RANGE 17 EAST OF THE GILA AND SALT RIVER MERIDIAN, ARIZONA

Original Claim Information:

Claim Name White Cliffs 35 Date 5/29/2017 Pinal County Fee # 2017-057755

BLM AMC # AMC 445191





### LEGEND

- LOCATION MONUMENT 1.5"X1.5" POST WITH PLASTIC BOTTLE ATTACHED CONTAINING THE LOCATION NOTICE
- 1.5"X1.5" WOOD POST
- 1939 GLO BRASS CAP NE CORNER SECTION 24 CLAIM ACREAGE = 19.44+/- ACRES

LOCATOR PHOENIX CEMENT COMPANY P.O. BOX 428 CLARKDALE, ARIZONA 86324

SCALE: 1000' 500 1000 2000

### **Notice of Mining Location - Placer Claim**

Notice is hereby given that the **WHITE CLIFFS 35** placer mining claim has been located by Phoenix Cement Company, a Division of the Salt River Pima Maricopa Indian Community, a Federally-recognized Indian Tribe, doing business as Salt River Materials Group whose current mailing address is: P.O. Box 428, Clarkdale, AZ 86324.

The claim is located in the Mammoth Mining District, Pinal County, Arizona, and lies within the northeast quarter of Section 24, Township 9 South, Range 17 East of the Gila and Salt River Meridian. The course of the claim is North to South.

The claim is marked by five substantial posts; one post at the location monument and one post at each corner. All monuments are appropriately labeled  $1\,\%$ " x  $1\,\%$ " wood posts extending 4 feet above the ground. The location monument is set inside the southeast corner of the claim, approximately 3.5 feet west of the East line and 3.5 feet north of the South line of the claim.

The claim is 1,320 feet or less in the North South direction and 660 feet or less in the East West direction and more particularly described as follows:

Commencing at a 1939 GLO brass cap at the northeast corner of said section 24, thence N89°42'59"W a distance of 3,334.25 feet along the north line of section 24 thence S00°00'00"E a distance of 1,272.44 feet to a post, the location monument, thence S45°00'00"E a distance of 5.00 feet to a post at the southeast corner of the claim and THE POINT OF BEGINNING; thence N01°22'45"E a distance of 1,276.18 feet to a post; thence N89°42'59"W a distance of 660.00 feet to a post; thence S01°21'34"W a distance of 1,290.86 feet to a post; thence N89°00'31"E a distance of 660.00 feet to THE POINT OF BEGINNING. Said claim has an area of 19.44 Acres+/more or less.

The undersigned agent claims the ground as described above and set forth on the attached map of White Cliffs 35 in Section 24, Township 9 South, Range 17 East of the Gila and Salt River Meridian.

Located and posted on the ground this 29th day of May, 201	17	1.30	Z ST/
Phoenix Cement Company (Owner)  Martin T. Etcheverry, RLS		3 A 10: 1	TEOFF

PLACER MINING CLAIM

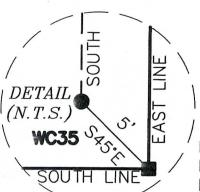
MAMMOTH MINING DISTRICT, PINAL COUNTY, ARIZONA
LOCATED IN THE NW4, OF SECTION 24, TOWNSHIP 9 SOUTH, RANGE 17
EAST OF THE GILA AND SALT RIVER MERIDIAN ARIZONA

EAST OF THE GILA AND SALT RIVER MERIDIAN, ARIZONA

N 89°42'59" W
660.00' N 89°42'59" W 5,292.32'

3,334.25'

BUM AZ STATE OFFIC



\*\*\* LEGEND \*\*\*

- LOCATION MONUMENT 1.5"X1.5" POST WITH PLASTIC BOTTLE ATTACHED CONTAINING THE LOCATION NOTICE

- 1.5"X1.5" WOOD POST

→ 1939 GLO BRASS CAP NE CORNER SECTION 24

CLAIM ACREAGE = 19.44+/- ACRES

LOCATOR
PHOENIX CEMENT COMPANY
P.O. BOX 428
CLARKDALE, ARIZONA 86324

## **Notice of Mining Location - Placer Claim**

Notice is hereby given that the **WHITE CLIFFS 36** placer mining claim has been located by Phoenix Cement Company, a Division of the Salt River Pima Maricopa Indian Community, a Federally-recognized Indian Tribe, doing business as Salt River Materials Group whose current mailing address is: P.O. Box 428, Clarkdale, AZ 86324.

The claim is located in the Mammoth Mining District, Pinal County, Arizona, and lies within the northwest and northeast quarter of Section 24, Township 9 South, Range 17 East of the Gila and Salt River Meridian. The course of the claim is North to South.

The claim is marked by five substantial posts; one post at the location monument and one post at each corner. All monuments are appropriately labeled 1%" x 1%" wood posts extending 4 feet above the ground. The location monument is set inside the southwest corner of the claim, approximately 3.5 feet east of the West line and 3.5 feet north of the South line of the claim.

The claim is 1,320 feet or less in the North South direction and 660 feet or less in the East West direction and more particularly described as follows:

Commencing at a 1939 GLO brass cap at the northeast corner of said section 24, thence N89°42'59"W a distance of 3,327.18 feet along the north line of section 24 thence S00°00'00"E a distance of 1,272.41 feet to a post, the location monument, thence S45°00'00"W a distance of 5.00 feet to a post at the southwest corner of the claim and THE POINT OF BEGINNING; thence N89°00'31"E a distance of 660.00 feet to a post; thence N01°23'57"E a distance of 1,261.50 feet to a post; thence N89°42'59"W a distance of 660.00 feet to a post; thence S01°22'45"W a distance of 1,276.18 feet to THE POINT OF BEGINNING. Said claim has an area of 19.21 Acres+/more or less.

The undersigned agent claims the ground as described above and set forth on the attached map of White Cliffs 36 in Section 24, Township 9 South, Range 17 East of the Gila and Salt River Meridian.

Located and posted on the ground this 29th day of May, 2017

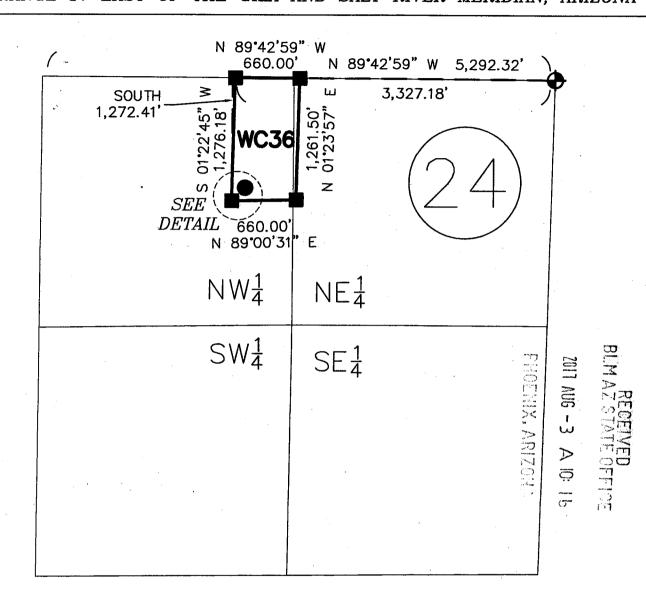
Locator

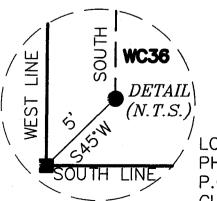
Phoenix Cement Company (Owner)

Martin T. Etcheverry, RLS (Agent)

PLACER MINING CLAIM

MAMMOTH MINING DISTRICT, PINAL COUNTY, ARIZONA
LOCATED IN THE NW4 & NE4, OF SECTION 24, TOWNSHIP 9 SOUTH,
RANGE 17 EAST OF THE GILA AND SALT RIVER MERIDIAN, ARIZONA

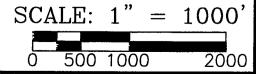




### \*\*\* LEGEND \*\*\*

- LOCATION MONUMENT 1.5"X1.5" POST WITH PLASTIC BOTTLE ATTACHED CONTAINING THE LOCATION NOTICE
- - 1.5"X1.5" WOOD POST
- → 1939 GLO BRASS CAP NE CORNER SECTION 24

CLAIM ACREAGE = 19.21+/- ACRES



## **Notice of Mining Location - Placer Claim**

Notice is hereby given that the **WHITE CLIFFS 37** placer mining claim has been located by Phoenix Cement Company, a Division of the Salt River Pima Maricopa Indian Community, a Federally-recognized Indian Tribe, doing business as Salt River Materials Group whose current mailing address is: P.O. Box 428, Clarkdale, AZ 86324.

The claim is located in the Mammoth Mining District, Pinal County, Arizona, and lies within the northeast quarter of Section 24, Township 9 South, Range 17 East of the Gila and Salt River Meridian. The course of the claim is North to South.

The claim is marked by five substantial posts; one post at the location monument and one post at each corner. All monuments are appropriately labeled  $1 \frac{1}{2}$ " x  $1 \frac{1}{2}$ " wood posts extending 4 feet above the ground. The location monument is set inside the southeast corner of the claim, approximately 3.5 feet west of the East line and 3.5 feet north of the South line of the claim.

The claim is 1,320 feet or less in the North South direction and 660 feet or less in the East West direction and more particularly described as follows:

Commencing at a 1939 GLO brass cap at the northeast corner of said section 24, thence N89°42'59"W a distance of 2,014.38 feet along the north line of section 24 thence S00°00'00"E a distance of 1,262.52 feet to a post, the location monument, thence S45°00'00"E a distance of 5.00 feet to a post at the southeast corner of the claim and THE POINT OF BEGINNING; thence N01°23'45"E a distance of 1,266.26 feet to a post; thence N89°42'59"W a distance of 660.00 feet to a post; thence S01°23'57"W a distance of 1,261.50 feet to a post; thence S89°18'12"E a distance of 660.00 feet to THE POINT OF BEGINNING. Said claim has an area of 19.15 Acres+/more or less.

The undersigned agent claims the ground as described above and set forth on the attached map of White Cliffs 37 in Section 24, Township 9 South, Range 17 East of the Gila and Salt River Meridian.

		65		-3.
Located and posted on the ground t	this $29^{\frac{1}{10}}$ day of May, 2017		8	AZS
Locator	Material		W	SE
Phoenix Cement Company (Owner)	Martin T. Etcheverry, RLS (Agent)	RZ	D	SG
			$\odot$	-11
				( )

## AMOULSISS

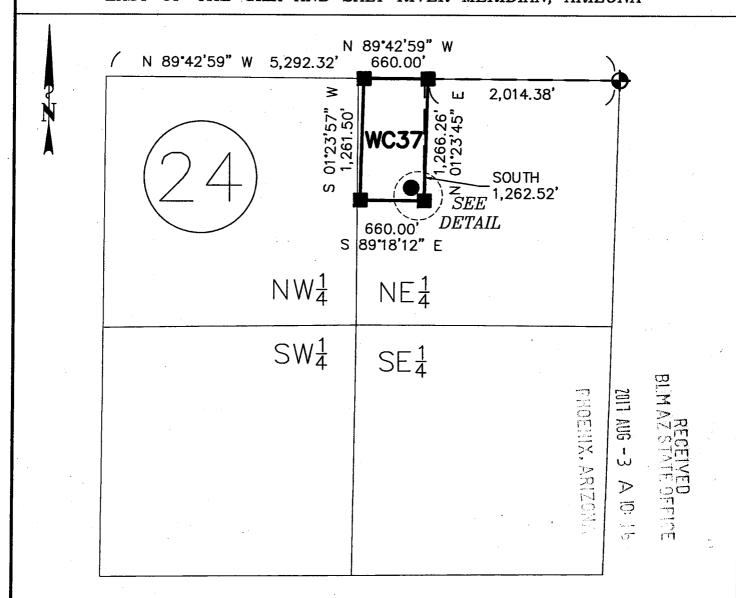
## WHITE CLIFFS 37

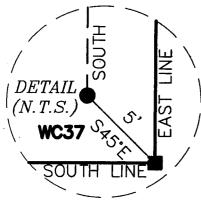
PLACER MINING CLAIM

MAMMOTH MINING DISTRICT, PINAL COUNTY, ARIZONA

LOCATED IN THE NE<sup>1</sup><sub>4</sub>, OF SECTION 24, TOWNSHIP 9 SOUTH, RANGE 17

EAST OF THE GILA AND SALT RIVER MERIDIAN, ARIZONA

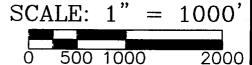




### \*\*\* LEGEND \*\*\*

- LOCATION MONUMENT 1.5"X1.5" POST WITH PLASTIC BOTTLE ATTACHED CONTAINING THE LOCATION NOTICE
- - 1.5"X1.5" WOOD POST
- → 1939 GLO BRASS CAP NE CORNER SECTION 24

CLAIM ACREAGE = 19.15+/- ACRES



### **Notice of Mining Location - Placer Claim**

Notice is hereby given that the **WHITE CLIFFS 38** placer mining claim has been located by Phoenix Cement Company, a Division of the Salt River Pima Maricopa Indian Community, a Federally-recognized Indian Tribe, doing business as Salt River Materials Group whose current mailing address is: P.O. Box 428, Clarkdale, AZ 86324.

The claim is located in the Mammoth Mining District, Pinal County, Arizona, and lies within the northeast quarter of Section 24, Township 9 South, Range 17 East of the Gila and Salt River Meridian. The course of the claim is North to South.

The claim is marked by five substantial posts; one post at the location monument and one post at each corner. All monuments are appropriately labeled  $1\,\%$ " x  $1\,\%$ " wood posts extending 4 feet above the ground. The location monument is set inside the southwest corner of the claim, approximately 3.5 feet east of the West line and 3.5 feet north of the South line of the claim.

The claim is 1,320 feet or less in the North South direction and 660 feet or less in the East West direction and more particularly described as follows:

Commencing at a 1939 GLO brass cap at the northeast corner of said section 24, thence N89°42'59"W a distance of 2,007.31 feet along the north line of section 24 thence S00°00'00"E a distance of 1,262.48 feet to a post, the location monument, thence S45°00'00"W a distance of 5.00 feet to a post at the southwest corner of the claim and THE POINT OF BEGINNING; thence S89°22'25"E a distance of 660.00 feet to a post; thence N01°23'35"E a distance of 1,270.21 feet to a post; thence N89°42'59"W a distance of 660.00 feet to a post; thence S01°23'45"W a distance of 1,266.26 feet to THE POINT OF BEGINNING. Said claim has an area of 19.21 Acres+/more or less.

The undersigned agent claims the ground as described above and set forth on the attached map of White Cliffs 38 in Section 24, Township 9 South, Range 17 East of the Gila and Salt River Meridian.

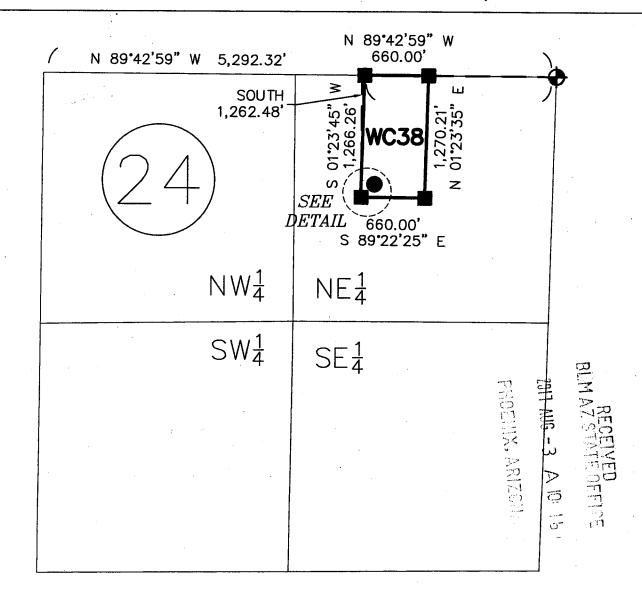
Located and posted on the ground this 29th day of May, 201

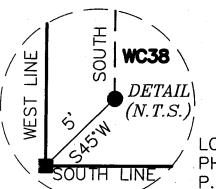
Locator
Phoenix Cement Company (Owner)

Martin T. Etcheverry, RLS (Agent)

PLACER MINING CLAIM
MAMMOTH MINING DISTRICT, PINAL COUNTY, ARIZONA

LOCATED IN THE NE<sup>1</sup>, OF SECTION 24, TOWNSHIP 9 SOUTH, RANGE 17 EAST OF THE GILA AND SALT RIVER MERIDIAN, ARIZONA

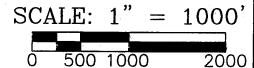




### 

- LOCATION MONUMENT 1.5"X1.5" POST WITH PLASTIC BOTTLE ATTACHED CONTAINING THE LOCATION NOTICE
- - 1.5"X1.5" WOOD POST
- → 1939 GLO BRASS CAP NE CORNER SECTION 24

CLAIM ACREAGE = 19.21+/- ACRES



When recorded, Mail to: Robert Prouty Phoenix Cement Company P.O. Box 428 Clarkdale, AZ 86324

### **Notice of Mining Location - Placer Claim**

Notice is hereby given that the **WHITE CLIFFS 39** placer mining claim has been located by Phoenix Cement Company, a Division of the Salt River Pima Maricopa Indian Community, a Federally-recognized Indian Tribe, doing business as Salt River Materials Group whose current mailing address is: P.O. Box 428, Clarkdale, AZ 86324.

The claim is located in the Mammoth Mining District, Pinal County, Arizona, and lies within the northeast quarter of Section 24, Township 9 South, Range 17 East of the Gila and Salt River Meridian. The course of the claim is North to South.

The claim is marked by five substantial posts; one post at the location monument and one post at each corner. All monuments are appropriately labeled 1 %" x 1 %" wood posts extending 4 feet above the ground. The location monument is set inside the southeast corner of the claim, approximately 3.5 feet west of the East line and 3.5 feet north of the South line of the claim.

The claim is 1,320 feet or less in the North South direction and 660 feet or less in the East West direction and more particularly described as follows:

Commencing at a 1939 GLO brass cap at the northeast corner of said section 24, thence N89°42'59"W a distance of 694.44 feet along the north line of section 24 thence S00°00'00"E a distance of 1,270.41 feet to a post, the location monument, thence S45°00'00"E a distance of 5.00 feet to a post at the southeast corner of the claim and THE POINT OF BEGINNING; thence N01°23'24"E a distance of 1,274.15 feet to a post; thence N89°42'59"W a distance of 660.00 feet to a post; thence S01°23'35"W a distance of 1,270.21 feet to a post; thence S89°22'25"E a distance of 660.00 feet to THE POINT OF BEGINNING. Said claim has an area of 19.27 Acres+/-more or less.

The undersigned agent claims the ground as described above and set forth on the attached map of White Cliffs 39 in Section 24, Township 9 South, Range 17 East of the Gila and Salt River Meridian.

•			;==:\bar{\tau}		-3
Located and posted on the ground th	nis <u>29#</u>	day of May, 2017		900	]>   
Locator	Mat	to little	- <u>2</u>	Ü	
Phoenix Cement Company (Owner)	Marti	in T. Etcheverry, RLS Agen	t) 🏯	$\supset$	
			(2)	<b>45</b>	
					1. 7

# AMC115195

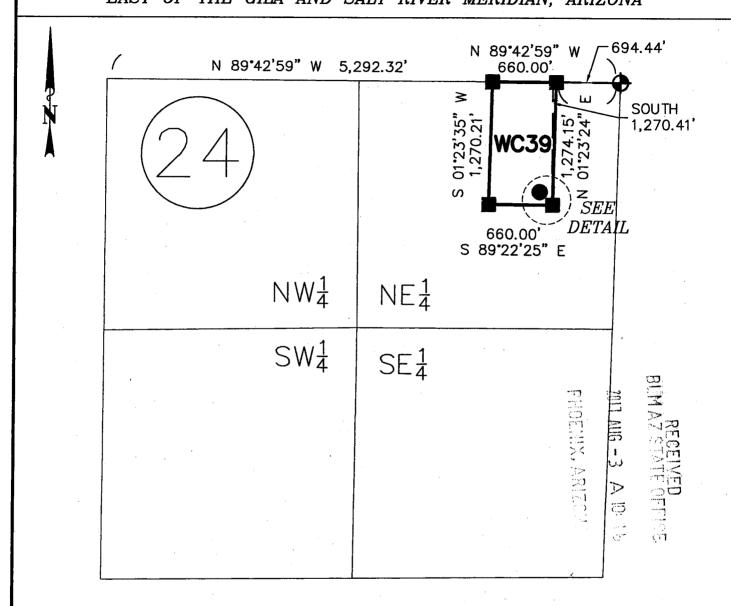
### WHITE CLIFFS 39

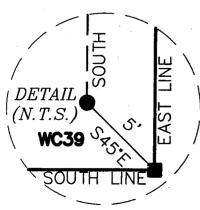
PLACER MINING CLAIM

MAMMOTH MINING DISTRICT, PINAL COUNTY, ARIZONA

LOCATED IN THE NE<sup>1</sup><sub>4</sub>, OF SECTION 24, TOWNSHIP 9 SOUTH, RANGE 17

EAST OF THE GILA AND SALT RIVER MERIDIAN, ARIZONA





### 

- LOCATION MONUMENT 1.5"X1.5" POST WITH PLASTIC BOTTLE ATTACHED CONTAINING THE LOCATION NOTICE
- - 1.5"X1.5" WOOD POST
- → 1939 GLO BRASS CAP NE CORNER SECTION 24

CLAIM ACREAGE = 19.27+/- ACRES

LOCATOR
PHOENIX CEMENT COMPANY
P.O. BOX 428
CLARKDALE, ARIZONA 86324



RECEIVED

2019 MAY -9 P 3: 12

PHOENIX, ARIZONA



DATE/TIME:

FEE NUMBER:

04/17/2019 1700

FEE:

\$9.00 2

PAGES:

2019-028757

### Amended Notice of Mining Location – Placer Claim

Notice is hereby given that the WHITE CLIFFS 40 amended placer mining claim has been located by Phoenix Cement Company, a Division of the Salt River Pima Maricopa Indian Community, a Federally-recognized Indian Tribe, doing business as Salt River Materials Group whose current mailing address is: P.O. Box 428, Clarkdale, AZ 86324.

The claim is located in the Mammoth Mining District, Pinal County, Arizona, and lies within the northeast quarter of Section 24, Township 9 South, Range 17 East of the Gila and Salt River Meridian. The course of the claim is North to South.

The claim is marked by five substantial posts; one post at the location monument and one post at each corner. All monuments are appropriately labeled 1 1/2" x 1 1/2" wood posts extending 4 feet above the ground. The location monument is set inside the southwest corner of the claim, approximately 3.5 feet east of the West line and 3.5 feet north of the South line of the claim.

The claim is 1,320 feet or less in the North South direction and 660 feet or less in the East West direction and more particularly described as follows:

Commencing at a 1939 GLO brass cap at the northeast corner of said section 24, thence N89°42'59"W a distance of 687.37 feet along the north line of section 24 thence S00°00'00"E a distance of 1,270.38 feet to a post, the location monument, thence S45°00'00"W a distance of 5.00 feet to a post at the southwest corner of the claim and THE POINT OF BEGINNING: thence S89°22'25"E a distance of 660.00 feet to a post; thence N01°23'14"E a distance of 1,278.10 feet 1939 GLO brass cap at the northeast corner of said section 24, thence N89°42'59"W a distance of 660.00 feet to a post; thence S01°23'24"W a distance of 1,274.15 feet to THE POINT OF BEGINNING. Said claim has an area of 19.33 Acres+/- more or less.

This amended location is made for the purpose of correcting any defects which may exist in the original location or record thereof, hereby waiving no rights acquired under and by virtue of said original location. The original location notice is recorded in the Official Records of Pinal County Arizona, and filed with the Bureau of Land Management Arizona State Office as follows:

Claim Name

Date

Pinal County Fee #

BLM AMC#

White Cliffs 40

5/29/2017

2017-057760

AMC 445196

The undersigned agent claims the ground as described above and set forth on the attached map of White Cliffs 40 in Section 24, Township 9 South, Range 17 East of the Gila and Salt River Meridian.

Located and posted on the ground this  $22 \, \text{n}$  day of March, 2019

Locator

Phoenix Cement Company (Owner)

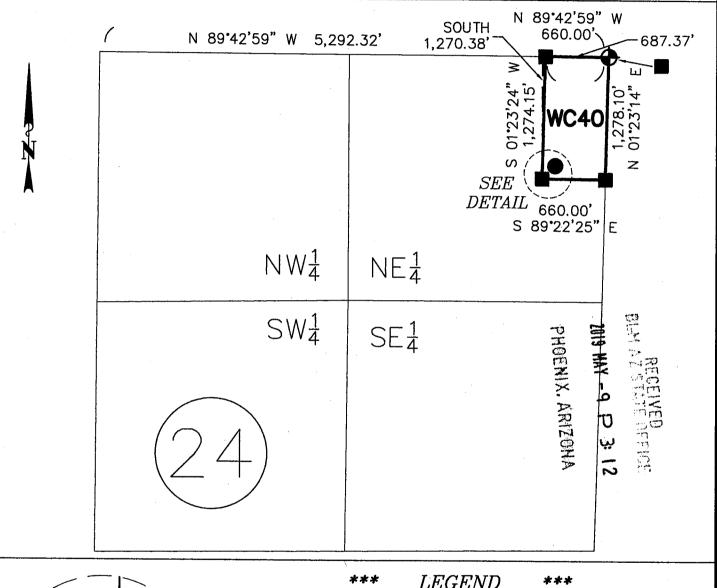
Martin T. Etcheverry, RLS (Agent)

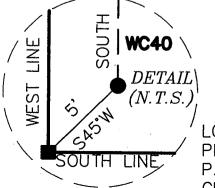
AMENDED PLACER MINING CLAIM MAMMOTH MINING DISTRICT, PINAL COUNTY, ARIZONA LOCATED IN THE NE4, OF SECTION 24, TOWNSHIP 9 SOUTH, RANGE 17 EAST OF THE GILA AND SALT RIVER MERIDIAN, ARIZONA

Original Claim Information:

Claim Name White Cliffs 40 Date 5/29/2017 Pinal County Fee # 2017-057760

BLM AMC # AMC 445196





- LEGEND
- LOCATION MONUMENT 1.5"X1.5" POST WITH PLASTIC BOTTLE ATTACHED CONTAINING THE LOCATION NOTICE
- 1.5"X1.5" WOOD POST
- 1939 GLO BRASS CAP NE CORNER SECTION 24 CLAIM ACREAGE = 19.33+/- ACRES

LOCATOR PHOENIX CEMENT COMPANY P.O. BOX 428 CLARKDALE, ARIZONA 86324

= 1000SCALE:

500 1000 2000

# **Notice of Mining Location - Placer Claim**

Notice is hereby given that the **WHITE CLIFFS 40** placer mining claim has been located by Phoenix Cement Company, a Division of the Salt River Pima Maricopa Indian Community, a Federally-recognized Indian Tribe, doing business as Salt River Materials Group whose current mailing address is: P.O. Box 428, Clarkdale, AZ 86324.

The claim is located in the Mammoth Mining District, Pinal County, Arizona, and lies within the southeast quarter of Section 24, Township 9 South, Range 17 East of the Gila and Salt River Meridian. The course of the claim is North to South.

The claim is marked by five substantial posts; one post at the location monument and one post at each corner. All monuments are appropriately labeled  $1\,\%$ " x  $1\,\%$ " wood posts extending 4 feet above the ground. The location monument is set inside the southwest corner of the claim, approximately 3.5 feet east of the West line and 3.5 feet north of the South line of the claim.

The claim is 1,320 feet or less in the North South direction and 660 feet or less in the East West direction and more particularly described as follows:

Commencing at a 1939 GLO brass cap at the northeast corner of said section 24, thence N89°42'59"W a distance of 687.37 feet along the north line of section 24 thence S00°00'00"E a distance of 1,270.38 feet to a post, the location monument, thence S45°00'00"W a distance of 5.00 feet to a post at the southwest corner of the claim and THE POINT OF BEGINNING; thence S89°22'25"E a distance of 660.00 feet to a post; thence N01°23'14"E a distance of 1,278.10 feet 1939 GLO brass cap at the northeast corner of said section 24, thence N89°42'59"W a distance of 660.00 feet to a post; thence S01°23'24"W a distance of 1,274.15 feet to THE POINT OF BEGINNING. Said claim has an area of 19.33 Acres+/- more or less.

The undersigned agent claims the ground as described above and set forth on the attached map of White Cliffs 40 in Section 24, Township 9 South, Range 17 East of the Gila and Salt River Meridian.

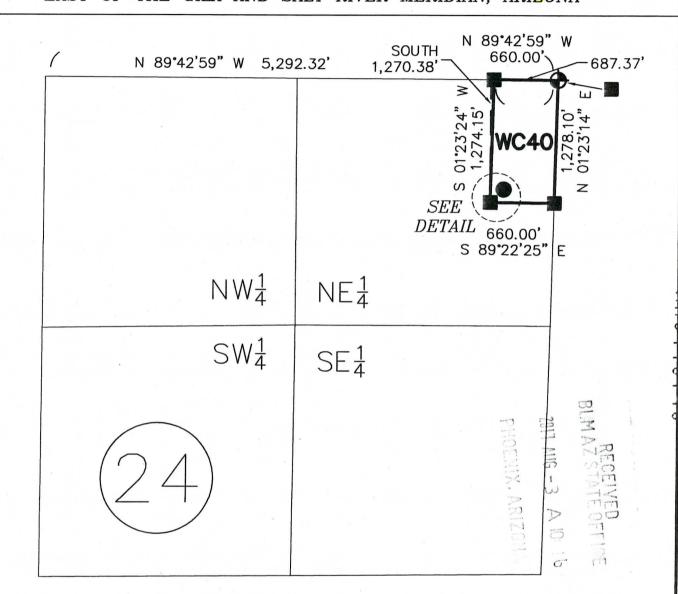
Located and posted on the ground this  $\frac{29^{th}}{2000}$  day of May, 201

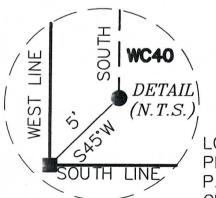
Locator
Phoenix Cement Company (Owner)

Martin T. Etcheverry, RLS (Agent)

PLACER MINING CLAIM

MAMMOTH MINING DISTRICT, PINAL COUNTY, ARIZONA
LOCATED IN THE NE<sup>1</sup>/<sub>4</sub>, OF SECTION 24, TOWNSHIP 9 SOUTH, RANGE 17
EAST OF THE GILA AND SALT RIVER MERIDIAN, ARIZONA



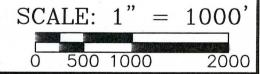


#### \*\*\* LEGEND \*\*\*

- LOCATION MONUMENT 1.5"X1.5" POST WITH PLASTIC BOTTLE ATTACHED CONTAINING THE LOCATION NOTICE
- 1.5"X1.5" WOOD POST
- → 1939 GLO BRASS CAP NE CORNER SECTION 24

CLAIM ACREAGE = 19.33+/- ACRES

LOCATOR
PHOENIX CEMENT COMPANY
P.O. BOX 428
CLARKDALE, ARIZONA 86324



## **Notice of Mining Location - Placer Claim**

Notice is hereby given that the WHITE CLIFFS 41 placer mining claim has been located by Phoenix Cement Company, a Division of the Salt River Pima Maricopa Indian Community, a Federally-recognized Indian Tribe, doing business as Salt River Materials Group whose current mailing address is: P.O. Box 428, Clarkdale, AZ 86324.

The claim is located in the Mammoth Mining District, Pinal County, Arizona, and lies within the northeast quarter of Section 24, Township 9 South, Range 17 East of the Gila and Salt River Meridian. The course of the claim is North to South.

The claim is marked by five substantial posts; one post at the location monument and one post at each corner. All monuments are appropriately labeled 1 1/2" x 1 1/2" wood posts extending 4 feet above the ground. The location monument is set inside the northeast corner of the claim, approximately 3.5 feet west of the East line and 3.5 feet south of the North line of the claim.

The claim is 1,320 feet or less in the North South direction and 660 feet or less in the East West direction and more particularly described as follows:

Commencing at a 1939 GLO brass cap at the northeast corner of said section 24, thence N89°42'59"W a distance of 2,014.38 feet along the north line of section 24 thence S00°00'00"E a distance of 1,269.59 feet to a post, the location monument, thence N45°00'00"E a distance of 5.00 feet to a post at the northeast corner of the claim and THE POINT OF BEGINNING; thence N89°18'12"W a distance of 660.00 feet to a post; thence S01°20'21"W a distance of 1,299.81 feet to a post; thence S89°49'39"E a distance of 659.82 feet to a post; thence N01°21'05"E a distance of 1,293.78 feet to THE POINT OF BEGINNING. Said claim has an area of 19.64 Acres+/more or less.

The undersigned agent claims the ground as described above and set forth on the attached map of White Cliffs 41 in Section 24, Township 9 South, Range 17 East of the Gila and Salt River Meridian.

Located and posted on the ground this 29th

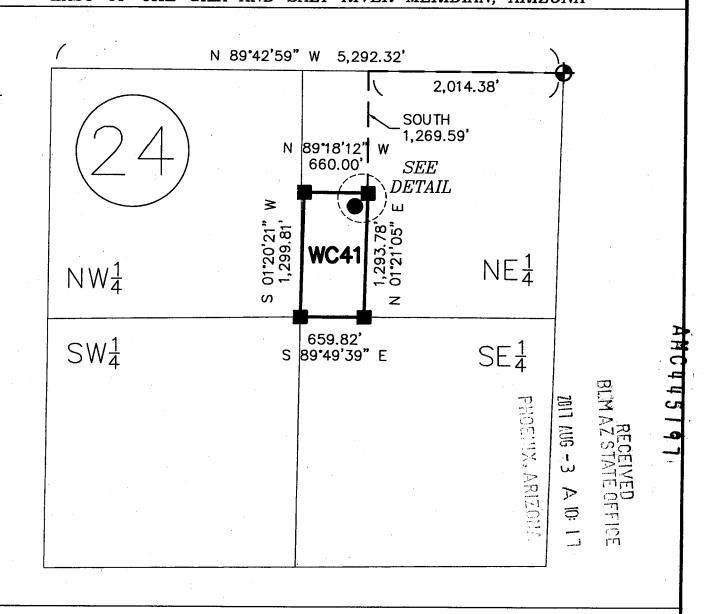
Locator

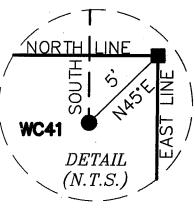
Phoenix Cement Company (Owner)

Martin T. Etcheverry, RLS (Agent)

PLACER MINING CLAIM

MAMMOTH MINING DISTRICT, PINAL COUNTY, ARIZONA
LOCATED IN THE NE<sup>1</sup>, OF SECTION 24, TOWNSHIP 9 SOUTH, RANGE 17
EAST OF THE GILA AND SALT RIVER MERIDIAN, ARIZONA



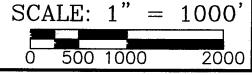


#### \*\*\* LEGEND \*\*\*

- LOCATION MONUMENT 1.5"X1.5" POST WITH PLASTIC BOTTLE ATTACHED CONTAINING THE LOCATION NOTICE
- - 1.5"X1.5" WOOD POST
- → − 1939 GLO BRASS CAP NE CORNER SECTION 24

CLAIM ACREAGE = 19.64+/- ACRES

LOCATOR
PHOENIX CEMENT COMPANY
P.O. BOX 428
CLARKDALE, ARIZONA 86324



# **Notice of Mining Location - Placer Claim**

Notice is hereby given that the **WHITE CLIFFS 42** placer mining claim has been located by Phoenix Cement Company, a Division of the Salt River Pima Maricopa Indian Community, a Federally-recognized Indian Tribe, doing business as Salt River Materials Group whose current mailing address is: P.O. Box 428, Clarkdale, AZ 86324.

The claim is located in the Mammoth Mining District, Pinal County, Arizona, and lies within the northeast quarter of Section 24, Township 9 South, Range 17 East of the Gila and Salt River Meridian. The course of the claim is North to South.

The claim is marked by five substantial posts; one post at the location monument and one post at each corner. All monuments are appropriately labeled  $1\,\%$ " x  $1\,\%$ " wood posts extending 4 feet above the ground. The location monument is set inside the northwest corner of the claim, approximately 3.5 feet east of the West line and 3.5 feet south of the North line of the claim.

The claim is 1,320 feet or less in the North South direction and 660 feet or less in the East West direction and more particularly described as follows:

Commencing at a 1939 GLO brass cap at the northeast corner of said section 24, thence N89°42'59"W a distance of 2,007.31 feet along the north line of section 24 thence S00°00'00"E a distance of 1,269.55 feet to a post, the location monument, thence N45°00'00"W a distance of 5.00 feet to a post at the northwest corner of the claim and THE POINT OF BEGINNING; thence S01°21'05"W a distance of 1,293.78 feet to a post; thence S89°49'39"E a distance of 659.82 feet to a post; thence N01°21'47"E a distance of 1,288.55 feet to a post; thence N89°22'25"W a distance of 660.00 feet to THE POINT OF BEGINNING. Said claim has an area of 19.56 Acres+/- more or less.

The undersigned agent claims the ground as described above and set forth on the attached map of White Cliffs 42 in Section 24, Township 9 South, Range 17 East of the Gila and Salt-River Meridian.

Located and posted on the ground this 29th day of May, 2017

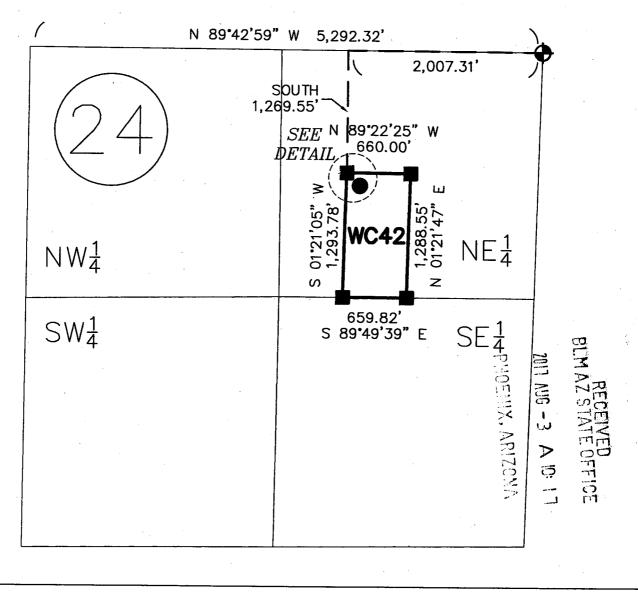
Locator

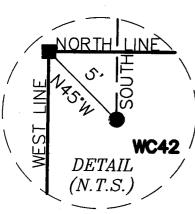
Phoenix Cement Company (Owner)

Martin T. Etcheverry, RIS (Agent)

PLACER MINING CLAIM

MAMMOTH MINING DISTRICT, PINAL COUNTY, ARIZONA LOCATED IN THE NE<sup>1</sup><sub>4</sub>, OF SECTION 24, TOWNSHIP 9 SOUTH, RANGE 17 EAST OF THE GILA AND SALT RIVER MERIDIAN, ARIZONA



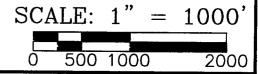


#### 

- LOCATION MONUMENT 1.5"X1.5" POST WITH PLASTIC BOTTLE ATTACHED CONTAINING THE LOCATION NOTICE
- - 1.5"X1.5" WOOD POST
- → − 1939 GLO BRASS CAP NE CORNER SECTION 24

CLAIM ACREAGE = 19.56+/- ACRES

LOCATOR
PHOENIX CEMENT COMPANY
P.O. BOX 428
CLARKDALE, ARIZONA 86324



# **Notice of Mining Location - Placer Claim**

Notice is hereby given that the **WHITE CLIFFS 43** placer mining claim has been located by Phoenix Cement Company, a Division of the Salt River Pima Maricopa Indian Community, a Federally-recognized Indian Tribe, doing business as Salt River Materials Group whose current mailing address is: P.O. Box 428, Clarkdale, AZ 86324.

The claim is located in the Mammoth Mining District, Pinal County, Arizona, and lies within the northeast quarter of Section 24, Township 9 South, Range 17 East of the Gila and Salt River Meridian. The course of the claim is North to South.

The claim is marked by five substantial posts; one post at the location monument and one post at each corner. All monuments are appropriately labeled  $1\,\%$ " x  $1\,\%$ " wood posts extending 4 feet above the ground. The location monument is set inside the northeast corner of the claim, approximately 3.5 feet west of the East line and 3.5 feet south of the North line of the claim.

The claim is 1,320 feet or less in the North South direction and 660 feet or less in the East West direction and more particularly described as follows:

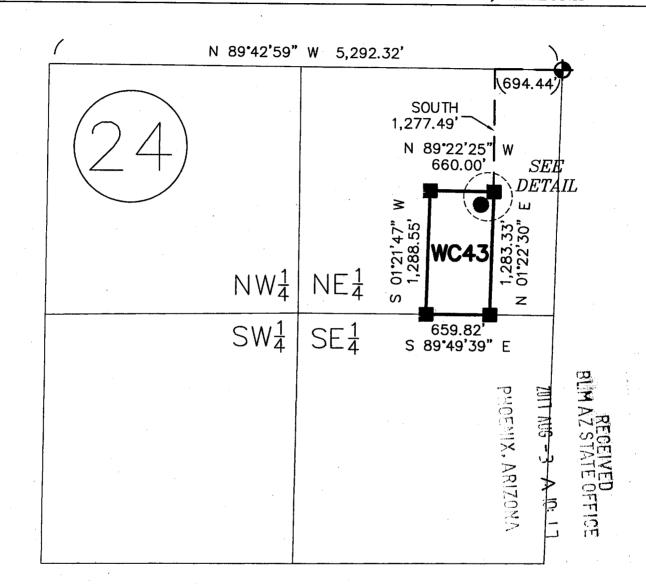
Commencing at a 1939 GLO brass cap at the northeast corner of said section 24, thence N89°42'59"W a distance of 694.44 feet along the north line of section 24 thence S00°00'00"W a distance of 1,277.49 feet to a post, the location monument, thence N45°00'00"E a distance of 5.00 feet to a post at the northeast corner of the claim and THE POINT OF BEGINNING; thence N89°22'25"W a distance of 660.00 feet to a post; thence S01°21'47"W a distance of 1,288.55 feet to a post; thence S89°49'39"E a distance of 659.82 feet to a post; thence N01°22'30"E a distance of 1,283.33 feet to THE POINT OF BEGINNING. Said claim has an area of 19.48 Acres+/more or less.

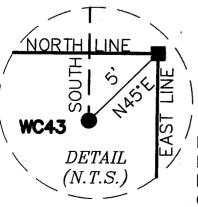
The undersigned agent claims the ground as described above and set forth on the attached map of White Cliffs 43 in Section 24, Township 9 South, Range 17 East of the Gila and Salt River Meridian.

			3	77.5
Located and posted on the ground this	s 29 <sup>+5</sup> day of May, 2017	X, A	$\dot{\omega}$	TAT V
	1116	7770	>	
Locator Phoenix Cement Company (Owner)	Martin T. Etcheverry, RIS (Agent)	ling		5

PLACER MINING CLAIM

MAMMOTH MINING DISTRICT, PINAL COUNTY, ARIZONA
LOCATED IN THE NE%, OF SECTION 24, TOWNSHIP 9 SOUTH, RANGE 17
EAST OF THE GILA AND SALT RIVER MERIDIAN, ARIZONA





#### \*\*\* LEGEND \*\*\*

- LOCATION MONUMENT 1.5"X1.5" POST WITH PLASTIC BOTTLE ATTACHED CONTAINING THE LOCATION NOTICE
- - 1.5"X1.5" WOOD POST
- → 1939 GLO BRASS CAP NE CORNER SECTION 24

CLAIM ACREAGE = 19.48+/- ACRES

LOCATOR
PHOENIX CEMENT COMPANY
P.O. BOX 428
CLARKDALE, ARIZONA 86324

# **Notice of Mining Location - Placer Claim**

Notice is hereby given that the **WHITE CLIFFS 44** placer mining claim has been located by Phoenix Cement Company, a Division of the Salt River Pima Maricopa Indian Community, a Federally-recognized Indian Tribe, doing business as Salt River Materials Group whose current mailing address is: P.O. Box 428, Clarkdale, AZ 86324.

The claim is located in the Mammoth Mining District, Pinal County, Arizona, and lies within the northeast quarter of Section 24, Township 9 South, Range 17 East of the Gila and Salt River Meridian. The course of the claim is North to South.

The claim is marked by five substantial posts; one post at the location monument and one post at each corner. All monuments are appropriately labeled  $1\,\%$ " x  $1\,\%$ " wood posts extending 4 feet above the ground. The location monument is set inside the southwest corner of the claim, approximately 3.5 feet east of the West line and 3.5 feet south of the North line of the claim.

The claim is 1,320 feet or less in the North South direction and 660 feet or less in the East West direction and more particularly described as follows:

Commencing at a 1939 GLO brass cap at the northeast corner of said section 24, thence N89°42′59"W a distance of 687.37 feet along the north line of section 24 thence S00°00′00"E a distance of 1,277.45 feet to a post, the location monument, thence N45°00′00"W a distance of 5.00 feet to a post at the northwest corner of the claim and THÉ POINT OF BEGINNING; thence S01°22′30"W a distance of 1,283.33 feet to a post; thence S89°49′39"E a distance of 659.82 feet to a post; thence N01°23′14"E a distance of 1,278.10 feet to a post; thence N89°22′25"W a distance of 660.00 feet to THE POINT OF BEGINNING. Said claim has an area of 19.40 Acres+/-more or less.

The undersigned agent claims the ground as described above and set forth on the attached map of White Cliffs 44 in Section 24, Township 9 South, Range 17 East of the Gila and Salt River Meridian.

Located and posted on the ground this 4 day of May, 2017

Locator Phoenix Cement Company (Owner)

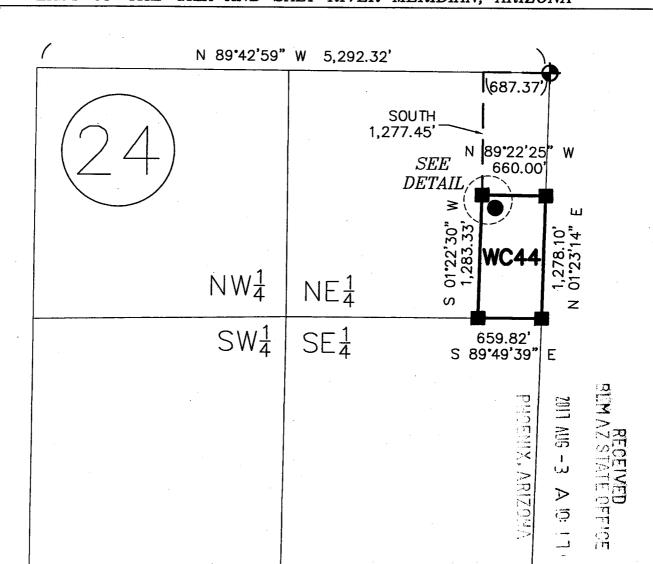
Martin T. Etcheverry, RLS (Agent)

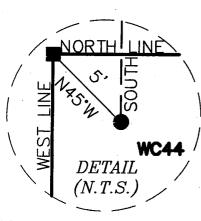
PLACER MINING CLAIM

MAMMOTH MINING DISTRICT, PINAL COUNTY, ARIZONA

LOCATED IN THE NE%, OF SECTION 24, TOWNSHIP 9 SOUTH, RANGE 17

EAST OF THE GILA AND SALT RIVER MERIDIAN, ARIZONA



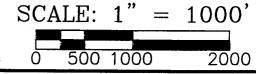


## \*\*\* LEGEND \*\*\*

- LOCATION MONUMENT 1.5"X1.5" POST WITH PLASTIC
   BOTTLE ATTACHED CONTAINING THE LOCATION NOTICE
- - 1.5"X1.5" WOOD POST
- → 1939 GLO BRASS CAP NE CORNER SECTION 24

CLAIM ACREAGE = 19.40+/- ACRES

LOCATOR
PHOENIX CEMENT COMPANY
P.O. BOX 428
CLARKDALE, ARIZONA 86324



# **Notice of Mining Location - Placer Claim**

Notice is hereby given that the **WHITE CLIFFS 45** placer mining claim has been located by Phoenix Cement Company, a Division of the Salt River Pima Maricopa Indian Community, a Federally-recognized Indian Tribe, doing business as Salt River Materials Group whose current mailing address is: P.O. Box 428, Clarkdale, AZ 86324.

The claim is located in the Mammoth Mining District, Pinal County, Arizona, and lies within the northwest quarter of Section 18, Township 9 South, Range 18 East of the Gila and Salt River Meridian. The course of the claim is North to South.

The claim is marked by five substantial posts; one post at the location monument and one post at each corner. All monuments are appropriately labeled 1 %" x 1 %" wood posts extending 4 feet above the ground. The location monument is set inside the southeast corner of the claim, approximately 3.5 feet west of the East line and 3.5 feet north of the South line of the claim.

The claim is 1,320 feet or less in the North South direction and 660 feet or less in the East West direction and more particularly described as follows:

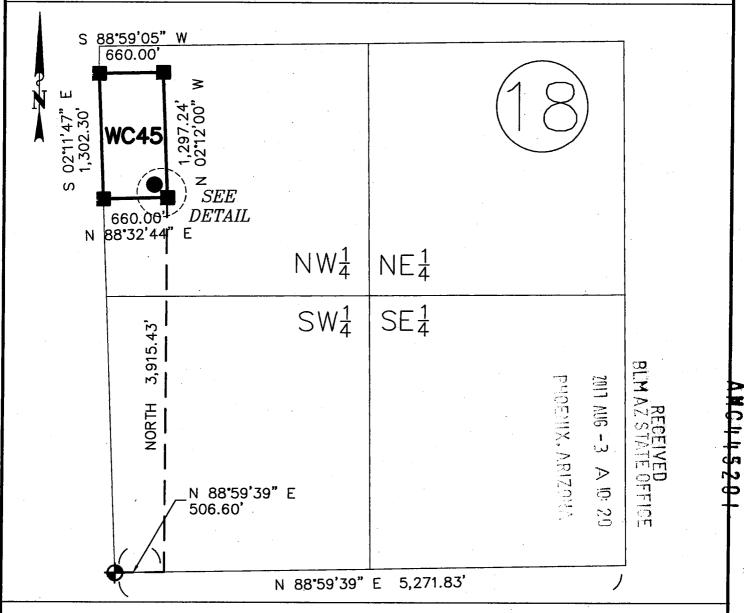
Commencing at a 1939 GLO brass cap at the southwest corner of said section 18, thence N88°59'39"E a distance of 506.60 feet along the south line of section 18 thence N00°00'00"W a distance of 3,915.43 feet to a post, the location monument, thence S45°00'00"E a distance of 5.00 feet to a post at the southeast corner of the claim and THE POINT OF BEGINNING; thence N02°12'00"W a distance of 1,297.24 feet to a post; thence S88°59'05"W a distance of 660.00 feet to a post; thence S02°11'47"E a distance of 1,302.30 feet to a post; thence N88°32'44"E a distance of 660.00 feet to THE POINT OF BEGINNING. Said claim has an area of 19.69 Acres+/-more or less.

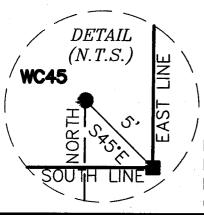
The undersigned agent claims the ground as described above and set forth on the attached map of White Cliffs 45 in Section 18, Township 9 South, Range 18 East of the Gila and Salt River Meridian.

	i de la companya de	791	5
Located and posted on the ground this 2	日世 day of May, 2017	J AUG	1AX
Locator	Metro To Ethan &	ψ, ω	STA
Phoenix Cement Company (Owner)	Martin T. Etcheverry, RLS (Agent)	A iù	TE OF
		): 2 <u>C</u>	

PLACER MINING CLAIM

MAMMOTH MINING DISTRICT, PINAL COUNTY, ARIZONA
LOCATED IN THE NW4, OF SECTION 18, TOWNSHIP 9 SOUTH, RANGE 18
EAST OF THE GILA AND SALT RIVER MERIDIAN, ARIZONA





#### \*\*\* LEGEND \*\*\*

- LOCATION MONUMENT 1.5"X1.5" POST WITH PLASTIC BOTTLE ATTACHED CONTAINING THE LOCATION NOTICE
- 1.5"X1.5" WOOD POST
- → 1939 GLO BRASS CAP SW CORNER SECTION 18

CLAIM ACREAGE = 19.69+/- ACRES

LOCATOR
PHOENIX CEMENT COMPANY
P.O. BOX 428
CLARKDALE, ARIZONA 86324

## **Notice of Mining Location - Placer Claim**

Notice is hereby given that the **WHITE CLIFFS 46** placer mining claim has been located by Phoenix Cement Company, a Division of the Salt River Pima Maricopa Indian Community, a Federally-recognized Indian Tribe, doing business as Salt River Materials Group whose current mailing address is: P.O. Box 428, Clarkdale, AZ 86324.

The claim is located in the Mammoth Mining District, Pinal County, Arizona, and lies within the southwest quarter of Section 18, Township 9 South, Range 18 East of the Gila and Salt River Meridian. The course of the claim is North to South.

The claim is marked by five substantial posts; one post at the location monument and one post at each corner. All monuments are appropriately labeled  $1 \frac{1}{2}$ " x  $1 \frac{1}{2}$ " wood posts extending 4 feet above the ground. The location monument is set inside the southwest corner of the claim, approximately 3.5 feet east of the West line and 3.5 feet north of the South line of the claim.

The claim is 1,320 feet or less in the North South direction and 660 feet or less in the East West direction and more particularly described as follows:

Commencing at a 1939 GLO brass cap at the southwest corner of said section 18, thence N88°59'39"E a distance of 513.68 feet along the south line of section 18 thence N00°00'00"W a distance of 3,915.30 feet to a post, the location monument, thence S45°00'00"W a distance of 5.00 feet to a post at the southwest corner of the claim and THE POINT OF BEGINNING; thence N88°32'44"E a distance of 660.00 feet to a post; thence N02°12'14"W a distance of 1,292.18 feet to a post; thence S88°59'05"W a distance of 660.00 feet to a post; thence S02°12'00"E a distance of 1,297.24 feet to THE POINT OF BEGINNING. Said claim has an area of 19.61 Acres+/more or less.

The undersigned agent claims the ground as described above and set forth on the attached map of White Cliffs 46 in Section 18, Township 9 South, Range 18 East of the Gila and Salt River Meridian.

Located and posted on the ground this 24th day of May, 2017

Locator
Phoenix Cement Company (Owner)

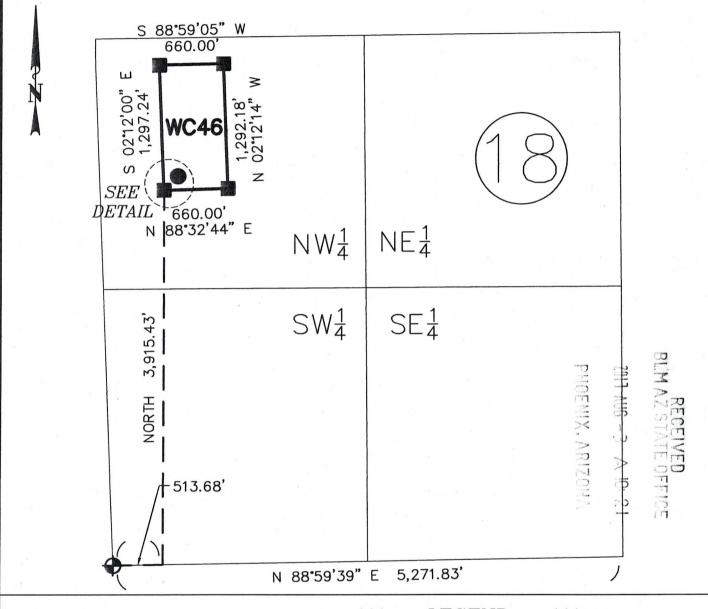
Martin T. Etcheverry, RLS (Agept)

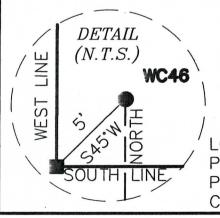
pel. 1200 had

PLACER MINING CLAIM

MAMMOTH MINING DISTRICT, PINAL COUNTY, ARIZONA

LOCATED IN THE NW<sup>1</sup><sub>4</sub>, OF SECTION 18, TOWNSHIP 9 SOUTH, RANGE 18 EAST OF THE GILA AND SALT RIVER MERIDIAN, ARIZONA





#### \*\*\* LEGEND \*\*\*

- LOCATION MONUMENT 1.5"X1.5" POST WITH PLASTIC BOTTLE ATTACHED CONTAINING THE LOCATION NOTICE
- 1.5"X1.5" WOOD POST
- → 1939 GLO BRASS CAP SW CORNER SECTION 18

CLAIM ACREAGE = 19.61+/- ACRES

LOCATOR
PHOENIX CEMENT COMPANY
P.O. BOX 428
CLARKDALE, ARIZONA 86324

## **Notice of Mining Location - Placer Claim**

Notice is hereby given that the **WHITE CLIFFS 47** placer mining claim has been located by Phoenix Cement Company, a Division of the Salt River Pima Maricopa Indian Community, a Federally-recognized Indian Tribe, doing business as Salt River Materials Group whose current mailing address is: P.O. Box 428, Clarkdale, AZ 86324.

The claim is located in the Mammoth Mining District, Pinal County, Arizona, and lies within the northwest quarter of Section 18, Township 9 South, Range 18 East of the Gila and Salt River Meridian. The course of the claim is North to South.

The claim is marked by five substantial posts; one post at the location monument and one post at each corner. All monuments are appropriately labeled  $1\,\%$ " x  $1\,\%$ " wood posts extending 4 feet above the ground. The location monument is set inside the southeast corner of the claim, approximately 3.5 feet west of the East line and 3.5 feet north of the South line of the claim.

The claim is 1,320 feet or less in the North South direction and 660 feet or less in the East West direction and more particularly described as follows:

Commencing at a 1939 GLO brass cap at the southwest corner of said section 18, thence N88°59'39"E a distance of 1,826.38 feet along the south line of section 18 thence N00°00'00"E a distance of 3,925.76 feet to a post, the location monument, thence S45°00'00"E a distance of 5.00 feet to a post at the southeast corner of the claim and THE POINT OF BEGINNING; thence N02°12'28"W a distance of 1,287.13 feet to a post; thence S88°59'05"W a distance of 660.00 feet to a post; thence S02°12'14"E a distance of 1,292.18 feet to a post; thence N88°32'44"E a distance of 660.00 feet to THE POINT OF BEGINNING. Said claim has an area of 19.54 Acres+/-more or less.

The undersigned agent claims the ground as described above and set forth on the attached map of White Cliffs 47 in Section 18, Township 9 South, Range 18 East of the Gila and Salt River Meridian.

Located and posted on the ground this 24th day of May, 2017

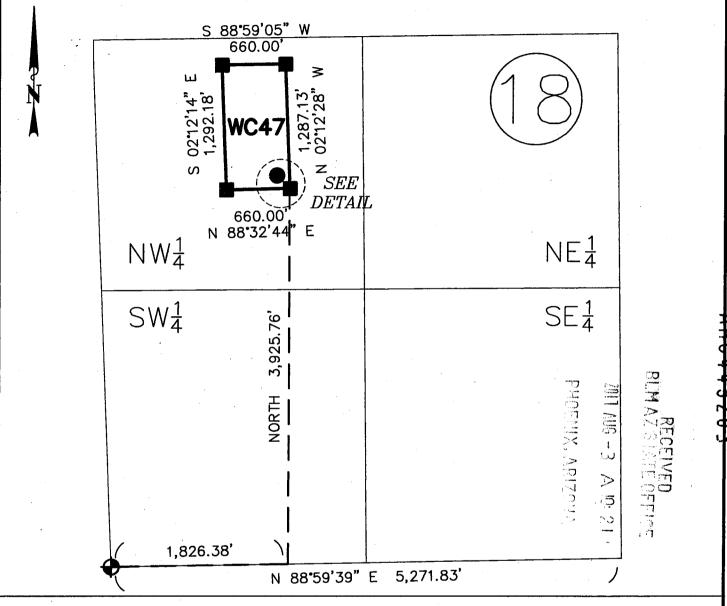
Locator

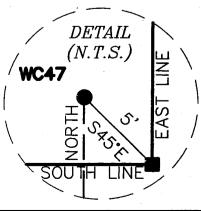
Phoenix Cement Company (Owner)

Martin T. Etcheverry, RLS (Agent)

PLACER MINING CLAIM

MAMMOTH MINING DISTRICT, PINAL COUNTY, ARIZONA LOCATED IN THE NW4, OF SECTION 18, TOWNSHIP 9 SOUTH, RANGE 18 EAST OF THE GILA AND SALT RIVER MERIDIAN, ARIZONA





#### \*\*\* LEGEND \*\*\*

- LOCATION MONUMENT 1.5"X1.5" POST WITH PLASTIC BOTTLE ATTACHED CONTAINING THE LOCATION NOTICE
- - 1.5"X1.5" WOOD POST
- 1939 GLO BRASS CAP SW CORNER SECTION 18

CLAIM ACREAGE = 19.54+/- ACRES

LOCATOR
PHOENIX CEMENT COMPANY
P.O. BOX 428
CLARKDALE, ARIZONA 86324

## **Notice of Mining Location - Placer Claim**

Notice is hereby given that the **WHITE CLIFFS 48** placer mining claim has been located by Phoenix Cement Company, a Division of the Salt River Pima Maricopa Indian Community, a Federally-recognized Indian Tribe, doing business as Salt River Materials Group whose current mailing address is: P.O. Box 428, Clarkdale, AZ 86324.

The claim is located in the Mammoth Mining District, Pinal County, Arizona, and lies within the northwest quarter of Section 18, Township 9 South, Range 18 East of the Gila and Salt River Meridian. The course of the claim is North to South.

The claim is marked by five substantial posts; one post at the location monument and one post at each corner. All monuments are appropriately labeled  $1\,\%$ " x  $1\,\%$ " wood posts extending 4 feet above the ground. The location monument is set inside the southwest corner of the claim, approximately 3.5 feet east of the West line and 3.5 feet north of the South line of the claim.

The claim is 1,320 feet or less in the North South direction and 660 feet or less in the East West direction and more particularly described as follows:

Commencing at a 1939 GLO brass cap at the southwest corner of said section 18, thence N88°59'39"E a distance of 1,833.45 feet along the south line of section 18 thence N00°00'00"E a distance of 3,925.64 feet to a post, the location monument, thence S45°00'00"W a distance of 5.00 feet to a post at the southwest corner of the claim and THE POINT OF BEGINNING; thence N88°32'44"E a distance of 660.00 feet to a post; thence N02°12'41"W a distance of 1,282.07 feet to a post; thence S88°59'05"W a distance of 660.00 feet to a post; thence S02°12'28"E a distance of 1,287.13 feet to THE POINT OF BEGINNING. Said claim has an area of 19.46 Acres+/more or less.

The undersigned agent claims the ground as described above and set forth on the attached map of White Cliffs 48 in Section 18, Township 9 South, Range 18 East of the Gila and Salt River Meridian.

Located and posted on the ground this 24th day of May, 2017

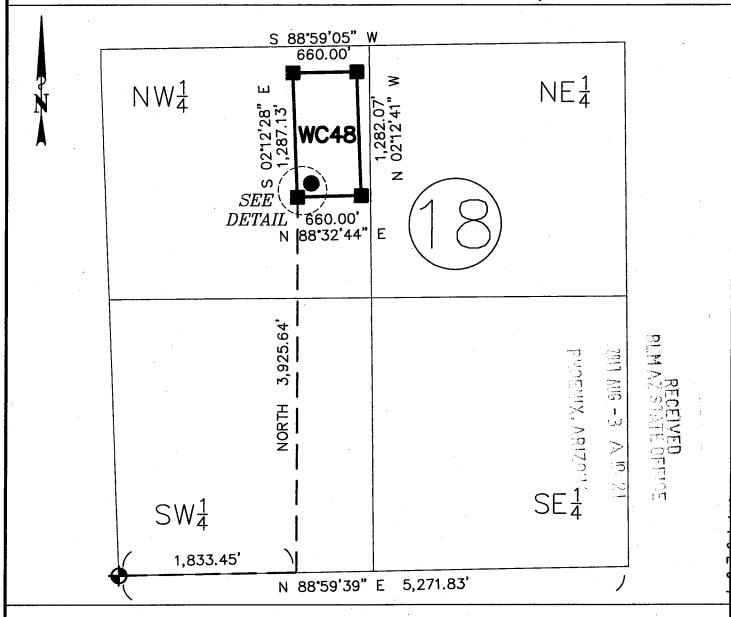
Locator

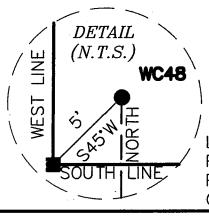
Phoenix Cement Company (Owner)

Martin T. Etcheverry, RLS (Agent)

PLACER MINING CLAIM

MAMMOTH MINING DISTRICT, PINAL COUNTY, ARIZONA
LOCATED IN THE NW1, OF SECTION 18, TOWNSHIP 9 SOUTH, RANGE 18
EAST OF THE GILA AND SALT RIVER MERIDIAN, ARIZONA





#### 

- LOCATION MONUMENT 1.5"X1.5" POST WITH PLASTIC BOTTLE ATTACHED CONTAINING THE LOCATION NOTICE
- - 1.5"X1.5" WOOD POST
- → 1939 GLO BRASS CAP SW CORNER SECTION 18

CLAIM ACREAGE = 19.46+/- ACRES

LOCATOR
PHOENIX CEMENT COMPANY
P.O. BOX 428
CLARKDALE, ARIZONA 86324

## **Notice of Mining Location - Placer Claim**

Notice is hereby given that the **WHITE CLIFFS 49** placer mining claim has been located by Phoenix Cement Company, a Division of the Salt River Pima Maricopa Indian Community, a Federally-recognized Indian Tribe, doing business as Salt River Materials Group whose current mailing address is: P.O. Box 428, Clarkdale, AZ 86324.

The claim is located in the Mammoth Mining District, Pinal County, Arizona, and lies within the northwest quarter and northeast quarter of Section 18, Township 9 South, Range 18 East of the Gila and Salt River Meridian. The course of the claim is North to South.

The claim is marked by five substantial posts; one post at the location monument and one post at each corner. All monuments are appropriately labeled 1 %" x 1 %" wood posts extending 4 feet above the ground. The location monument is set inside the southeast corner of the claim, approximately 3.5 feet west of the East line and 3.5 feet north of the South line of the claim.

The claim is 1,320 feet or less in the North South direction and 660 feet or less in the East West direction and more particularly described as follows:

Commencing at a 1939 GLO brass cap at the southwest corner of said section 18, thence

N88°59'39"E a distance of 3,146.16 feet thence N00°00'00"W a distance of 3,936.09 feet to a post, the location monument, thence S45°00'00"E a distance of 5.00 feet to a post at the southeast corner of the claim and THE POINT OF BEGINNING; thence N02°12'55"W a distance of 1,277.01 feet to a post; thence S88°59'05"W a distance of 660.00 feet to a post; thence S02°12'41"E a distance of 1,282.07 feet to a post; thence N88°32'44"E a distance of 660.00 feet to THE POINT OF BEGINNING. Said claim has an area of 19.38 Acres+/- more or less.

The undersigned agent claims the ground as described above and set forth on the attached map of White Cliffs 49 in Section 18, Township 9 South, Range 18 East of the Gila and Salt River Meridian.

Located and posted on the ground this 24 th day of May, 201

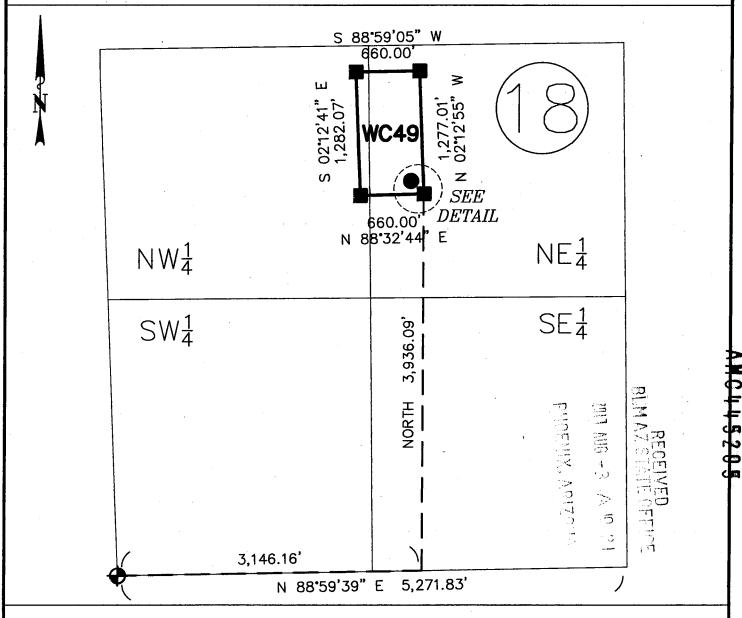
Locator

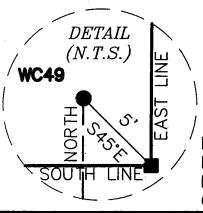
Phoenix Cement Company (Owner)

Martin T. Etcheverry, RLS (Agent)

PLACER MINING CLAIM

MAMMOTH MINING DISTRICT, PINAL COUNTY, ARIZONA
LOCATED IN THE NW1 and NE1, OF SECTION 18, TOWNSHIP 9 SOUTH,
RANGE 18 EAST OF THE GILA AND SALT RIVER MERIDIAN, ARIZONA





#### \*\*\* *LEGEND* \*\*\*

- LOCATION MONUMENT 1.5"X1.5" POST WITH PLASTIC BOTTLE ATTACHED CONTAINING THE LOCATION NOTICE
- - 1.5"X1.5" WOOD POST
- → 1939 GLO BRASS CAP SW CORNER SECTION 18

CLAIM ACREAGE = 19.38+/- ACRES

LOCATOR
PHOENIX CEMENT COMPANY
P.O. BOX 428
CLARKDALE, ARIZONA 86324

# **Notice of Mining Location - Placer Claim**

Notice is hereby given that the **WHITE CLIFFS 50** placer mining claim has been located by Phoenix Cement Company, a Division of the Salt River Pima Maricopa Indian Community, a Federally-recognized Indian Tribe, doing business as Salt River Materials Group whose current mailing address is: P.O. Box 428, Clarkdale, AZ 86324.

The claim is located in the Mammoth Mining District, Pinal County, Arizona, and lies within the northeast quarter of Section 18, Township 9 South, Range 18 East of the Gila and Salt River Meridian. The course of the claim is North to South.

The claim is marked by five substantial posts; one post at the location monument and one post at each corner. All monuments are appropriately labeled  $1\,\%$ " x  $1\,\%$ " wood posts extending 4 feet above the ground. The location monument is set inside the southwest corner of the claim, approximately 3.5 feet east of the West line and 3.5 feet north of the South line of the claim.

The claim is 1,320 feet or less in the North South direction and 660 feet or less in the East West direction and more particularly described as follows:

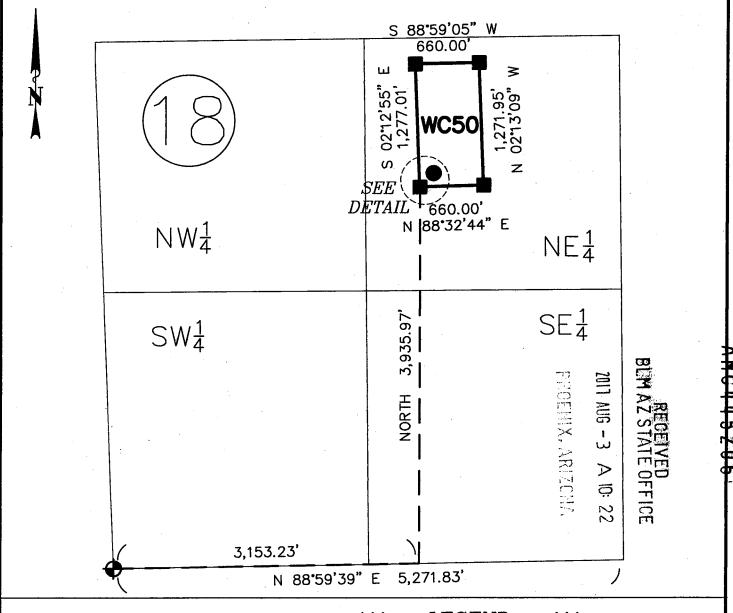
Commencing at a 1939 GLO brass cap at the southwest corner of said section 18, thence N88°59'39"E a distance of 3,153.23 feet along the south line of section 18 thence N00°00'00"W a distance of 3,935.97 feet to a post, the location monument, thence S45°00'00"W a distance of 5.00 feet to a post at the southwest corner of the claim and THE POINT OF BEGINNING; thence N88°32'44"E a distance of 660.00 feet to a post; thence N02°13'09"W a distance of 1,271.95 feet to a post; thence S88°59'05"W a distance of 660.00 feet to a post; thence S02°12'55"E a distance of 1,277.01 feet to THE POINT OF BEGINNING. Said claim has an area of 19.31 Acres+/-more or less.

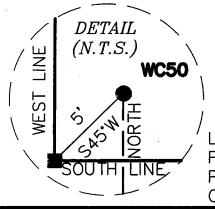
The undersigned agent claims the ground as described above and set forth on the attached map of White Cliffs 50 in Section 18, Township 9 South, Range 18 East of the Gila and Salt River Meridian.

Located and posted on the ground this	2 <u>니</u> day of May, 2017	PEOPLE STATE	2017 AU	BLMAZ
Locator Phoenix Cement Company (Owner)	Martin T. Etcheverry, RLS (Agent)	XXXXXXXXXXXXXXXXXXXXXXXXXXXXXXXXXXXXXX	6-3 A 10:21	STATE OFFICE

PLACER MINING CLAIM

MAMMOTH MINING DISTRICT, PINAL COUNTY, ARIZONA
LOCATED IN THE NE<sup>1</sup><sub>4</sub>, OF SECTION 18, TOWNSHIP 9 SOUTH, RANGE 18
EAST OF THE GILA AND SALT RIVER MERIDIAN, ARIZONA





#### \*\*\* *LEGEND* \*\*\*

- LOCATION MONUMENT 1.5"X1.5" POST WITH PLASTIC BOTTLE ATTACHED CONTAINING THE LOCATION NOTICE
- - 1.5"X1.5" WOOD POST
- → 1939 GLO BRASS CAP SW CORNER SECTION 18

CLAIM ACREAGE = 19.31+/- ACRES

LOCATOR
PHOENIX CEMENT COMPANY
P.O. BOX 428
CLARKDALE, ARIZONA 86324

# **Notice of Mining Location - Placer Claim**

Notice is hereby given that the **WHITE CLIFFS 51** placer mining claim has been located by Phoenix Cement Company, a Division of the Salt River Pima Maricopa Indian Community, a Federally-recognized Indian Tribe, doing business as Salt River Materials Group whose current mailing address is: P.O. Box 428, Clarkdale, AZ 86324.

The claim is located in the Mammoth Mining District, Pinal County, Arizona, and lies within the northeast quarter of Section 18, Township 9 South, Range 18 East of the Gila and Salt River Meridian. The course of the claim is North to South.

The claim is marked by five substantial posts; one post at the location monument and one post at each corner. All monuments are appropriately labeled 1%" x 1%" wood posts extending 4 feet above the ground. The location monument is set inside the southeast corner of the claim, approximately 3.5 feet west of the East line and 3.5 feet north of the South line of the claim.

The claim is 1,320 feet or less in the North South direction and 660 feet or less in the East West direction and more particularly described as follows:

Commencing at a 1939 GLO brass cap at the southwest corner of said section 18, thence N88°59'39"E a distance of 4,465.94 feet thence N00°00'00"W a distance of 3,946.43 feet to a post, the location monument, thence S45°00'00"E a distance of 5.00 feet to a post at the southeast corner of the claim and THE POINT OF BEGINNING; thence N02°13'23"W a distance of 1,266.89 feet to a post; thence S88°59'05"W a distance of 660.00 feet to a post; thence S02°13'09"E a distance of 1,271.95 feet to a post; thence N88°32'44"E a distance of 660.00 feet to THE POINT OF BEGINNING. Said claim has an area of 19.23 Acres+/- more or less.

The undersigned agent claims the ground as described above and set forth on the attached map of White Cliffs 51 in Section 18, Township 9 South, Range 18 East of the Gila and Salt River Meridian.

Located and posted on the ground this 24th day of May, 2017

Locator

Phoenix Cement Company (Owner)

MARECTAL ARCHARD

A RECEIVED

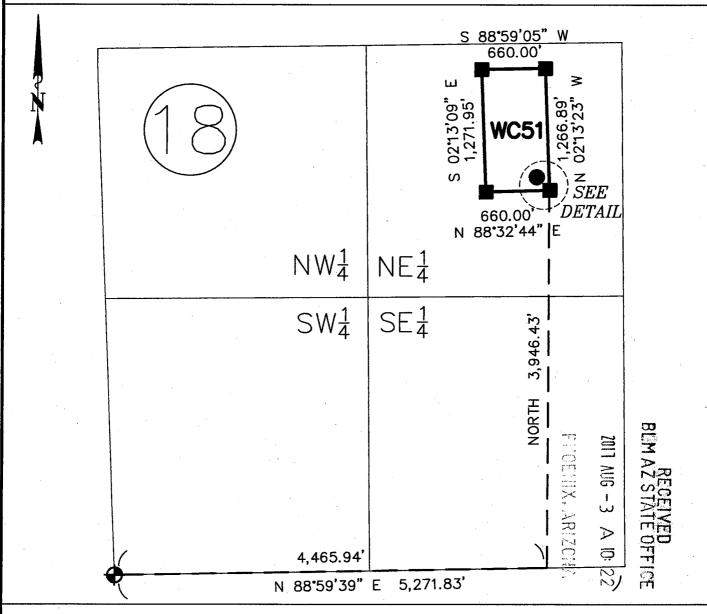
Martin T. Etcheverry, RLS (Agent)

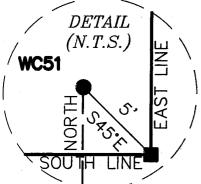
22

Company (Owner)

PLACER MINING CLAIM

MAMMOTH MINING DISTRICT, PINAL COUNTY, ARIZONA
LOCATED IN THE NE<sup>1</sup><sub>4</sub>, OF SECTION 18, TOWNSHIP 9 SOUTH, RANGE 18
EAST OF THE GILA AND SALT RIVER MERIDIAN, ARIZONA





#### \*\*\* LEGEND \*\*\*

- LOCATION MONUMENT 1.5"X1.5" POST WITH PLASTIC BOTTLE ATTACHED CONTAINING THE LOCATION NOTICE
- - 1.5"X1.5" WOOD POST
- → 1939 GLO BRASS CAP SW CORNER SECTION 18

CLAIM ACREAGE = 19.23+/- ACRES

LOCATOR
PHOENIX CEMENT COMPANY
P.O. BOX 428
CLARKDALE, ARIZONA 86324

## **Notice of Mining Location - Placer Claim**

Notice is hereby given that the **WHITE CLIFFS 52** placer mining claim has been located by Phoenix Cement Company, a Division of the Salt River Pima Maricopa Indian Community, a Federally-recognized Indian Tribe, doing business as Salt River Materials Group whose current mailing address is: P.O. Box 428, Clarkdale, AZ 86324.

The claim is located in the Mammoth Mining District, Pinal County, Arizona, and lies within the vinortheast quarter of Section 18, Township 9 South, Range 18 East of the Gila and Salt River Meridian. The course of the claim is North to South.

The claim is marked by five substantial posts; one post at the location monument and one post at each corner. All monuments are appropriately labeled 1%" x 1%" wood posts extending 4 feet above the ground. The location monument is set inside the southwest corner of the claim, approximately 3.5 feet east of the West line and 3.5 feet north of the South line of the claim.

The claim is 1,320 feet or less in the North South direction and 660 feet or less in the East West direction and more particularly described as follows:

Commencing at a 1939 GLO brass cap at the southwest corner of said section 18, thence N88°59'39"E a distance of 4,473.01 feet along the south line of section 18 thence N00°00'00"W a distance of 3,946.30 feet to a post, the location monument, thence S45°00'00"W a distance of 5.00 feet to a post at the southwest corner of the claim and THE POINT OF BEGINNING; thence N88°32'44"E a distance of 660.00 feet to a post; thence N02°13'38"W a distance of 1,261.83 feet to a post; thence S88°59'05"W a distance of 660.00 feet to a post; thence S02°13'23"E a distance of 1,266.89 feet to THE POINT OF BEGINNING. Said claim has an area of 19.15 Acres+/more or less.

The undersigned agent claims the ground as described above and set forth on the attached map of White Cliffs 52 in Section 18, Township 9 South, Range 18 East of the Gila and Salt River Meridian.

Located and posted on the ground this \_\_\_\_\_\_ day of May, 201

Locator

Phoenix Cement Company (Owner)

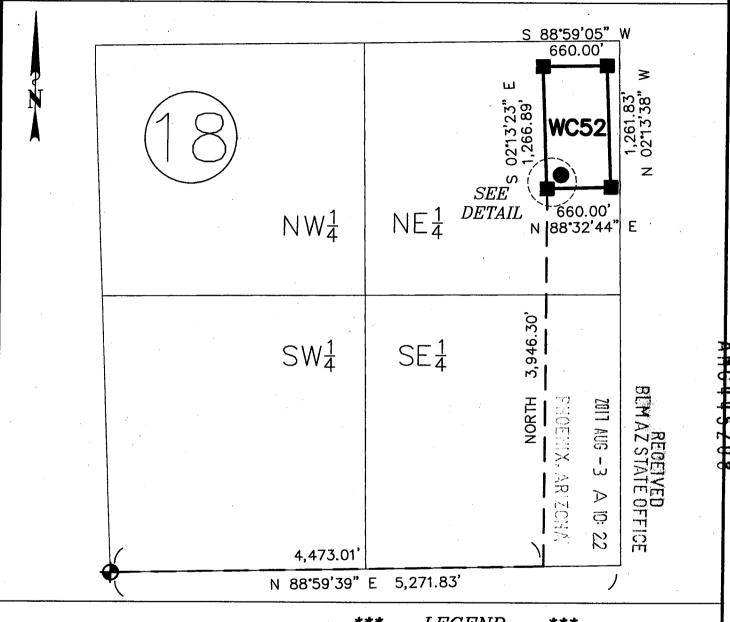
Martin T. Etcheverry, RLS (Agent)

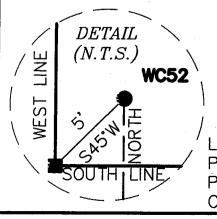
PLACER MINING CLAIM

MAMMOTH MINING DISTRICT, PINAL COUNTY, ARIZONA

LOCATED IN THE NE<sup>1</sup><sub>4</sub>, OF SECTION 18, TOWNSHIP 9 SOUTH, RANGE 18

EAST OF THE GILA AND SALT RIVER MERIDIAN, ARIZONA





#### \*\*\* LEGEND \*\*\*

- LOCATION MONUMENT 1.5"X1.5" POST WITH PLASTIC BOTTLE ATTACHED CONTAINING THE LOCATION NOTICE
- - 1.5"X1.5" WOOD POST
- → 1939 GLO BRASS CAP SW CORNER SECTION 18

CLAIM ACREAGE = 19.15+/- ACRES

LOCATOR
PHOENIX CEMENT COMPANY
P.O. BOX 428
CLARKDALE, ARIZONA 86324





DATE/TIME:

FEE NUMBER:

04/17/2019 1700

FEE:

\$9.00

PAGES:

2 2019-028758

#### Amended Notice of Mining Location – Placer Claim

Notice is hereby given that the **WHITE CLIFFS 53** placer mining claim has been located by Phoenix Cement Company, a Division of the Salt River Pima Maricopa Indian Community, a Federally-recognized Indian Tribe, doing business as Salt River Materials Group, whose current mailing address is: P.O. Box 428, Clarkdale, AZ 86324.

The claim is located in the Mammoth Mining District, Pinal County, Arizona, and lies within a portion of Lot 2 of Section 18, Township 9 South, Range 18 East of the Gila and Salt River Meridian. The course of the claim is North to South.

The claim is marked by five substantial posts; one post at the location monument and one post at each corner. All monuments are appropriately labeled 1 ½" x 1 ½" wood posts extending 4 feet above the ground. The location monument is set inside the northeast corner of the claim, approximately 3.5 feet west of the East line and 3.5 feet south of the North line of the claim.

The claim is described as follows:

Commencing at a 1939 GLO brass cap at the southwest corner of said section 18; thence N88°59'39"E a distance of 552.93 feet along the south line of section 18; thence N00°00'00"W a distance of 4,179.24 feet to a post, the location monument; thence N45°00'00"E a distance of 5.00 feet to a post at the northeast corner of the claim and THE POINT OF BEGINNING; thence S01°33'25"E a distance of 1,299.17 feet to a post; thence S89°39'21"W a distance of 693.98 feet to a brass cap; thence N02°24'26"W a distance of 1,295.99 feet to a post; thence N89°21'21"E a distance of 713.15 feet to THE POINT OF BEGINNING. Said claim has an area of 21.39 acres, half of the area according to the official plat(s) of the survey(s) of the said land(s), on file with the BLM.

This amended location is made for the purpose of correcting any defects which may exist in the original location or record thereof, hereby waiving no rights acquired under and by virtue of said original location. The original location notice is recorded in the Official Records of Pinal County Arizona, and filed with the Bureau of Land Management Arizona State Office as follows:

Claim Name
White Cliffs 53

<u>Date</u> 5/24/2017

<u>Pinal County Fee #</u> 2017-057773

BLM AMC # AMC 445209

The undersigned agent claims the ground as described above and set forth on the attached map of White Cliffs 53 in Section 18, Township 9 South, Range 18 East of the Gila and Salt River Meridian.

Located and posted on the ground this 22 n (

day of March, 2019.

Locator

Phoenix Cement Company (Owner)

Martin T. Etcheverry, RLS (Agent)

PHOENIX, ARIZONA

(Agent)

2019 MAY -9 P 3: 12

BLM AZ STATE OFFICE

AMENDED PLACER MINING CLAIM

MAMMOTH MINING DISTRICT, PINAL COUNTY, ARIZONA

LOCATED IN A PORTION OF LOT 2, SECTION 18, TOWNSHIP 9 SOUTH, RANGE 18

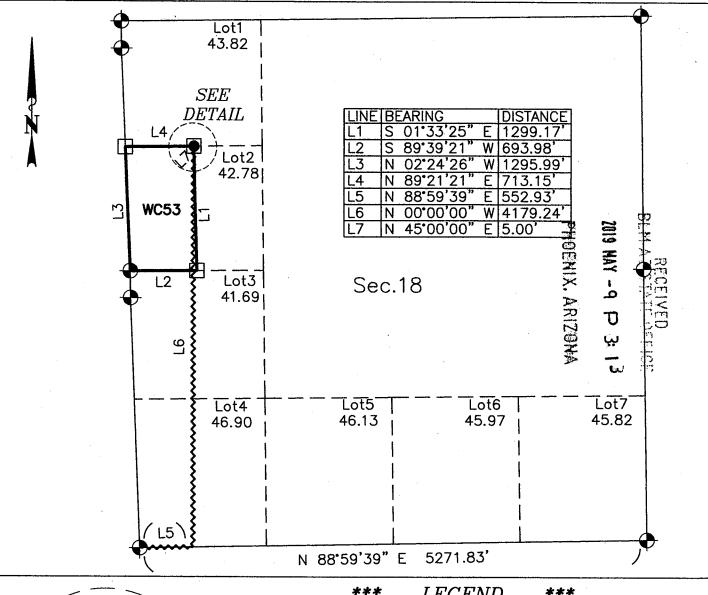
EAST OF THE GILA AND SALT RIVER MERIDIAN, ARIZONA

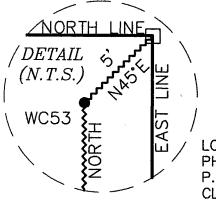
Original Claim Information:

Claim Name
White Cliffs 53

<u>Date</u> 5/24/2017 Pinal County Fee # 2017-057773

BLM AMC # AMC 445209



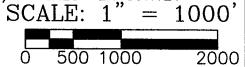


## \*\*\* LEGEND

- LOCATION MONUMENT 1.5"X1.5" POST WITH PLASTIC BOTTLE ATTACHED CONTAINING THE LOCATION NOTICE
- 1.5"X1.5" WOOD POST [ALL CORNERS AND ANGLE POINTS(IF ANY)]
- 1939 GLO BRASS CAP

CLAIM ACREAGE = 20.95+/- ACRES PER SURVEY

LOCATOR
PHOENIX CEMENT COMPANY
P.O. BOX 428
CLARKDALE, ARIZONA 86324



## **Notice of Mining Location - Placer Claim**

Notice is hereby given that the **WHITE CLIFFS 53** placer mining claim has been located by Phoenix Cement Company, a Division of the Salt River Pima Maricopa Indian Community, a Federally-recognized Indian Tribe, doing business as Salt River Materials Group whose current mailing address is: P.O. Box 428, Clarkdale, AZ 86324.

The claim is located in the Mammoth Mining District, Pinal County, Arizona, and lies within the northwest quarter and southwest quarter of Section 18, Township 9 South, Range 18 East of the Gila and Salt River Meridian. The course of the claim is North to South.

The claim is marked by five substantial posts; one post at the location monument and one post at each corner. All monuments are appropriately labeled  $1 \frac{1}{2}$ " x  $1 \frac{1}{2}$ " wood posts extending 4 feet above the ground. The location monument is set inside the northeast corner of the claim, approximately 3.5 feet west of the East line and 3.5 feet south of the North line of the claim.

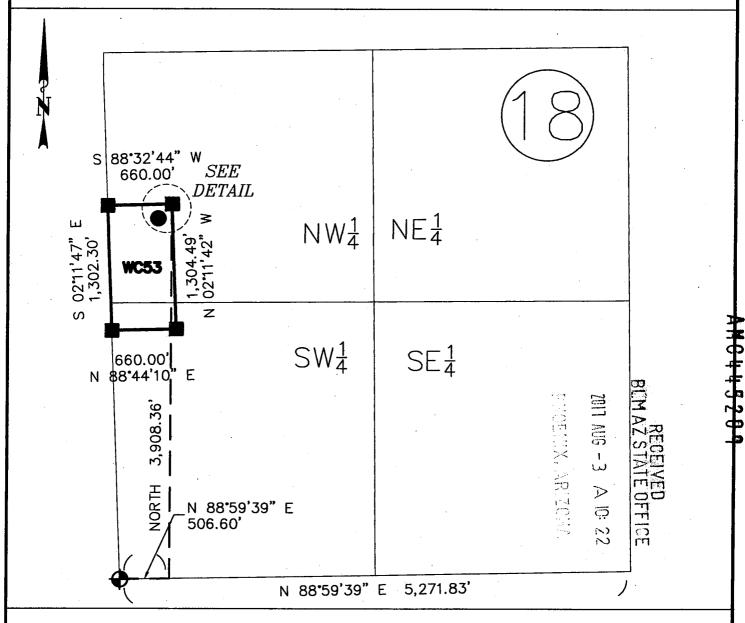
The claim is 1,320 feet or less in the North South direction and 660 feet or less in the East West direction and more particularly described as follows:

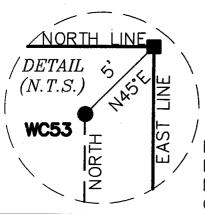
Commencing at a 1939 GLO brass cap at the southwest corner of said section 18, thence N88°59'39"E a distance of 506.60 feet along the south line of section 18 thence N00°00'00"W a distance of 3,908.36 feet to a post, the location monument, thence N45°00'00"E a distance of 5.00 feet to a post at the northeast corner of the claim and THE POINT OF BEGINNING; thence S88°32'44"W a distance of 660.00 feet to a post; thence S02°11'47"E a distance of 1,302.30 feet to a post; thence N88°44'10"E a distance of 660.00 feet to a post; thence N02°11'42"W a distance of 1,304.49 feet to THE POINT OF BEGINNING. Said claim has an area of 19.75 Acres+/more or less.

The undersigned agent claims the ground as described above and set forth on the attached map of White Cliffs 53 in Section 18, Township 9 South, Range 18 East of the Gila and Salt River Meridian.

PLACER MINING CLAIM

MAMMOTH MINING DISTRICT, PINAL COUNTY, ARIZONA LOCATED IN THE  $NW_4^1$  &  $SW_4^1$ , OF SECTION 18, TOWNSHIP 9 SOUTH, RANGE 18 EAST OF THE GILA AND SALT RIVER MERIDIAN, ARIZONA





## \*\*\* *LEGEND* \*\*\*

- LOCATION MONUMENT 1.5"X1.5" POST WITH PLASTIC BOTTLE ATTACHED CONTAINING THE LOCATION NOTICE
- 1.5"X1.5" WOOD POST
- → 1939 GLO BRASS CAP SW CORNER SECTION 18

CLAIM ACREAGE = 19.75+/- ACRES

LOCATOR
PHOENIX CEMENT COMPANY
P.O. BOX 428
CLARKDALE, ARIZONA 86324

## **Notice of Mining Location - Placer Claim**

Notice is hereby given that the **WHITE CLIFFS 54** placer mining claim has been located by Phoenix Cement Company, a Division of the Salt River Pima Maricopa Indian Community, a Federally-recognized Indian Tribe, doing business as Salt River Materials Group whose current mailing address is: P.O. Box 428, Clarkdale, AZ 86324.

The claim is located in the Mammoth Mining District, Pinal County, Arizona, and lies within the northwest quarter and southwest quarter of Section 18, Township 9 South, Range 18 East of the Gila and Salt River Meridian. The course of the claim is North to South.

The claim is marked by five substantial posts; one post at the location monument and one post at each corner. All monuments are appropriately labeled  $1 \frac{1}{2}$ " x  $1 \frac{1}{2}$ " wood posts extending 4 feet above the ground. The location monument is set inside the northwest corner of the claim, approximately 3.5 feet east of the West line and 3.5 feet south of the North line of the claim.

The claim is 1,320 feet or less in the North South direction and 660 feet or less in the East West direction and more particularly described as follows:

Commencing at a 1939 GLO brass cap at the southeast corner of said section 13, thence N89°42'59"W a distance of 4,648.68 feet along the south line of section 13 thence N00°00'00"W a distance of 1,270.42 feet to a post, the location monument, thence N45°00'00"W a distance of 5.00 feet to a post at the northwest corner of the claim and THE POINT OF BEGINNING; thence S01°26'55"E a distance of 1,274.51 feet to a post; thence S89°42'57"E a distance of 660.00 feet to a post; thence N01°28'37"W a distance of 1,278.44 feet to a post; thence S89°56'39"W a distance of 659.26 feet to THE POINT OF BEGINNING. Said claim has an area of 19.32 Acres+/- more or less.

The undersigned agent claims the ground as described above and set forth on the attached map of White Cliffs 54 in Section 18, Township 9 South, Range 18 East of the Gila and Salt River Meridian.

Located and posted on the ground this 24th day of May, 2017

Locator

Phoenix Cement Company (Owner)

Martin T. Etcheverry, RLS (Agent)

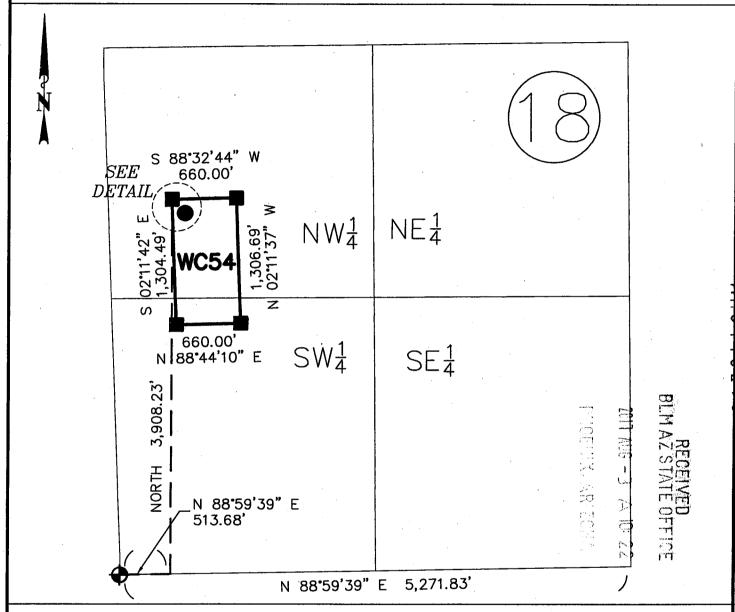
22

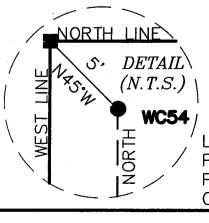
# AMC1: 1: 5 7 1 0

# WHITE CLIFFS 54

PLACER MINING CLAIM

MAMMOTH MINING DISTRICT, PINAL COUNTY, ARIZONA LOCATED IN THE  $NW_4^1$  &  $SW_4^1$ , OF SECTION 18, TOWNSHIP 9 SOUTH, RANGE 18 EAST OF THE GILA AND SALT RIVER MERIDIAN, ARIZONA



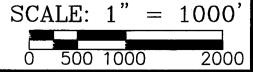


#### \*\*\* LEGEND \*\*\*

- LOCATION MONUMENT 1.5"X1.5" POST WITH PLASTIC BOTTLE ATTACHED CONTAINING THE LOCATION NOTICE
- - 1.5"X1.5" WOOD POST
- → − 1939 GLO BRASS CAP SW CORNER SECTION 18

CLAIM ACREAGE = 19.78+/- ACRES

LOCATOR
PHOENIX CEMENT COMPANY
P.O. BOX 428
CLARKDALE, ARIZONA 86324



## **Notice of Mining Location - Placer Claim**

Notice is hereby given that the **WHITE CLIFFS 55** placer mining claim has been located by Phoenix Cement Company, a Division of the Salt River Pima Maricopa Indian Community, a Federally-recognized Indian Tribe, doing business as Salt River Materials Group whose current mailing address is: P.O. Box 428, Clarkdale, AZ 86324.

The claim is located in the Mammoth Mining District, Pinal County, Arizona, and lies within the northwest quarter and southwest quarter of Section 18, Township 9 South, Range 18 East of the Gila and Salt River Meridian. The course of the claim is North to South.

The claim is marked by five substantial posts; one post at the location monument and one post at each corner. All monuments are appropriately labeled  $1\,\%$ " x  $1\,\%$ " wood posts extending 4 feet above the ground. The location monument is set inside the northeast corner of the claim, approximately 3.5 feet west of the East line and 3.5 feet south of the North line of the claim.

The claim is 1,320 feet or less in the North South direction and 660 feet or less in the East West direction and more particularly described as follows:

Commencing at a 1939 GLO brass cap at the southwest corner of said section 18, thence N88°59'39"E a distance of 1,826.38 feet along the south line of section 18 thence N00°00'00"W a distance of 3,918.69 feet to a post, the location monument, thence N45°00'00"E a distance of 5.00 feet to a post at the northeast corner of the claim and THE POINT OF BEGINNING; thence S88°32'44"W a distance of 660.00 feet to a post; thence S02°11'37"E a distance of 1,306.69 feet to a post; thence N88°44'10"E a distance of 660.00 feet to a post; thence N02°11'32"W a distance of 1,308.88 feet to THE POINT OF BEGINNING. Said claim has an area of 19.81 Acres+/more or less.

The undersigned agent claims the ground as described above and set forth on the attached map of White Cliffs 55 in Section 18, Township 9 South, Range 18 East of the Gila and Salt River Meridian.

Located and posted on the ground this 24th day of May, 2017

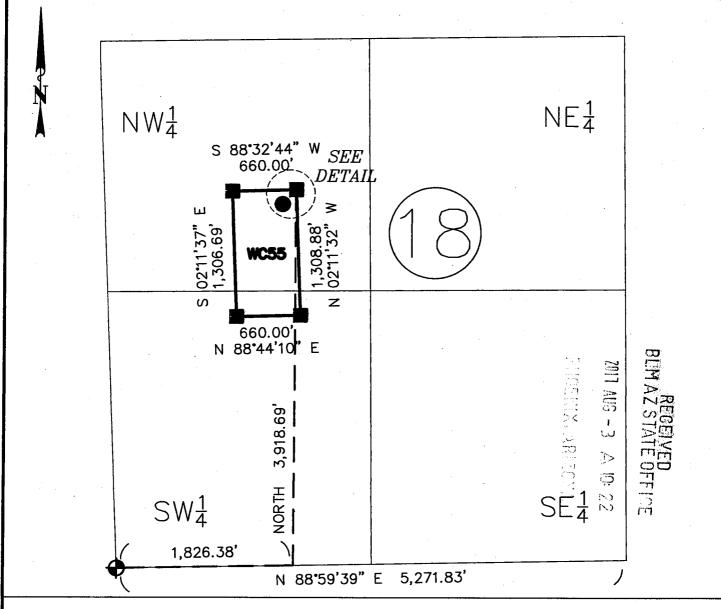
Locator
Phoenix Cement Company (Owner)

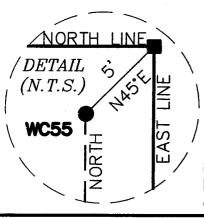
Martin T. Etcheverry, RLS (Agent)

RECEIVED LM AZ STATE OFFIC

PLACER MINING CLAIM

MAMMOTH MINING DISTRICT, PINAL COUNTY, ARIZONA
LOCATED IN THE NW4, OF SECTION 18, TOWNSHIP 9 SOUTH, RANGE 18
EAST OF THE GILA AND SALT RIVER MERIDIAN, ARIZONA





#### \*\*\* *LEGEND* \*\*\*

- LOCATION MONUMENT 1.5"X1.5" POST WITH PLASTIC BOTTLE ATTACHED CONTAINING THE LOCATION NOTICE
- - 1.5"X1.5" WOOD POST
- → 1939 GLO BRASS CAP SW CORNER SECTION 18

CLAIM ACREAGE = 19.81+/- ACRES

LOCATOR
PHOENIX CEMENT COMPANY
P.O. BOX 428
CLARKDALE, ARIZONA 86324

When recorded, Mail to: Robert Prouty Phoenix Cement Company P.O. Box 428 Clarkdale, AZ 86324

# **Notice of Mining Location - Placer Claim**

Notice is hereby given that the **WHITE CLIFFS 56** placer mining claim has been located by Phoenix Cement Company, a Division of the Salt River Pima Maricopa Indian Community, a Federally-recognized Indian Tribe, doing business as Salt River Materials Group whose current mailing address is: P.O. Box 428, Clarkdale, AZ 86324.

The claim is located in the Mammoth Mining District, Pinal County, Arizona, and lies within the northwest quarter and northeast quarter of Section 18, Township 9 South, Range 18 East of the Gila and Salt River Meridian. The course of the claim is North to South.

The claim is marked by five substantial posts; one post at the location monument and one post at each corner. All monuments are appropriately labeled  $1\,\%$ " x  $1\,\%$ " wood posts extending 4 feet above the ground. The location monument is set inside the northwest corner of the claim, approximately 3.5 feet east of the West line and 3.5 feet south of the North line of the claim.

The claim is 1,320 feet or less in the North South direction and 660 feet or less in the East West direction and more particularly described as follows:

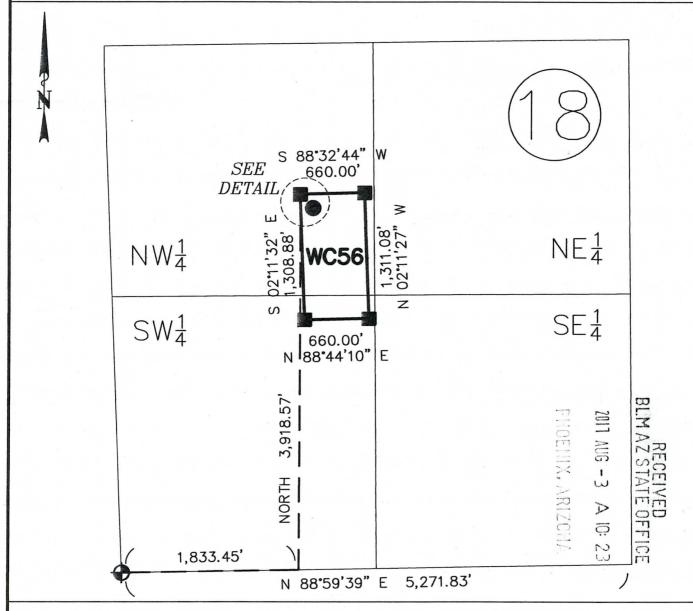
Commencing at a 1939 GLO brass cap at the southwest corner of said section 18, thence N88°59'39"E a distance of 1,833.45 feet along the south line of section 18 thence N00°00'00"W a distance of 3,918.57 feet to a post, the location monument, thence N45°00'00"W a distance of 5.00 feet to a post at the northwest corner of the claim and THE POINT OF BEGINNING; thence S02°11'32"E a distance of 1,308.88 feet to a post; thence N88°44'10"E a distance of 660.00 feet to a post; thence N02°11'27"W a distance of 1,311.08 feet to a post; thence S88°32'44"W a distance of 660.00 feet to THE POINT OF BEGINNING. Said claim has an area of 19.85 Acres+/- more or less.

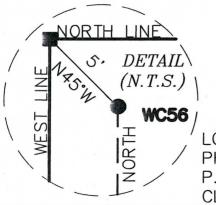
The undersigned agent claims the ground as described above and set forth on the attached map of White Cliffs 56 in Section 18, Township 9 South, Range 18 East of the Gila and Salt River Meridian.

Located and posted on the ground this 245 day of May, 2017	LM AZ S
Locator Phoenix Cement Company (Owner)  Martin T. Etcheverry, RLS (Agent)	EIVED TATE OFFICI

PLACER MINING CLAIM

MAMMOTH MINING DISTRICT, PINAL COUNTY, ARIZONA LOCATED IN THE  $NW_4^1$  &  $SW_4^1$ , OF SECTION 18, TOWNSHIP 9 SOUTH, RANGE 18 EAST OF THE GILA AND SALT RIVER MERIDIAN, ARIZONA



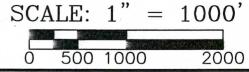


#### \*\*\* LEGEND \*\*\*

- LOCATION MONUMENT 1.5"X1.5" POST WITH PLASTIC BOTTLE ATTACHED CONTAINING THE LOCATION NOTICE
- 1.5"X1.5" WOOD POST
- → 1939 GLO BRASS CAP SW CORNER SECTION 18

CLAIM ACREAGE = 19.85+/- ACRES

LOCATOR
PHOENIX CEMENT COMPANY
P.O. BOX 428
CLARKDALE, ARIZONA 86324



# **Notice of Mining Location - Placer Claim**

Notice is hereby given that the **WHITE CLIFFS 57** placer mining claim has been located by Phoenix Cement Company, a Division of the Salt River Pima Maricopa Indian Community, a Federally-recognized Indian Tribe, doing business as Salt River Materials Group whose current mailing address is: P.O. Box 428, Clarkdale, AZ 86324.

The claim is located in the Mammoth Mining District, Pinal County, Arizona, and lies within the northwest quarter, northeast quarter, southwest quarter and southeast quarter of Section 18, Township 9 South, Range 18 East of the Gila and Salt River Meridian. The course of the claim is North to South.

The claim is marked by five substantial posts; one post at the location monument and one post at each corner. All monuments are appropriately labeled 1 %" x 1 %" wood posts extending 4 feet above the ground. The location monument is set inside the northeast corner of the claim, approximately 3.5 feet west of the East line and 3.5 feet south of the North line of the claim.

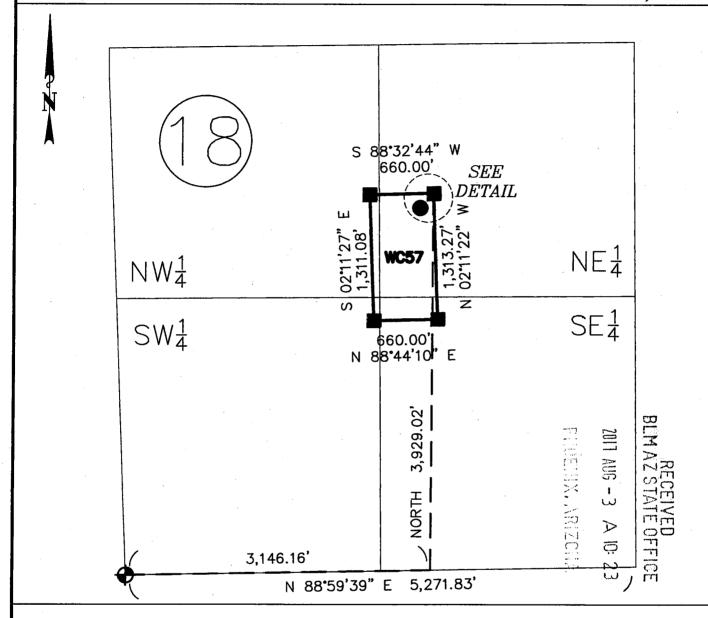
The claim is 1,320 feet or less in the North South direction and 660 feet or less in the East West direction and more particularly described as follows:

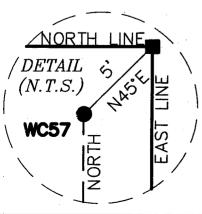
Commencing at a 1939 GLO brass cap at the southwest corner of said section 18, thence N88°59'39"E a distance of 3,146.16 feet along the south line of section 18 thence N00°00'00"W a distance of 3,929.02 feet to a post, the location monument, thence N45°00'00"E a distance of 5.00 feet to a post at the northeast corner of the claim and THE POINT OF BEGINNING; thence S88°32'44"W a distance of 660.00 feet to a post; thence S02°11'27"E a distance of 1,311.08 feet to a post; thence N88°44'10"E a distance of 660.00 feet to a post; thence N02°11'22"W a distance of 1,313.27 feet to THE POINT OF BEGINNING. Said claim has an area of 19.88 Acres+/more or less.

The undersigned agent claims the ground a map of White Cliffs 57 in Section 18, Towns Meridian.	as described above and set forth o ship 9 South, Range 18 East of the	n the Gila	attach and Salt	ed t River
Weilulan.				NZ
	1	><		SO
Located and posted on the ground this $2^{l}$	day of May, 2017	4	w	<b>国</b>
		20	D	mm
Locator	mit I was	1		20
Locator	Mahn le tillen	-	Ö	
Phoenix Cement Company (Owner)	Martin T. Etcheverry, RLS (Agent)	, 500	5	E

PLACER MINING CLAIM

MAMMOTH MINING DISTRICT, PINAL COUNTY, ARIZONA
LOCATED IN THE NW1, NE1, SW1, AND SE1, OF SECTION 18, TOWNSHIP 9
SOUTH, RANGE 18 EAST OF THE GILA AND SALT RIVER MERIDIAN, ARIZONA





\*\*\* *LEGEND* \*\*\*

 LOCATION MONUMENT 1.5"X1.5" POST WITH PLASTIC BOTTLE ATTACHED CONTAINING THE LOCATION NOTICE

- - 1.5"X1.5" WOOD POST
- → − 1939 GLO BRASS CAP SW CORNER SECTION 18

CLAIM ACREAGE = 19.88+/- ACRES

LOCATOR
PHOENIX CEMENT COMPANY
P.O. BOX 428
CLARKDALE, ARIZONA 86324

#### **Notice of Mining Location - Placer Claim**

Notice is hereby given that the **WHITE CLIFFS 58** placer mining claim has been located by Phoenix Cement Company, a Division of the Salt River Pima Maricopa Indian Community, a Federally-recognized Indian Tribe, doing business as Salt River Materials Group whose current mailing address is: P.O. Box 428, Clarkdale, AZ 86324.

The claim is located in the Mammoth Mining District, Pinal County, Arizona, and lies within the northeast quarter and southeast quarter of Section 18, Township 9 South, Range 18 East of the Gila and Salt River Meridian. The course of the claim is North to South.

The claim is marked by five substantial posts; one post at the location monument and one post at each corner. All monuments are appropriately labeled  $1 \frac{1}{2}$ " x  $1 \frac{1}{2}$ " wood posts extending 4 feet above the ground. The location monument is set inside the northwest corner of the claim, approximately 3.5 feet east of the West line and 3.5 feet south of the North line of the claim.

The claim is 1,320 feet or less in the North South direction and 660 feet or less in the East West direction and more particularly described as follows:

Commencing at a 1939 GLO brass cap at the southwest corner of said section 18, thence N88°59'39"E a distance of 3,153.23 feet along the south line of section 18 thence N00°00'00"W a distance of 3,928.90 feet to a post, the location monument, thence N45°00'00"W a distance of 5.00 feet to a post at the northwest corner of the claim and THE POINT OF BEGINNING; thence S02°11'22"E a distance of 1,313.27 feet to a post; thence N88°44'10"E a distance of 660.00 feet to a post; thence N02°11'17"W a distance of 1,315.46 feet to a post; thence S88°32'44"W a distance of 660.00 feet to THE POINT OF BEGINNING. Said claim has an area of 19.91 Acres+/- more or less.

The undersigned agent claims the ground as described above and set forth on the attached map of White Cliffs 58 in Section 18, Township 9 South, Range 18 East of the Gila and Salt River Meridian.

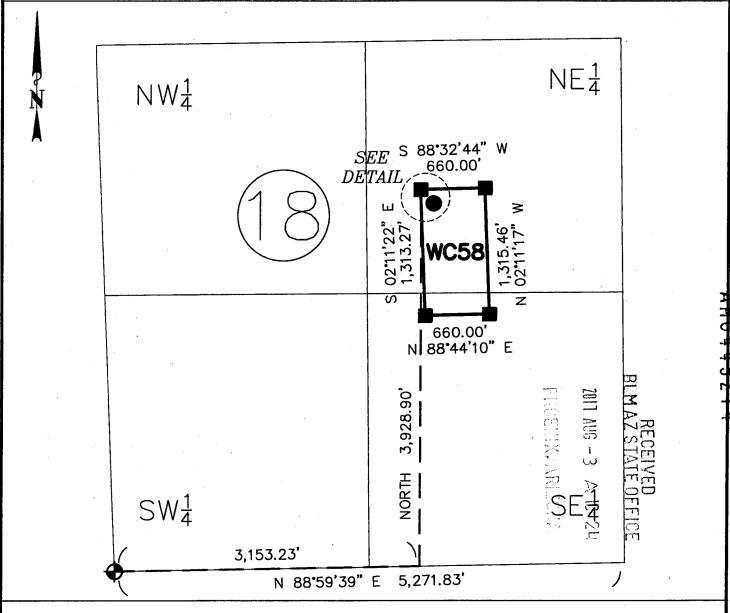
Located and posted on the ground this 24 b day of May, 2017

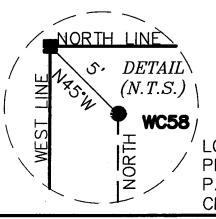
Locator Phoenix Cement Company (Owner)

Martin T. Etcheverry, RLS (Agent)

PLACER MINING CLAIM

MAMMOTH MINING DISTRICT, PINAL COUNTY, ARIZONA LOCATED IN THE NE $^1_4$  & SE $^1_4$ , OF SECTION 18, TOWNSHIP 9 SOUTH, RANGE 18 EAST OF THE GILA AND SALT RIVER MERIDIAN, ARIZONA





#### \*\*\* LEGEND \*\*\*

- LOCATION MONUMENT 1.5"X1.5" POST WITH PLASTIC BOTTLE ATTACHED CONTAINING THE LOCATION NOTICE
- 1.5"X1.5" WOOD POST
- → 1939 GLO BRASS CAP SW CORNER SECTION 18

CLAIM ACREAGE = 19.91+/- ACRES

LOCATOR
PHOENIX CEMENT COMPANY
P.O. BOX 428
CLARKDALE, ARIZONA 86324

## **Notice of Mining Location - Placer Claim**

Notice is hereby given that the **WHITE CLIFFS 59** placer mining claim has been located by Phoenix Cement Company, a Division of the Salt River Pima Maricopa Indian Community, a Federally-recognized Indian Tribe, doing business as Salt River Materials Group whose current mailing address is: P.O. Box 428, Clarkdale, AZ 86324.

The claim is located in the Mammoth Mining District, Pinal County, Arizona, and lies within the northeast quarter and southeast quarter of Section 18, Township 9 South, Range 18 East of the Gila and Salt River Meridian. The course of the claim is North to South.

The claim is marked by five substantial posts; one post at the location monument and one post at each corner. All monuments are appropriately labeled  $1\,\%$ " x  $1\,\%$ " wood posts extending 4 feet above the ground. The location monument is set inside the northeast corner of the claim, approximately 3.5 feet west of the East line and 3.5 feet south of the North line of the claim.

The claim is 1,320 feet or less in the North South direction and 660 feet or less in the East West direction and more particularly described as follows:

Commencing at a 1939 GLO brass cap at the southwest corner of said section 18, thence N88°59'39"E a distance of 4,465.94 feet along the south line of section 18 thence N00°00'00"W a distance of 3,939.36 feet to a post, the location monument, thence N45°00'00"E a distance of 5.00 feet to a post at the northeast corner of the claim and THE POINT OF BEGINNING; thence S88°32'44"W a distance of 660.00 feet to a post; thence S02°11'17"E a distance of 1,315.46 feet to a post; thence N88°44'39"E a distance of 660.00 feet to a post; thence N02°11'11"W a distance of 1,317.75 feet to THE POINT OF BEGINNING. Said claim has an area of 19.95 Acres+/more or less.

The undersigned agent claims the ground as described above and set forth on the attached map of White Cliffs 59 in Section 18, Township 9 South, Range 18 East of the Gila and Salt River Meridian.

Located and posted on the ground this 24th day of May, 2017

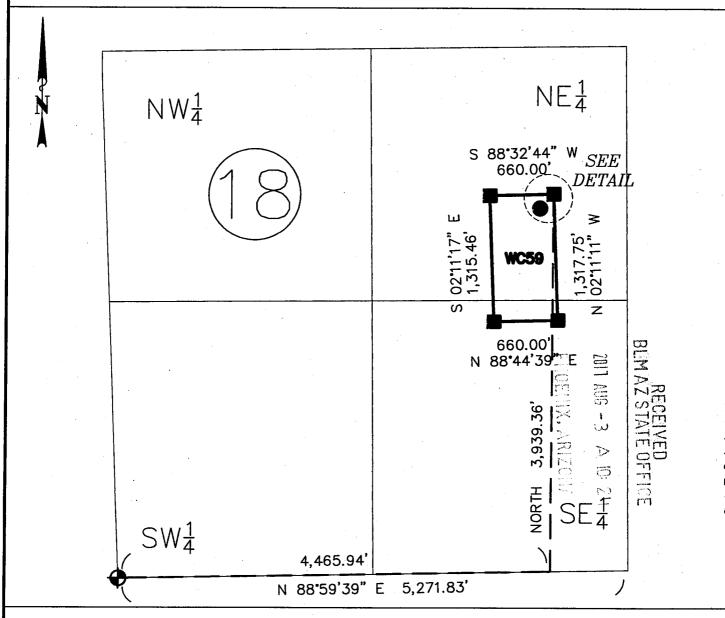
Locator
Phoenix Cement Company (Owner)

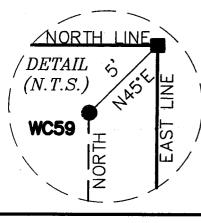
Martin T. Etcheverry, RLS (Agent)

PLACER MINING CLAIM

MAMMOTH MINING DISTRICT, PINAL COUNTY, ARIZONA

LOCATED IN THE NE<sup>1</sup><sub>4</sub> & SE<sup>1</sup><sub>4</sub>, OF SECTION 18, TOWNSHIP 9 SOUTH, RANGE
18 EAST OF THE GILA AND SALT RIVER MERIDIAN, ARIZONA





#### \*\*\* LEGEND \*\*\*

- LOCATION MONUMENT 1.5"X1.5" POST WITH PLASTIC BOTTLE ATTACHED CONTAINING THE LOCATION NOTICE
- - 1.5"X1.5" WOOD POST
- 1939 GLO BRASS CAP SW CORNER SECTION 18

CLAIM ACREAGE = 19.95+/- ACRES

LOCATOR
PHOENIX CEMENT COMPANY
P.O. BOX 428
CLARKDALE, ARIZONA 86324

#### **Notice of Mining Location - Placer Claim**

Notice is hereby given that the **WHITE CLIFFS 60** placer mining claim has been located by Phoenix Cement Company, a Division of the Salt River Pima Maricopa Indian Community, a Federally-recognized Indian Tribe, doing business as Salt River Materials Group whose current mailing address is: P.O. Box 428, Clarkdale, AZ 86324.

The claim is located in the Mammoth Mining District, Pinal County, Arizona, and lies within the northeast quarter and southeast quarter of Section 18, Township 9 South, Range 18 East of the Gila and Salt River Meridian. The course of the claim is North to South.

The claim is marked by five substantial posts; one post at the location monument and one post at each corner. All monuments are appropriately labeled 1 %" x 1 %" wood posts extending 4 feet above the ground. The location monument is set inside the northwest corner of the claim, approximately 3.5 feet east of the West line and 3.5 feet south of the North line of the claim.

The claim is 1,320 feet or less in the North South direction and 660 feet or less in the East West direction and more particularly described as follows:

Commencing at a 1939 GLO brass cap at the southwest corner of said section 18, thence N88°59'39"E a distance of 4,473.01 feet along the south line of section 18 thence N00°00'00"W a distance of 3,939.23 feet to a post, the location monument, thence N45°00'00"W a distance of 5.00 feet to a post at the northwest corner of the claim and THE POINT OF BEGINNING; thence S02°11'11"E a distance of 1,317.75 feet to a post; thence N88°43'41"E a distance of 660.00 feet to a post; thence N02°11'07"W a distance of 1,319.85 feet to a post; thence S88°32'44"W a distance of 660.00 feet to THE POINT OF BEGINNING. Said claim has an area of 19.98 Acres+/- more or less.

The undersigned agent claims the ground as described above and set forth on the attached map of White Cliffs 60 in Section 18, Township 9 South, Range 18 East of the Gila and Salt River Meridian.

Located and posted on the ground this 24th day of May, 2017

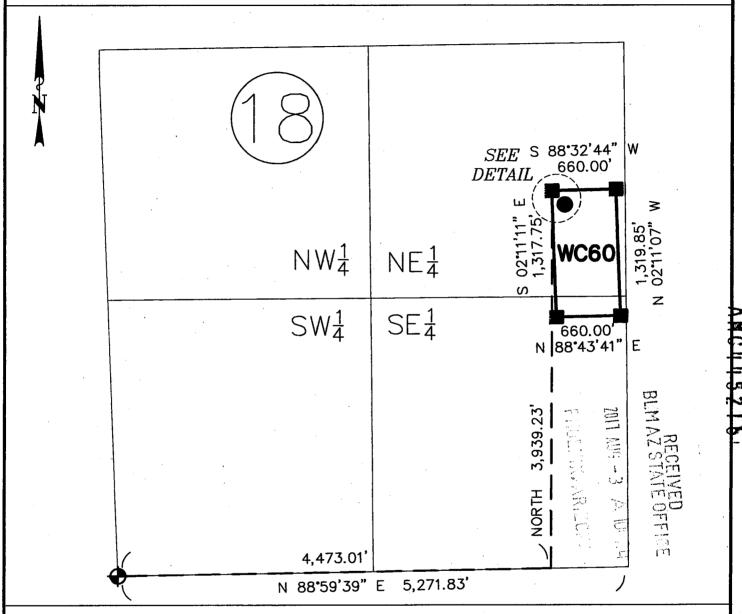
Locator Mulan 7. That

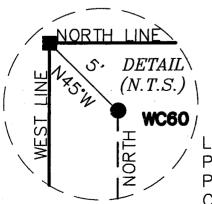
Phoenix Cement Company (Owner)

Martin T. Etcheverry, RLS (Agent)

PLACER MINING CLAIM

MAMMOTH MINING DISTRICT, PINAL COUNTY, ARIZONA
LOCATED IN THE NE<sup>1</sup>/<sub>4</sub> & SE<sup>1</sup>/<sub>4</sub>, OF SECTION 18, TOWNSHIP 9 SOUTH, RANGE
18 EAST OF THE GILA AND SALT RIVER MERIDIAN, ARIZONA





#### \*\*\* LEGEND \*\*\*

- LOCATION MONUMENT 1.5"X1.5" POST WITH PLASTIC BOTTLE ATTACHED CONTAINING THE LOCATION NOTICE
- - 1.5"X1.5" WOOD POST
- → − 1939 GLO BRASS CAP SW CORNER SECTION 18

CLAIM ACREAGE = 19.98+/- ACRES

LOCATOR
PHOENIX CEMENT COMPANY
P.O. BOX 428
CLARKDALE, ARIZONA 86324





DATE/TIME:

04/17/2019 1700

FEE:

2

PAGES: FEE NUMBER:

2019-028759

\$9.00

#### **Amended Notice of Mining Location – Placer Claim**

Notice is hereby given that the WHITE CLIFFS 61 placer mining claim has been located by Phoenix Cement Company, a Division of the Salt River Pima Maricopa Indian Community, a Federallyrecognized Indian Tribe, doing business as Salt River Materials Group, whose current mailing address is: P.O. Box 428, Clarkdale, AZ 86324.

The claim is located in the Mammoth Mining District, Pinal County, Arizona, and lies within a portion of Lot 3 of Section 18, Township 9 South, Range 18 East of the Gila and Salt River Meridian. The course of the claim is South to North.

The claim is marked by six substantial posts; one post at the location monument and one post at each corner and one angle point. All monuments are appropriately labeled 1 ½" x 1 ½" wood posts extending 4 feet above the ground. The location monument is set inside the southeast corner of the claim, approximately 3.5 feet west of the East line and 3.5 feet north of the South line of the claim.

The claim is described as follows:

Commencing at a 1939 GLO brass cap at the southwest corner of said section 18; thence N88°59'39"E a distance of 616.20 feet along the south line of section 18; thence N00°00'00"W a distance of 1,549.79 feet to a post, the location monument; thence S45°00'00"E a distance of 5.00 feet to a post at the southeast corner of the claim and THE POINT OF BEGINNING; thence S89°26'08"W a distance of 678.51 feet to a post; thence N02°10'23"W a distance of 1,060.10 feet to a brass cap; thence N00°40'05"W a distance of 279.92 feet to a brass cap; thence N89°39'21"E a distance of 688.94 feet to a post; thence S01°24'52"E a distance of 1,337.09 feet to THE POINT OF BEGINNING. Said claim has an area of 20.85 acres, half of the area according to the official plat(s) of the survey(s) of the said land(s), on file with the BLM.

This amended location is made for the purpose of correcting any defects which may exist in the original location or record thereof, hereby waiving no rights acquired under and by virtue of said original location. The original location notice is recorded in the Official Records of Pinal County Arizona, and filed with the Bureau of Land Management Arizona State Office as follows:

Claim Name White Cliffs 61 Date 5/24/2017 Pinal County Fee # 2017-057781

BLM AMC# AMC 445217

The undersigned agent claims the ground as described above and set forth on the attached map of White Cliffs 61 in Section 18, Township 9 South, Range 18 East of the Gila and Salt River Meridian.

Located and posted on the ground this 22 nd

day of March, 2019.

PHOENIX, ARIZONA

Locator

Phoenix Cement Company (Owner)

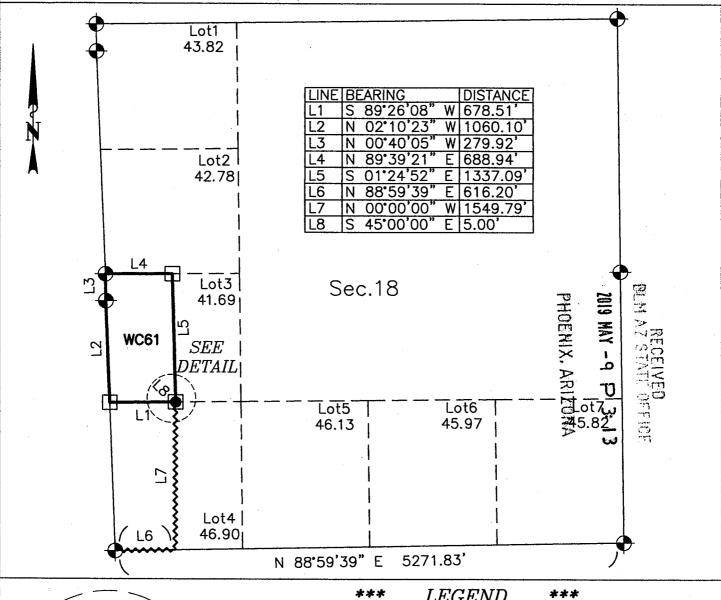
Martin T. Etcheverry, RLS (Agent) 6- AVW 6107

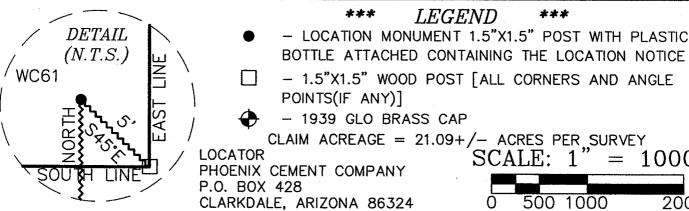
BUM AZ STATE OFFICE RECEIVED

AMENDED PLACER MINING CLAIM MAMMOTH MINING DISTRICT, PINAL COUNTY, ARIZONA LOCATED IN A PORTION OF LOT 3, SECTION 18, TOWNSHIP 9 SOUTH, RANGE 18 EAST OF THE GILA AND SALT RIVER MERIDIAN, ARIZONA

Original Claim Information:

Claim Name Date Pinal County Fee # BLM AMC # White Cliffs 61 5/24/2017 2017-057781 AMC 445217





1000'

2000

#### **Notice of Mining Location - Placer Claim**

Notice is hereby given that the **WHITE CLIFFS 61** placer mining claim has been located by Phoenix Cement Company, a Division of the Salt River Pima Maricopa Indian Community, a Federally-recognized Indian Tribe, doing business as Salt River Materials Group whose current mailing address is: P.O. Box 428, Clarkdale, AZ 86324.

The claim is located in the Mammoth Mining District, Pinal County, Arizona, and lies within the southwest quarter of Section 18, Township 9 South, Range 18 East of the Gila and Salt River Meridian. The course of the claim is North to South.

The claim is marked by five substantial posts; one post at the location monument and one post at each corner. All monuments are appropriately labeled  $1 \frac{1}{2}$ " x  $1 \frac{1}{2}$ " wood posts extending 4 feet above the ground. The location monument is set inside the southeast corner of the claim, approximately 3.5 feet west of the East line and 3.5 feet north of the South line of the claim.

The claim is 1,320 feet or less in the North South direction and 660 feet or less in the East West direction and more particularly described as follows:

Commencing at a 1939 GLO brass cap at the southwest corner of said section 18, thence N88°59'39"E a distance of 606.52 feet along the south line of section 18 thence N00°00'00"E a distance of 1,307.38 feet to a post, the location monument, thence S45°00'00"E a distance of 5.00 feet to a post at the southeast corner of the claim and THE POINT OF BEGINNING; thence N02°11'43"W a distance of 1,303.71 feet to a post; thence S88°44'10"W a distance of 660.00 feet to a post; thence S02°11'47"E a distance of 1,302.30 feet to a post; thence N88°51'30"E a distance of 660.00 feet to THE POINT OF BEGINNING. Said claim has an area of 19.74 Acres+/more or less.

The undersigned agent claims the ground as described above and set forth on the attached map of White Cliffs 61 in Section 18, Township 9 South, Range 18 East of the Gila and Salt River Meridian.

Located and posted on the ground this  $24^{\pm}$  day of May, 2017

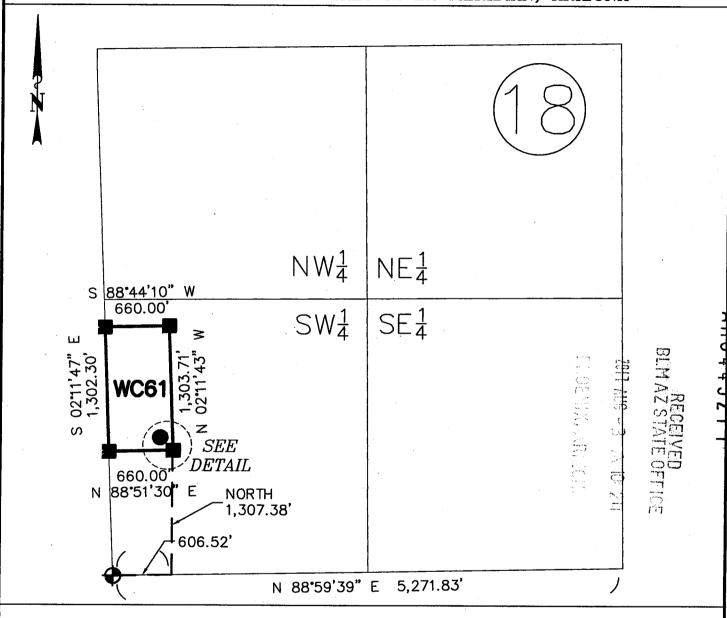
Locator

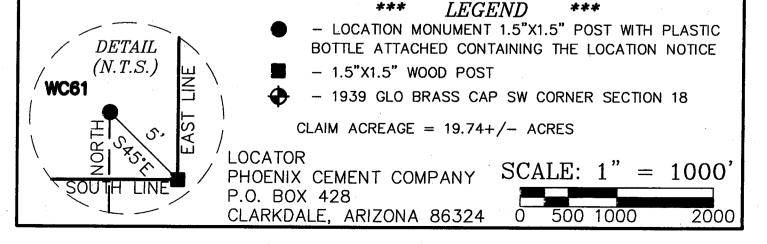
Phoenix Cement Company (Owner)

Martin T. Etcheverry, RLS (Agent)

PLACER MINING CLAIM

MAMMOTH MINING DISTRICT, PINAL COUNTY, ARIZONA
LOCATED IN THE SW4, OF SECTION 18, TOWNSHIP 9 SOUTH, RANGE 18
EAST OF THE GILA AND SALT RIVER MERIDIAN, ARIZONA





### **Notice of Mining Location - Placer Claim**

Notice is hereby given that the **WHITE CLIFFS 62** placer mining claim has been located by Phoenix Cement Company, a Division of the Salt River Pima Maricopa Indian Community, a Federally-recognized Indian Tribe, doing business as Salt River Materials Group whose current mailing address is: P.O. Box 428, Clarkdale, AZ 86324.

The claim is located in the Mammoth Mining District, Pinal County, Arizona, and lies within the southwest quarter of Section 18, Township 9 South, Range 18 East of the Gila and Salt River / Meridian. The course of the claim is North to South.

The claim is marked by five substantial posts; one post at the location monument and one post at each corner. All monuments are appropriately labeled 1 %" x 1 %" wood posts extending 4 feet above the ground. The location monument is set inside the southwest corner of the claim, approximately 3.5 feet east of the West line and 3.5 feet north of the South line of the claim.

The claim is 1,320 feet or less in the North South direction and 660 feet or less in the East West direction and more particularly described as follows:

Commencing at a 1939 GLO brass cap at the southwest corner of said section 18, thence N88°59'39"E a distance of 613.59 feet along the south line of section 18 thence N00°00'00"W a distance of 1,307.26 feet to a post, the location monument, thence S45°00'00"W a distance of 5.00 feet to a post at the southwest corner of the claim and THE POINT OF BEGINNING; thence N88°52'08"E a distance of 660.00 feet to a post; thence N02°11'39"W a distance of 1,305.24 feet to a post; thence S88°44'10"W a distance of 660.00 feet to a post; thence S02°11'43"E a distance of 1,303.71 feet to THE POINT OF BEGINNING. Said claim has an area of 19.76 Acres+/more or less.

The undersigned agent claims the ground as described above and set forth on the attached map of White Cliffs 62 in Section 18, Township 9 South, Range 18 East of the Gila and Salt River Meridian.

Located and posted on the ground this 24th day of May, 2017

Locator

Phoenix Cement Company (Owner)

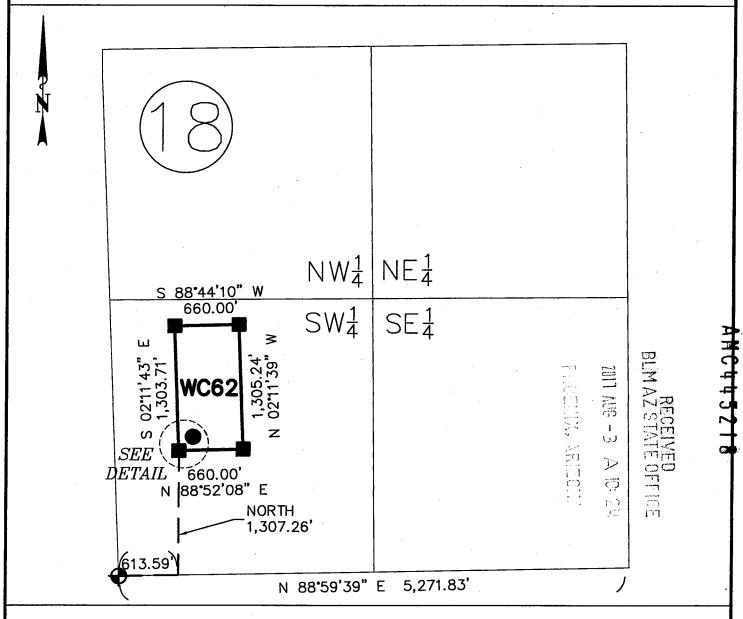
Martin T. Etcheverry, RLS (Agent)

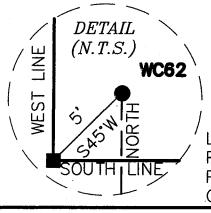
PLACER MINING CLAIM

MAMMOTH MINING DISTRICT, PINAL COUNTY, ARIZONA

LOCATED IN THE SW<sup>1</sup><sub>4</sub>, OF SECTION 18, TOWNSHIP 9 SOUTH, RANGE 18

EAST OF THE GILA AND SALT RIVER MERIDIAN, ARIZONA





#### 

- LOCATION MONUMENT 1.5"X1.5" POST WITH PLASTIC BOTTLE ATTACHED CONTAINING THE LOCATION NOTICE
- 1.5"X1.5" WOOD POST
- 1939 GLO BRASS CAP SW CORNER SECTION 18

CLAIM ACREAGE = 19.76+/- ACRES

LOCATOR
PHOENIX CEMENT COMPANY
P.O. BOX 428
CLARKDALE, ARIZONA 86324

## **Notice of Mining Location - Placer Claim**

Notice is hereby given that the **WHITE CLIFFS 63** placer mining claim has been located by Phoenix Cement Company, a Division of the Salt River Pima Maricopa Indian Community, a Federally-recognized Indian Tribe, doing business as Salt River Materials Group whose current mailing address is: P.O. Box 428, Clarkdale, AZ 86324.

The claim is located in the Mammoth Mining District, Pinal County, Arizona, and lies within the southwest quarter of Section 18, Township 9 South, Range 18 East of the Gila and Salt River / Meridian. The course of the claim is North to South.

The claim is marked by five substantial posts; one post at the location monument and one post at each corner. All monuments are appropriately labeled  $1\,\%$ " x  $1\,\%$ " wood posts extending 4 feet above the ground. The location monument is set inside the southeast corner of the claim, approximately 3.5 feet west of the East line and 3.5 feet north of the South line of the claim.

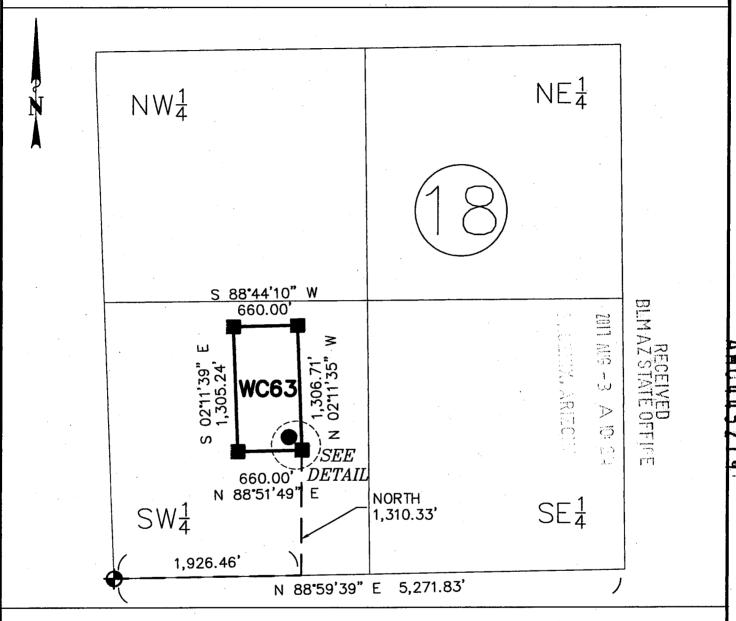
The claim is 1,320 feet or less in the North South direction and 660 feet or less in the East West direction and more particularly described as follows:

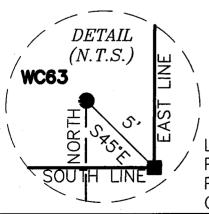
Commencing at a 1939 GLO brass cap at the southwest corner of said section 18, thence N88°59'39"E a distance of 1,926.46 feet along the south line of section 18 thence N00°00'00"E a distance of 1,310.33 feet to a post, the location monument, thence S45°00'00"E a distance of 5.00 feet to a post at the southeast corner of the claim and THE POINT OF BEGINNING; thence N02°11'35"W a distance of 1,306.71 feet to a post; thence S88°44'10"W a distance of 660.00 feet to a post; thence S02°11'39"E a distance of 1,305.24 feet to a post; thence N88°51'49"E a distance of 660.00 feet to THE POINT OF BEGINNING. Said claim has an area of 19.78 Acres+/more or less.

The undersigned agent claims the ground as described above and set forth on the attached map of White Cliffs 63 in Section 18, Township 9 South, Range 18 East of the Gila and Salt River Meridian.

	Acres d	-	
Located and posted on the ground this 24th day of May, 2017		65	\$2.5 \$2.5
Locator Mater to their		w	N.
Phoenix Cement Company (Owner) Martin T. Etcheverry, RLS (Agent)	170	D S	
		15.7	**************************************

PLACER MINING CLAIM MAMMOTH MINING DISTRICT, PINAL COUNTY, ARIZONA LOCATED IN THE SW1, OF SECTION 18, TOWNSHIP 9 SOUTH, RANGE 18 EAST OF THE GILA AND SALT RIVER MERIDIAN, ARIZONA





#### LEGEND

- LOCATION MONUMENT 1.5"X1.5" POST WITH PLASTIC BOTTLE ATTACHED CONTAINING THE LOCATION NOTICE
- 1.5"X1.5" WOOD POST
- 1939 GLO BRASS CAP SW CORNER SECTION 18

CLAIM ACREAGE = 19.78+/- ACRES

LOCATOR PHOENIX CEMENT COMPANY P.O. BOX 428 CLARKDALE, ARIZONA 86324

SCALE: 1" = 1000' 500 1000 2000

## **Notice of Mining Location - Placer Claim**

Notice is hereby given that the **WHITE CLIFFS 64** placer mining claim has been located by Phoenix Cement Company, a Division of the Salt River Pima Maricopa Indian Community, a Federally-recognized Indian Tribe, doing business as Salt River Materials Group whose current mailing address is: P.O. Box 428, Clarkdale, AZ 86324.

The claim is located in the Mammoth Mining District, Pinal County, Arizona, and lies within the southwest quarter of Section 18, Township 9 South, Range 18 East of the Gila and Salt River Meridian. The course of the claim is North to South.

The claim is marked by five substantial posts; one post at the location monument and one post at each corner. All monuments are appropriately labeled  $1\,\%$ " x  $1\,\%$ " wood posts extending 4 feet above the ground. The location monument is set inside the southwest corner of the claim, approximately 3.5 feet east of the West line and 3.5 feet north of the South line of the claim.

The claim is 1,320 feet or less in the North South direction and 660 feet or less in the East West direction and more particularly described as follows:

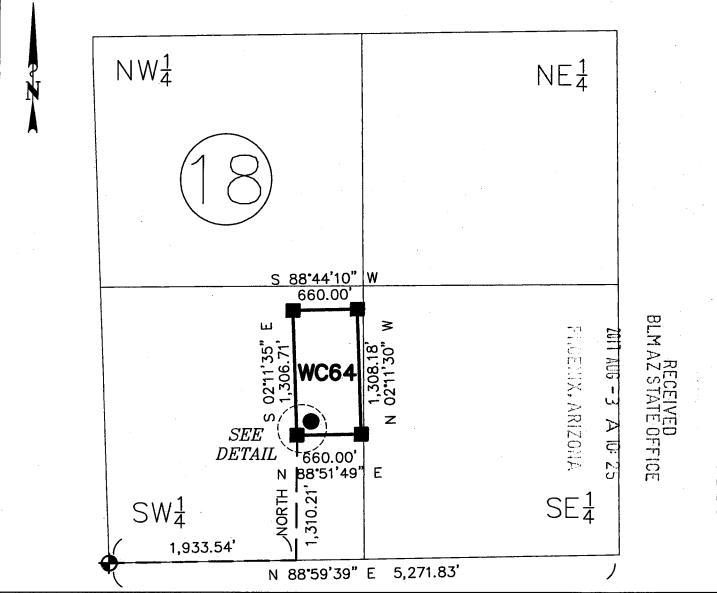
Commencing at a 1939 GLO brass cap at the southwest corner of said section 18, thence N88°59'39"E a distance of 1,933.54 feet along the south line of section 18 thence N00°00'00"W a distance of 1,310.21 feet to a post, the location monument, thence S45°00'00"W a distance of 5.00 feet to a post at the southwest corner of the claim and THE POINT OF BEGINNING; thence N88°51'49"E a distance of 660.00 feet to a post; thence N02°11'30"W a distance of 1,308.18 feet to a post; thence S88°44'10"W a distance of 660.00 feet to a post; thence S02°11'35"E a distance of 1,306.71 feet to THE POINT OF BEGINNING. Said claim has an area of 19.81 Acres+/more or less.

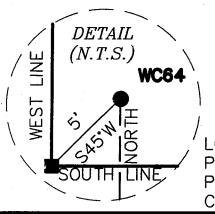
The undersigned agent claims the ground as described above and set forth on the attached map of White Cliffs 64 in Section 18, Township 9 South, Range 18 East of the Gila and Salt River Meridian.

Located and posted on the ground this	<u> 2</u> day of May, 2017	2017 AUG	BLMAZE
Locator Phoenix Cement Company (Owner)	Martin T. Etcheverry, RLS (Agent)	-3 <b>√</b> l0: 2	CEIVED TATE OFFICE

PLACER MINING CLAIM

MAMMOTH MINING DISTRICT, PINAL COUNTY, ARIZONA
LOCATED IN THE SW1, OF SECTION 18, TOWNSHIP 9 SOUTH, RANGE 18
EAST OF THE GILA AND SALT RIVER MERIDIAN, ARIZONA





#### \*\*\* *LEGEND* \*\*\*

- LOCATION MONUMENT 1.5"X1.5" POST WITH PLASTIC BOTTLE ATTACHED CONTAINING THE LOCATION NOTICE
- - 1.5"X1.5" WOOD POST
- → 1939 GLO BRASS CAP SW CORNER SECTION 18

CLAIM ACREAGE = 19.81+/- ACRES

LOCATOR
PHOENIX CEMENT COMPANY
P.O. BOX 428
CLARKDALE, ARIZONA 86324

SCALE: 1" = 1000' 0 500 1000 2000

AMC1115220

W

When recorded, Mail to: Robert Prouty Phoenix Cement Company P.O. Box 428 Clarkdale, AZ 86324

#### **Notice of Mining Location - Placer Claim**

Notice is hereby given that the **WHITE CLIFFS 65** placer mining claim has been located by Phoenix Cement Company, a Division of the Salt River Pima Maricopa Indian Community, a Federally-recognized Indian Tribe, doing business as Salt River Materials Group whose current mailing address is: P.O. Box 428, Clarkdale, AZ 86324.

The claim is located in the Mammoth Mining District, Pinal County, Arizona, and lies within the southwest quarter and southeast quarter of Section 18, Township 9 South, Range 18 East of the Gila and Salt River Meridian. The course of the claim is North to South.

The claim is marked by five substantial posts; one post at the location monument and one post at each corner. All monuments are appropriately labeled 1 %" x 1 %" wood posts extending 4 feet above the ground. The location monument is set inside the southeast corner of the claim, approximately 3.5 feet west of the East line and 3.5 feet north of the South line of the claim.

The claim is 1,320 feet or less in the North South direction and 660 feet or less in the East West direction and more particularly described as follows:

Commencing at a 1939 GLO brass cap at the southwest corner of said section 18, thence N88°59'39"E a distance of 3,246.41 feet along the south line of section 18 thence N00°00'00"E a distance of 1,313.34 feet to a post, the location monument, thence S45°00'00"E a distance of 5.00 feet to a post at the southeast corner of the claim and THE POINT OF BEGINNING; thence N02°11'27"W a distance of 1,309.64 feet to a post; thence S88°44'10"W a distance of 660.00 feet to a post; thence S02°11'30"E a distance of 1,308.18 feet to a post; thence N88°51'49"E a distance of 660.00 feet to THE POINT OF BEGINNING. Said claim has an area of 19.83 Acres+/-more or less.

The undersigned agent claims the ground as described above and set forth on the attached map of White Cliffs 65 in Section 18, Township 9 South, Range 18 East of the Gila and Salt River Meridian.

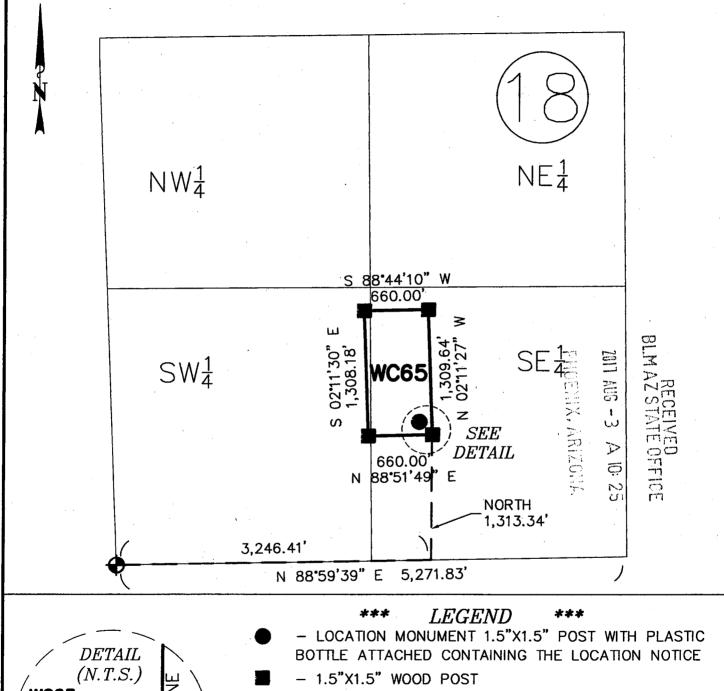
Located and posted on the ground this	24 <sup>th</sup> day of May, 2017	LM AZ
Locator	Mater to things is	STAT
Phoenix Cement Company (Owner)	Martin T. Etcheverry, RLS (Agent)	EOFFIC

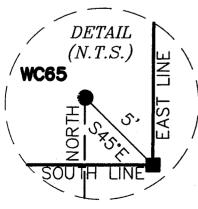
PLACER MINING CLAIM

MAMMOTH MINING DISTRICT, PINAL COUNTY, ARIZONA

LOCATED IN THE SW<sup>1</sup><sub>4</sub> & SE<sup>1</sup><sub>4</sub>, OF SECTION 18, TOWNSHIP 9 SOUTH,

RANGE 18 EAST OF THE GILA AND SALT RIVER MERIDIAN, ARIZONA





→ 1939 GLO BRASS CAP SW CORNER SECTION 18

CLAIM ACREAGE = 19.83+/- ACRES

LOCATOR
PHOENIX CEMENT COMPANY
P.O. BOX 428
CLARKDALE, ARIZONA 86324

#### **Notice of Mining Location - Placer Claim**

Notice is hereby given that the **WHITE CLIFFS 66** placer mining claim has been located by Phoenix Cement Company, a Division of the Salt River Pima Maricopa Indian Community, a Federally-recognized Indian Tribe, doing business as Salt River Materials Group whose current mailing address is: P.O. Box 428, Clarkdale, AZ 86324.

The claim is located in the Mammoth Mining District, Pinal County, Arizona, and lies within the southeast quarter of Section 18, Township 9 South, Range 18 East of the Gila and Salt River Meridian. The course of the claim is North to South.

The claim is marked by five substantial posts; one post at the location monument and one post at each corner. All monuments are appropriately labeled 1%" x 1%" wood posts extending 4 feet above the ground. The location monument is set inside the southwest corner of the claim, approximately 3.5 feet east of the West line and 3.5 feet north of the South line of the claim.

The claim is 1,320 feet or less in the North South direction and 660 feet or less in the East West direction and more particularly described as follows:

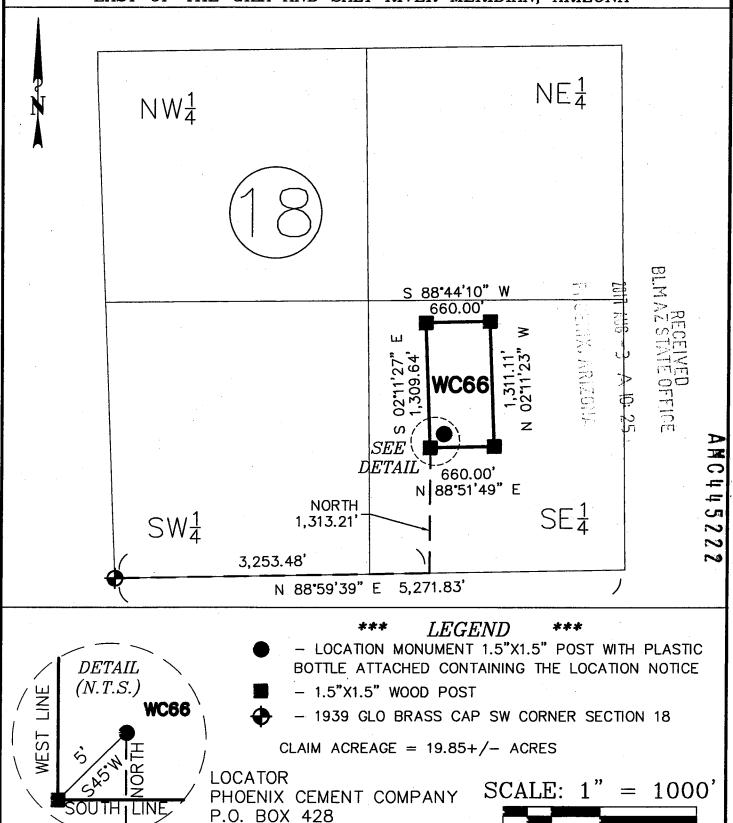
Commencing at a 1939 GLO brass cap at the southwest corner of said section 18, thence N88°59'39"E a distance of 3,253.48 feet along the south line of section 18 thence N00°00'00"W a distance of 1,313.21 feet to a post, the location monument, thence S45°00'00"W a distance of 5.00 feet to a post at the southwest corner of the claim and THE POINT OF BEGINNING; thence N88°51'49"E a distance of 660.00 feet to a post; thence N02°11'23"W a distance of 1,311.11 feet to a post; thence S88°44'10"W a distance of 660.00 feet to a post; thence S02°11'27"E a distance of 1,309.64 feet to THE POINT OF BEGINNING. Said claim has an area of 19.85 Acres+/more or less.

The undersigned agent claims the ground as described above and set forth on the attached map of White Cliffs 66 in Section 18, Township 9 South, Range 18 East of the Gila and Salt River Meridian.

Located and posted on the ground this 24 day of May, 20:	17	2011 AUG	3LM AZ
Locator Phoenix Cement Company (Owner)  Martin T. Etcheverry, RLS	Mung	ω ->	STATE
wartin in Etalieverry, inco	70	ā :	95

PLACER MINING CLAIM

MAMMOTH MINING DISTRICT, PINAL COUNTY, ARIZONA
LOCATED IN THE SE<sup>1</sup><sub>4</sub>, OF SECTION 18, TOWNSHIP 9 SOUTH, RANGE 18
EAST OF THE GILA AND SALT RIVER MERIDIAN, ARIZONA



CLARKDALE, ARIZONA 86324

1000

2000

500

#### **Notice of Mining Location - Placer Claim**

Notice is hereby given that the **WHITE CLIFFS 67** placer mining claim has been located by Phoenix Cement Company, a Division of the Salt River Pima Maricopa Indian Community, a Federally-recognized Indian Tribe, doing business as Salt River Materials Group whose current mailing address is: P.O. Box 428, Clarkdale, AZ 86324.

The claim is located in the Mammoth Mining District, Pinal County, Arizona, and lies within the southeast quarter and southeast quarter of Section 18, Township 9 South, Range 18 East of the Gila and Salt River Meridian. The course of the claim is North to South.

The claim is marked by five substantial posts; one post at the location monument and one post at each corner. All monuments are appropriately labeled  $1 \frac{1}{2}$ " x  $1 \frac{1}{2}$ " wood posts extending 4 feet above the ground. The location monument is set inside the southeast corner of the claim, approximately 3.5 feet west of the East line and 3.5 feet north of the South line of the claim.

The claim is 1,320 feet or less in the North South direction and 660 feet or less in the East West direction and more particularly described as follows:

Commencing at a 1939 GLO brass cap at the southwest corner of said section 18, thence N88°59'39"E a distance of 4,566.35 feet along the south line of section 18 thence N00°00'00"W a distance of 1,316.34 feet to a post, the location monument, thence S45°00'00"E a distance of 5.00 feet to a post at the southeast corner of the claim and THE POINT OF BEGINNING; thence N02°11'19"W a distance of 1,312.58 feet to a post; thence S88°44'10"W a distance of 660.00 feet to a post; thence S02°11'23"E a distance of 1,311.11 feet to a post; thence N88°51'49"E a distance of 660.00 feet to THE POINT OF BEGINNING. Said claim has an area of 19.87 Acres+/-more or less.

The undersigned agent claims the ground as described above and set forth on the attached map of White Cliffs 67 in Section 18, Township 9 South, Range 18 East of the Gila and Salt River Meridian.

Located and posted on the ground this 24% day of May, 2017

Locator

Phoenix Cement Company (Owner)

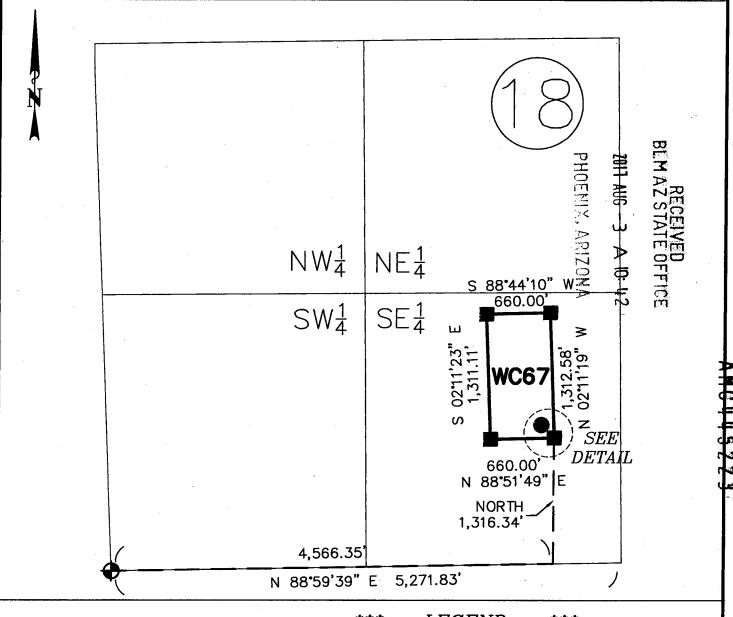
Wheten a throng

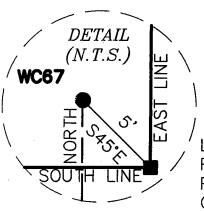
Martin T. Etcheverry, RLS (Agent)

AZ STATE OFF I

PLACER MINING CLAIM

MAMMOTH MINING DISTRICT, PINAL COUNTY, ARIZONA
LOCATED IN THE SE<sup>1</sup><sub>4</sub>, OF SECTION 18, TOWNSHIP 9 SOUTH, RANGE 18
EAST OF THE GILA AND SALT RIVER MERIDIAN, ARIZONA





#### \*\*\* LEGEND

- LOCATION MONUMENT 1.5"X1.5" POST WITH PLASTIC BOTTLE ATTACHED CONTAINING THE LOCATION NOTICE
- - 1.5"X1.5" WOOD POST
- → 1939 GLO BRASS CAP SW CORNER SECTION 18

CLAIM ACREAGE = 19.87+/- ACRES

LOCATOR
PHOENIX CEMENT COMPANY
P.O. BOX 428
CLARKDALE, ARIZONA 86324

B

When recorded, Mail to: Robert Prouty Phoenix Cement Company P.O. Box 428 Clarkdale, AZ 86324

#### **Notice of Mining Location - Placer Claim**

Notice is hereby given that the **WHITE CLIFFS 68** placer mining claim has been located by Phoenix Cement Company, a Division of the Salt River Pima Maricopa Indian Community, a Federally-recognized Indian Tribe, doing business as Salt River Materials Group whose current mailing address is: P.O. Box 428, Clarkdale, AZ 86324.

The claim is located in the Mammoth Mining District, Pinal County, Arizona, and lies within the southeast quarter of Section 18, Township 9 South, Range 18 East of the Gila and Salt River  $\sqrt{}$  Meridian. The course of the claim is North to South.

The claim is marked by five substantial posts; one post at the location monument and one post at each corner. All monuments are appropriately labeled  $1 \frac{1}{2}$ " x  $1 \frac{1}{2}$ " wood posts extending 4 feet above the ground. The location monument is set inside the southwest corner of the claim, approximately 3.5 feet east of the West line and 3.5 feet north of the South line of the claim.

The claim is 1,320 feet or less in the North South direction and 660 feet or less in the East West direction and more particularly described as follows:

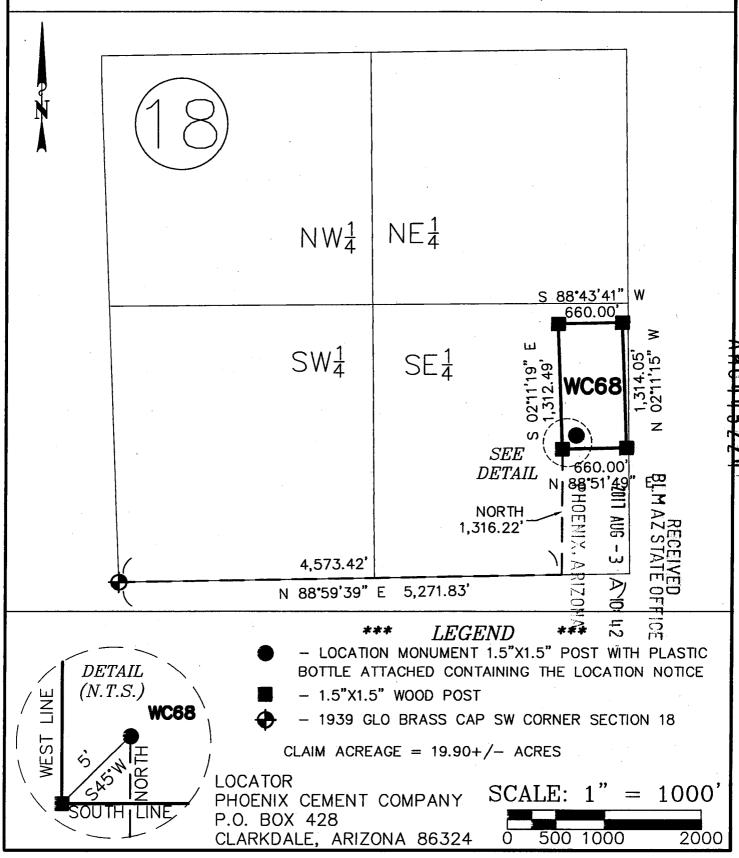
Commencing at a 1939 GLO brass cap at the southwest corner of said section 18, thence N88°59'39"E a distance of 4,573.42 feet along the south line of section 18 thence N00°00'00"W a distance of 1,316.22 feet to a post, the location monument, thence S45°00'00"W a distance of 5.00 feet to a post at the southwest corner of the claim and THE POINT OF BEGINNING; thence N88°51'49"E a distance of 660.00 feet to a post; thence N02°11'15"W a distance of 1,314.05 feet to a post; thence S88°43'41"W a distance of 660.00 feet to a post; thence S02°11'19"E a distance of 1,312.49 feet to THE POINT OF BEGINNING. Said claim has an area of 19.90 Acres+/more or less.

The undersigned agent claims the ground as described above and set forth on the attached map of White Cliffs 68 in Section 18, Township 9 South, Range 18 East of the Gila and Salt River Meridian.

Located and posted on the ground this	刊 day of May, 2017 NUS AUS -	LM AZ ST
Locator Phoenix Cement Company (Owner)	Martin T. Etcheverry, RLS (Agent)	ATE OFFICE

PLACER MINING CLAIM

MAMMOTH MINING DISTRICT, PINAL COUNTY, ARIZONA
LOCATED IN THE SE<sup>1</sup>, OF SECTION 18, TOWNSHIP 9 SOUTH, RANGE 18
EAST OF THE GILA AND SALT RIVER MERIDIAN, ARIZONA



#### **Notice of Mining Location - Placer Claim**

Notice is hereby given that the **WHITE CLIFFS 69** placer mining claim has been located by Phoenix Cement Company, a Division of the Salt River Pima Maricopa Indian Community, a Federally-recognized Indian Tribe, doing business as Salt River Materials Group, whose current mailing address is: P.O. Box 428, Clarkdale, AZ 86324.

The claim is located in the Mammoth Mining District, Pinal County, Arizona, and lies within the southeast quarter of Section 18 and southwest quarter of Section 17, Township 9 South, Range 18 East of the Gila and Salt River Meridian. The course of the claim is North to South.

The claim is marked by five substantial posts; one post at the location monument and one post at each corner. All monuments are appropriately labeled 1 %" x 1 %" wood posts extending 4 feet above the ground. The location monument is set inside the southeast corner of the claim, approximately 3.5 feet west of the East line and 3.5 feet north of the South line of the claim.

The claim is 1,320 feet or less in the North South direction and 660 feet or less in the East West direction and more particularly described as follows:

Commencing at a 1939 GLO brass cap at the west quarter corner of said section 17, thence S00°42'59"E a distance of 1,499.10 feet thence N90°00'00"E a distance of 631.00 feet to a post, the location monument, thence S45°00'00"E a distance of 5.00 feet to a post at the southeast corner of the claim and THE POINT OF BEGINNING; thence N02°11'11"W a distance of 1,315.52 feet to a post; thence S88°44'10"W a distance of 660.00 feet to a post; thence S02°11'15"E a distance of 1,314.05 feet to a post; thence N88°51'49"E a distance of 660.00 feet to THE POINT OF BEGINNING. Said claim has an area of 19.92 Acres+/- more or less.

The undersigned agent claims the ground as described above and set forth on the attached map of White Cliffs 69 in Section 18 and Section17, Township 9 South, Range 18 East of the Gila and Salt River Meridian.

Located and posted on the ground this 24th day of May, 2017

Locator Phoenix Cement Company (Owner)

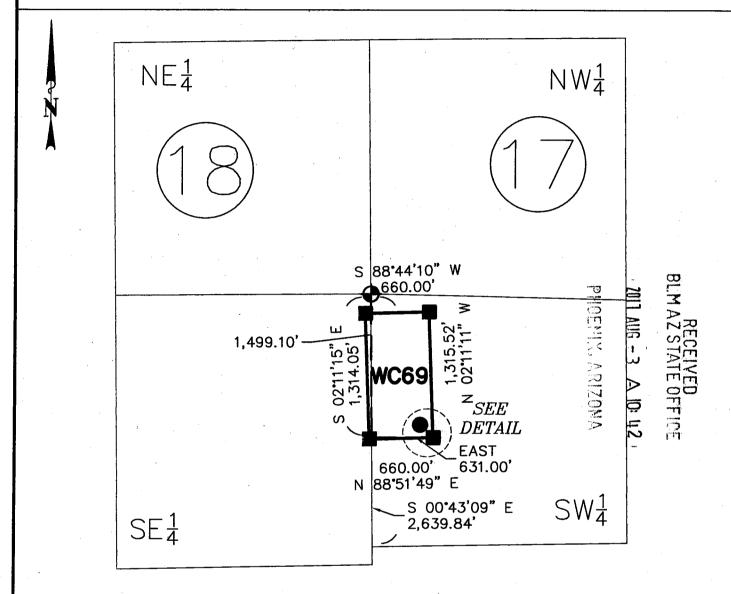
Martin T. Etcheverry, RCS (Agent)

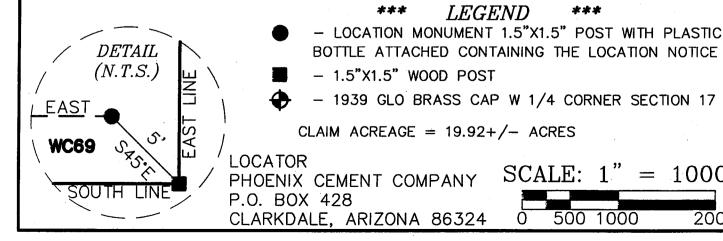
Martin T. Etcheverry, RCS (Agent)

PLACER MINING CLAIM

MAMMOTH MINING DISTRICT, PINAL COUNTY, ARIZONA

LOCATED IN THE SE $^1_4$ , OF SECTION 18 & SW $^1_4$ , OF SECTION 17, TOWNSHIP 9 SOUTH, RANGE 18 EAST OF THE GILA AND SALT RIVER MERIDIAN. ARIZONA





SCALE: 1" = 1000' 500 1000 2000

LEGEND

## **Notice of Mining Location - Placer Claim**

Notice is hereby given that the **WHITE CLIFFS 70** placer mining claim has been located by Phoenix Cement Company, a Division of the Salt River Pima Maricopa Indian Community, a Federally-recognized Indian Tribe, doing business as Salt River Materials Group, whose current mailing address is: P.O. Box 428, Clarkdale, AZ 86324.

The claim is located in the Mammoth Mining District, Pinal County, Arizona, and lies within the southwest quarter of Section 17, Township 9 South, Range 18 East of the Gila and Salt River Meridian. The course of the claim is North to South.

The claim is marked by five substantial posts; one post at the location monument and one post at each corner. All monuments are appropriately labeled  $1\,\%$ " x  $1\,\%$ " wood posts extending 4 feet above the ground. The location monument is set inside the southwest corner of the claim, approximately 3.5 feet east of the West line and 3.5 feet north of the South line of the claim.

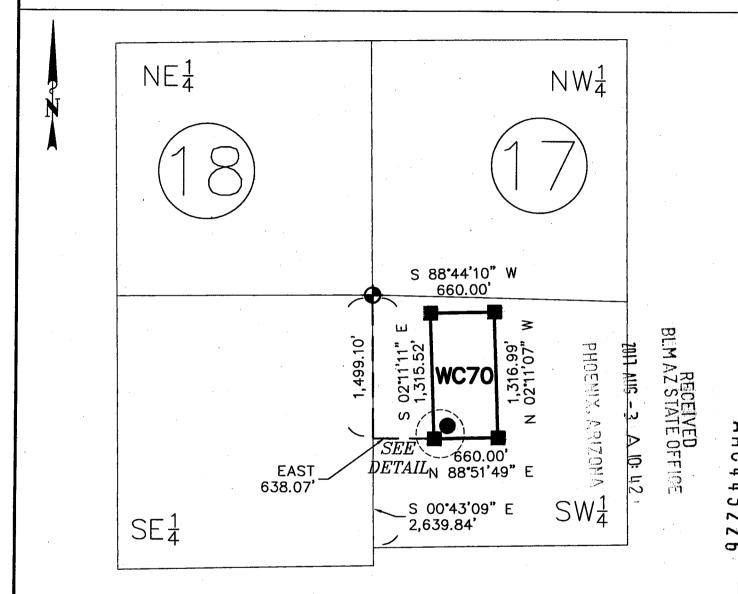
The claim is 1,320 feet or less in the North South direction and 660 feet or less in the East West direction and more particularly described as follows:

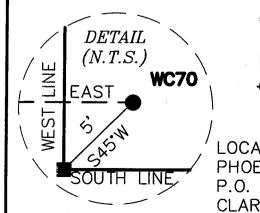
Commencing at a 1939 GLO brass cap at the west quarter corner of said section 17, thence S00°42'59"E a distance of 1,499.10 feet along the west line of section 17 thence N90°00'00"E a distance of 638.07 feet to a post, the location monument, thence S45°00'00"W a distance of 5.00 feet to a post at the southwest corner of the claim and THE POINT OF BEGINNING; thence N88°51'49"E a distance of 660.00 feet to a post; thence N02°11'07"W a distance of 1,316.99 feet to a post; thence S88°44'10"W a distance of 660.00 feet to a post; thence S02°11'11"E a distance of 1,315.52 feet to THE POINT OF BEGINNING. Said claim has an area of 19.94 Acres+/more or less.

The undersigned agent claims the ground as described above and set forth on the attached

PLACER MINING CLAIM

MAMMOTH MINING DISTRICT, PINAL COUNTY, ARIZONA
LOCATED IN THE SW1, OF SECTION 17, TOWNSHIP 9 SOUTH, RANGE 18
EAST OF THE GILA AND SALT RIVER MERIDIAN, ARIZONA





#### \*\*\* LEGEND \*\*\*

- LOCATION MONUMENT 1.5"X1.5" POST WITH PLASTIC BOTTLE ATTACHED CONTAINING THE LOCATION NOTICE
- - 1.5"X1.5" WOOD POST
- → 1939 GLO BRASS CAP W 1/4 CORNER SECTION 17

CLAIM ACREAGE = 19.94+/- ACRES

LOCATOR
PHOENIX CEMENT COMPANY
P.O. BOX 428
CLARKDALE, ARIZONA 86324

## **Notice of Mining Location - Placer Claim**

Notice is hereby given that the **WHITE CLIFFS 71** placer mining claim has been located by Phoenix Cement Company, a Division of the Salt River Pima Maricopa Indian Community, a Federally-recognized Indian Tribe, doing business as Salt River Materials Group, whose current mailing address is: P.O. Box 428, Clarkdale, AZ 86324.

The claim is located in the Mammoth Mining District, Pinal County, Arizona, and lies within the southwest quarter and southeast quarter of Section 17, Township 9 South, Range 18 East of the Kila and Salt River Meridian. The course of the claim is North to South.

The claim is marked by five substantial posts; one post at the location monument and one post at each corner. All monuments are appropriately labeled  $1\,\%$ " x  $1\,\%$ " wood posts extending 4 feet above the ground. The location monument is set inside the southeast corner of the claim, approximately 3.5 feet west of the East line and 3.5 feet north of the South line of the claim.

The claim is 1,320 feet or less in the North South direction and 660 feet or less in the East West direction and more particularly described as follows:

Commencing at a 1939 GLO brass cap at the west quarter corner of said section 17, thence S00°42'59"E a distance of 1,472.93 feet along the west line of section 17 thence N90°00'00"E a distance of 1,951.06 feet to a post, the location monument, thence S45°00'00"E a distance of 5.00 feet to a post at the southeast corner of the claim and THE POINT OF BEGINNING; thence N02°11'03"W a distance of 1,318.46 feet to a post; thence S88°44'10"W a distance of 660.00 feet to a post; thence S02°11'07"E a distance of 1,316.99 feet to a post; thence N88°51'52"E a distance of 660.00 feet to THE POINT OF BEGINNING. Said claim has an area of 19.96 Acres+/more or less.

The undersigned agent claims the ground as described above and set forth on the attached map of White Cliffs 71 in Section 17, Township 9 South, Range 18 East of the Gila and Salt River Meridian.

Located and posted on the ground this 24th day of May, 2017

Locator

**Phoenix Cement Company (Owner)** 

Water to Ethings

Martin T. Etcheverry, BLS (Agent)

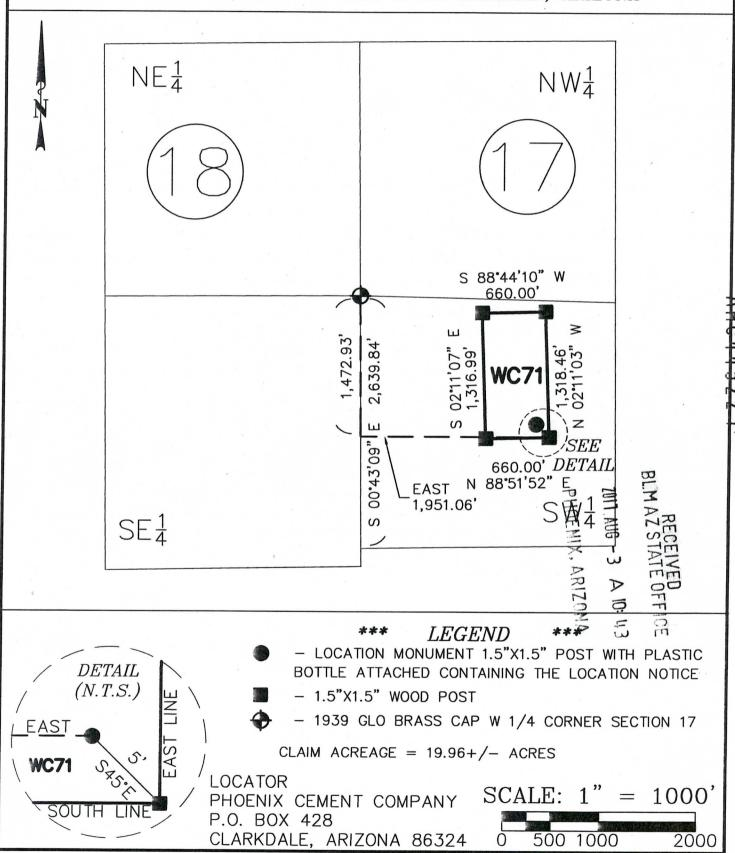
MAZSTATE OFFICE 1111 AUG - 3 A 10: 43 HOENIX, ARIZONA

8/23/8

PLACER MINING CLAIM

MAMMOTH MINING DISTRICT, PINAL COUNTY, ARIZONA
LOCATED IN THE SW4, OF SECTION 17, TOWNSHIP 9 SOUTH, RANGE 18

EAST OF THE GILA AND SALT RIVER MERIDIAN, ARIZONA



## **Notice of Mining Location - Placer Claim**

Notice is hereby given that the **WHITE CLIFFS 72** placer mining claim has been located by Phoenix Cement Company, a Division of the Salt River Pima Maricopa Indian Community, a Federally-recognized Indian Tribe, doing business as Salt River Materials Group, whose current mailing address is: P.O. Box 428, Clarkdale, AZ 86324.

The claim is located in the Mammoth Mining District, Pinal County, Arizona, and lies within the southwest quarter of Section 17, Township 9 South, Range 18 East of the Gila and Salt River Meridian. The course of the claim is North to South.

The claim is marked by five substantial posts; one post at the location monument and one post at each corner. All monuments are appropriately labeled  $1\,\%$ " x  $1\,\%$ " wood posts extending 4 feet above the ground. The location monument is set inside the southwest corner of the claim, approximately 3.5 feet east of the West line and 3.5 feet north of the South line of the claim.

The claim is 1,320 feet or less in the North South direction and 660 feet or less in the East West direction and more particularly described as follows:

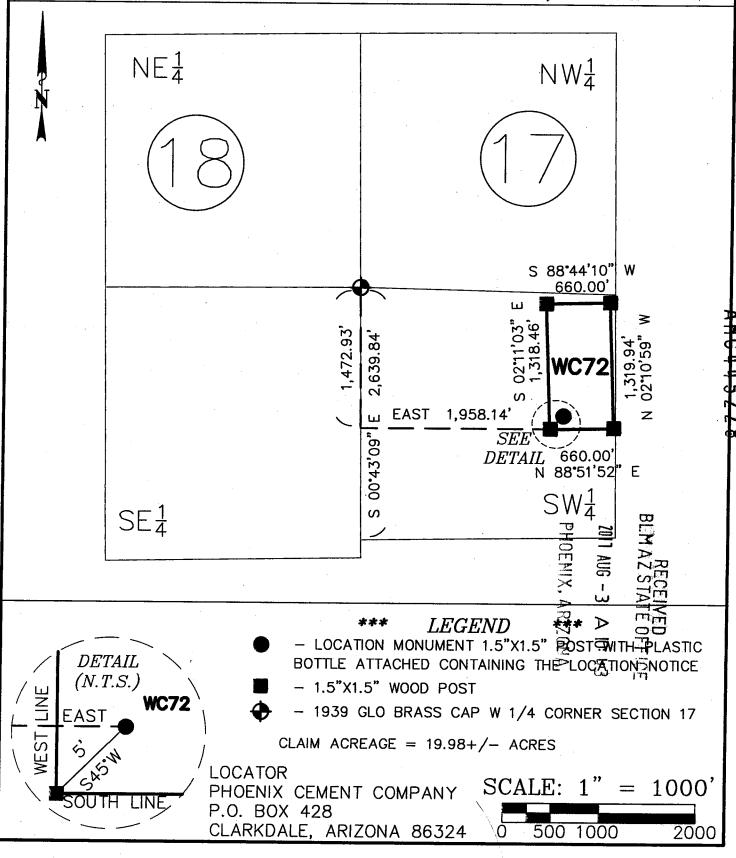
Commencing at a 1939 GLO brass cap at the west quarter corner of said section 17, thence S00°42'59"E a distance of 1,472.93 feet along the west line of section 17 thence N90°00'00"E a distance of 1,958.14 feet to a post, the location monument, thence S45°00'00"W a distance of 5.00 feet to a post at the southwest corner of the claim and THE POINT OF BEGINNING; thence N88°51'52"E a distance of 660.00 feet to a post; thence N02°10'59"W a distance of 1,319.94 feet to a post; thence S88°44'10"W a distance of 660.00 feet to a post; thence S02°11'03"E a distance of 1,318.46 feet to THE POINT OF BEGINNING. Said claim has an area of 19.98 Acres+/more or less.

The undersigned agent claims the ground as described above and set forth on the attached map of White Cliffs 72 in Section 17, Township 9 South, Range 18 East of the Gila and Salt River Meridian.

Located and posted on the ground this	24 <sup>th</sup> day of May, 2017	PHOEMI	2017 AUG	BLM AZ
Locator Phoenix Cement Company (Owner)	Mater To the Martin T. Etcheverry, RLS (Agent)	×	3/2	STATE
. Heeling company (Owner)	Wartin 1. Etcheverry, RLS (Agest)	VNOZ	A 10: 113	OFFICE

PLACER MINING CLAIM

MAMMOTH MINING DISTRICT, PINAL COUNTY, ARIZONA
LOCATED IN THE SW4, OF SECTION 17, TOWNSHIP 9 SOUTH, RANGE 18
EAST OF THE GILA AND SALT RIVER MERIDIAN, ARIZONA







DATE/TIME:

04/17/2019 1700

FEE:

\$9.00

PAGES:

2

FEE NUMBER:

2019-028760

#### Amended Notice of Mining Location - Placer Claim

Notice is hereby given that the **WHITE CLIFFS 73** placer mining claim has been located by Phoenix Cement Company, a Division of the Salt River Pima Maricopa Indian Community, a Federally-recognized Indian Tribe, doing business as Salt River Materials Group, whose current mailing address is: P.O. Box 428, Clarkdale, AZ 86324.

The claim is located in the Mammoth Mining District, Pinal County, Arizona, and lies within a portion of Lot 4 of Section 18, Township 9 South, Range 18 East of the Gila and Salt River Meridian. The course of the claim is North to South.

The claim is marked by five substantial posts; one post at the location monument and one post at each corner. All monuments are appropriately labeled 1 ½" x 1 ½" wood posts extending 4 feet above the ground. The location monument is set inside the northeast corner of the claim, approximately 3.5 feet west of the East line and 3.5 feet south of the North line of the claim.

The claim is described as follows:

Commencing at a 1939 GLO brass cap at the southwest corner of said section 18; N88°59'39"E a distance of 615.37 feet along the south line of section 18; thence N00°00'00"W a distance of 1,542.72 feet to a post, the location monument, thence N45°00'00"E a distance of 5.00 feet to a post at the northeast corner of the claim and THE POINT OF BEGINNING; thence S01°24'30"E a distance of 1,545.99 feet to a post; thence S88°59'39"W a distance of 656.91 feet to a brass cap; thence N02°10'23"W a distance of 1,551.50 feet to a post; thence N89°26'08"E a distance of 677.67 feet to THE POINT OF BEGINNING. Said claim has an area of 23.45 acres, half of the area according to the official plat(s) of the survey(s) of the said land(s), on file with the BLM.

This amended location is made for the purpose of correcting any defects which may exist in the original location or record thereof, hereby waiving no rights acquired under and by virtue of said original location. The original location notice is recorded in the Official Records of Pinal County Arizona, and filed with the Bureau of Land Management Arizona State Office as follows:

Claim Name
White Cliffs 73

<u>Date</u> 5/24/2017

<u>Pinal County Fee #</u> 2017-057793

BLM AMC # AMC 445229

The undersigned agent claims the ground as described above and set forth on the attached map of White Cliffs 73 in Section 18, Township 9 South, Range 18 East of the Gila and Salt River Meridian.

Located and posted on the ground this 22ng

day of March, 2019.

Locator

Phoenix Cement Company (Owner)

HOENIX, ARIZONA

Martin T. Etcheverry, RL8 (

Elied p- YAM elos

BEH AZ STATE OFFICE RECEIVED

AMENDED PLACER MINING CLAIM

MAMMOTH MINING DISTRICT, PINAL COUNTY, ARIZONA

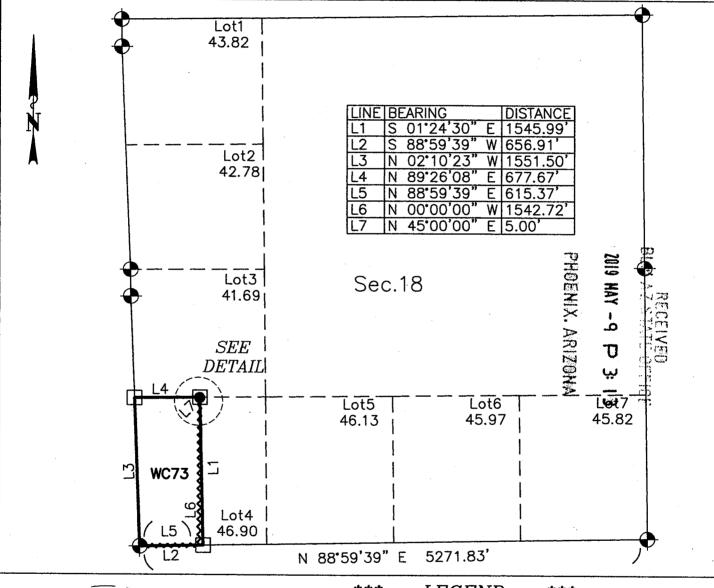
LOCATED IN A PORTION OF LOT 4, SECTION 18, TOWNSHIP 9 SOUTH, RANGE 18

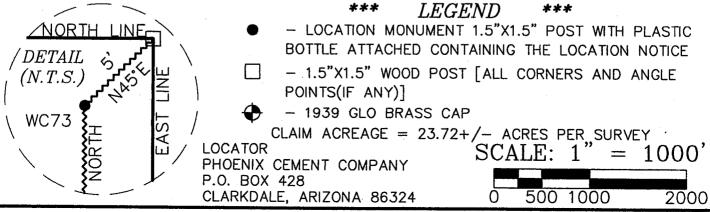
EAST OF THE GILA AND SALT RIVER MERIDIAN, ARIZONA

Original Claim Information:

 Claim Name
 Date
 Pinal County Fee #
 BLM AMC #

 White Cliffs 73
 5/24/2017
 2017-057793
 AMC 445229





## **Notice of Mining Location - Placer Claim**

Notice is hereby given that the **WHITE CLIFFS 73** placer mining claim has been located by Phoenix Cement Company, a Division of the Salt River Pima Maricopa Indian Community, a Federally-recognized Indian Tribe, doing business as Salt River Materials Group whose current mailing address is: P.O. Box 428, Clarkdale, AZ 86324.

The claim is located in the Mammoth Mining District, Pinal County, Arizona, and lies within the southwest quarter of Section 18, Township 9 South, Range 18 East of the Gila and Salt River Meridian. The course of the claim is North to South.

The claim is marked by five substantial posts; one post at the location monument and one post at each corner. All monuments are appropriately labeled  $1\,\%$ " x  $1\,\%$ " wood posts extending 4 feet above the ground. The location monument is set inside the southeast corner of the claim, approximately 3.5 feet west of the East line and 3.5 feet south of the North line of the claim.

The claim is 1,320 feet or less in the North South direction and 660 feet or less in the East West direction and more particularly described as follows:

Commencing at a 1939 GLO brass cap at the southwest corner of said section 18, thence N88°59'39"E a distance of 606.52 feet along the south line of section 18 thence N00°00'00"W a distance of 1,300.25 feet to a post, the location monument, thence N45°00'00"E a distance of 5.00 feet to a post at the northeast corner of the claim and THE POINT OF BEGINNING; thence S88°51'49"W a distance of 660.00 feet to a post; thence S02°11'47"E a distance of 1,302.30 feet to a post; thence N88°59'20"E a distance of 658.65 feet to a post; thence N02°08'09"W a distance of 1,303.72 feet to THE POINT OF BEGINNING. Said claim has an area of 19.72 Acres+/-more or less.

The undersigned agent claims the ground as described above and set forth on the attached map of White Cliffs 73 in Section 18, Township 9 South, Range 18 East of the Gila and Salt River Meridian.

Located and posted on the ground this 24 day of May, 2017

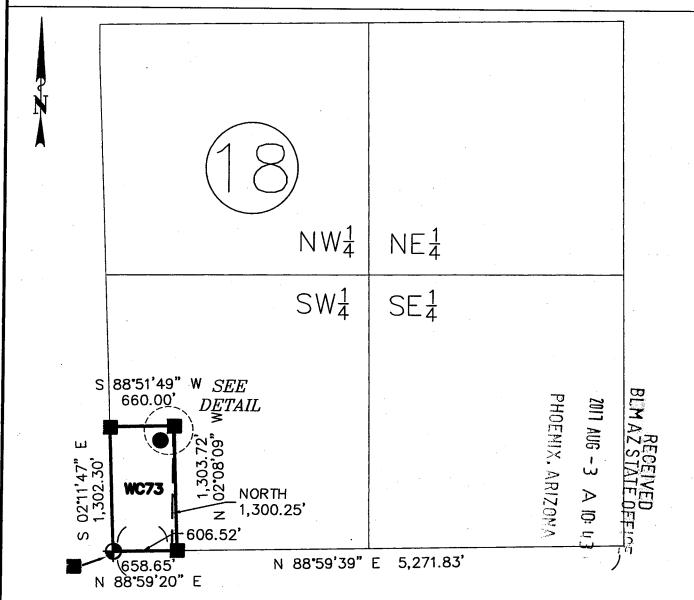
Locator
Phoenix Cement Company (Owner)

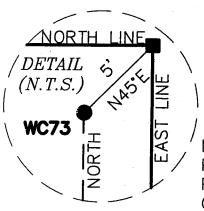
AZSTATED

Martin T. Etcheverry, RLS (Agent)

PLACER MINING CLAIM

MAMMOTH MINING DISTRICT, PINAL COUNTY, ARIZONA
LOCATED IN THE SW1, OF SECTION 18, TOWNSHIP 9 SOUTH, RANGE 18
EAST OF THE GILA AND SALT RIVER MERIDIAN, ARIZONA





#### \*\*\* LEGEND \*\*\*

- LOCATION MONUMENT 1.5"X1.5" POST WITH PLASTIC BOTTLE ATTACHED CONTAINING THE LOCATION NOTICE
- - 1.5"X1.5" WOOD POST
- 1939 GLO BRASS CAP SW CORNER SECTION 18

CLAIM ACREAGE = 19.72+/- ACRES

LOCATOR
PHOENIX CEMENT COMPANY
P.O. BOX 428
CLARKDALE, ARIZONA 86324

SCALE: 1" = 1000' 0 500 1000 2000





DATE/TIME:

04/17/2019 1700

FEE:

\$9.00

PAGES:

2

FEE NUMBER:

2019-028761

#### Amended Notice of Mining Location - Placer Claim

Notice is hereby given that the **WHITE CLIFFS 74** placer mining claim has been located by Phoenix Cement Company, a Division of the Salt River Pima Maricopa Indian Community, a Federally-recognized Indian Tribe, doing business as Salt River Materials Group, whose current mailing address is: P.O. Box 428, Clarkdale, AZ 86324.

The claim is located in the Mammoth Mining District, Pinal County, Arizona, and lies within a portion of Lot 4 of Section 18, Township 9 South, Range 18 East of the Gila and Salt River Meridian. The course of the claim is North to South.

The claim is marked by five substantial posts; one post at the location monument and one post at each corner. All monuments are appropriately labeled 1 ½" x 1 ½" wood posts extending 4 feet above the ground. The location monument is set inside the northwest corner of the claim, approximately 3.5 feet east of the West line and 3.5 feet south of the North line of the claim.

The is claim described as follows:

Commencing at a 1939 GLO brass cap at the southwest corner of said section 18; thence N88°59'39"E a distance of 622.44 feet along the south line of section 18; thence N00°00'00"W a distance of 1,542.60 feet to a post, the location monument; thence N45°00'00"W a distance of 5.00 feet to a post at the northwest corner of the claim and THE POINT OF BEGINNING; thence N89°26'08"E a distance of 679.83 feet to a post; thence S00°38'37"E a distance of 1,540.75 feet to a post; thence S88°59'39"W a distance of 659.21 feet to a post; thence N01°24'30"W a distance of 1,545.99 feet to THE POINT OF BEGINNING. Said claim has an area of 23.45 acres, half of the area according to the official plat(s) of the survey(s) of the said land(s), on file with the BLM.

This amended location is made for the purpose of correcting any defects which may exist in the original location or record thereof, hereby waiving no rights acquired under and by virtue of said original location. The original location notice is recorded in the Official Records of Pinal County Arizona, and filed with the Bureau of Land Management Arizona State Office as follows:

Claim Name
White Cliffs 74

<u>Date</u> 5/24/2017

<u>Pinal County Fee #</u> 2017-057794

BLM AMC # AMC 445230

The undersigned agent claims the ground as described above and set forth on the attached map of White Cliffs 74 in Section 18, Township 9 South, Range 18 East of the Gila and Salt River Meridian.

Located and posted on the ground this 22nd

day of March, 2019.

PHOENIX, ARIZONA

Locator

Phoenix Cement Company (Owner)

Martin T. Etcheverry, RLS (Agent

Z019 MAY -

BITH AZ STATE OFFICE

AMENDED PLACER MINING CLAIM

MAMMOTH MINING DISTRICT, PINAL COUNTY, ARIZONA

LOCATED IN A PORTION OF LOT 4, SECTION 18, TOWNSHIP 9 SOUTH, RANGE 18

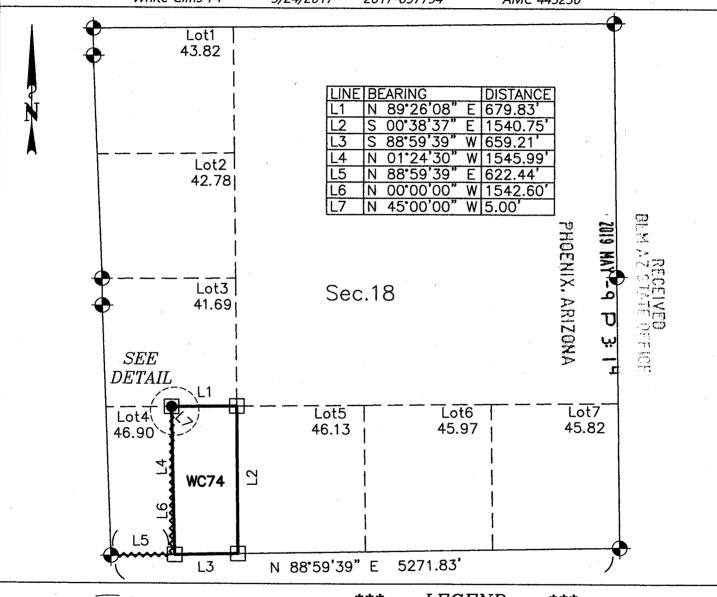
EAST OF THE GILA AND SALT RIVER MERIDIAN, ARIZONA

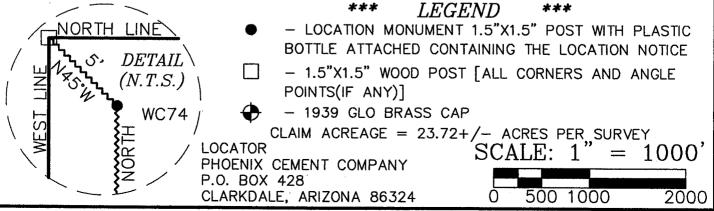
Original Claim Information:

Claim Name White Cliffs 74

<u>Date</u> 5/24/2017 Pinal County Fee # 2017-057794

BLM AMC # AMC 445230





## **Notice of Mining Location - Placer Claim**

Notice is hereby given that the **WHITE CLIFFS 74** placer mining claim has been located by Phoenix Cement Company, a Division of the Salt River Pima Maricopa Indian Community, a Federally-recognized Indian Tribe, doing business as Salt River Materials Group whose current mailing address is: P.O. Box 428, Clarkdale, AZ 86324.

The claim is located in the Mammoth Mining District, Pinal County, Arizona, and lies within the southwest quarter of Section 18, Township 9 South, Range 18 East of the Gila and Salt River Meridian. The course of the claim is North to South.

The claim is marked by five substantial posts; one post at the location monument and one post at each corner. All monuments are appropriately labeled  $1\,\%$ " x  $1\,\%$ " wood posts extending 4 feet above the ground. The location monument is set inside the northwest corner of the claim, approximately 3.5 feet east of the West line and 3.5 feet south of the North line of the claim.

The claim is 1,320 feet or less in the North South direction and 660 feet or less in the East West direction and more particularly described as follows:

Commencing at a 1939 GLO brass cap at the southwest corner of said section 18, thence N88°59'39"E a distance of 613.59 feet along the south line of section 18 thence N00°00'00"E a distance of 1,300.19 feet to a post, the location monument, thence N45°00'00"W a distance of 5.00 feet to a post at the northwest corner of the claim and THE POINT OF BEGINNING; thence S02°08'09"E a distance of 1,303.78 feet to a post; thence N88°59'39"E a distance of 658.65 feet to a post; thence N02°04'31"W a distance of 1,305.19 feet to a post; thence S88°52'08"W a distance of 660.00 feet to THE POINT OF BEGINNING. Said claim has an area of 19.74 Acres+/more or less.

The undersigned agent claims the ground as described above and set forth on the attached map of White Cliffs 74 in Section 18, Township 9 South, Range 18 East of the Gila and Salt River Meridian.

Located and posted on the ground this 24 day of May, 2017

Locator Phoenix Cement Company (Owner)

Martin T. Etcheverry, RLS (Agent)

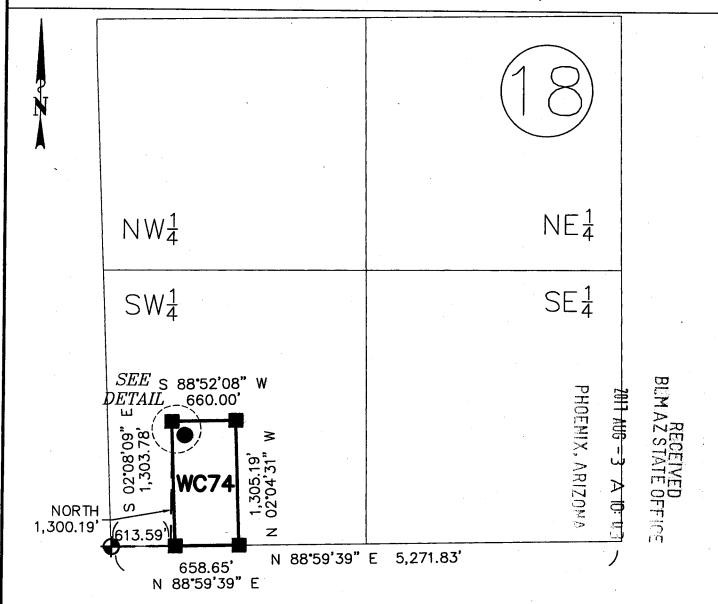
Martin T. Etcheverry, RLS (Agent)

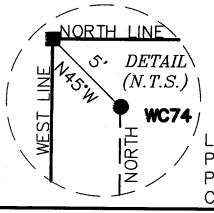
# AMC445230

## WHITE CLIFFS 74

PLACER MINING CLAIM

MAMMOTH MINING DISTRICT, PINAL COUNTY, ARIZONA
LOCATED IN THE SW1, OF SECTION 18, TOWNSHIP 9 SOUTH, RANGE 18
EAST OF THE GILA AND SALT RIVER MERIDIAN, ARIZONA





#### \*\*\* LEGEND \*\*

- LOCATION MONUMENT 1.5"X1.5" POST WITH PLASTIC BOTTLE ATTACHED CONTAINING THE LOCATION NOTICE
- - 1.5"X1.5" WOOD POST
- → 1939 GLO BRASS CAP SW CORNER SECTION 18

CLAIM ACREAGE = 19.74+/- ACRES

LOCATOR
PHOENIX CEMENT COMPANY
P.O. BOX 428
CLARKDALE, ARIZONA 86324

SCALE: 1" = 1000' 0 500 1000 2000



DATE/TIME:

04/17/2019 1700

FEE:

PAGES: FEE NUMBER:

2019-028762

\$9.00

2

#### Amended Notice of Mining Location – Placer Claim

Notice is hereby given that the WHITE CLIFFS 75 placer mining claim has been located by Phoenix Cement Company, a Division of the Salt River Pima Maricopa Indian Community, a Federallyrecognized Indian Tribe, doing business as Salt River Materials Group, whose current mailing address is: P.O. Box 428, Clarkdale, AZ 86324.

The claim is located in the Mammoth Mining District, Pinal County, Arizona, and lies within a portion of Lot 5 of Section 18, Township 9 South, Range 18 East of the Gila and Salt River Meridian. The course of the claim is North to South.

The claim is marked by five substantial posts; one post at the location monument and one post at each corner. All monuments are appropriately labeled 1 ½" x 1 ½" wood posts extending 4 feet above the ground. The location monument is set inside the northeast corner of the claim, approximately 3.5 feet west of the East line and 3.5 feet south of the North line of the claim.

The claim is described as follows:

Commencing at a 1939 GLO brass cap at the southwest corner of said section 18; thence N88°59'39"E a distance of 1,953.01 feet along the south line of section 18; thence N00°00'00"W a distance of 1,532.41 feet to a post, the location monument; thence N45°00'00"E a distance of 5.00 feet to a post at the northeast corner of the claim and THE POINT OF BEGINNING; thence S00°40'00"E a distance of 1,535.68 feet to a post; thence S88°59'39"W a distance of 658.30 feet to a post; thence N00°38'37"W a distance of 1,540.75 feet to a post; thence N89°26'08"E a distance of 657.67 feet to THE POINT OF BEGINNING. Said claim has an area of 23.06 acres, half of the area according to the official plat(s) of the survey(s) of the said land(s), on file with the BLM.

This amended location is made for the purpose of correcting any defects which may exist in the original location or record thereof, hereby waiving no rights acquired under and by virtue of said original location. The original location notice is recorded in the Official Records of Pinal County Arizona, and filed with the Bureau of Land Management Arizona State Office as follows:

Claim Name White Cliffs 75 Date 5/24/2017 Pinal County Fee #

2017-057795

BLM AMC # AMC 445231

The undersigned agent claims the ground as described above and set forth on the attached map of White Cliffs 75 in Section 18, Township 9 South, Range 18 East of the Gila and Salt River Meridian.

Located and posted on the ground this 22nd day of March, 2019.

Locator

Phoenix Cement Company (Owner)

Martin T. Etcheverry, RLS (Agent)

41 :5 CJ P- YAM 8105

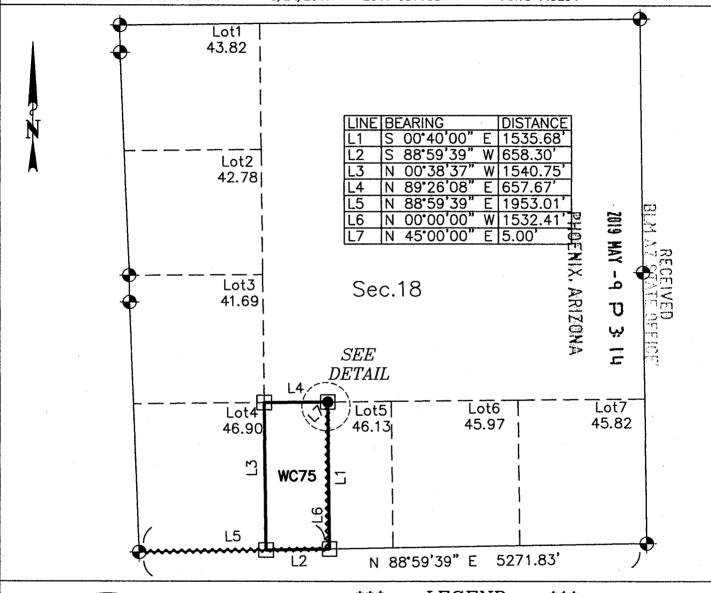
BEM AZ STATE OFFICE RECEIVED

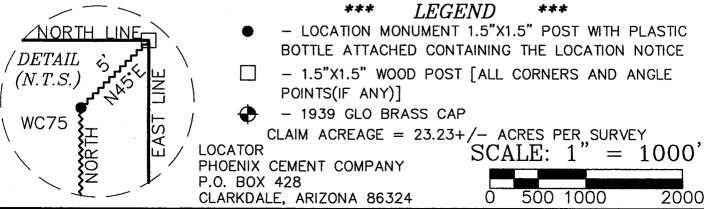
AMENDED PLACER MINING CLAIM MAMMOTH MINING DISTRICT, PINAL COUNTY, ARIZONA LOCATED IN A PORTION OF LOT 5, SECTION 18, TOWNSHIP 9 SOUTH, RANGE 18 EAST OF THE GILA AND SALT RIVER MERIDIAN, ARIZONA

Original Claim Information:

Claim Name Date Pinal County Fee # White Cliffs 75 5/24/2017 2017-057795

BLM AMC # AMC 445231





# **Notice of Mining Location - Placer Claim**

Notice is hereby given that the **WHITE CLIFFS 75** placer mining claim has been located by Phoenix Cement Company, a Division of the Salt River Pima Maricopa Indian Community, a Federally-recognized Indian Tribe, doing business as Salt River Materials Group whose current mailing address is: P.O. Box 428, Clarkdale, AZ 86324.

The claim is located in the Mammoth Mining District, Pinal County, Arizona, and lies within the southwest quarter of Section 18, Township 9 South, Range 18 East of the Gila and Salt River Meridian. The course of the claim is North to South.

The claim is marked by five substantial posts; one post at the location monument and one post at each corner. All monuments are appropriately labeled  $1\,\%$ " x  $1\,\%$ " wood posts extending 4 feet above the ground. The location monument is set inside the northeast corner of the claim, approximately 3.5 feet west of the East line and 3.5 feet south of the North line of the claim.

The claim is 1,320 feet or less in the North South direction and 660 feet or less in the East West direction and more particularly described as follows:

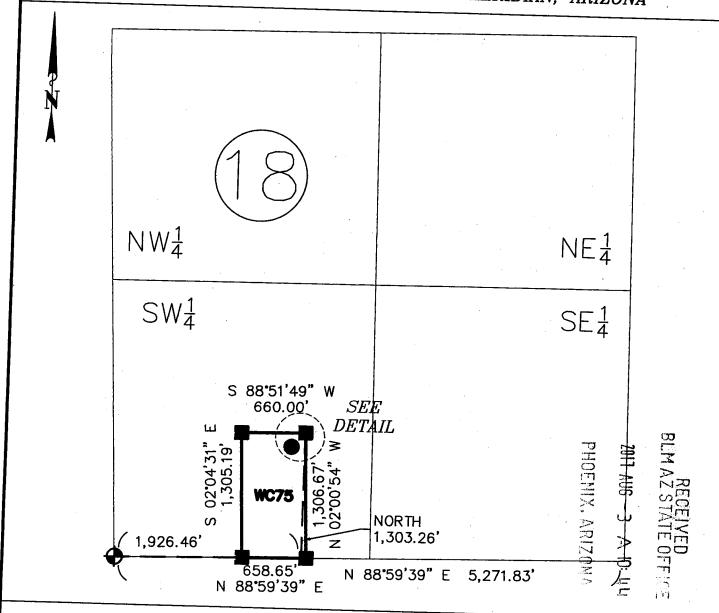
Commencing at a 1939 GLO brass cap at the southwest corner of said section 18, thence N88°59'39"E a distance of 1,926.46 feet along the south line of section 18 thence N00°00'00"W a distance of 1,303.26 feet to a post, the location monument, thence N45°00'00"E a distance of 5.00 feet to a post at the northeast corner of the claim and THE POINT OF BEGINNING; thence S88°51'49"W a distance of 660.00 feet to a post; thence S02°04'31"E a distance of 1,305.19 feet to a post; thence N88°59'39"E a distance of 658.65 feet to a post; thence N02°00'54"W a distance of 1,306.67 feet to THE POINT OF BEGINNING. Said claim has an area of 19.76 Acres+/more or less.

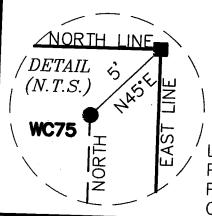
PLACER MINING CLAIM

MAMMOTH MINING DISTRICT, PINAL COUNTY, ARIZONA

LOCATED IN THE SW4, OF SECTION 18, TOWNSHIP 9 SOUTH, RANGE 18

EAST OF THE GILA AND SALT RIVER MERIDIAN, ARIZONA





- LOCATION MONUMENT 1.5"X1.5" POST WITH PLASTIC BOTTLE ATTACHED CONTAINING THE LOCATION NOTICE

- 1.5"X1.5" WOOD POST
- 1939 GLO BRASS CAP SW CORNER SECTION 18

CLAIM ACREAGE = 19.76+/- ACRES

LOCATOR
PHOENIX CEMENT COMPANY
P.O. BOX 428

SCALE: 1" = 1000' 0 500 1000 2000

CLARKDALE, ARIZONA 86324

(A) ... 200

When recorded, Mail to: Robert Prouty Phoenix Cement Company P.O. Box 428 Clarkdale, AZ 86324



DATE/TIME:

04/17/2019 1700

FEE:

PAGES:

\$9.00 2

FEE NUMBER:

2019-028763

#### Amended Notice of Mining Location - Placer Claim

Notice is hereby given that the **WHITE CLIFFS 76** placer mining claim has been located by Phoenix Cement Company, a Division of the Salt River Pima Maricopa Indian Community, a Federally-recognized Indian Tribe, doing business as Salt River Materials Group, whose current mailing address is: P.O. Box 428, Clarkdale, AZ 86324.

The claim is located in the Mammoth Mining District, Pinal County, Arizona, and lies within a portion of Lot 5 of Section 18, Township 9 South, Range 18 East of the Gila and Salt River Meridian. The course of the claim is North to South.

The claim is marked by five substantial posts; one post at the location monument and one post at each corner. All monuments are appropriately labeled 1 ½" x 1 ½" wood posts extending 4 feet above the ground. The location monument is set inside the northwest corner of the claim, approximately 3.5 feet east of the West line and 3.5 feet south of the North line of the claim.

The is claim described as follows:

Commencing at a 1939 GLO brass cap at the southwest corner of said section 18; thence N88°59'39"E a distance of 1,960.08 feet; thence N00°00'00"W a distance of 1,532.29 feet to a post, the location monument; thence N45°00'00"W a distance of 5.00 feet to a post at the northwest corner of the claim and THE POINT OF BEGINNING; thence N89°26'08"E a distance of 659.85 feet to a post; thence S00°41'22"E a distance of 1,530.59 feet to a post; thence S88°59'39"W a distance of 660.47 feet to a post; thence N00°40'00"W a distance of 1,535.68 feet to THE POINT OF BEGINNING. Said claim has an area of 23.06 acres, half of the area according to the official plat(s) of the survey(s) of the said land(s), on file with the BLM.

This amended location is made for the purpose of correcting any defects which may exist in the original location or record thereof, hereby waiving no rights acquired under and by virtue of said original location. The original location notice is recorded in the Official Records of Pinal County Arizona, and filed with the Bureau of Land Management Arizona State Office as follows:

Claim Name
White Cliffs 76

<u>Date</u> 5/24/2017

Pinal County Fee #

2017-057796

BLM AMC # AMC 445232

The undersigned agent claims the ground as described above and set forth on the attached map of White Cliffs 76 in Section 18, Township 9 South, Range 18 East of the Gila and Salt River Meridian.

Located and posted on the ground this

day of March, 2019.

PHOENIX, ARIZONA

Locator

Phoenix Cement Company (Owner)

Martin T. Etcheverry, RLS (Agent) 6-

2019 MAY - C

BEN VS SIVIE DEFICE

AMENDED PLACER MINING CLAIM

MAMMOTH MINING DISTRICT, PINAL COUNTY, ARIZONA

LOCATED IN A PORTION OF LOT 5, SECTION 18, TOWNSHIP 9 SOUTH, RANGE 18

EAST OF THE GILA AND SALT RIVER MERIDIAN. ARIZONA

Original Claim Information: Claim Name Date Pinal County Fee # BLM AMC # White Cliffs 76 5/24/2017 2017-057796 AMC 445232 Lot1 43.82 LINE BEARING DISTANCE N 89'26'08" E 659.85 Lot2 00°41'22" 88°59'39" E 1530.59 42.78 W 660.47 N 00°40'00" W 1535.68 88'59'39" E 1960.08 00,00,00, W 1532.29 45°00'00" W 5.00' Lot3 Sec.18 41.691 SEE DETAILLot4 Lot5 Lot7 Lot6 45.82 45.97 46.90,46.13 **WC76** L5 5271.83' N 88'59'39" E \*\*\* LEGEND NORTH LINE - LOCATION MONUMENT 1.5"X1.5" POST WITH PLASTIC BOTTLE ATTACHED CONTAINING THE LOCATION NOTICE **DETAIL** - 1.5"X1.5" WOOD POST [ALL CORNERS AND ANGLE (N.T.S.)POINTS(IF ANY)] - 1939 GLO BRASS CAP WC76 CLAIM ACREAGE = 23.23+/- ACRES PER SURVEY 1000' LOCATOR PHOENIX CEMENT COMPANY P.O. BOX 428

CLARKDALE, ARIZONA 86324

1000

2000

500

# **Notice of Mining Location - Placer Claim**

Notice is hereby given that the WHITE CLIFFS 76 placer mining claim has been located by Phoenix Cement Company, a Division of the Salt River Pima Maricopa Indian Community, a Federally-recognized Indian Tribe, doing business as Salt River Materials Group, whose current mailing address is: P.O. Box 428, Clarkdale, AZ 86324.

The claim is located in the Mammoth Mining District, Pinal County, Arizona, and lies within the southwest quarter of Section 18, Township 9 South, Range 18 East of the Gila and Salt River Meridian. The course of the claim is North to South.

The claim is marked by five substantial posts; one post at the location monument and one post at each corner. All monuments are appropriately labeled 1 ½" x 1 ½" wood posts extending 4 feet above the ground. The location monument is set inside the northwest corner of the claim, approximately 3.5 feet east of the West line and 3.5 feet south of the North line of the claim.

The claim is 1,320 feet or less in the North South direction and 660 feet or less in the East West direction and more particularly described as follows:

Commencing at a 1939 GLO brass cap at the southwest corner of said section 18, thence N88°59'39"E a distance of 1,933.54 feet along the south line of section 18 thence N00°00'00"W a distance of 1,303.13 feet to a post, the location monument, thence N45°00'00"W a distance of 5.00 feet to a post at the northwest corner of the claim and THE POINT OF BEGINNING; thence S02°00'54"E a distance of 1,306.73 feet to a post; thence N88°59'39"E a distance of 658.65 feet to a post; thence N01°57'17"W a distance of 1,308.21 feet to a post; thence S88°51'49"W a distance of 660.00 feet to THE POINT OF BEGINNING. Said claim has an area of 19.79 Acres+/- more or less.

The undersigned agent claims the ground as described above and set forth on the attached map of White Cliffs 76 in Section 18, Township 9 South, Range 18 East of the Gila and Salt River Meridian.

Located and posted on the ground this 24th

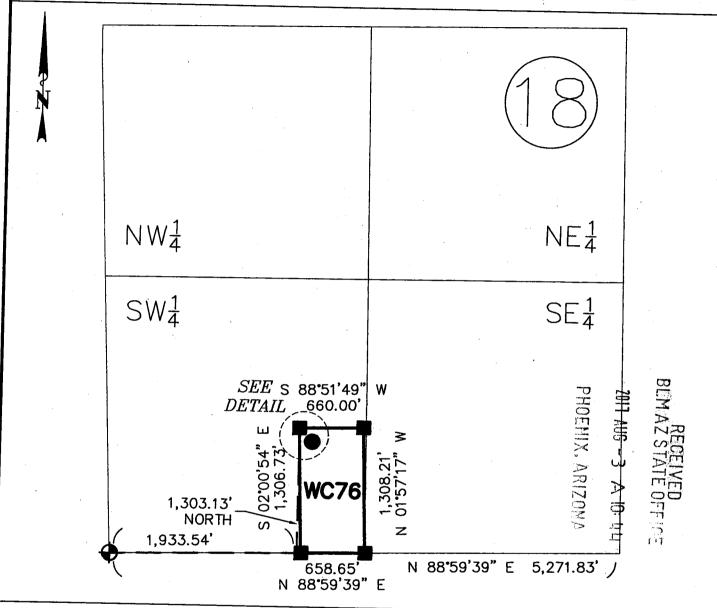
Locator

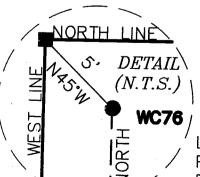
Phoenix Cement Company (Owner)

Martin T. Etcheverry, RLS (Agent)

PLACER MINING CLAIM

MAMMOTH MINING DISTRICT, PINAL COUNTY, ARIZONA
LOCATED IN THE SW1, OF SECTION 18, TOWNSHIP 9 SOUTH, RANGE 18
EAST OF THE GILA AND SALT RIVER MERIDIAN, ARIZONA





 LOCATION MONUMENT 1.5"X1.5" POST WITH PLASTIC BOTTLE ATTACHED CONTAINING THE LOCATION NOTICE

- 1.5"X1.5" WOOD POST

- 1939 GLO BRASS CAP SW CORNER SECTION 18

CLAIM ACREAGE = 19.79+/- ACRES

LOCATOR
PHOENIX CEMENT COMPANY
P.O. BOX 428
CLARKDALE, ARIZONA 86324

SCALE: 1" = 1000' 0 500 1000 2000





DATE/TIME:

04/17/2019 1700

FEE:

PAGES:

2

FEE NUMBER:

2019-028764

\$9.00

#### Amended Notice of Mining Location – Placer Claim

Notice is hereby given that the WHITE CLIFFS 77 placer mining claim has been located by Phoenix Cement Company, a Division of the Salt River Pima Maricopa Indian Community, a Federallyrecognized Indian Tribe, doing business as Salt River Materials Group, whose current mailing address is: P.O. Box 428, Clarkdale, AZ 86324.

The claim is located in the Mammoth Mining District, Pinal County, Arizona, and lies within a portion of Lot 6 of Section 18, Township 9 South, Range 18 East of the Gila and Salt River Meridian. The course of the claim is North to South.

The claim is marked by five substantial posts; one post at the location monument and one post at each corner. All monuments are appropriately labeled 1 ½" x 1 ½" wood posts extending 4 feet above the ground. The location monument is set inside the northeast corner of the claim, approximately 3.5 feet west of the East line and 3.5 feet south of the North line of the claim.

The claim is described as follows:

Commencing at a 1939 GLO brass cap at the southwest corner of said section 18; thence N88°59'39"E a distance of 3.270.91 feet along the south line of section 18 thence N00°00'00"W a distance of 1,522.06 feet to a post, the location monument; thence N45°00'00"E a distance of 5.00 feet to a post at the northeast corner of the claim and THE POINT OF BEGINNING; thence S00°41'46"E a distance of 1,525.32 feet to a post; thence S88°59'39"W a distance of 658.09 feet to a post; thence N00°41'22"W a distance of 1,530.59 feet to a post; thence N89°27'12"E a distance of 657.91 feet to THE POINT OF BEGINNING. Said claim has an area of 22.98 acres, half of the area according to the official plat(s) of the survey(s) of the said land(s), on file with the BLM.

This amended location is made for the purpose of correcting any defects which may exist in the original location or record thereof, hereby waiving no rights acquired under and by virtue of said original location. The original location notice is recorded in the Official Records of Pinal County Arizona, and filed with the Bureau of Land Management Arizona State Office as follows:

Claim Name White Cliffs 77 Date 5/24/2017 Pinal County Fee # 2017-057797

BLM AMC # AMC 445233

The undersigned agent claims the ground as described above and set forth on the attached map of White Cliffs 77 in Section 18, Township 9 South, Range 18 East of the Gila and Salt River Meridian.

Located and posted on the ground this 22nd

day of March, 2019.

Locator

Phoenix Cement Company (Owner)

Martin T. Etcheverry, RLS (Agent)

B C 6- AVW 6102

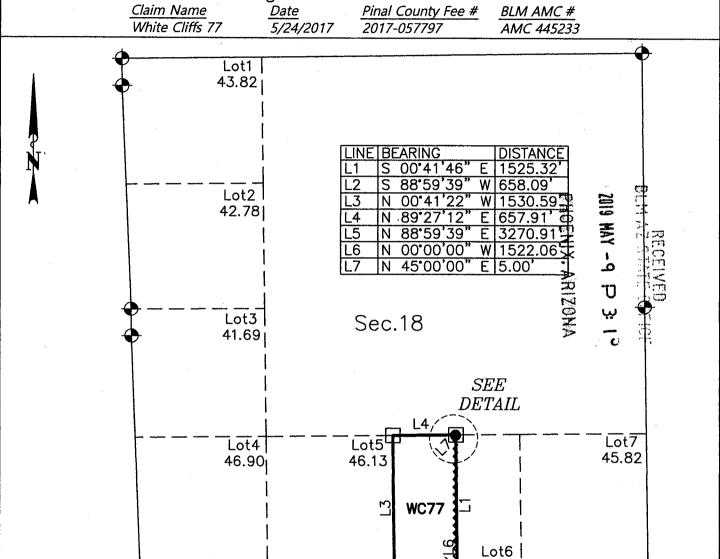
AMENDED PLACER MINING CLAIM

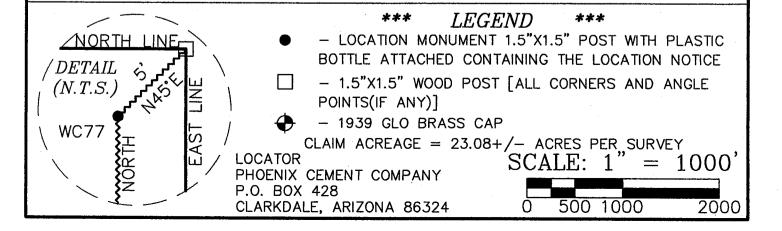
MAMMOTH MINING DISTRICT, PINAL COUNTY, ARIZONA

LOCATED IN A PORTION OF LOT 6, SECTION 18, TOWNSHIP 9 SOUTH, RANGE 18

EAST OF THE GILA AND SALT RIVER MERIDIAN, ARIZONA

Original Claim Information:





L5

5271.83'

N 88'59'39" E

45.97

# **Notice of Mining Location - Placer Claim**

Notice is hereby given that the **WHITE CLIFFS 77** placer mining claim has been located by Phoenix Cement Company, a Division of the Salt River Pima Maricopa Indian Community, a Federally-recognized Indian Tribe, doing business as Salt River Materials Group, whose current mailing address is: P.O. Box 428, Clarkdale, AZ 86324.

The claim is located in the Mammoth Mining District, Pinal County, Arizona, and lies within the southwest quarter and southeast quarter of Section 18, Township 9 South, Range 18 East of the Gila and Salt River Meridian. The course of the claim is North to South.

The claim is marked by five substantial posts; one post at the location monument and one post at each corner. All monuments are appropriately labeled  $1\,\%$ " x  $1\,\%$ " wood posts extending 4 feet above the ground. The location monument is set inside the northeast corner of the claim, approximately 3.5 feet west of the East line and 3.5 feet south of the North line of the claim.

The claim is 1,320 feet or less in the North South direction and 660 feet or less in the East West direction and more particularly described as follows:

Commencing at a 1939 GLO brass cap at the southwest corner of said section 18, thence N88°59'39"E a distance of 3,246.41 feet along the south line of section 18 thence N00°00'00"W a distance of 1,306.27 feet to a post, the location monument, thence N45°00'00"E a distance of 5.00 feet to a post at the northeast corner of the claim and THE POINT OF BEGINNING; thence S88°51'49"W a distance of 660.00 feet to a post; thence S01°57'17"E a distance of 1,308.21 feet to a post; thence N88°59'39"E a distance of 660.00 feet to a post; thence N01°57'14"W a distance of 1,309.72 feet to THE POINT OF BEGINNING. Said claim has an area of 19.83 Acres+/more or less.

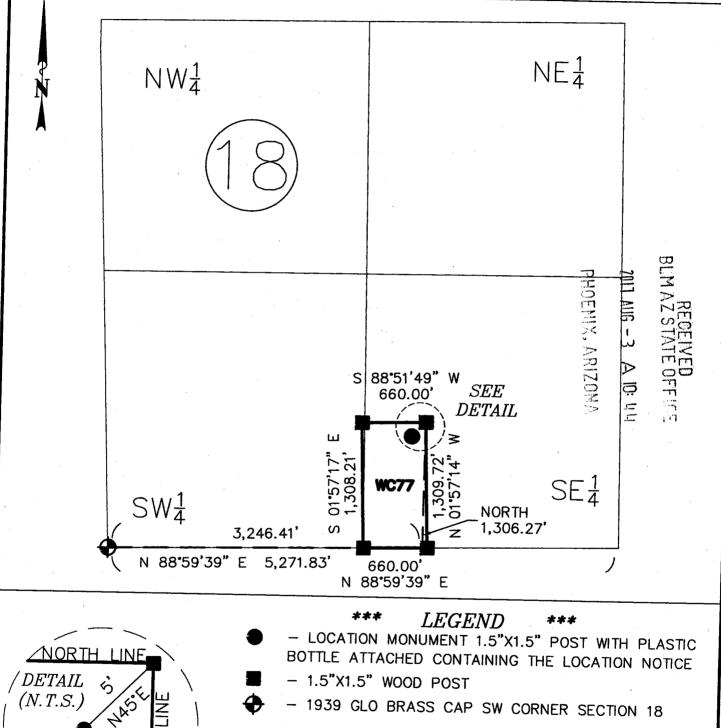
The undersigned agent claims the ground as described above and set forth on the attached map of White Cliffs 77 in Section 18, Township 9 South, Range 18 East of the Gila and Salt River Meridian.

Located and posted on the ground this 245 day of May, 2017

Locator Phoenix Cement Company (Owner)

Martin T. Etcheverry, RLS (Agent)

PLACER MINING CLAIM
MAMMOTH MINING DISTRICT, PINAL COUNTY, ARIZONA
LOCATED IN THE SW1 & SE1, OF SECTION 18, TOWNSHIP 9 SOUTH,
RANGE 18 EAST OF THE GILA AND SALT RIVER MERIDIAN, ARIZONA



- LOCATION MONUMENT 1.5"X1.5"

BOTTLE ATTACHED CONTAINING THE

- 1.5"X1.5" WOOD POST

- 1939 GLO BRASS CAP SW CORN

CLAIM ACREAGE = 19.83+/- ACRES

LOCATOR

PHOENIX CEMENT COMPANY SCALE

P.O. BOX 428

CLARKDALE, ARIZONA 86324 0 500

SCALE: 1" = 1000' 0 500 1000 2000





DATE/TIME:

FEE NUMBER:

04/17/2019 1700

FEE:

\$9.00 2

PAGES:

2019-028765

#### **Amended Notice of Mining Location – Placer Claim**

Notice is hereby given that the WHITE CLIFFS 78 placer mining claim has been located by Phoenix Cement Company, a Division of the Salt River Pima Maricopa Indian Community, a Federallyrecognized Indian Tribe, doing business as Salt River Materials Group, whose current mailing address is: P.O. Box 428, Clarkdale, AZ 86324.

The claim is located in the Mammoth Mining District, Pinal County, Arizona, and lies within a portion of Lot 6 of Section 18, Township 9 South, Range 18 East of the Gila and Salt River Meridian. The course of the claim is North to South.

The claim is marked by five substantial posts; one post at the location monument and one post at each corner. All monuments are appropriately labeled 1 ½" x 1 ½" wood posts extending 4 feet above the ground. The location monument is set inside the northwest corner of the claim, approximately 3.5 feet east of the West line and 3.5 feet south of the North line of the claim.

The is claim described as follows:

Commencing at a 1939 GLO brass cap at the southwest corner of said section 18; thence N88°59'39"E a distance of 3,277.98 feet along the south line of section 18; thence N00°00'00"W a distance of 1,521.93 feet to a post, the location monument; thence N45°00'00"W a distance of 5.00 feet to a post at the northwest corner of the claim and THE POINT OF BEGINNING; thence N89°27'12"E a distance of 660.19 feet to a post; thence S00°42'09"E a distance of 1,520.03 feet to a post; thence S88°59'39"W a distance of 660.37 feet to a post; thence N00°41'46"W a distance of 1,525.32 feet to THE POINT OF BEGINNING. Said claim has an area of 22.99 acres, half of the area according to the official plat(s) of the survey(s) of the said land(s), on file with the BLM.

This amended location is made for the purpose of correcting any defects which may exist in the original location or record thereof, hereby waiving no rights acquired under and by virtue of said original location. The original location notice is recorded in the Official Records of Pinal County Arizona, and filed with the Bureau of Land Management Arizona State Office as follows:

Claim Name White Cliffs 78 Date 5/24/2017 Pinal County Fee #

2017-057798

BLM AMC # AMC 445234

The undersigned agent claims the ground as described above and set forth on the attached map of White Cliffs 78 in Section 18, Township 9 South, Range 18 East of the Gila and Salt River Meridian.

Located and posted on the ground this  $AA \cap \emptyset$  day of March, 2019.

PHOENIX, ARIZONA

Locator

Phoenix Cement Company (Owner)

Martin T. Etcheverry, RLS (Agent)

RECEIVED

AMENDED PLACER MINING CLAIM

MAMMOTH MINING DISTRICT, PINAL COUNTY, ARIZONA

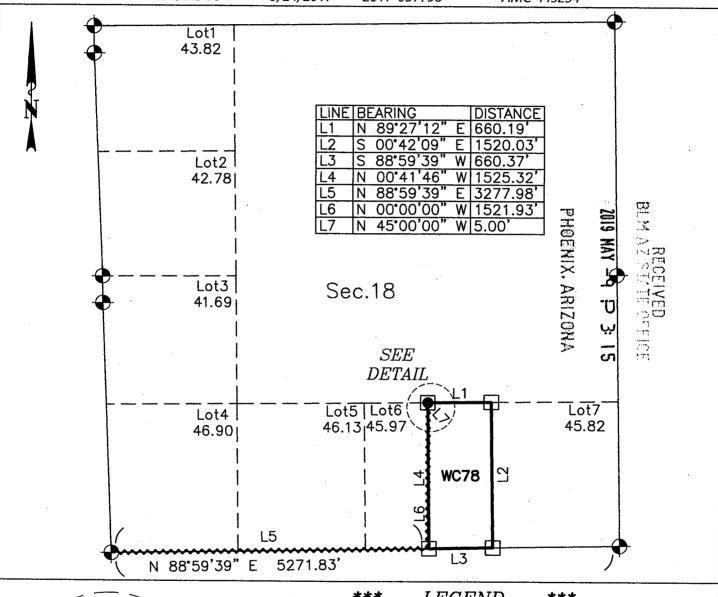
LOCATED IN A PORTION OF LOT 6, SECTION 18, TOWNSHIP 9 SOUTH, RANGE 18

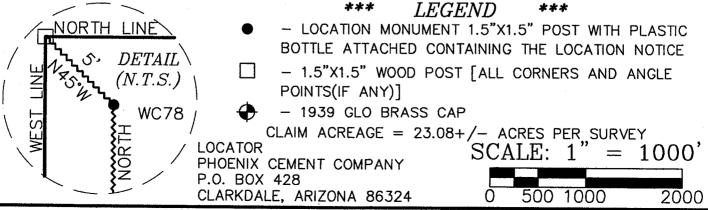
EAST OF THE GILA AND SALT RIVER MERIDIAN, ARIZONA

Original Claim Information:

 Claim Name
 Date
 Pinal County Fee #
 BLM AMC #

 White Cliffs 78
 5/24/2017
 2017-057798
 AMC 445234





# **Notice of Mining Location - Placer Claim**

Notice is hereby given that the **WHITE CLIFFS 78** placer mining claim has been located by Phoenix Cement Company, a Division of the Salt River Pima Maricopa Indian Community, a Federally-recognized Indian Tribe, doing business as Salt River Materials Group, whose current mailing address is: P.O. Box 428, Clarkdale, AZ 86324.

The claim is located in the Mammoth Mining District, Pinal County, Arizona, and lies within the southeast quarter of Section 18, Township 9 South, Range 18 East of the Gila and Salt River Meridian. The course of the claim is North to South.

The claim is marked by five substantial posts; one post at the location monument and one post at each corner. All monuments are appropriately labeled  $1\,\%$ " x  $1\,\%$ " wood posts extending 4 feet above the ground. The location monument is set inside the northwest corner of the claim, approximately 3.5 feet east of the West line and 3.5 feet south of the North line of the claim.

The claim is 1,320 feet or less in the North South direction and 660 feet or less in the East West direction and more particularly described as follows:

Commencing at a 1939 GLO brass cap at the southwest corner of said section 18, thence N88°59'39"E a distance of 3,253.48 feet along the south line of section 18 thence N00°00'00"W a distance of 1,306.14 feet to a post, the location monument, thence N45°00'00"W a distance of 5.00 feet to a post at the northwest corner of the claim and THE POINT OF BEGINNING; thence S01°57'14"E a distance of 1,309.72 feet thence N88°59'39"E a distance of 660.00 feet thence N01°57'10"W a distance of 1,311.22 feet to a post; thence S88°51'49"W a distance of 660.00 feet to THE POINT OF BEGINNING. Said claim has an area of 19.85 Acres+/- more or less.

The undersigned agent claims the ground as described above and set forth on the attached map of White Cliffs 78 in Section 18, Township 9 South, Range 18 East of the Gila and Salt River Meridian.

Located and posted on the ground this 24 day of May, 2017

Locator Phoenix Cement Company (Owner)

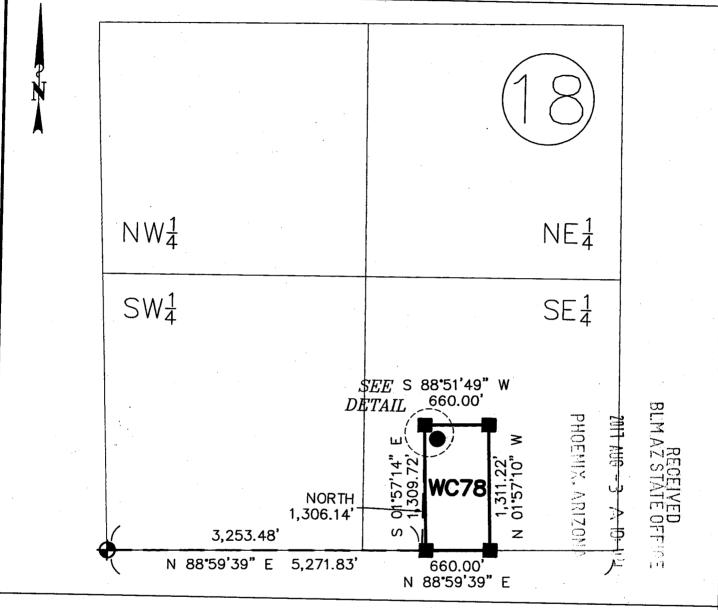
Martin T. Etcheverry, RLS (Agent)

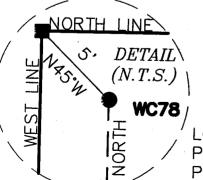
PLACER MINING CLAIM

MAMMOTH MINING DISTRICT, PINAL COUNTY, ARIZONA

LOCATED IN THE SE<sup>1</sup><sub>4</sub>, OF SECTION 18, TOWNSHIP 9 SOUTH, RANGE 18

EAST OF THE GILA AND SALT RIVER MERIDIAN, ARIZONA





\*\*\* LEGEND \*\*\*

- LOCATION MONUMENT 1.5"X1.5" POST WITH PLASTIC BOTTLE ATTACHED CONTAINING THE LOCATION NOTICE

- 1.5"X1.5" WOOD POST
- → − 1939 GLO BRASS CAP SW CORNER SECTION 18

CLAIM ACREAGE = 19.85+/- ACRES

LOCATOR
PHOENIX CEMENT COMPANY
P.O. BOX 428
CLARKDALE, ARIZONA 86324

SCALE: 1" = 1000' 0 500 1000 2000





DATE/TIME:

FEE NUMBER:

04/17/2019 1700

FEE:

\$9.00

PAGES:

2

2019-028766

#### Amended Notice of Mining Location - Placer Claim

Notice is hereby given that the **WHITE CLIFFS 79** placer mining claim has been located by Phoenix Cement Company, a Division of the Salt River Pima Maricopa Indian Community, a Federally-recognized Indian Tribe, doing business as Salt River Materials Group, whose current mailing address is: P.O. Box 428, Clarkdale, AZ 86324.

The claim is located in the Mammoth Mining District, Pinal County, Arizona, and lies within a portion of Lot 7 of Section 18, Township 9 South, Range 18 East of the Gila and Salt River Meridian. The course of the claim is North to South.

The claim is marked by five substantial posts; one post at the location monument and one post at each corner. All monuments are appropriately labeled 1 ½" x 1 ½" wood posts extending 4 feet above the ground. The location monument is set inside the northeast corner of the claim, approximately 3.5 feet west of the East line and 3.5 feet south of the North line of the claim.

The claim is described as follows:

Commencing at a 1939 GLO brass cap at the southwest corner of said section 18; thence N88°59'39"E a distance of 4,589.15 feet along the south line of section 18; thence N00°00'00"W a distance of 1,511.49 feet to a post, the location monument; thence N45°00'00"E a distance of 5.00 feet to a post at the northeast corner of the claim and THE POINT OF BEGINNING; thence S00°42'34"E a distance of 1,514.75 feet to a post; thence S88°59'39"W a distance of 658.09 feet to a post; thence N00°42'09"W a distance of 1,520.03 feet to a post; thence N89°27'12"E a distance of 657.90 feet to THE POINT OF BEGINNING. Said claim has an area of 22.91 acres, half of the area according to the official plat(s) of the survey(s) of the said land(s), on file with the BLM.

This amended location is made for the purpose of correcting any defects which may exist in the original location or record thereof, hereby waiving no rights acquired under and by virtue of said original location. The original location notice is recorded in the Official Records of Pinal County Arizona, and filed with the Bureau of Land Management Arizona State Office as follows:

Claim Name
White Cliffs 79

<u>Date</u> 5/24/2017

<u>Pinal County Fee #</u> 2017-057799

BLM AMC # AMC 445235

The undersigned agent claims the ground as described above and set forth on the attached map of White Cliffs 79 in Section 18, Township 9 South, Range 18 East of the Gila and Salt River Meridian.

Located and posted on the ground this 22nd

\_ day of March, 2019.

Locator

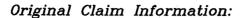
Phoenix Cement Company (Owner)

Martin T. Etcheverry, RLS (Agent)

d b- AVH GINT

BLM AZ STATE OFFICE RECEIVED

AMENDED PLACER MINING CLAIM MAMMOTH MINING DISTRICT, PINAL COUNTY, ARIZONA LOCATED IN A PORTION OF LOT 7, SECTION 18, TOWNSHIP 9 SOUTH, RANGE 18 EAST OF THE GILA AND SALT RIVER MERIDIAN. ARIZONA

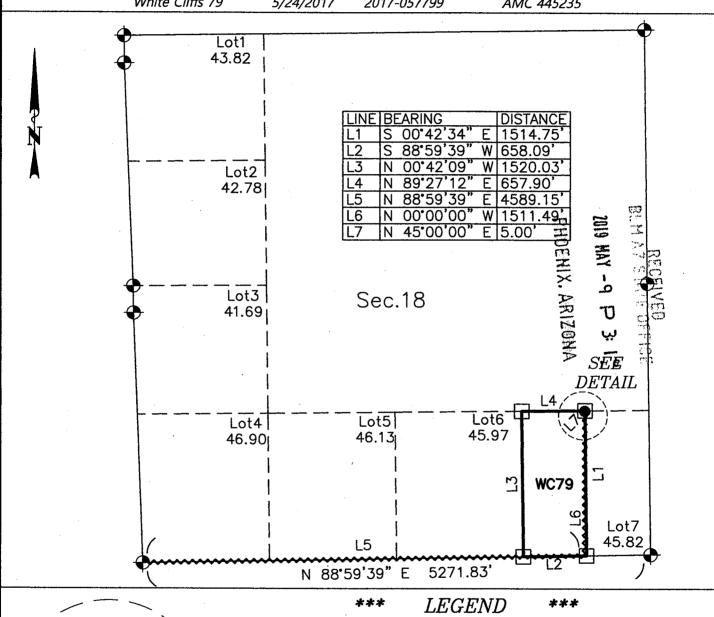


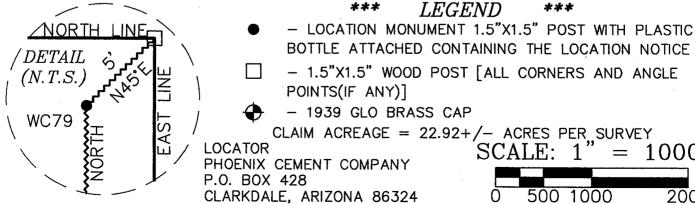
Claim Name White Cliffs 79 Date 5/24/2017 Pinal County Fee # 2017-057799

BLM AMC # AMC 445235

1000'

2000





## **Notice of Mining Location - Placer Claim**

Notice is hereby given that the **WHITE CLIFFS 79** placer mining claim has been located by Phoenix Cement Company, a Division of the Salt River Pima Maricopa Indian Community, a Federally-recognized Indian Tribe, doing business as Salt River Materials Group, whose current mailing address is: P.O. Box 428, Clarkdale, AZ 86324.

The claim is located in the Mammoth Mining District, Pinal County, Arizona, and lies within the southeast quarter of Section 18, Township 9 South, Range 18 East of the Gila and Salt River Meridian. The course of the claim is North to South.

The claim is marked by five substantial posts; one post at the location monument and one post at each corner. All monuments are appropriately labeled  $1\,\%$ " x  $1\,\%$ " wood posts extending 4 feet above the ground. The location monument is set inside the northeast corner of the claim, approximately 3.5 feet west of the East line and 3.5 feet south of the North line of the claim.

The claim is 1,320 feet or less in the North South direction and 660 feet or less in the East West direction and more particularly described as follows:

Commencing at a 1939 GLO brass cap at the southwest corner of said section 18, thence N88°59'39"E a distance of 4,566.35 feet along the south line of section 18 thence N00°00'00"W a distance of 1,309.27 feet to a post, the location monument, thence N45°00'00"E a distance of 5.00 feet to a post at the northeast corner of the claim and THE POINT OF BEGINNING; thence S88°51'49"W a distance of 660.00 feet to a post; thence S01°57'10"E a distance of 1,311.22 feet to a post; thence N88°59'39"E a distance of 660.00 feet to a post; thence N01°57'06"W a distance of 1,312.72 feet to THE POINT OF BEGINNING. Said claim has an area of 19.88 Acres+/more or less.

The undersigned agent claims the ground as described above and set forth on the attached map of White Cliffs 79 in Section 18, Township 9 South, Range 18 East of the Gila and Salt River Meridian.

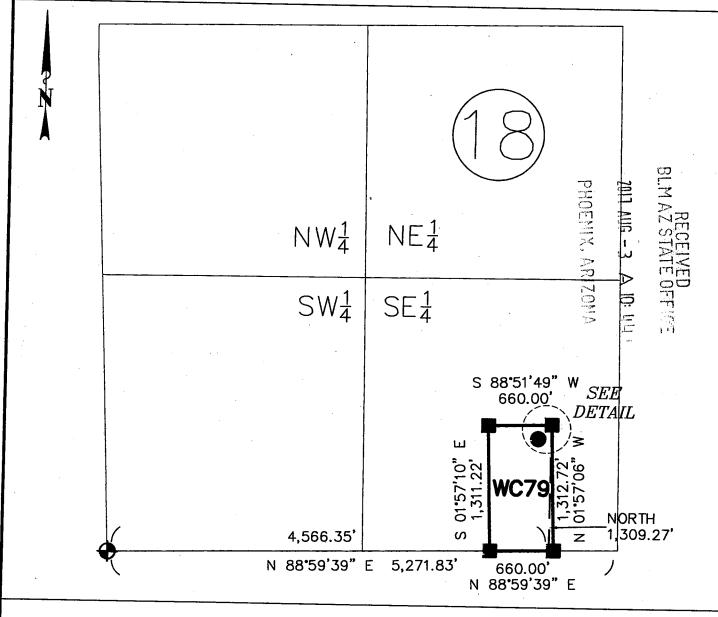
Located and posted on the ground this 24 day of May, 2017

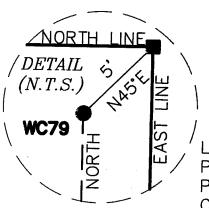
Locator
Phoenix Cement Company (Owner)

Martin T. Etcheverry, RLS (Agent)

PLACER MINING CLAIM

MAMMOTH MINING DISTRICT, PINAL COUNTY, ARIZONA
LOCATED IN THE SE<sup>1</sup><sub>4</sub>, OF SECTION 18, TOWNSHIP 9 SOUTH, RANGE 18
EAST OF THE GILA AND SALT RIVER MERIDIAN, ARIZONA





#### \*\*\* LEGEND \*\*\*

- LOCATION MONUMENT 1.5"X1.5" POST WITH PLASTIC BOTTLE ATTACHED CONTAINING THE LOCATION NOTICE
- 1.5"X1.5" WOOD POST
- 1939 GLO BRASS CAP SW CORNER SECTION 18

CLAIM ACREAGE = 19.88+/- ACRES

LOCATOR
PHOENIX CEMENT COMPANY
P.O. BOX 428
CLARKDALE, ARIZONA 86324

SCALE: 1" = 1000' 0 500 1000 2000

:4 (





DATE/TIME:

04/17/2019 1700

FEE:

\$9.00

PAGES:

2

FEE NUMBER:

2019-028767

#### **Amended Notice of Mining Location – Placer Claim**

Notice is hereby given that the **WHITE CLIFFS 80** placer mining claim has been located by Phoenix Cement Company, a Division of the Salt River Pima Maricopa Indian Community, a Federally-recognized Indian Tribe, doing business as Salt River Materials Group, whose current mailing address is: P.O. Box 428, Clarkdale, AZ 86324.

The claim is located in the Mammoth Mining District, Pinal County, Arizona, and lies within a portion of Lot 7 of Section 18, Township 9 South, Range 18 East of the Gila and Salt River Meridian. The course of the claim is North to South.

The claim is marked by five substantial posts; one post at the location monument and one post at each corner. All monuments are appropriately labeled 1 ½" x 1 ½" wood posts extending 4 feet above the ground. The location monument is set inside the northwest corner of the claim, approximately 3.5 feet east of the West line and 3.5 feet south of the North line of the claim.

The is claim described as follows:

Commencing at a 1939 GLO brass cap at the southwest corner of said section 18; thence N88°59'39"E a distance of 4,597.37 feet along the south line of section 18; thence N00°00'00"W a distance of 1,511.36 feet to a post, the location monument; thence N45°00'00"W a distance of 5.00 feet to a post at the northwest corner of the claim and THE POINT OF BEGINNING; thence N89°27'12"E a distance of 659.05 feet to a post; thence S00°42'59"E a distance of 1,509.46 feet to a brass cap; thence S88°59'39"W a distance of 660.39 feet to a post; thence N00°39'57"W a distance of 1,514.75 feet to THE POINT OF BEGINNING. Said claim has an area of 22.91 acres, half of the area according to the official plat(s) of the survey(s) of the said land(s), on file with the BLM.

This amended location is made for the purpose of correcting any defects which may exist in the original location or record thereof, hereby waiving no rights acquired under and by virtue of said original location. The original location notice is recorded in the Official Records of Pinal County Arizona, and filed with the Bureau of Land Management Arizona State Office as follows:

Claim Name
White Cliffs 80

Date 5/24/2017

<u>Pinal County Fee #</u> 2017-057800

BLM AMC # AMC 445236

The undersigned agent claims the ground as described above and set forth on the attached map of White Cliffs 80 in Section 18, Township 9 South, Range 18 East of the Gila and Salt River Meridian.

Located and posted on the ground this 22 nd day of March, 2019.

PHOENIX, ARIZONA

Locator

Phoenix Cement Company (Owner)

Martin T. Etcheverry, RLS (Agent) 01 : E d b - LVW 6107

BLM AZ STATE OFFICE RECEIVED

AMENDED PLACER MINING CLAIM

MAMMOTH MINING DISTRICT, PINAL COUNTY, ARIZONA

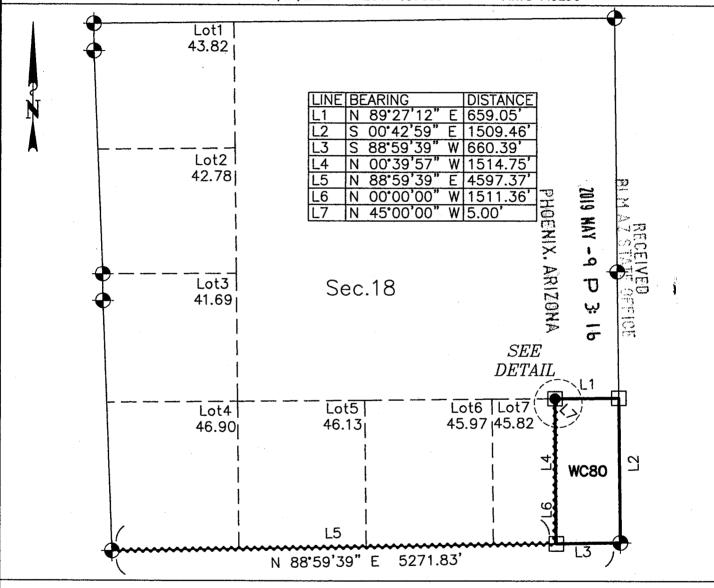
LOCATED IN A PORTION OF LOT 7, SECTION 18, TOWNSHIP 9 SOUTH, RANGE 18

EAST OF THE GILA AND SALT RIVER MERIDIAN, ARIZONA

Original Claim Information:

 Claim Name
 Date
 Pinal County Fee #
 BLM AMC #

 White Cliffs 80
 5/24/2017
 2017-057800
 AMC 445236





# **Notice of Mining Location - Placer Claim**

Notice is hereby given that the **WHITE CLIFFS 80** placer mining claim has been located by Phoenix Cement Company, a Division of the Salt River Pima Maricopa Indian Community, a Federally-recognized Indian Tribe, doing business as Salt River Materials Group, whose current mailing address is: P.O. Box 428, Clarkdale, AZ 86324.

The claim is located in the Mammoth Mining District, Pinal County, Arizona, and lies within the southeast quarter of Section 18, Township 9 South, Range 18 East of the Gila and Salt River Meridian. The course of the claim is North to South.

The claim is marked by five substantial posts; one post at the location monument and one post at each corner. All monuments are appropriately labeled  $1\,\%$ " x  $1\,\%$ " wood posts extending 4 feet above the ground. The location monument is set inside the northwest corner of the claim, approximately 3.5 feet east of the West line and 3.5 feet south of the North line of the claim.

The claim is 1,320 feet or less in the North South direction and 660 feet or less in the East West direction and more particularly described as follows:

Commencing at a 1939 GLO brass cap at the southwest corner of said section 18, thence N88°59'39"E a distance of 4,573.42 feet along the south line of section 18 thence N00°00'00"E a distance of 1,309.15 feet to a post, the location monument, thence N45°00'00"W a distance of 5.00 feet to a post at the northwest corner of the claim and THE POINT OF BEGINNING; thence S01°57'06"E a distance of 1,312.72 feet to a post; thence N88°59'39"E a distance of 657.23 feet to a post; thence N01°49'48"W a distance of 1,314.18 feet to a post; thence S88°51'49"W a distance of 660.00 feet to THE POINT OF BEGINNING. Said claim has an area of 19.86 Acres+/-more or less.

The undersigned agent claims the ground as described above and set forth on the attached map of White Cliffs 80 in Section 18, Township 9 South, Range 18 East of the Gila and Salt River Meridian.

Located and posted on the ground this 24th day of May, 2017

Locator Phoenix Cement Company (Owner)

Martin T. Etcheverry, RLS (Agent)

# AMGUUS23

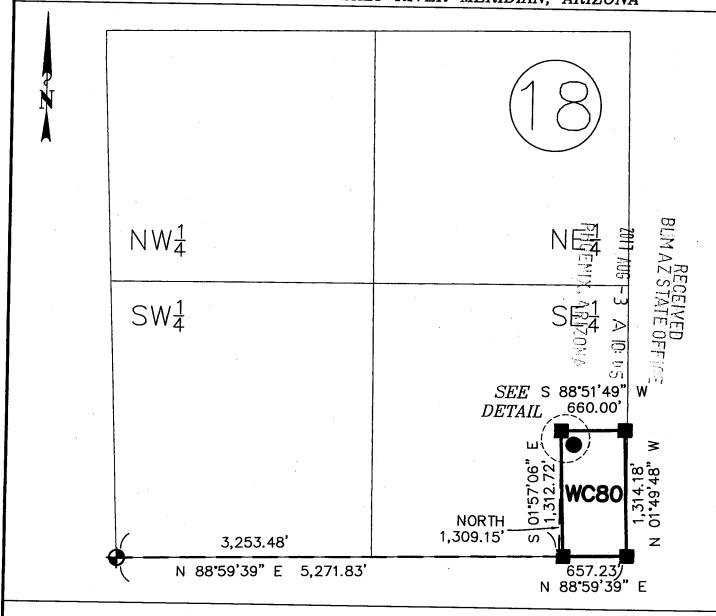
# WHITE CLIFFS 86

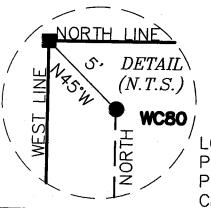
PLACER MINING CLAIM

MAMMOTH MINING DISTRICT, PINAL COUNTY, ARIZONA

LOCATED IN THE SE4, OF SECTION 18, TOWNSHIP 9 SOUTH, RANGE 18

EAST OF THE GILA AND SALT RIVER MERIDIAN, ARIZONA





#### \*\*\* LEGEND \*\*\*

- LOCATION MONUMENT 1.5"X1.5" POST WITH PLASTIC BOTTLE ATTACHED CONTAINING THE LOCATION NOTICE
- - 1.5"X1.5" WOOD POST
- 1939 GLO BRASS CAP SW CORNER SECTION 18

CLAIM ACREAGE = 19.86+/- ACRES

LOCATOR
PHOENIX CEMENT COMPANY
P.O. BOX 428
CLARKDALE, ARIZONA 86324

SCALE: 1" = 1000'
0 500 1000 2000





DATE/TIME:

FEE NUMBER:

04/17/2019 1700

FEE:

\$9.00

2

PAGES:

2019-028768

When recorded, Mail to: Robert Prouty Phoenix Cement Company P.O. Box 428 Clarkdale, AZ 86324

#### Amended Notice of Mining Location - Placer Claim

Notice is hereby given that the **WHITE CLIFFS 81** placer mining claim has been located by Phoenix Cement Company, a Division of the Salt River Pima Maricopa Indian Community, a Federally-recognized Indian Tribe, doing business as Salt River Materials Group, whose current mailing address is: P.O. Box 428, Clarkdale, AZ 86324.

The claim is located in the Mammoth Mining District, Pinal County, Arizona, and lies within the southwest quarter of Section 17, Township 9 South, Range 18 East of the Gila and Salt River Meridian. The course of the claim is North to South.

The claim is marked by five substantial posts; one post at the location monument and one post at each corner. All monuments are appropriately labeled 1 ½" x 1 ½" wood posts extending 4 feet above the ground. The location monument is set inside the northeast corner of the claim, approximately 3.5 feet west of the East line and 3.5 feet south of the North line of the claim.

The claim is 1,320 feet in the South-North direction and 660 feet in the East-West direction being the W1/2 of the SW1/4 of the SW1/4 of said section 17, having an area of 20.00 acres more or less.

This amended location is made for the purpose of correcting any defects which may exist in the original location or record thereof, hereby waiving no rights acquired under and by virtue of said original location. The original location notice is recorded in the Official Records of Pinal County Arizona, and filed with the Bureau of Land Management Arizona State Office as follows:

Claim Name
White Cliffs 81

<u>Date</u> 5/24/2017

<u>Pinal County Fee #</u> 2017-057801

BLM AMC # AMC 445237

The undersigned agent claims the ground as described above and set forth on the attached map of White Cliffs 81 in Section 17, Township 9 South, Range 18 East of the Gila and Salt River Meridian.

Located and posted on the ground this 22nd

day of March, 2019.

Locator

Phoenix Cement Company (Owner)

Martin T. Etcheverry, RLS (Agent)

PHOENIX, ARIZONA

3019 MAY -9 P 3: 16

BFW VZ SIVIE OELICE BEGEIAED

AMENDED PLACER MINING CLAIM

MAMMOTH MINING DISTRICT, PINAL COUNTY, ARIZONA

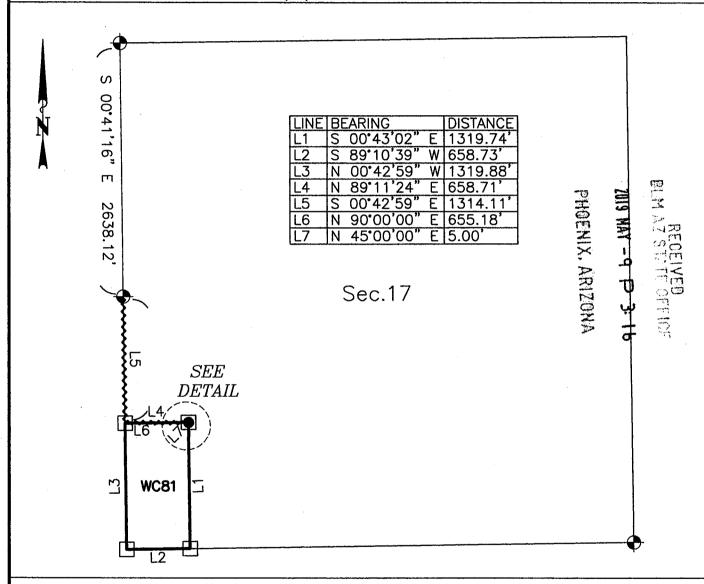
LOCATED IN THE W1/2 OF THE SW1/4 OF THE SW1/4, SECTION 17, TOWNSHIP 9

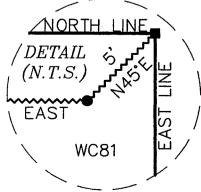
SOUTH, RANGE 18 EAST OF THE GILA AND SALT RIVER MERIDIAN, ARIZONA

Original Claim Information:

Claim Name White Cliffs 81 <u>Date</u> 5/24/2017 Pinal County Fee # 2017-057801

BLM AMC # AMC 445237





#### \*\*\* LEGEND \*\*\*

- LOCATION MONUMENT 1.5"X1.5" POST WITH PLASTIC BOTTLE ATTACHED CONTAINING THE LOCATION NOTICE
- - 1.5"X1.5" WOOD POST [ALL CORNERS AND ANGLE POINTS(IF ANY)]
  - 1939 GLO BRASS CAP

CLAIM ACREAGE = 20.00+/- ACRES

LOCATOR
PHOENIX CEMENT COMPANY
P.O. BOX 428
CLARKDALE, ARIZONA 86324

SCALE: 1" = 1000'

2000

500 1000

# **Notice of Mining Location - Placer Claim**

Notice is hereby given that the **WHITE CLIFFS 81** placer mining claim has been located by Phoenix Cement Company, a Division of the Salt River Pima Maricopa Indian Community, a Federally-recognized Indian Tribe, doing business as Salt River Materials Group, whose current mailing address is: P.O. Box 428, Clarkdale, AZ 86324.

The claim is located in the Mammoth Mining District, Pinal County, Arizona, and lies within the southeast quarter of Section 18, the southwest quarter of Section 17, and the northwest quarter of Section 20, Township 9 South, Range 18 East of the Gila and Salt River Meridian. The course of the claim is North to South.

The claim is marked by five substantial posts; one post at the location monument and one post at each corner. All monuments are appropriately labeled  $1\,\%$ " x  $1\,\%$ " wood posts extending 4 feet above the ground. The location monument is set inside the northeast corner of the claim, approximately 3.5 feet west of the East line and 3.5 feet south of the North line of the claim.

The claim is 1,320 feet or less in the North South direction and 660 feet or less in the East West direction and more particularly described as follows:

Commencing at a 1939 GLO brass cap at the west quarter corner of said section 17, thence S00°42'59"E a distance of 1,506.17 feet along the west line of section 17 thence N90°00'00"E a distance of 630.91 feet to a post, the location monument, thence N45°00'00"E a distance of 5.00 feet to a post at the northeast corner of the claim and THE POINT OF BEGINNING; thence S88°51'49"W a distance of 660.00 feet to a post; thence S01°49'48"E a distance of 1,314.18 feet to a post; thence N88°59'27"E a distance of 660.00 feet to a post; thence N01°49'45"W a distance of 1,315.65 feet to THE POINT OF BEGINNING. Said claim has an area of 19.92 Acres+/-more or less.

The undersigned agent claims the ground as described above and set forth on the attached map of White Cliffs 81 in Section 18, Section 17, and Section 20, Township 9 South, Range 18 East of the Gila and Salt River Meridian.

Located and posted on the ground this day of May, 2017

Locator Phoenix Cement Company (Owner)

Martin T. Etcheverry, RLS (Agent)

Martin T. Etcheverry, RLS (Agent)

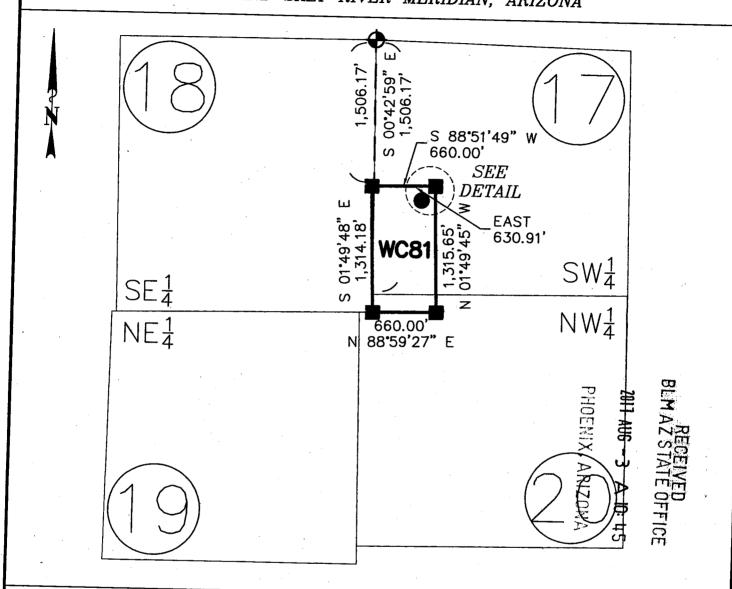
PLACER MINING CLAIM

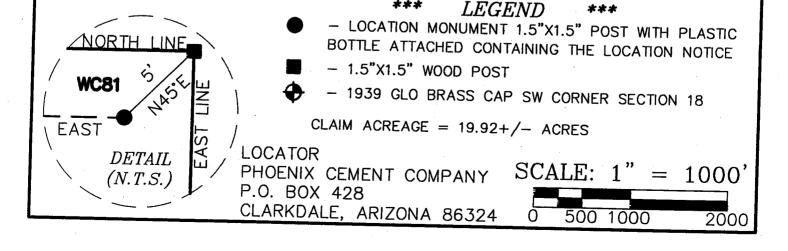
MAMMOTH MINING DISTRICT, PINAL COUNTY, ARIZONA

LOCATED IN THE SE<sup>1</sup><sub>4</sub>, OF SECTION 18, THE SW<sup>1</sup><sub>4</sub> OF SECTION 17, AND

THE NW<sup>1</sup><sub>4</sub> OF SECTION 20, TOWNSHIP 9 SOUTH, RANGE 18 EAST OF THE

GILA AND SALT RIVER MERIDIAN, ARIZONA





# **Notice of Mining Location - Placer Claim**

Notice is hereby given that the **WHITE CLIFFS 82** placer mining claim has been located by Phoenix Cement Company, a Division of the Salt River Pima Maricopa Indian Community, a Federally-recognized Indian Tribe, doing business as Salt River Materials Group, whose current mailing address is: P.O. Box 428, Clarkdale, AZ 86324.

The claim is located in the Mammoth Mining District, Pinal County, Arizona, and lies within the southwest quarter of Section 17 and the northwest quarter of Section 20, Township 9 South, Range 18 East of the Gila and Salt River Meridian. The course of the claim is North to South.

The claim is marked by five substantial posts; one post at the location monument and one post at each corner. All monuments are appropriately labeled 1 %" x 1 %" wood posts extending 4 feet above the ground. The location monument is set inside the northwest corner of the claim, approximately 3.5 feet east of the West line and 3.5 feet south of the North line of the claim.

The claim is 1,320 feet or less in the North South direction and 660 feet or less in the East West direction and more particularly described as follows:

Commencing at a 1939 GLO brass cap at the west quarter corner of said section 17, thence S00°42'59"E a distance of 1,506.17 feet along the west line of section 17 thence N90°00'00"E a distance of 637.98 feet to a post, the location monument, thence N45°00'00"W a distance of 5.00 feet to a post at the northwest corner of the claim and THE POINT OF BEGINNING; thence S01°49'45"E a distance of 1,315.65 feet to a post; thence N88°59'29"E a distance of 660.00 feet to a post; thence N01°49'42"W a distance of 1,317.13 feet to a post; thence S88°51'49"W a distance of 660.00 feet to THE POINT OF BEGINNING. Said claim has an area of 19.94 Acres+/-more or less.

The undersigned agent claims the ground as described above and set forth on the attached map of White Cliffs 82 in Section 17 and Section 20, Township 9 South, Range 18 East of the Gila and Salt River Meridian.

Located and posted on the ground this day of May, 2017

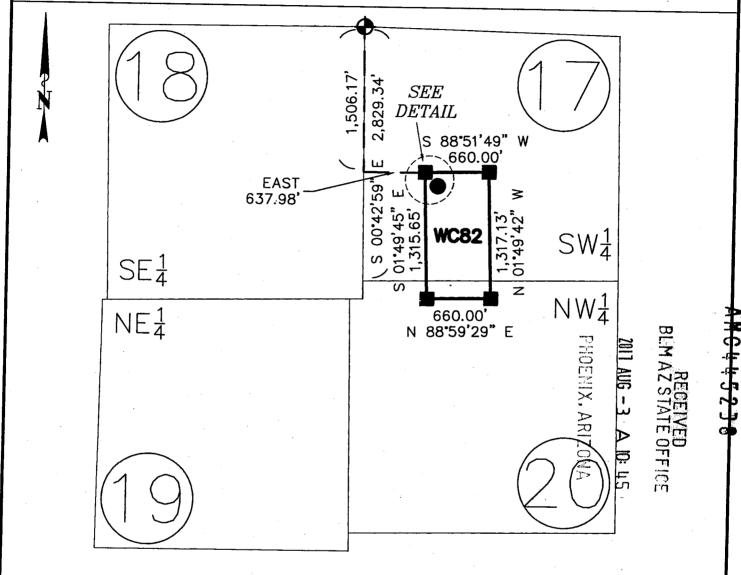
Locator Phoenix Cement Company (Owner)

Martin T. Etcheverry, RLS (Agent)

## WHITE CLIFFS 8-

PLACER MINING CLAIM

MAMMOTH MINING DISTRICT, PINAL COUNTY, ARIZONA
LOCATED IN THE SW4, OF SECTION 17, AND THE NW4, OF SECTION 20,
TOWNSHIP 9 SOUTH, RANGE 18 EAST OF THE GILA AND SALT RIVER
MERIDIAN, ARIZONA





### 

- LOCATION MONUMENT 1.5"X1.5" POST WITH PLASTIC BOTTLE ATTACHED CONTAINING THE LOCATION NOTICE
- - 1.5"X1.5" WOOD POST
- → 1939 GLO BRASS CAP W1/4 CORNER SECTION 17

CLAIM ACREAGE = 19.94+/- ACRES

LOCATOR
PHOENIX CEMENT COMPANY
P.O. BOX 428
CLARKDALE, ARIZONA 86324

# **Notice of Mining Location - Placer Claim**

Notice is hereby given that the **WHITE CLIFFS 83** placer mining claim has been located by Phoenix Cement Company, a Division of the Salt River Pima Maricopa Indian Community, a Federally-recognized Indian Tribe, doing business as Salt River Materials Group, whose current mailing address is: P.O. Box 428, Clarkdale, AZ 86324.

The claim is located in the Mammoth Mining District, Pinal County, Arizona, and lies within the southwest quarter of Section 17, and the northwest quarter of Section 20, Township 9 South, Range 18 East of the Gila and Salt River Meridian. The course of the claim is North to South.

The claim is marked by five substantial posts; one post at the location monument and one post at each corner. All monuments are appropriately labeled  $1\,\%$ " x  $1\,\%$ " wood posts extending 4 feet above the ground. The location monument is set inside the northeast corner of the claim, approximately 3.5 feet west of the East line and 3.5 feet south of the North line of the claim.

The claim is 1,320 feet or less in the North South direction and 660 feet or less in the East West direction and more particularly described as follows:

Commencing at a 1939 GLO brass cap at the west quarter corner of said section 17, thence S00°42'59"E a distance of 1,479.99 feet along the west line of section 17 thence N90°00'00"E a distance of 1,950.98 feet to a post, the location monument, thence N45°00'00"E a distance of 5.00 feet to a post at the northeast corner of the claim and THE POINT OF BEGINNING; thence S88°51'49"W a distance of 660.00 feet to a post; thence S01°49'42"E a distance of 1,317.12 feet to a post; thence N88°59'29"E a distance of 660.00 feet to a post; thence N01°49'39"W a distance of 1,318.60 feet to THE POINT OF BEGINNING. Said claim has an area of 19.97 Acres+/more or less.

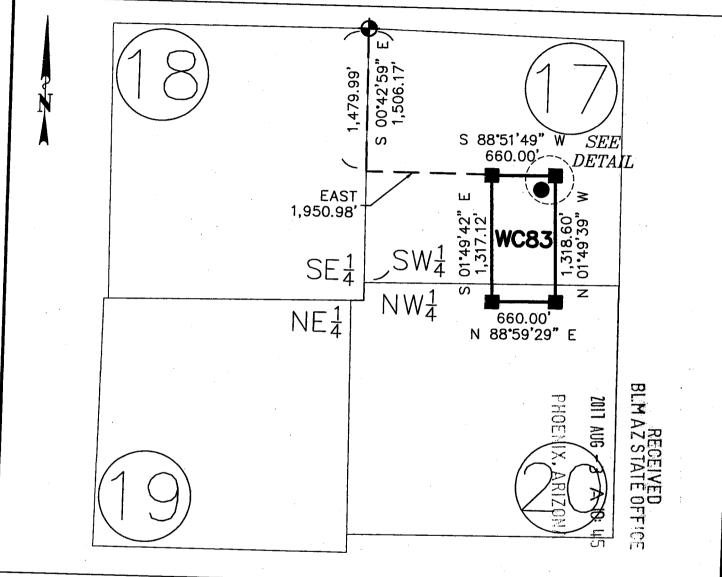
PLACER MINING CLAIM

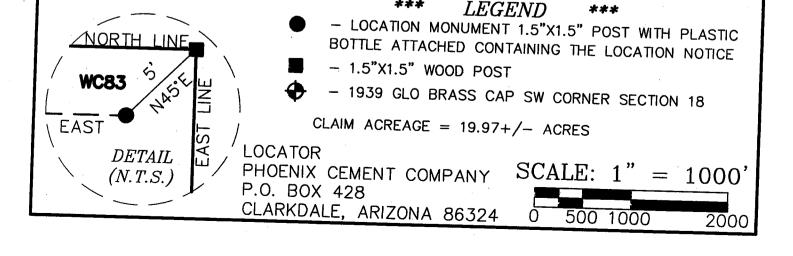
MAMMOTH MINING DISTRICT, PINAL COUNTY, ARIZONA

LOCATED IN THE SW<sup>1</sup><sub>4</sub>, OF SECTION 17 AND THE NW<sup>1</sup><sub>4</sub> OF SECTION 20,

TOWNSHIP 9 SOUTH, RANGE 18 EAST OF THE GILA AND SALT RIVER

MERIDIAN, ARIZONA





# **Notice of Mining Location - Placer Claim**

Notice is hereby given that the **WHITE CLIFFS 84** placer mining claim has been located by Phoenix Cement Company, a Division of the Salt River Pima Maricopa Indian Community, a Federally-recognized Indian Tribe, doing business as Salt River Materials Group, whose current mailing address is: P.O. Box 428, Clarkdale, AZ 86324.

The claim is located in the Mammoth Mining District, Pinal County, Arizona, and lies within the southwest quarter of Section 17 and the northwest quarter of Section 20, Township 9 South, Range 18 East of the Gila and Salt River Meridian. The course of the claim is North to South.

The claim is marked by five substantial posts; one post at the location monument and one post at each corner. All monuments are appropriately labeled  $1\,\%$ " x  $1\,\%$ " wood posts extending 4 feet above the ground. The location monument is set inside the northwest corner of the claim, approximately 3.5 feet east of the West line and 3.5 feet south of the North line of the claim.

The claim is 1,320 feet or less in the North South direction and 660 feet or less in the East West direction and more particularly described as follows:

Commencing at a 1939 GLO brass cap at the west quarter corner of said section 17, thence S00°42'59"E a distance of 1,480.00 feet along the west line of section 17 thence N90°00'00"E a distance of 1,958.05 feet to a post, the location monument, thence N45°00'00"W a distance of 5.00 feet to a post at the northwest corner of the claim and THE POINT OF BEGINNING; thence S01°49'39"E a distance of 1,318.59 feet to a post; thence N88°59'29"E a distance of 626.31 feet to a post; thence N00°21'52"W a distance of 1,320.00 feet to a post; thence S88°51'52"W a distance of 660.00 feet to THE POINT OF BEGINNING. Said claim has an area of 19.48 Acres+/-more or less.

The undersigned agent claims the ground as described above and set forth on the attached map of White Cliffs 84 in Section 17 and Section 20, Township 9 South, Range 18 East of the Gila and Salt River Meridian.

Located and posted on the ground this 24 day of May, 2017

Locator

Phoenix Cement Company (Owner)

Martin T. Etcheverry, RLS (Agent)

# WHITE CLIFFS 8.

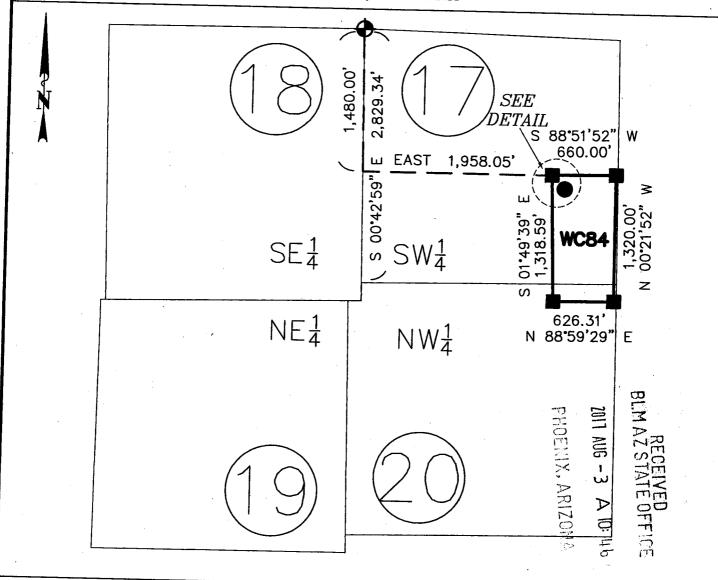
PLACER MINING CLAIM

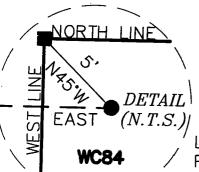
MAMMOTH MINING DISTRICT, PINAL COUNTY, ARIZONA

LOCATED IN THE SW4, OF SECTION 17, AND THE NW4, OF SECTION 20,

TOWNSHIP 9 SOUTH, RANGE 18 EAST OF THE GILA AND SALT RIVER

MERIDIAN, ARIZONA





- LOCATION MONUMENT 1.5"X1.5" POST WITH PLASTIC BOTTLE ATTACHED CONTAINING THE LOCATION NOTICE
- - 1.5"X1.5" WOOD POST
- → 1939 GLO BRASS CAP W1/4 CORNER SECTION 17

CLAIM ACREAGE = 19.48+/- ACRES

LOCATOR
PHOENIX CEMENT COMPANY
P.O. BOX 428
CLARKDALE, ARIZONA 86324



OFFICIAL RECORDS OF
PINAL COUNTY RECORDER
Virginia Ross

DATE/TIME:

04/17/2019 1700

FEE:

\$9.00

PAGES:

FEE NUMBER:

2 2019-028769

Robert Prouty Phoenix Cement Company P.O. Box 428

When recorded, Mail to:

Clarkdale, AZ 86324

### Amended Notice of Mining Location - Placer Claim

Notice is hereby given that the **WHITE CLIFFS 85** placer mining claim has been located by Phoenix Cement Company, a Division of the Salt River Pima Maricopa Indian Community, a Federally-recognized Indian Tribe, doing business as Salt River Materials Group, whose current mailing address is: P.O. Box 428, Clarkdale, AZ 86324.

The claim is located in the Mammoth Mining District, Pinal County, Arizona, and lies within a portion of Lot 6 of Section 19, Township 9 South, Range 18 East of the Gila and Salt River Meridian. The course of the claim is South to North.

The claim is marked by five substantial posts; one post at the location monument and one post at each corner. All monuments are appropriately labeled 1 ½" x 1 ½" wood posts extending 4 feet above the ground. The location monument is set inside the southeast corner of the claim, approximately 3.5 feet west of the East line and 3.5 feet north of the South line of the claim.

The claim is described as follows:

Commencing at a 1939 GLO brass cap at the northwest corner of said section 19, thence N88°59'39"E a distance of 613.40 feet along the north line of section 19; thence S00°00'00"E a distance of 1,286.97 feet to a post, the location monument; thence S45°00'00"E a distance of 5.00 feet to a post at the southeast corner of the claim and THE POINT OF BEGINNING; thence S89°20'02"W a distance of 649.80 feet to a post; thence N01°27'53"E a distance of 1,287.71 feet to a brass cap, thence N88°59'39"E a distance of 641.90 feet to a post; thence S01°06'28"W a distance of 1,291.25 feet to THE POINT OF BEGINNING. Said claim has an area of 19.24 acres, half of the area according to the official plat(s) of the survey(s) of the said land(s), on file with the BLM.

This amended location is made for the purpose of correcting any defects which may exist in the original location or record thereof, hereby waiving no rights acquired under and by virtue of said original location. The original location notice is recorded in the Official Records of Pinal County Arizona, and filed with the Bureau of Land Management Arizona State Office as follows:

Claim Name
White Cliffs 85

<u>Date</u> 5/30/2017

<u>Pinal County Fee #</u> 2017-057805

BLM AMC # AMC 445241

The undersigned agent claims the ground as described above and set forth on the attached map of White Cliffs 85 in Section 19, Township 9 South, Range 18 East of the Gila and Salt River Meridian.

Located and posted on the ground this 22nd

\_ day of March, 2019.

PHOENIX, ARIZONA

Locator

Phoenix Cement Company (Owner)

Martin T. Etcheverry, RLS (Agent)

1019 MAY -9 P 3: 16

BLM AZ STATE OFFICE

AMENDED PLACER MINING CLAIM

MAMMOTH MINING DISTRICT, PINAL COUNTY, ARIZONA

LOCATED IN A PORTION OF LOT 6, SECTION 19, TOWNSHIP 9 SOUTH, RANGE 18

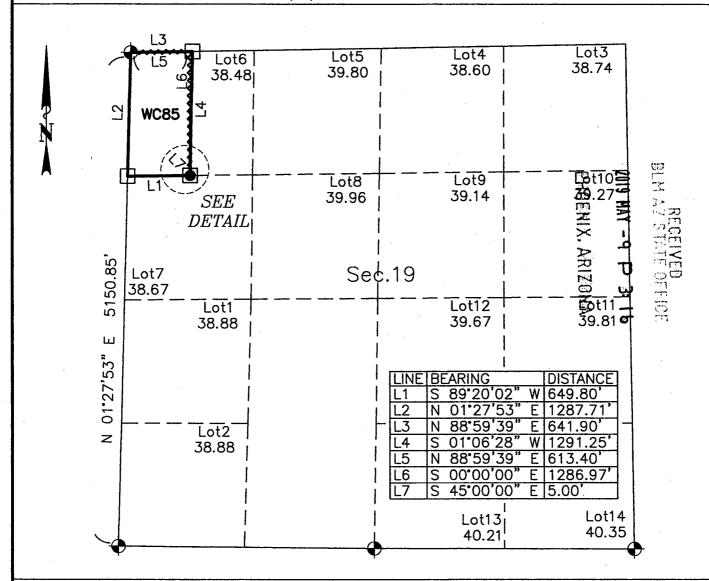
EAST OF THE GILA AND SALT RIVER MERIDIAN, ARIZONA

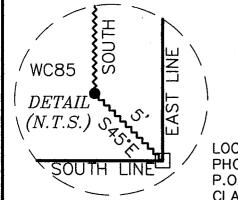
Original Claim Information:

Claim Name White Cliffs 85 <u>Date</u> 5/30/2017

Pinal County Fee # 2017-057805

BLM AMC # AMC 445241



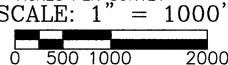


#### \*\*\* LEGEND \*\*\*

- LOCATION MONUMENT 1.5"X1.5" POST WITH PLASTIC BOTTLE ATTACHED CONTAINING THE LOCATION NOTICE
- 1.5"X1.5" WOOD POST [ALL CORNERS AND ANGLE POINTS(IF ANY)]
- 1939 GLO BRASS CAP

CLAIM ACREAGE = 19.11+/- ACRES PER SURVEY

LOCATOR
PHOENIX CEMENT COMPANY
P.O. BOX 428
CLARKDALE, ARIZONA 86324



# **Notice of Mining Location - Placer Claim**

Notice is hereby given that the **WHITE CLIFFS 85** placer mining claim has been located by Phoenix Cement Company, a Division of the Salt River Pima Maricopa Indian Community, a Federally-recognized Indian Tribe, doing business as Salt River Materials Group, whose current mailing address is: P.O. Box 428, Clarkdale, AZ 86324.

The claim is located in the Mammoth Mining District, Pinal County, Arizona, and lies within the northwest quarter and southeast quarter of Section 19, Township 9 South, Range 18 East of the Gila and Salt River Meridian. The course of the claim is North to South.

The claim is marked by five substantial posts; one post at the location monument and one post at each corner. All monuments are appropriately labeled  $1\,\%$ " x  $1\,\%$ " wood posts extending 4 feet above the ground. The location monument is set inside the southeast corner of the claim, approximately 3.5 feet west of the East line and 3.5 feet north of the South line of the claim.

The claim is 1,320 feet or less in the North South direction and 660 feet or less in the East West direction and more particularly described as follows:

Commencing at a 1939 GLO brass cap at the northwest corner of said section 19, thence N88°59'39"E a distance of 625.21 feet along the north line of section 24 thence S00°00'00"E a distance of 1,261.97 feet to a post, the location monument, thence S45°00'00"E a distance of 5.00 feet to a post at the southeast corner of the claim and THE POINT OF BEGINNING; thence N01°21'10"E a distance of 1,266.44 feet to a post; thence S88°59'39"W a distance of 658.65 feet 1939 GLO brass cap at the northwest corner of said section 19, thence S01°23'14"W a distance of 1,278.10 feet to a post; thence N87°59'07"E a distance of 660.00 feet to THE POINT OF BEGINNING. Said claim has an area of 19.23 Acres+/- more or less.

The undersigned agent claims the ground as described above and set forth on the attached map of White Cliffs 85 in Section 19, Township 9 South, Range 18 East of the Gila and Salt Rivero Meridian.

Located and posted on the ground this  $30^{th}$  day of May, 2017

Locator

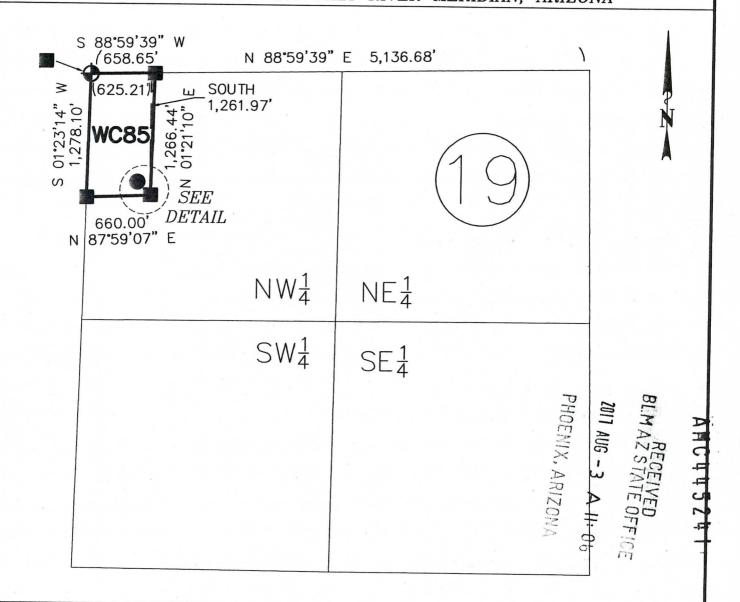
Phoenix Cement Company (Owner)

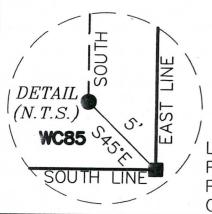
Martin T. Etcheverry, RS (Agent)

3-3 A II: OB

PLACER MINING CLAIM

MAMMOTH MINING DISTRICT, PINAL COUNTY, ARIZONA LOCATED IN THE  $NW_{4}^{1}$ , OF SECTION 19, TOWNSHIP 9 SOUTH, RANGE 18 EAST OF THE GILA AND SALT RIVER MERIDIAN, ARIZONA





#### \*\*\* LEGEND \*\*\*

- LOCATION MONUMENT 1.5"X1.5" POST WITH PLASTIC BOTTLE ATTACHED CONTAINING THE LOCATION NOTICE
- 1.5"X1.5" WOOD POST
- 🔷 1939 GLO BRASS CAP NW CORNER SECTION 19

CLAIM ACREAGE = 19.23+/- ACRES

LOCATOR
PHOENIX CEMENT COMPANY
P.O. BOX 428
CLARKDALE, ARIZONA 86324





DATE/TIME:

04/17/2019 1700

FEE:

\$9.00

PAGES:

2

FEE NUMBER:

2019-028770

#### Notice of Mining Location - Placer Claim

Notice is hereby given that the **WHITE CLIFFS 86** placer mining claim has been located by Phoenix Cement Company, a Division of the Salt River Pima Maricopa Indian Community, a Federally-recognized Indian Tribe, doing business as Salt River Materials Group, whose current mailing address is: P.O. Box 428, Clarkdale, AZ 86324.

The claim is located in the Mammoth Mining District, Pinal County, Arizona, and lies within a portion of Lot 6 of Section 19, Township 9 South, Range 18 East of the Gila and Salt River Meridian. The course of the claim is South to North.

The claim is marked by five substantial posts; one post at the location monument and one post at each corner. All monuments are appropriately labeled 1 ½" x 1 ½" wood posts extending 4 feet above the ground. The location monument is set inside the southwest corner of the claim, approximately 3.5 feet east of the West line and 3.5 feet north of the South line of the claim.

The claim is described as follows:

Commencing at a 1939 GLO brass cap at the northwest corner of said section 19; thence N88°59'39"E a distance of 620.47 feet along the north line of section 19; thence S00°00'00"E a distance of 1,287.10 feet to a post, the location monument; thence S45°00'00"W a distance of 5.00 feet to a post at the southwest corner of the claim and THE POINT OF BEGINNING; thence N01°06'28"E a distance of 1,291.25 feet to a post; thence N88°59'39"E a distance of 639.97 feet to a post; thence S00°45'02"W a distance of 1,294.82 feet to a post; thence S89°20'02"W a distance of 647.91 feet to THE POINT OF BEGINNING. Said claim has an area of 19.24 acres, half of the area according to the official plat(s) of the survey(s) of the said land(s), on file with the BLM.

This amended location is made for the purpose of correcting any defects which may exist in the original location or record thereof, hereby waiving no rights acquired under and by virtue of said original location. The original location notice is recorded in the Official Records of Pinal County Arizona, and filed with the Bureau of Land Management Arizona State Office as follows:

Claim Name
White Cliffs 86

<u>Date</u> 5/30/2017

<u>Pinal County Fee #</u> 2017-057806

BLM AMC # AMC 445242

The undersigned agent claims the ground as described above and set forth on the attached map of White Cliffs 86 in Section 19, Township 9 South, Range 18 East of the Gila and Salt River Meridian.

Located and posted on the ground this 220

day of March, 2019.

PHOENIX, ARIZONA

Locator

Phoenix Cement Company (Owner)

Mot Galling

fartin T. Etcheverry, RLS (Agent) 10 11V18 ZV 1178

RECEIVED

AMENDED PLACER MINING CLAIM MAMMOTH MINING DISTRICT, PINAL COUNTY, ARIZONA LOCATED IN A PORTION OF LOT 6, SECTION 19, TOWNSHIP 9 SOUTH, RANGE 18 EAST OF THE GILA AND SALT RIVER MERIDIAN, ARIZONA

Original Claim Information:

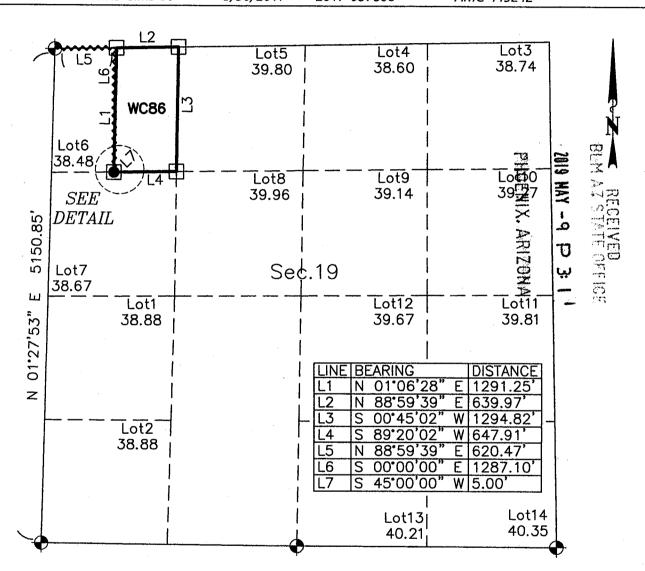
Claim Name White Cliffs 86 Date 5/30/2017 Pinal County Fee # 2017-057806

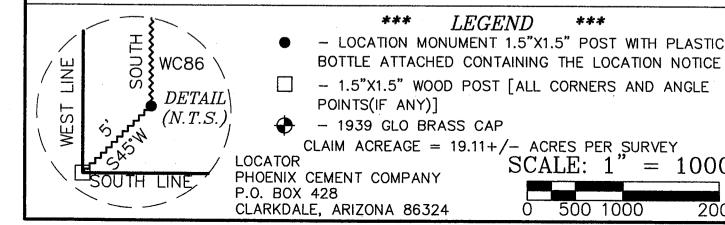
BLM AMC # AMC 445242

1000'

2000

500 1000





# **Notice of Mining Location - Placer Claim**

Notice is hereby given that the **WHITE CLIFFS 86** placer mining claim has been located by Phoenix Cement Company, a Division of the Salt River Pima Maricopa Indian Community, a Federally-recognized Indian Tribe, doing business as Salt River Materials Group, whose current mailing address is: P.O. Box 428, Clarkdale, AZ 86324.

The claim is located in the Mammoth Mining District, Pinal County, Arizona, and lies within the northwest quarter of Section 19, Township 9 South, Range 18 East of the Gila and Salt River Meridian. The course of the claim is North to South.

The claim is marked by five substantial posts; one post at the location monument and one post at each corner. All monuments are appropriately labeled  $1\,\%$ " x  $1\,\%$ " wood posts extending 4 feet above the ground. The location monument is set inside the southwest corner of the claim, approximately 3.5 feet east of the West line and 3.5 feet north of the South line of the claim.

The claim is 1,320 feet or less in the North South direction and 660 feet or less in the East West direction and more particularly described as follows:

Commencing at a 1939 GLO brass cap at the northwest corner of said section 19, thence N88°59'39"E a distance of 632.29 feet along the north line of section 19 thence S00°00'00"W a distance of 1,262.09 feet to a post, the location monument, thence S45°00'00"W a distance of 5.00 feet to a post at the southwest corner of the claim and THE POINT OF BEGINNING; thence N87°59'07"E a distance of 660.00 feet to a post; thence N01°19'04"E a distance of 1,254.78 feet to a post; thence S88°59'39"W a distance of 658.65 feet to a post; thence S01°21'10"W a distance of 1,266.44 feet to THE POINT OF BEGINNING. Said claim has an area of 19.06 Acres+/more or less.

The undersigned agent claims the ground as described above and set forth on the attached map of White Cliffs 86 in Section 19, Township 9 South, Range 18 East of the Gila and Salt River Meridian.

Located and posted on the ground this 30<sup>th</sup> day of May, 2017

Locator
Phoenix Cement Company (Owner)

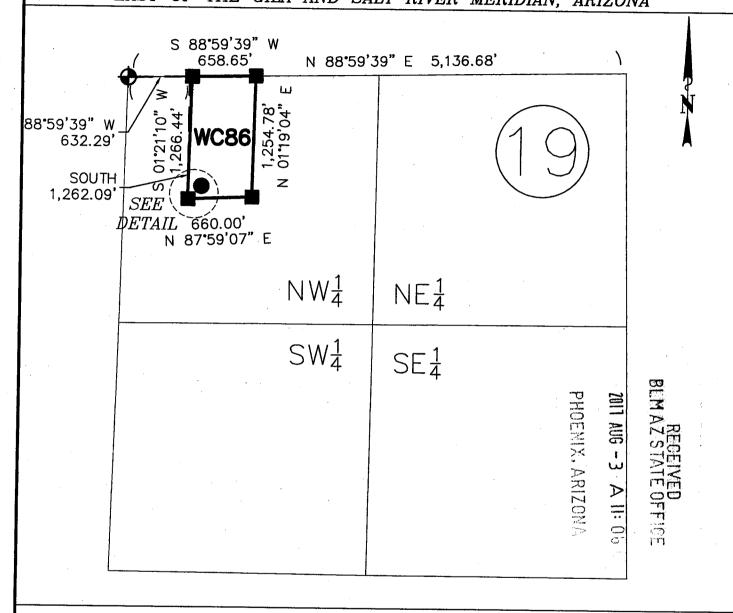
Martin T. Etcheverry, RLS (Agent)

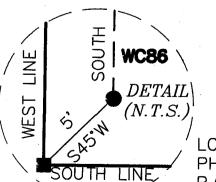
PLACER MINING CLAIM

MAMMOTH MINING DISTRICT, PINAL COUNTY, ARIZONA

LOCATED IN THE NE<sup>1</sup><sub>4</sub>, OF SECTION 19, TOWNSHIP 9 SOUTH, RANGE 18

EAST OF THE GILA AND SALT RIVER MERIDIAN, ARIZONA






### \*\*\* LEGEND \*\*\*

- LOCATION MONUMENT 1.5"X1.5" POST WITH PLASTIC BOTTLE ATTACHED CONTAINING THE LOCATION NOTICE
- - 1.5"X1.5" WOOD POST
- → 1939 GLO BRASS CAP NW CORNER SECTION 19

CLAIM ACREAGE = 19.06+/- ACRES

LOCATOR
PHOENIX CEMENT COMPANY
P.O. BOX 428
CLARKDALE, ARIZONA 86324





DATE/TIME:

04/17/2019 1700

FEE:

\$9.00

PAGES:

2

FEE NUMBER:

2019-028771

When recorded, Mail to: Robert Prouty **Phoenix Cement Company** P.O. Box 428 Clarkdale, AZ 86324

#### Amended Notice of Mining Location – Placer Claim

Notice is hereby given that the WHITE CLIFFS 87 placer mining claim has been located by Phoenix Cement Company, a Division of the Salt River Pima Maricopa Indian Community, a Federallyrecognized Indian Tribe, doing business as Salt River Materials Group, whose current mailing address is: P.O. Box 428, Clarkdale, AZ 86324.

The claim is located in the Mammoth Mining District, Pinal County, Arizona, and lies within a portion of Lot 5 of Section 19, Township 9 South, Range 18 East of the Gila and Salt River Meridian. The course of the claim is South to North.

The claim is marked by five substantial posts; one post at the location monument and one post at each corner. All monuments are appropriately labeled 1 ½" x 1 ½" wood posts extending 4 feet above the ground. The location monument is set inside the southeast corner of the claim, approximately 3.5 feet west of the East line and 3.5 feet north of the South line of the claim.

The claim is described as follows:

Commencing at a 1939 GLO brass cap at the northwest corner of said section 19; thence N88°59'39"E a distance of 1,920.50 feet along the north line of section 19; thence S00°00'00"E a distance of 1,294.73 feet to a post, the location monument; thence S45°00'00"E a distance of 5.00 feet to a post at the southeast corner of the claim and THE POINT OF BEGINNING; thence S89°20'02"W a distance of 659.07 feet to a post; thence N00°45'02"E a distance of 1,294.82 feet to a post; thence N88°59'39"E a distance of 660.37 feet to a post; thence S00°48'11"W a distance of 1,298.77 feet to THE POINT OF BEGINNING. Said claim has an area of 19.90 acres, half of the area according to the official plat(s) of the survey(s) of the said land(s), on file with the BLM.

This amended location is made for the purpose of correcting any defects which may exist in the original location or record thereof, hereby waiving no rights acquired under and by virtue of said original location. The original location notice is recorded in the Official Records of Pinal County Arizona, and filed with the Bureau of Land Management Arizona State Office as follows:

Claim Name

Date

Pinal County Fee #

BLM AMC #

White Cliffs 87

5/30/2017

2017-057807

AMC 445243

The undersigned agent claims the ground as described above and set forth on the attached map of White Cliffs 87 in Section 19, Township 9 South, Range 18 East of the Gila and Salt River Meridian.

Located and posted on the ground this  $\alpha \alpha \wedge \beta$  day of March, 2019.

PHOENIX, ARIZONA

Locator

Phoenix Cement Company (Owner)

Martin T. Etcheverry, RLS (Agent)

AMENDED PLACER MINING CLAIM

MAMMOTH MINING DISTRICT, PINAL COUNTY, ARIZONA

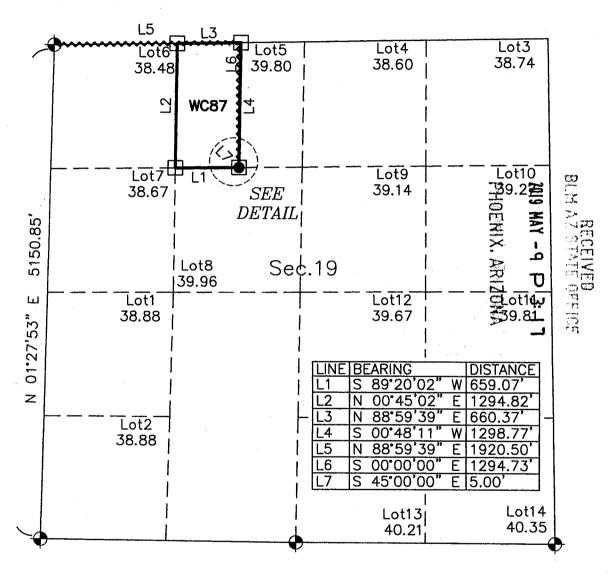
LOCATED IN A PORTION OF LOT 5, SECTION 19, TOWNSHIP 9 SOUTH, RANGE 18

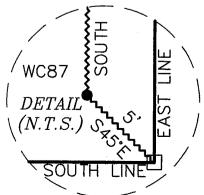
EAST OF THE GILA AND SALT RIVER MERIDIAN, ARIZONA

Original Claim Information:

Claim Name White Cliffs 87 <u>Date</u> 5/30/2017 Pinal County Fee # 2017-057807

BLM AMC # AMC 445243





- \*\*\* LEGEND \*\*\*
- LOCATION MONUMENT 1.5"X1.5" POST WITH PLASTIC BOTTLE ATTACHED CONTAINING THE LOCATION NOTICE
- 1.5"X1.5" WOOD POST [ALL CORNERS AND ANGLE POINTS(IF ANY)]
- 1939 GLO BRASS CAP

CLAIM ACREAGE = 19.63+/- ACRES PER SURVEY

LOCATOR
PHOENIX CEMENT COMPANY
P.O. BOX 428
CLARKDALE, ARIZONA 86324

## **Notice of Mining Location - Placer Claim**

Notice is hereby given that the **WHITE CLIFFS 87** placer mining claim has been located by Phoenix Cement Company, a Division of the Salt River Pima Maricopa Indian Community, a Federally-recognized Indian Tribe, doing business as Salt River Materials Group, whose current mailing address is: P.O. Box 428, Clarkdale, AZ 86324.

The claim is located in the Mammoth Mining District, Pinal County, Arizona, and lies within the northwest quarter of Section 19, Township 9 South, Range 18 East of the Gila and Salt River Meridian. The course of the claim is North to South.

The claim is marked by five substantial posts; one post at the location monument and one post at each corner. All monuments are appropriately labeled  $1\,\%$ " x  $1\,\%$ " wood posts extending 4 feet above the ground. The location monument is set inside the southeast corner of the claim, approximately 3.5 feet west of the East line and 3.5 feet north of the South line of the claim.

The claim is 1,320 feet or less in the North South direction and 660 feet or less in the East West direction and more particularly described as follows:

Commencing at a 1939 GLO brass cap at the northwest corner of said section 19, thence N88°59'39"E a distance of 1,944.60 feet along the north line of section 24 thence S00°00'00"E a distance of 1,238.72 feet to a post, the location monument, thence S45°00'00"E a distance of 5.00 feet to a post at the southeast corner of the claim and THE POINT OF BEGINNING; thence N01°16'55"E a distance of 1,243.12 feet to a post; thence S88°59'39"W a distance of 658.65 feet to a post; thence S01°19'04"W a distance of 1,254.78 feet to a post; thence N87°59'07"E a distance of 660.00 feet to THE POINT OF BEGINNING. Said claim has an area of 18.88 Acres+/more or less.

The undersigned agent claims the ground as described above and set forth on the attached map of White Cliffs 87 in Section 19, Township 9 South, Range 18 East of the Gila and Salt River.

Meridian.

Located and posted on the ground this 30th day of May, 2017

Locator
Phoenix Cement Company (Owner)

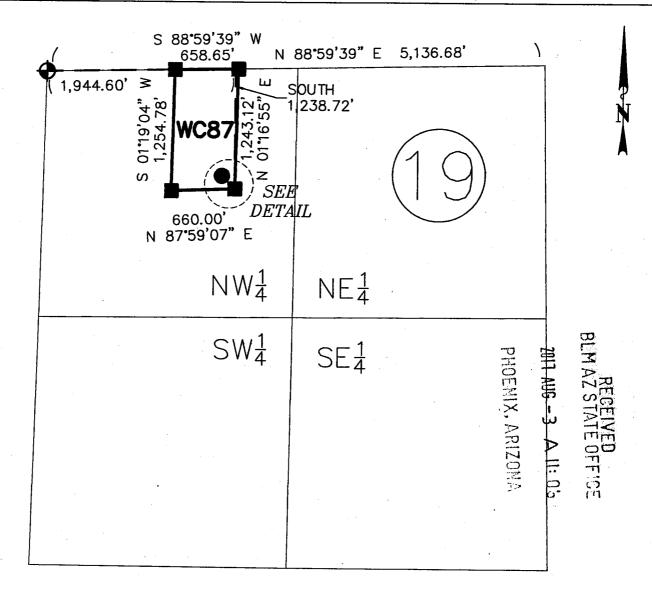
Martin T. Etcheverry, RLS (Agent)

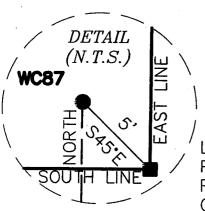
3 A II: 0:

TATE OFFICE

PLACER MINING CLAIM

MAMMOTH MINING DISTRICT, PINAL COUNTY, ARIZONA
LOCATED IN THE NW4, OF SECTION 19, TOWNSHIP 9 SOUTH, RANGE 18
EAST OF THE GILA AND SALT RIVER MERIDIAN, ARIZONA





#### \*\*\* LEGEND \*\*\*

- LOCATION MONUMENT 1.5"X1.5" POST WITH PLASTIC BOTTLE ATTACHED CONTAINING THE LOCATION NOTICE
- - 1.5"X1.5" WOOD POST
- → 1939 GLO BRASS CAP NW CORNER SECTION 19

CLAIM ACREAGE = 18.88+/- ACRES

LOCATOR
PHOENIX CEMENT COMPANY
P.O. BOX 428
CLARKDALE, ARIZONA 86324





DATE/TIME:

FEE NUMBER:

04/17/2019 1700

FEE:

\$9.00

PAGES:

2 2019-028772

#### Notice of Mining Location - Placer Claim

Notice is hereby given that the **WHITE CLIFFS 88** placer mining claim has been located by Phoenix Cement Company, a Division of the Salt River Pima Maricopa Indian Community, a Federally-recognized Indian Tribe, doing business as Salt River Materials Group, whose current mailing address is: P.O. Box 428, Clarkdale, AZ 86324.

The claim is located in the Mammoth Mining District, Pinal County, Arizona, and lies within a portion of Lot 5 of Section 19, Township 9 South, Range 18 East of the Gila and Salt River Meridian. The course of the claim is South to North.

The claim is marked by five substantial posts; one post at the location monument and one post at each corner. All monuments are appropriately labeled 1 ½" x 1 ½" wood posts extending 4 feet above the ground. The location monument is set inside the southwest corner of the claim, approximately 3.5 feet east of the West line and 3.5 feet north of the South line of the claim.

The claim is described as follows:

Commencing at a 1939 GLO brass cap at the northwest corner of said section 19; thence N88°59'39"E a distance of 1,927.57 feet along the north line of section 19 thence S00°00'00"E a distance of 1,294.85 feet to a post, the location monument; thence S45°00'00"W a distance of 5.00 feet to a post at the southwest corner of the claim and THE POINT OF BEGINNING; thence N00°48'11"E a distance of 1,298.77 feet to a post; thence N88°59'39"E a distance of 658.39 feet to a post; thence S00°51'20"W a distance of 1,302.71 feet to a post; thence S89°20'02"W a distance of 657.08 feet to THE POINT OF BEGINNING. Said claim has an area of 19.90 acres, half of the area according to the official plat(s) of the survey(s) of the said land(s), on file with the BLM.

This amended location is made for the purpose of correcting any defects which may exist in the original location or record thereof, hereby waiving no rights acquired under and by virtue of said original location. The original location notice is recorded in the Official Records of Pinal County Arizona, and filed with the Bureau of Land Management Arizona State Office as follows:

Claim Name
White Cliffs 88

<u>Date</u> 5/30/2017

Pinal County Fee #

2017-057808

BLM AMC # AMC 445244

The undersigned agent claims the ground as described above and set forth on the attached map of White Cliffs 88 in Section 19, Township 9 South, Range 18 East of the Gila and Salt River Meridian.

Located and posted on the ground this 22nd day of March, 2019.

Locator

Phoenix Cement Company (Owner)

HOENIX' YEIZONY

Martin T. Etcheverry, RIS (Agerb) - AVN 6102

BLM AX STATE OFFICE

AMENDED PLACER MINING CLAIM MAMMOTH MINING DISTRICT, PINAL COUNTY, ARIZONA LOCATED IN A PORTION OF LOT 5, SECTION 19, TOWNSHIP 9 SOUTH, RANGE 18 EAST OF THE GILA AND SALT RIVER MERIDIAN, ARIZONA

Original Claim Information:

Claim Name White Cliffs 88 Date 5/30/2017 Pinal County Fee # 2017-057808

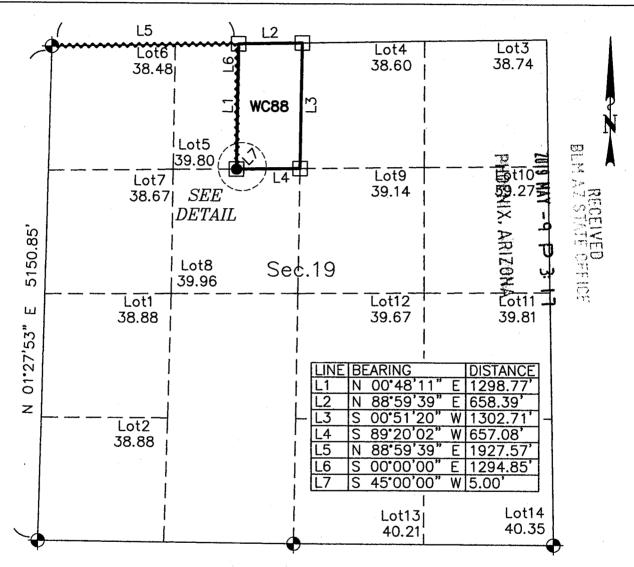
BLM AMC # AMC 445244

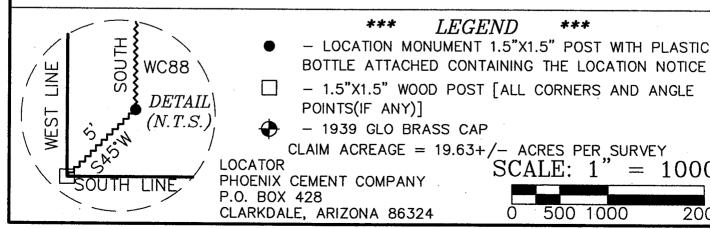
\*\*\*

500 1000

1000'

2000





### Notice of Mining Location - Placer Claim

Notice is hereby given that the **WHITE CLIFFS 88** placer mining claim has been located by Phoenix Cement Company, a Division of the Salt River Pima Maricopa Indian Community, a Federally-recognized Indian Tribe, doing business as Salt River Materials Group, whose current mailing address is: P.O. Box 428, Clarkdale, AZ 86324.

The claim is located in the Mammoth Mining District, Pinal County, Arizona, and lies within the northwest quarter and northeast quarter of Section 19, Township 9 South, Range 18 East of the Gila and Salt River Meridian. The course of the claim is North to South.

The claim is marked by five substantial posts; one post at the location monument and one post at each corner. All monuments are appropriately labeled  $1\,\%$ " x  $1\,\%$ " wood posts extending 4 feet above the ground. The location monument is set inside the southwest corner of the claim, approximately 3.5 feet east of the West line and 3.5 feet north of the South line of the claim.

The claim is 1,320 feet or less in the North South direction and 660 feet or less in the East West direction and more particularly described as follows:

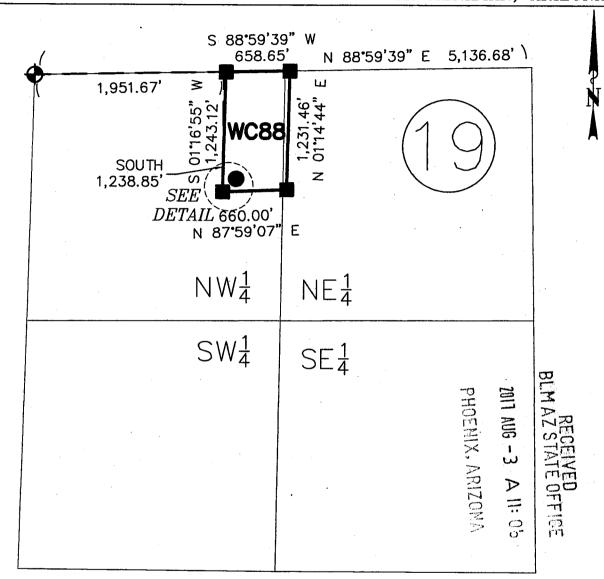
Commencing at a 1939 GLO brass cap at the northwest corner of said section 19, thence N88°59'39"E a distance of 1,951.67 feet along the north line of section 19 thence S00°00'00"E a distance of 1,238.85 feet to a post, the location monument, thence S45°00'00"W a distance of 5.00 feet to a post at the southwest corner of the claim and THE POINT OF BEGINNING; thence N87°59'07"E a distance of 660.00 feet to a post; thence N01°14'44"E a distance of 1,231.46 feet to a post; thence S88°59'39"W a distance of 658.65 feet to a post; thence S01°16'55"W a distance of 1,243.12 feet to THE POINT OF BEGINNING. Said claim has an area of 18.70 Acres+/more or less.

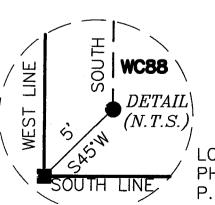
The undersigned agent claims the ground as described above and set forth on the attached map of White Cliffs 88 in Section 19, Township 9 South, Range 18 East of the Gila and Salt River Meridian.

Located and posted on the ground this	30 <sup>th</sup> day of May, 2017	2017 AU	3LM AZ
Locator	Water to the	6-3/	STATE
Phoenix Cement Company (Owner)	Martin T. Etcheverry, RLS (Agent)	=: 0:	OFFICE D

PLACER MINING CLAIM

MAMMOTH MINING DISTRICT, PINAL COUNTY, ARIZONA LOCATED IN THE NW1/4 & NE1/4, OF SECTION 19, TOWNSHIP 9 SOUTH, RANGE 18 EAST OF THE GILA AND SALT RIVER MERIDIAN, ARIZONA



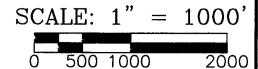


### \*\*\* LEGEND \*\*\*

- LOCATION MONUMENT 1.5"X1.5" POST WITH PLASTIC BOTTLE ATTACHED CONTAINING THE LOCATION NOTICE
- - 1.5"X1.5" WOOD POST
- → 1939 GLO BRASS CAP NW CORNER SECTION 19

CLAIM ACREAGE = 18.70+/- ACRES

LOCATOR
PHOENIX CEMENT COMPANY
P.O. BOX 428
CLARKDALE, ARIZONA 86324





When recorded, Mail to: Robert Prouty Phoenix Cement Company P.O. Box 428

Clarkdale, AZ 86324



DATE/TIME:

FEE NUMBER:

04/17/2019 1700

FEE:

\$9.00 2

PAGES:

2019-028773

#### Amended Notice of Mining Location - Placer Claim

Notice is hereby given that the **WHITE CLIFFS 89** placer mining claim has been located by Phoenix Cement Company, a Division of the Salt River Pima Maricopa Indian Community, a Federally-recognized Indian Tribe, doing business as Salt River Materials Group, whose current mailing address is: P.O. Box 428, Clarkdale, AZ 86324.

The claim is located in the Mammoth Mining District, Pinal County, Arizona, and lies within a portion of Lot 4 South, Range 18 East of the Gila and Salt River Meridian. The course of the claim is South to North.

The claim is marked by five substantial posts; one post at the location monument and one post at each corner. All monuments are appropriately labeled 1 ½" x 1 ½" wood posts extending 4 feet above the ground. The location monument is set inside the southeast corner of the claim, approximately 3.5 feet west of the East line and 3.5 feet north of the South line of the claim.

The claim is described as follows:

Commencing at a 1939 GLO brass cap at the northwest corner of said section 19; thence N88°59'39"E a distance of 3,222.67 feet along the north line of section 19; thence S00°00'00"E a distance of 1,302.49 feet to a post, the location monument; thence S45°00'00"E a distance of 5.00 feet to a post at the southeast corner of the claim and THE POINT OF BEGINNING; thence S89°20'15"W a distance of 644.97 feet to a post; thence N00°51'20"E a distance of 1,302.71 feet to a post; thence N88°59'39"E a distance of 635.03 feet to a post; thence S00°24'53"W a distance of 1,306.29 feet to THE POINT OF BEGINNING. Said claim has an area of 19.30 acres, half of the area according to the official plat(s) of the survey(s) of the said land(s), on file with the BLM.

This amended location is made for the purpose of correcting any defects which may exist in the original location or record thereof, hereby waiving no rights acquired under and by virtue of said original location. The original location notice is recorded in the Official Records of Pinal County Arizona, and filed with the Bureau of Land Management Arizona State Office as follows:

Claim Name
White Cliffs 89

Date 5/30/2017

Pinal County Fee #

2017-057809

BLM AMC # AMC 445245

The undersigned agent claims the ground as described above and set forth on the attached map of White Cliffs 89 in Section 19, Township 9 South, Range 18 East of the Gila and Salt River Meridian.

Located and posted on the ground this 22nd

\_ day of March, 2019.

PHOENIX, ARIZONA

Locator

Phoenix Cement Company (Owner)

Martin T. Etcheverry, RLS (Agent)

RECEIVED

AMENDED PLACER MINING CLAIM

MAMMOTH MINING DISTRICT, PINAL COUNTY, ARIZONA

LOCATED IN A PORTION OF LOT 4, SECTION 19, TOWNSHIP 9 SOUTH, RANGE 18

EAST OF THE GILA AND SALT RIVER MERIDIAN, ARIZONA

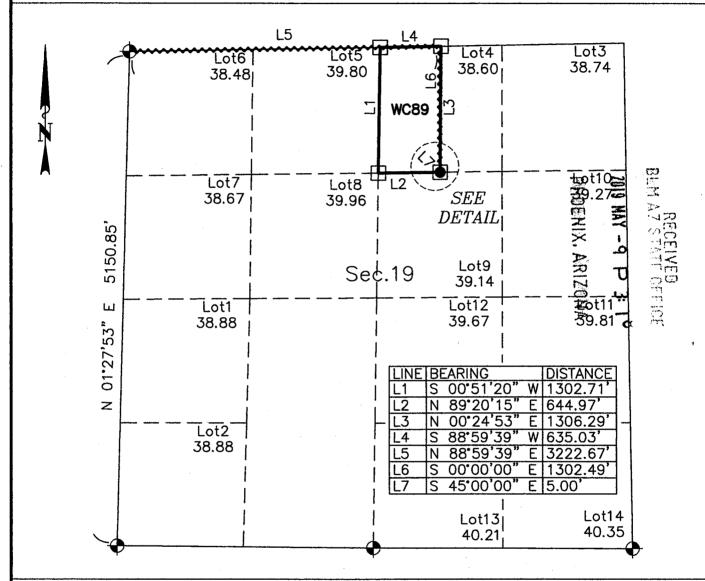
Original Claim Information:

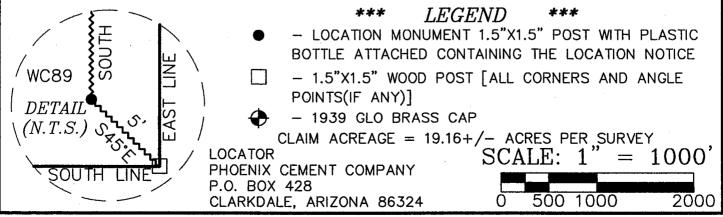
Claim Name
White Cliffs 89

<u>Date</u> 5/30/2017

Pinal County Fee # 2017-057809

BLM AMC # AMC 445245





### **Notice of Mining Location - Placer Claim**

Notice is hereby given that the **WHITE CLIFFS 89** placer mining claim has been located by Phoenix Cement Company, a Division of the Salt River Pima Maricopa Indian Community, a Federally-recognized Indian Tribe, doing business as Salt River Materials Group, whose current mailing address is: P.O. Box 428, Clarkdale, AZ 86324.

The claim is located in the Mammoth Mining District, Pinal County, Arizona, and lies within the northeast quarter of Section 19, Township 9 South, Range 18 East of the Gila and Salt River Meridian. The course of the claim is North to South.

The claim is marked by five substantial posts; one post at the location monument and one post at each corner. All monuments are appropriately labeled  $1\,\%$ " x  $1\,\%$ " wood posts extending 4 feet above the ground. The location monument is set inside the southeast corner of the claim, approximately 3.5 feet west of the East line and 3.5 feet north of the South line of the claim.

The claim is 1,320 feet or less in the North South direction and 660 feet or less in the East West direction and more particularly described as follows:

Commencing at a 1939 GLO brass cap at the northwest corner of said section 19, thence N88°59'39"E a distance of 3,263.99 feet along the north line of section 24 thence S00°00'00"W a distance of 1,215.48 feet to a post, the location monument, thence S45°00'00"E a distance of 5.00 feet to a post at the southeast corner of the claim and THE POINT OF BEGINNING; thence N01°16'18"E a distance of 1,219.85 feet to a post; thence S88°59'39"W a distance of 660.00 feet to a post; thence S01°14'44"W a distance of 1,231.46 feet to a post; thence N87°59'07"E a distance of 660.00 feet to THE POINT OF BEGINNING. Said claim has an area of 18.55 Acres+/-more or less.

The undersigned agent claims the ground as described above and set forth on the attached map of White Cliffs 89 in Section 19, Township 9 South, Range 18 East of the Gila and Salt River Meridian.

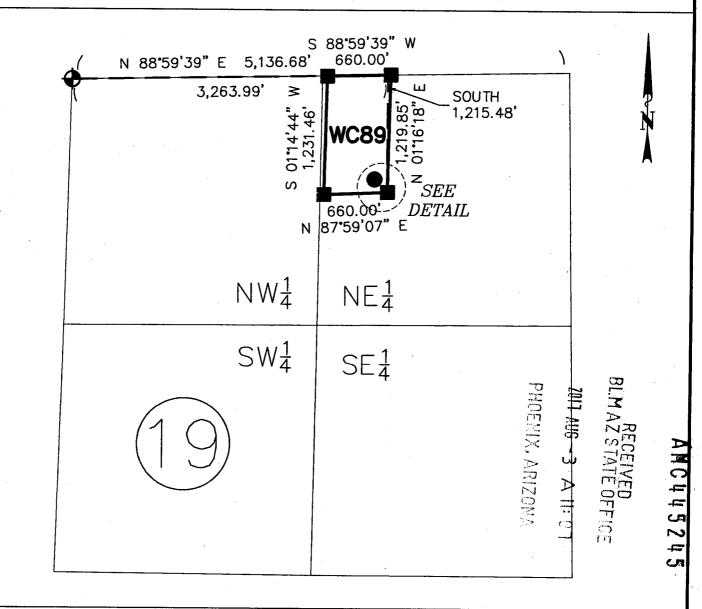
Located and posted on the ground this 30th day of May, 2017

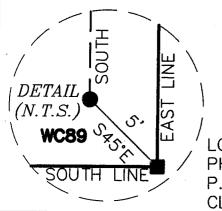
Locator Phoenix Cement Company (Owner)

Martin T. Etcheverry, RLS (Agent)

PLACER MINING CLAIM

MAMMOTH MINING DISTRICT, PINAL COUNTY, ARIZONA LOCATED IN THE NE<sup>1</sup>/<sub>4</sub>, OF SECTION 19, TOWNSHIP 9 SOUTH, RANGE 18 EAST OF THE GILA AND SALT RIVER MERIDIAN, ARIZONA





### \*\*\* LEGEND \*\*\*

- LOCATION MONUMENT 1.5"X1.5" POST WITH PLASTIC BOTTLE ATTACHED CONTAINING THE LOCATION NOTICE

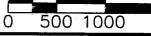
- 1.5"X1.5" WOOD POST

— 1939 GLO BRASS CAP NW CORNER SECTION 19

CLAIM ACREAGE = 18.55+/- ACRES

LOCATOR
PHOENIX CEMENT COMPANY
P.O. BOX 428
CLARKDALE, ARIZONA 86324

SCALE: 1" = 1000'



2000





DATE/TIME:

04/17/2019 1700

FEE:

\$9.00

PAGES:

2

FEE NUMBER:

2019-028774

#### Notice of Mining Location - Placer Claim

Notice is hereby given that the **WHITE CLIFFS 90** placer mining claim has been located by Phoenix Cement Company, a Division of the Salt River Pima Maricopa Indian Community, a Federally-recognized Indian Tribe, doing business as Salt River Materials Group, whose current mailing address is: P.O. Box 428, Clarkdale, AZ 86324.

The claim is located in the Mammoth Mining District, Pinal County, Arizona, and lies within a portion of Lot 4 of Section 19, Township 9 South, Range 18 East of the Gila and Salt River Meridian. The course of the claim is South to North.

The claim is marked by five substantial posts; one post at the location monument and one post at each corner. All monuments are appropriately labeled 1 ½" x 1 ½" wood posts extending 4 feet above the ground. The location monument is set inside the southwest corner of the claim, approximately 3.5 feet east of the West line and 3.5 feet north of the South line of the claim.

The claim is described as follows:

Commencing at a 1939 GLO brass cap at the northwest corner of said section 19; thence N88°59'39"E a distance of 3,229.74 feet along the north line of section 19; thence S00°00'00"E a distance of 1,302.61 feet to a post, the location monument; thence S45°00'00"W a distance of 5.00 feet to a post at the southwest corner of the claim and THE POINT OF BEGINNING; thence N00°24'53"E a distance of 1,306.29 feet to a post; thence N88°59'39"E a distance of 633.12 feet to a post; thence S00°01'35"E a distance of 1,309.93 feet to a post; thence S89°20'15"W a distance of 643.13 feet to THE POINT OF BEGINNING. Said claim has an area of 19.30 acres, half of the area according to the official plat(s) of the survey(s) of the said land(s), on file with the BLM.

This amended location is made for the purpose of correcting any defects which may exist in the original location or record thereof, hereby waiving no rights acquired under and by virtue of said original location. The original location notice is recorded in the Official Records of Pinal County Arizona, and filed with the Bureau of Land Management Arizona State Office as follows:

Claim Name
White Cliffs 90

<u>Date</u> 5/30/2017

<u>Pinal County Fee #</u> 2017-057810

BLM AMC # AMC 445246

The undersigned agent claims the ground as described above and set forth on the attached map of White Cliffs 90 in Section 19, Township 9 South, Range 18 East of the Gila and Salt River Meridian.

Located and posted on the ground this 22nd

\_ day of March, 2019.

PHOENIX, ARIZONA

Locator

Phoenix Cement Company (Owner)

Martin T. Etalogo Black

BUM AZ STATE OF

RFCFIVER

AMENDED PLACER MINING CLAIM

MAMMOTH MINING DISTRICT, PINAL COUNTY, ARIZONA

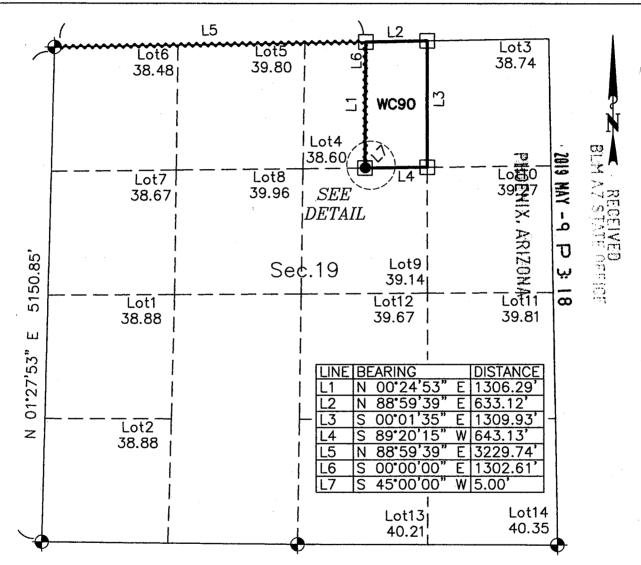
LOCATED IN A PORTION OF LOT 4, SECTION 19, TOWNSHIP 9 SOUTH, RANGE 18

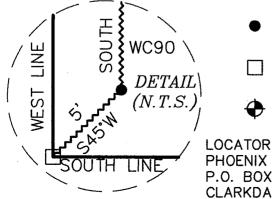
EAST OF THE GILA AND SALT RIVER MERIDIAN, ARIZONA

Original Claim Information:

Claim Name White Cliffs 90 <u>Date</u> 5/30/2017 Pinal County Fee # 2017-057810

BLM AMC # AMC 445246



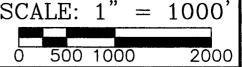


#### 

- LOCATION MONUMENT 1.5"X1.5" POST WITH PLASTIC BOTTLE ATTACHED CONTAINING THE LOCATION NOTICE
- 1.5"X1.5" WOOD POST [ALL CORNERS AND ANGLE POINTS(IF ANY)]
- 1939 GLO BRASS CAP

CLAIM ACREAGE = 19.16+/- ACRES PER SURVEY

PHOENIX CEMENT COMPANY P.O. BOX 428 CLARKDALE, ARIZONA 86324



### **Notice of Mining Location - Placer Claim**

Notice is hereby given that the **WHITE CLIFFS 90** placer mining claim has been located by Phoenix Cement Company, a Division of the Salt River Pima Maricopa Indian Community, a Federally-recognized Indian Tribe, doing business as Salt River Materials Group, whose current mailing address is: P.O. Box 428, Clarkdale, AZ 86324.

The claim is located in the Mammoth Mining District, Pinal County, Arizona, and lies within the northeast quarter of Section 19, Township 9 South, Range 18 East of the Gila and Salt River Meridian. The course of the claim is North to South.

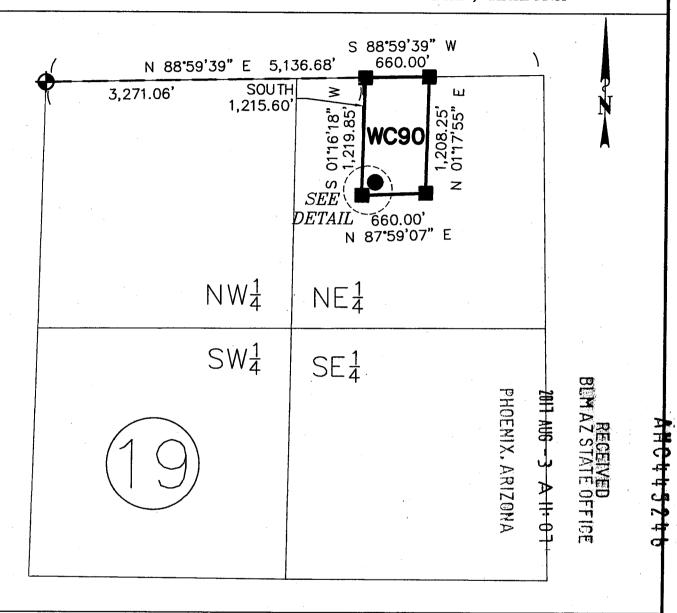
The claim is marked by five substantial posts; one post at the location monument and one post at each corner. All monuments are appropriately labeled  $1\,\%$ " x  $1\,\%$ " wood posts extending 4 feet above the ground. The location monument is set inside the southwest corner of the claim, approximately 3.5 feet east of the West line and 3.5 feet north of the South line of the claim.

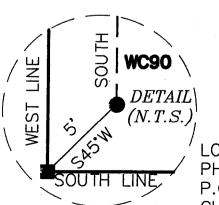
The claim is 1,320 feet or less in the North South direction and 660 feet or less in the East West direction and more particularly described as follows:

Commencing at a 1939 GLO brass cap at the northwest corner of said section 19, thence N88°59'39"E a distance of 3,271.06 feet along the north line of section 19 thence S00°00'00"E a distance of 1,215.60 feet to a post, the location monument, thence S45°00'00"W a distance of 5.00 feet to a post at the southwest corner of the claim and THE POINT OF BEGINNING; thence N87°59'07"E a distance of 660.00 feet to a post; thence N01°17'55"E a distance of 1,208.25 feet to a post; thence S88°59'39"W a distance of 660.00 feet to a post; thence S01°16'18"W a distance of 1,219.85 feet to THE POINT OF BEGINNING. Said claim has an area of 18.37 Acres+/more or less.

PLACER MINING CLAIM

MAMMOTH MINING DISTRICT, PINAL COUNTY, ARIZONA
LOCATED IN THE NE<sup>1</sup><sub>4</sub>, OF SECTION 19, TOWNSHIP 9 SOUTH, RANGE 18
EAST OF THE GILA AND SALT RIVER MERIDIAN, ARIZONA





### \*\*\* LEGEND \*\*\*

- LOCATION MONUMENT 1.5"X1.5" POST WITH PLASTIC BOTTLE ATTACHED CONTAINING THE LOCATION NOTICE
- - 1.5"X1.5" WOOD POST
- → − 1939 GLO BRASS CAP NW CORNER SECTION 19

CLAIM ACREAGE = 18.37+/- ACRES

LOCATOR
PHOENIX CEMENT COMPANY
P.O. BOX 428
CLARKDALE, ARIZONA 86324





DATE/TIME:

FEE NUMBER:

04/17/2019 1700

FEE:

\$9.00

PAGES:

2019-028775

When recorded, Mail to: Robert Prouty Phoenix Cement Company P.O. Box 428 Clarkdale, AZ 86324

### **Amended Notice of Mining Location – Placer Claim**

Notice is hereby given that the **WHITE CLIFFS 91** placer mining claim has been located by Phoenix Cement Company, a Division of the Salt River Pima Maricopa Indian Community, a Federally-recognized Indian Tribe, doing business as Salt River Materials Group, whose current mailing address is: P.O. Box 428, Clarkdale, AZ 86324.

The claim is located in the Mammoth Mining District, Pinal County, Arizona, and lies within a portion of Lot 3 of Section 19, Township 9 South, Range 18 East of the Gila and Salt River Meridian. The course of the claim is South to North.

The claim is marked by five substantial posts; one post at the location monument and one post at each corner. All monuments are appropriately labeled 1 ½" x 1 ½" wood posts extending 4 feet above the ground. The location monument is set inside the southeast corner of the claim, approximately 3.5 feet west of the East line and 3.5 feet north of the South line of the claim.

The claim is described as follows:

Commencing at a 1939 GLO brass cap at the northwest corner of said section 19; thence N88°59'39"E a distance of 4,510.87 feet along the north line of section 19; thence S00°00'00"E a distance of 1,310.21 feet to a post, the location monument; thence S45°00'00"E a distance of 5.00 feet to a post at the southeast corner of the claim and THE POINT OF BEGINNING; thence S89°20'15"W a distance of 644.97 feet to a post; thence N00°01'35"W a distance of 1,309.93 feet to a post; thence N88°59'39"E a distance of 635.02 feet to a post; thence S00°27'45"E a distance of 1,313.67 feet to THE POINT OF BEGINNING. Said claim has an area of 19.37 acres, half of the area according to the official plat(s) of the survey(s) of the said land(s), on file with the BLM.

This amended location is made for the purpose of correcting any defects which may exist in the original location or record thereof, hereby waiving no rights acquired under and by virtue of said original location. The original location notice is recorded in the Official Records of Pinal County Arizona, and filed with the Bureau of Land Management Arizona State Office as follows:

Claim Name
White Cliffs 91

<u>Date</u> 5/30/2017

Pinal County Fee #

2017-057811

BLM AMC # AMC 445247

The undersigned agent claims the ground as described above and set forth on the attached map of White Cliffs 91 in Section 19, Township 9 South, Range 18 East of the Gila and Salt River Meridian.

Located and posted on the ground this dand

day of March, 2019.

PHOENIX, ARIZONA

Locator

Phoenix Cement Company (Owner)

Martin T. Etcheverry, RLS (Agent) E d b - LVN 6107

BPW AZ STATE OFFICE RECEIVED

AMENDED PLACER MINING CLAIM

MAMMOTH MINING DISTRICT, PINAL COUNTY, ARIZONA

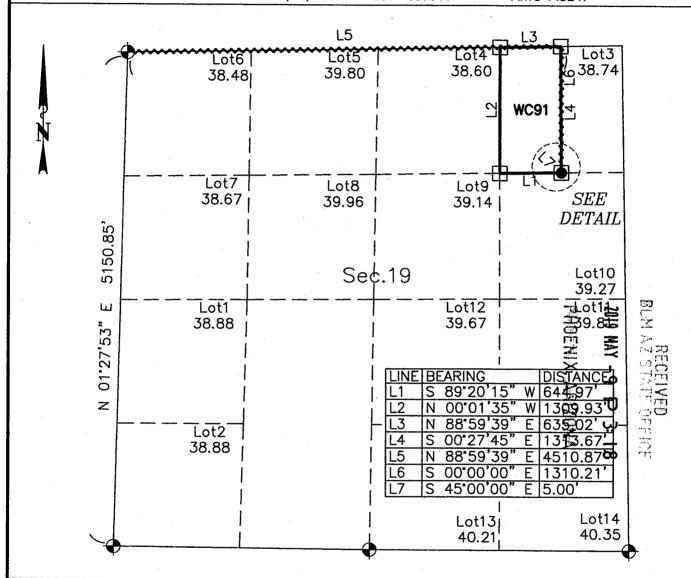
LOCATED IN A PORTION OF LOT 3, SECTION 19, TOWNSHIP 9 SOUTH, RANGE 18

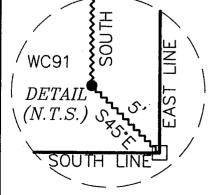
EAST OF THE GILA AND SALT RIVER MERIDIAN, ARIZONA

Original Claim Information:

Claim Name White Cliffs 91 <u>Date</u> 5/30/2017 Pinal County Fee # 2017-057811

BLM AMC # AMC 445247






#### 

- LOCATION MONUMENT 1.5"X1.5" POST WITH PLASTIC BOTTLE ATTACHED CONTAINING THE LOCATION NOTICE
- 1.5"X1.5" WOOD POST [ALL CORNERS AND ANGLE POINTS(IF ANY)]
- 1939 GLO BRASS CAP

CLAIM ACREAGE = 19.27+/- ACRES PER SURVEY

LOCATOR
PHOENIX CEMENT COMPANY
P.O. BOX 428
CLARKDALE, ARIZONA 86324



### **Notice of Mining Location - Placer Claim**

Notice is hereby given that the **WHITE CLIFFS 91** placer mining claim has been located by Phoenix Cement Company, a Division of the Salt River Pima Maricopa Indian Community, a Federally-recognized Indian Tribe, doing business as Salt River Materials Group, whose current mailing address is: P.O. Box 428, Clarkdale, AZ 86324.

The claim is located in the Mammoth Mining District, Pinal County, Arizona, and lies within the northeast quarter of Section 19, Township 9 South, Range 18 East of the Gila and Salt River Meridian. The course of the claim is North to South.

The claim is marked by five substantial posts; one post at the location monument and one post at each corner. All monuments are appropriately labeled  $1\,\%$ " x  $1\,\%$ " wood posts extending 4 feet above the ground. The location monument is set inside the southeast corner of the claim, approximately 3.5 feet west of the East line and 3.5 feet north of the South line of the claim.

The claim is 1,320 feet or less in the North South direction and 660 feet or less in the East West direction and more particularly described as follows:

Commencing at a 1939 GLO brass cap at the northwest corner of said section 19, thence N88°59'39"E a distance of 4,583.38 feet along the north line of section 24 thence S00°00'00"E a distance of 1,192.24 feet to a post, the location monument, thence S45°00'00"E a distance of 5.00 feet to a post at the southeast corner of the claim and THE POINT OF BEGINNING; thence N01°19'33"E a distance of 1,196.64 feet to a post; thence S88°59'39"W a distance of 660.00 feet to a post; thence S01°17'55"W a distance of 1,208.25 feet to a post; thence N87°59'07"E a distance of 660.00 feet to THE POINT OF BEGINNING. Said claim has an area of 18.20 Acres+/more or less.

The undersigned agent claims the ground as described above and set forth on the attached map of White Cliffs 91 in Section 19, Township 9 South, Range 18 East of the Gila and Salt River Meridian.

Located and posted on the ground this 30th day of May, 2017

Locator Phoenix Cement Company (Owner)

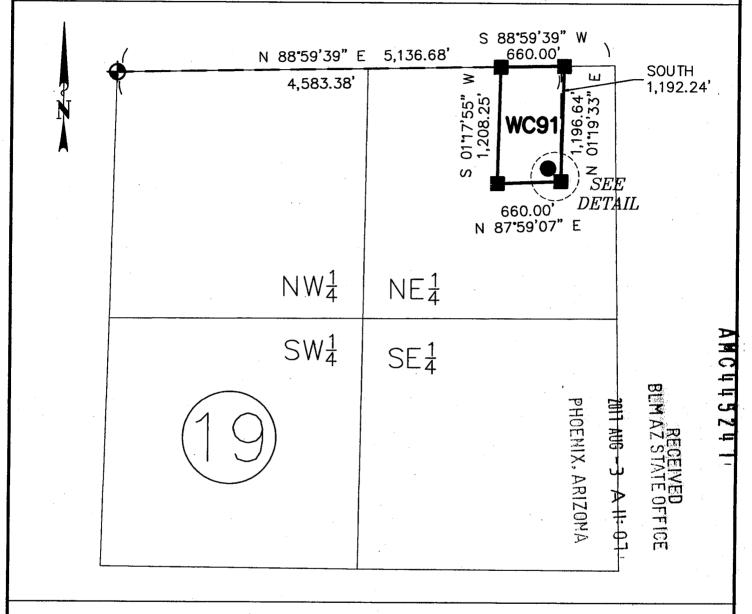
ARECE VED

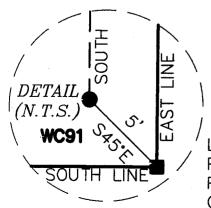
Martin T. Etcheverry, RLS (Agent)

Martin T. Etcheverry, RLS (Agent)

PLACER MINING CLAIM

MAMMOTH MINING DISTRICT, PINAL COUNTY, ARIZONA LOCATED IN THE NE<sup>1</sup>/<sub>4</sub>, OF SECTION 19, TOWNSHIP 9 SOUTH, RANGE 18 EAST OF THE GILA AND SALT RIVER MERIDIAN, ARIZONA





#### 

- LOCATION MONUMENT 1.5"X1.5" POST WITH PLASTIC
   BOTTLE ATTACHED CONTAINING THE LOCATION NOTICE
- 1.5"X1.5" WOOD POST
- → 1939 GLO BRASS CAP NW CORNER SECTION 19

CLAIM ACREAGE = 18.20+/- ACRES

LOCATOR
PHOENIX CEMENT COMPANY
P.O. BOX 428
CLARKDALE, ARIZONA 86324





DATE/TIME:

04/17/2019 1700

FEE:

\$9.00

2

PAGES: FEE NUMBER:

2019-028776

#### Notice of Mining Location - Placer Claim

Notice is hereby given that the WHITE CLIFFS 92 placer mining claim has been located by Phoenix Cement Company, a Division of the Salt River Pima Maricopa Indian Community, a Federallyrecognized Indian Tribe, doing business as Salt River Materials Group, whose current mailing address is: P.O. Box 428, Clarkdale, AZ 86324.

The claim is located in the Mammoth Mining District, Pinal County, Arizona, and lies within a portion of Lot 3 of Section 19, Township 9 South, Range 18 East of the Gila and Salt River Meridian. The course of the claim is South to North.

The claim is marked by five substantial posts; one post at the location monument and one post at each corner. All monuments are appropriately labeled 1 ½" x 1 ½" wood posts extending 4 feet above the ground. The location monument is set inside the southwest corner of the claim, approximately 3.5 feet east of the West line and 3.5 feet north of the South line of the claim.

The claim is described as follows:

Commencing at a 1939 GLO brass cap at the northwest corner of said section 19; thence N88°59'39"E a distance of 4,517.94 feet along the north line of section 19; thence S00°00'00"E a distance of 1,310.34 feet to a post, the location monument; thence S45°00'00"W a distance of 5.00 feet to a post at the southwest corner of the claim and THE POINT OF BEGINNING; thence N00°27'45"W a distance of 1,313.67 feet to a post; thence N88°59'39"E a distance of 633.13 feet to a post; thence S00°53'55"E a distance of 1,317.46 feet to a post; thence S89°20'15"W a distance of 643.13 feet to THE POINT OF BEGINNING. Said claim has an area of 19.37 acres, half of the area according to the official plat(s) of the survey(s) of the said land(s), on file with the BLM.

This amended location is made for the purpose of correcting any defects which may exist in the original location or record thereof, hereby waiving no rights acquired under and by virtue of said original location. The original location notice is recorded in the Official Records of Pinal County Arizona, and filed with the Bureau of Land Management Arizona State Office as follows:

Claim Name White Cliffs 92

Date 5/30/2017 Pinal County Fee #

2017-057812

BLM AMC# AMC 445248

The undersigned agent claims the ground as described above and set forth on the attached map of White Cliffs 92 in Section 19, Township 9 South, Range 18 East of the Gila and Salt River Meridian.

Located and posted on the ground this 22 A day of March, 2019.

PHOENIX, ARIZONA

Locator

Phoenix Cement Company (Owner)

AMENDED PLACER MINING CLAIM

MAMMOTH MINING DISTRICT, PINAL COUNTY, ARIZONA

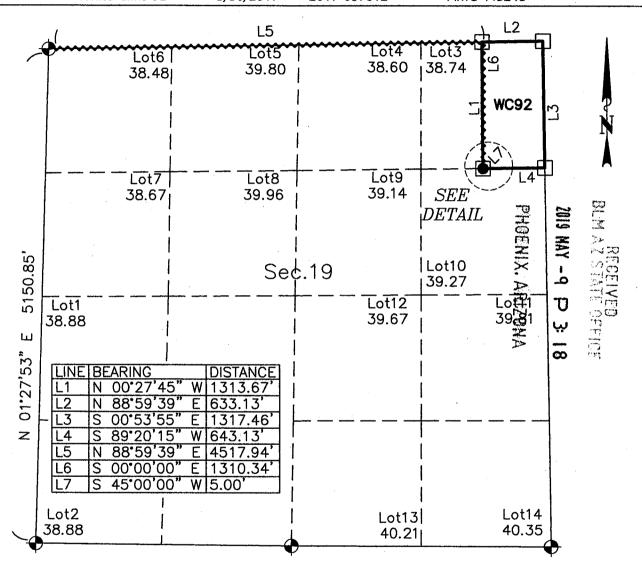
LOCATED IN A PORTION OF LOT 3, SECTION 19, TOWNSHIP 9 SOUTH, RANGE 18

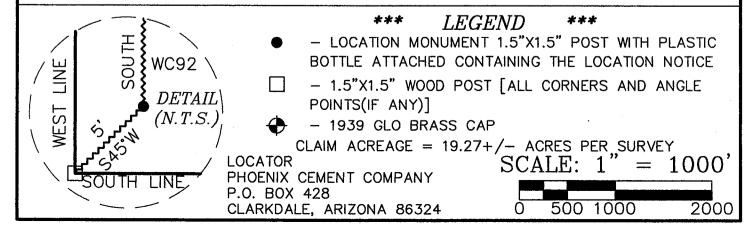
EAST OF THE GILA AND SALT RIVER MERIDIAN, ARIZONA

Original Claim Information:

Claim Name White Cliffs 92 <u>Date</u> 5/30/2017 Pinal County Fee # 2017-057812

BLM AMC # AMC 445248





### **Notice of Mining Location - Placer Claim**

Notice is hereby given that the **WHITE CLIFFS 92** placer mining claim has been located by Phoenix Cement Company, a Division of the Salt River Pima Maricopa Indian Community, a Federally-recognized Indian Tribe, doing business as Salt River Materials Group, whose current mailing address is: P.O. Box 428, Clarkdale, AZ 86324.

The claim is located in the Mammoth Mining District, Pinal County, Arizona, and lies within the northeast quarter of Section 19 and the northwest quarter of Section 20, Township 9 South, Range 18 East of the Gila and Salt River Meridian. The course of the claim is North to South.

The claim is marked by five substantial posts; one post at the location monument and one post at each corner. All monuments are appropriately labeled  $1\,\%$ " x  $1\,\%$ " wood posts extending 4 feet above the ground. The location monument is set inside the southwest corner of the claim, approximately 3.5 feet east of the West line and 3.5 feet north of the South line of the claim.

The claim is 1,320 feet or less in the North South direction and 660 feet or less in the East West direction and more particularly described as follows:

Commencing at a 1939 GLO brass cap at the southwest corner of said section 20, thence N00°54'05"W a distance of 4,067.75 feet along the west line of section 20 thence N90°00'00"W a distance of 565.06 feet to a post, the location monument, thence S45°00'00"W a distance of 5.00 feet to a post at the southwest corner of the claim and THE POINT OF BEGINNING; thence N87°59'07"E a distance of 660.00 feet to a post; thence N01°13'11"E a distance of 1,184.92 feet to a post; thence S88°59'39"W a distance of 657.23 feet to a post; thence S01°19'33"W a distance of 1,196.64 feet to THE POINT OF BEGINNING. Said claim has an area of 17.98 Acres+/more or less.

The undersigned agent claims the ground as described above and set forth on the attached map of White Cliffs 92 in Section 19 and Section 20, Township 9 South, Range 18 East of the Gila and Salt River Meridian.

Located and posted on the ground this 30th day of May, 2017

Locator
Phoenix Cement Company (Owner)

Martin T. Etcheverry, RLS (Agent)

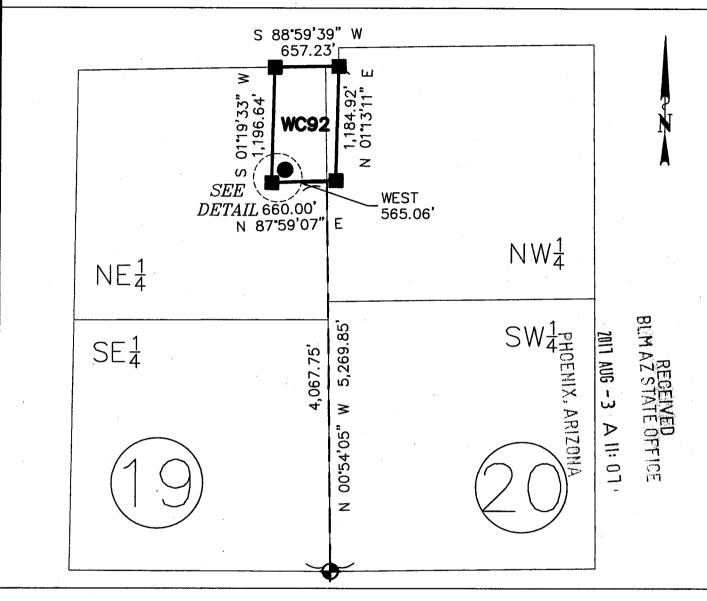
PLACER MINING CLAIM

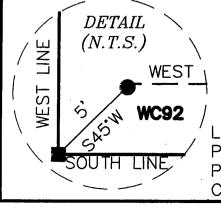
MAMMOTH MINING DISTRICT, PINAL COUNTY, ARIZONA

LOCATED IN THE NE<sup>1</sup><sub>4</sub>, OF SECTION 19 AND THE NW<sup>1</sup><sub>4</sub>, OF SECTION 20,

TOWNSHIP 9 SOUTH, RANGE 18 EAST OF THE GILA AND SALT RIVER

MERIDIAN, ARIZONA





#### 

- LOCATION MONUMENT 1.5"X1.5" POST WITH PLASTIC BOTTLE ATTACHED CONTAINING THE LOCATION NOTICE
- 1.5"X1.5" WOOD POST
- 1939 GLO BRASS CAP SW CORNER SECTION 20

CLAIM ACREAGE = 17.98+/- ACRES

LOCATOR
PHOENIX CEMENT COMPANY
P.O. BOX 428
CLARKDALE, ARIZONA 86324

SCALE: 1" = 1000' 0 500 1000 2000



OFFICIAL RECORDS OF PINAL COUNTY RECORDER Virginia Ross

DATE/TIME:

04/17/2019 1700

FEE:

PAGES:

2

FEE NUMBER:

2019-028777

\$9.00

When recorded, Mail to: Robert Prouty **Phoenix Cement Company** P.O. Box 428 Clarkdale, AZ 86324

### Amended Notice of Mining Location – Placer Claim

Notice is hereby given that the WHITE CLIFFS 93 placer mining claim has been located by Phoenix Cement Company, a Division of the Salt River Pima Maricopa Indian Community, a Federallyrecognized Indian Tribe, doing business as Salt River Materials Group, whose current mailing address is: P.O. Box 428, Clarkdale, AZ 86324.

The claim is located in the Mammoth Mining District, Pinal County, Arizona, and lies within a portion of Lot 1 of Section 20, Township 9 South, Range 18 East of the Gila and Salt River Meridian. The course of the claim is South to North.

The claim is marked by seven substantial posts; one post at the location monument and one post at each corner and three angle points. All monuments are appropriately labeled 1 1/2" x 1 1/2" wood posts extending 4 feet above the ground. The location monument is set inside the southeast corner of the claim, approximately 3.5 feet west of the East line and 3.5 feet north of the South line of the claim.

The claim is described as follows:

Commencing at a 1939 GLO brass cap at the southwest corner of said section 20; thence N89°20'46"E a distance of 657.83 feet along the south line of section 20; thence N00°00'00"E a distance of 4,147.52 feet to a post, the location monument, thence S45°00'00"E a distance of 5.00 feet to a post at the southeast corner of the claim and THE POINT OF BEGINNING; thence S89°10'13"W a distance of 726.35 feet to a post; thence N00°53'55"W a distance of 1,128.37 feet to a post; thence N88°59'39"E a distance of 134.90 feet to a post; thence N00°42'59"W a distance of 189.58 feet to a post; thence N89°10'39"E a distance of 598.26 feet to a post; thence S00°34'35"E a distance of 1,318.30 feet to THE POINT OF BEGINNING. Said claim has an area of 21.71 acres, half of the area according to the official plat(s) of the survey(s) of the said land(s), on file with the BLM.

This amended location is made for the purpose of correcting any defects which may exist in the original location or record thereof, hereby waiving no rights acquired under and by virtue of said original location. The original location notice is recorded in the Official Records of Pinal County Arizona, and filed with the Bureau of Land Management Arizona State Office as follows:

Claim Name White Cliffs 93 Date 6/2/2017 Pinal County Fee # 2017-057813

BLM AMC# AMC 445249

The undersigned agent claims the ground as described above and set forth on the attached map of White Cliffs 93 in Section 20, Township 9 South, Range 18 East of the Gila and Salt River Meridian.

Located and posted on the ground this 22nd day of March, 2019.

PHOENIX, ARIZONA

Locator

Phoenix Cement Company (Owner)

Martin T. Etcheverry, RLS (Agent)

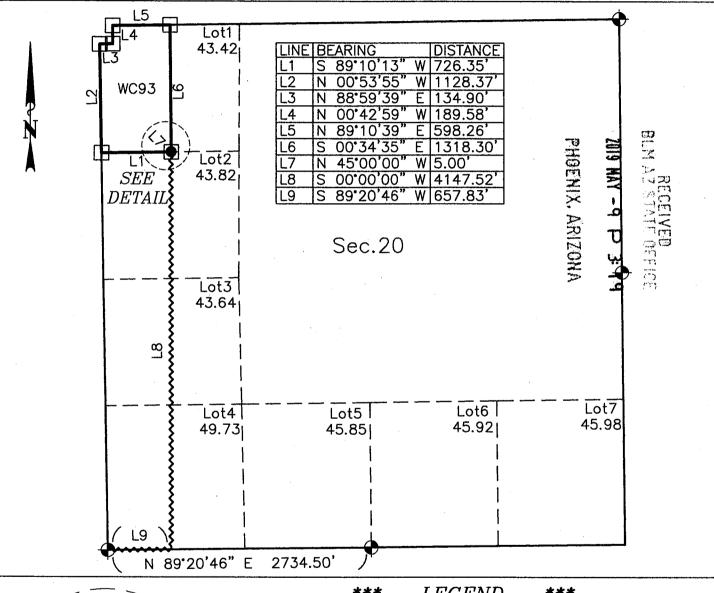
AMENDED PLACER MINING CLAIM

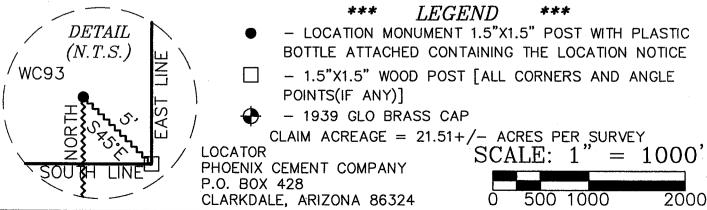
MAMMOTH MINING DISTRICT, PINAL COUNTY, ARIZONA
LOCATED IN A PORTION OF LOT 1, SECTION 20, TOWNSHIP 9 SOUTH, RANGE 18
EAST OF THE GILA AND SALT RIVER MERIDIAN, ARIZONA

Original Claim Information:

 Claim Name
 Date
 Pinal County Fee #
 BLM AMC #

 White Cliffs 93
 6/2/2017
 2017-057813
 AMC 445249





## **Notice of Mining Location - Placer Claim**

Notice is hereby given that the WHITE CLIFFS 93 placer mining claim has been located by Phoenix Cement Company, a Division of the Salt River Pima Maricopa Indian Community, a Federally-recognized Indian Tribe, doing business as Salt River Materials Group, whose current mailing address is: P.O. Box 428, Clarkdale, AZ 86324.

The claim is located in the Mammoth Mining District, Pinal County, Arizona, and lies within the northwest quarter of Section 20, Township 9 South, Range 18 East of the Gila and Salt River Meridian. The course of the claim is North to South.

The claim is marked by five substantial posts; one post at the location monument and one post at each corner. All monuments are appropriately labeled 1 1/2" x 1 1/2" wood posts extending 4 feet above the ground. The location monument is set inside the southeast corner of the claim, approximately 3.5 feet west of the East line and 3.5 feet north of the South line of the claim.

The claim is 1,320 feet or less in the North South direction and 660 feet or less in the East West direction and more particularly described as follows:

Commencing at a 1939 GLO brass cap at the southwest corner of said section 20, thence N00°54'05"W a distance of 4,114.17 feet along the west line of section 20 thence N90°00'00"E a distance of 747.78 feet to a post, the location monument, thence S45°00'00"E a distance of 5.00 feet to a post at the southeast corner of the claim and THE POINT OF BEGINNING; thence N01°14'48"E a distance of 1,173.35 feet to a post; thence S88°59'29"W a distance of 660.00 feet to a post; thence S01°13'11"W a distance of 1,184.92 feet to a post; thence N87°59'07"E a distance of 660.00 feet to THE POINT OF BEGINNING. Said claim has an area of 17.84 Acres+/more or less.

The undersigned agent claims the ground as described above and set forth on the attached map of White Cliffs 93 in Section 20, Township 9 South, Range 18 East of the Gila and Salt River Meridian.

Located and posted on the ground this 2

Locator

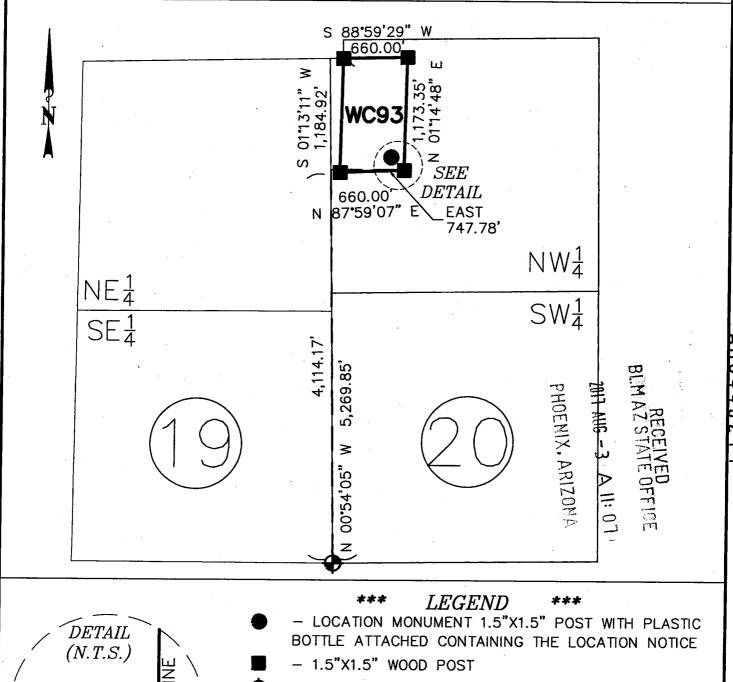
**Phoenix Cement Company (Owner)** 

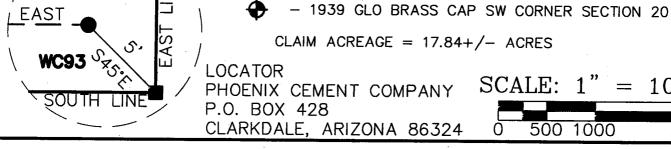
day of June, 2017

Martin T. Etcheverry, RLS (Agent)

PLACER MINING CLAIM

MAMMOTH MINING DISTRICT, PINAL COUNTY, ARIZONA LOCATED IN THE NW1, OF SECTION 20, TOWNSHIP 9 SOUTH, RANGE 18 EAST OF THE GILA AND SALT RIVER MERIDIAN, ARIZONA





1" SCALE: = 1000'500 <u> 20</u>00 1000





DATE/TIME:

FEE NUMBER:

04/17/2019 1700

FEE: PAGES: \$9.00

2

2019-028778

### Notice of Mining Location - Placer Claim

Notice is hereby given that the WHITE CLIFFS 94 placer mining claim has been located by Phoenix Cement Company, a Division of the Salt River Pima Maricopa Indian Community, a Federallyrecognized Indian Tribe, doing business as Salt River Materials Group, whose current mailing address is: P.O. Box 428, Clarkdale, AZ 86324.

The claim is located in the Mammoth Mining District, Pinal County, Arizona, and lies within a portion of Lot 1 of Section 20, Township 9 South, Range 18 East of the Gila and Salt River Meridian. The course of the claim is South to North.

The claim is marked by five substantial posts; one post at the location monument and one post at each corner. All monuments are appropriately labeled 1 ½" x 1 ½" wood posts extending 4 feet above the ground. The location monument is set inside the southwest corner of the claim, approximately 3.5 feet east of the West line and 3.5 feet north of the South line of the claim.

The claim is described as follows:

Commencing at a 1939 GLO brass cap at the southwest corner of said section 20; thence N89°20'46"E a distance of 664.90 feet along the south line of section 20; thence N00°00'00"W a distance of 4,147.44 feet to a post, the location monument; thence S45°00'00"W a distance of 5.00 feet to a post at the southwest corner of the claim and THE POINT OF BEGINNING; thence N00°34'35"W a distance of 1,318.30 feet thence N89°10'39"E a distance of 719.20 feet to a post; thence S00°10'05"W a distance of 1,318.40 feet to a post; thence S89°10'13"W a distance of 702.07 feet to THE POINT OF BEGINNING. Said claim has an area of 21.71 acres, half of the area according to the official plat(s) of the survey(s) of the said land(s), on file with the BLM.

This amended location is made for the purpose of correcting any defects which may exist in the original location or record thereof, hereby waiving no rights acquired under and by virtue of said original location. The original location notice is recorded in the Official Records of Pinal County Arizona, and filed with the Bureau of Land Management Arizona State Office as follows:

Claim Name White Cliffs 94 Date 6/2/2017 Pinal County Fee # 2017-057814

BLM AMC# AMC 445250

The undersigned agent claims the ground as described above and set forth on the attached map of White Cliffs 94 in Section 20, Township 9 South, Range 18 East of the Gila and Salt River Meridian.

Located and posted on the ground this 22n day of March, 2019.

HOENIX, ARIZONA

Locator

Phoenix Cement Company (Owner)

AMENDED PLACER MINING CLAIM

MAMMOTH MINING DISTRICT, PINAL COUNTY, ARIZONA

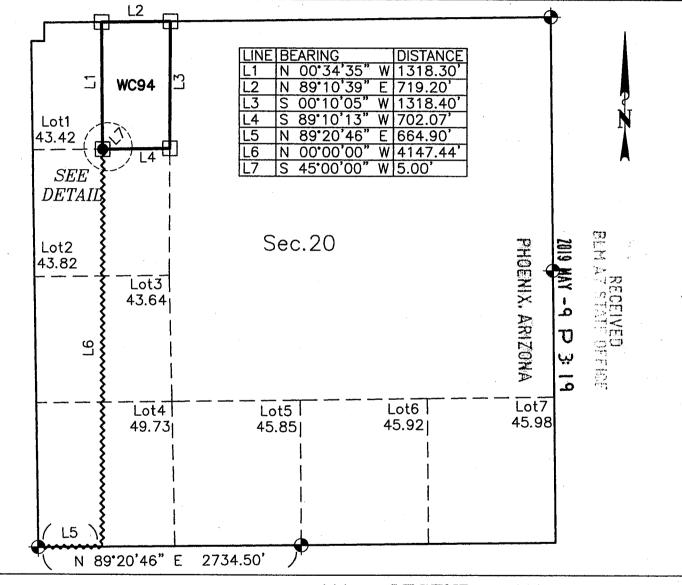
LOCATED IN A PORTION OF LOT 1, SECTION 20, TOWNSHIP 9 SOUTH, RANGE 18

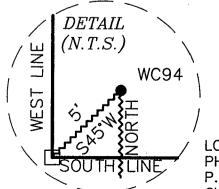
EAST OF THE GILA AND SALT RIVER MERIDIAN, ARIZONA

Original Claim Information:

 Claim Name
 Date
 Pinal County Fee #
 BLM AMC #

 White Cliffs 94
 6/2/2017
 2017-057814
 AMC 445250



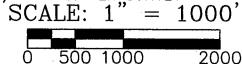


### 

- LOCATION MONUMENT 1.5"X1.5" POST WITH PLASTIC BOTTLE ATTACHED CONTAINING THE LOCATION NOTICE
- 1.5"X1.5" WOOD POST [ALL CORNERS AND ANGLE POINTS(IF ANY)]
- 1939 GLO BRASS CAP

CLAIM ACREAGE = 21.50+/- ACRES PER SURVEY

LOCATOR
PHOENIX CEMENT COMPANY
P.O. BOX 428
CLARKDALE, ARIZONA 86324



## **Notice of Mining Location - Placer Claim**

Notice is hereby given that the **WHITE CLIFFS 94** placer mining claim has been located by Phoenix Cement Company, a Division of the Salt River Pima Maricopa Indian Community, a Federally-recognized Indian Tribe, doing business as Salt River Materials Group, whose current mailing address is: P.O. Box 428, Clarkdale, AZ 86324.

The claim is located in the Mammoth Mining District, Pinal County, Arizona, and lies within the northwest quarter of Section 20, Township 9 South, Range 18 East of the Gila and Salt River Meridian. The course of the claim is North to South.

The claim is marked by five substantial posts; one post at the location monument and one post at each corner. All monuments are appropriately labeled  $1\,\%$ " x  $1\,\%$ " wood posts extending 4 feet above the ground. The location monument is set inside the southwest corner of the claim, approximately 3.5 feet east of the West line and 3.5 feet north of the South line of the claim.

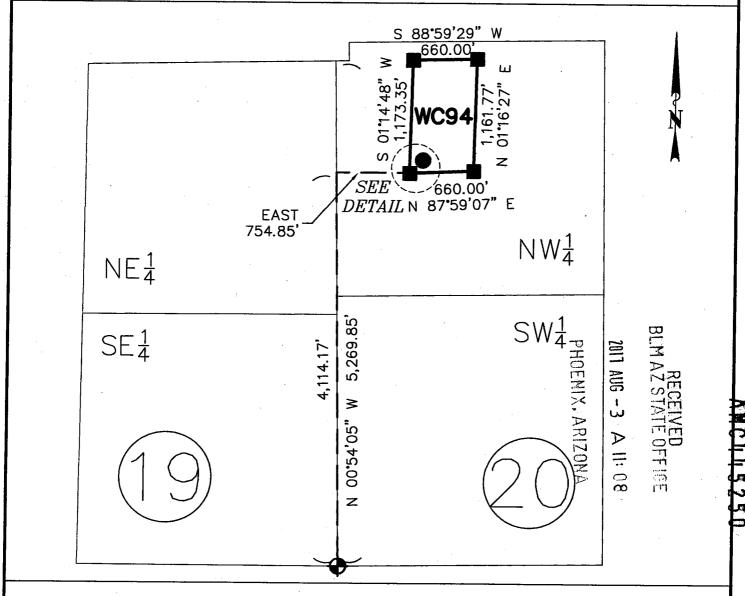
The claim is 1,320 feet or less in the North South direction and 660 feet or less in the East West direction and more particularly described as follows:

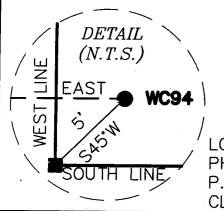
Commencing at a 1939 GLO brass cap at the southwest corner of said section 20, thence N00°54'05"W a distance of 4,114.17 feet along the west line of section 20 thence N90°00'00"E a distance of 754.85 feet to a post, the location monument, thence S45°00'00"W a distance of 5.00 feet to a post at the southwest corner of the claim and THE POINT OF BEGINNING; thence N87°59'07"E a distance of 660.00 feet to a post; thence N01°16'27"E a distance of 1,161.77 feet to a post; thence S88°59'29"W a distance of 660.00 feet to a post; thence S01°14'48"W a distance of 1,173.35 feet to THE POINT OF BEGINNING. Said claim has an area of 17.67 Acres+/more or less.

The undersigned agent claims the ground as described above and set forth	on the	attach	ed⊊
map of White Cliffs 94 in Section 20, Township 9 South, Range 18 East of th	e Gila	and Sal	t River
Meridian.	e Silver	Ē	ZRE
	><	.1.	STE
	AR	ω	$\exists \forall$
Located and posted on the ground this 2nd day of June, 2017	2	$\supset$	OB
<u> </u>	0		
Locator Meeter To the	un	80	A
Phoenix Cement Company (Owner)  Martin T. Etcheverry, RIS (Agent)	//		

PLACER MINING CLAIM

MAMMOTH MINING DISTRICT, PINAL COUNTY, ARIZONA
LOCATED IN THE NW1, OF SECTION 20, TOWNSHIP 9 SOUTH, RANGE 18
EAST OF THE GILA AND SALT RIVER MERIDIAN, ARIZONA





### 

- LOCATION MONUMENT 1.5"X1.5" POST WITH PLASTIC BOTTLE ATTACHED CONTAINING THE LOCATION NOTICE
- - 1.5"X1.5" WOOD POST
- → 1939 GLO BRASS CAP SW CORNER SECTION 20

CLAIM ACREAGE = 17.67+/- ACRES

LOCATOR
PHOENIX CEMENT COMPANY
P.O. BOX 428
CLARKDALE, ARIZONA 86324

SCALE: 1" = 1000' 0 500 1000 2000



# OFFICIAL RECORDS OF PINAL COUNTY RECORDER VIRGINIA ROSS

DATE/TIME:

08/14/2017 829

FEE:

\$10.00

PAGES:

2

FEE NUMBER:

2017-057815



## Notice of Mining Location - Placer Claim

Notice is hereby given that the **WHITE CLIFFS 95** placer mining claim has been located by Phoenix Cement Company, a Division of the Salt River Pima Maricopa Indian Community, a Federally-recognized Indian Tribe, doing business as Salt River Materials Group, whose current mailing address is: P.O. Box 428, Clarkdale, AZ 86324.

The claim is located in the Mammoth Mining District, Pinal County, Arizona, and lies within the northwest quarter of Section 20, Township 9 South, Range 18 East of the Gila and Salt River Meridian. The course of the claim is North to South.

The claim is marked by five substantial posts; one post at the location monument and one post at each corner. All monuments are appropriately labeled  $1\,\%$ " x  $1\,\%$ " wood posts extending 4 feet above the ground. The location monument is set inside the southeast corner of the claim, approximately 3.5 feet west of the East line and 3.5 feet north of the South line of the claim.

The claim is 1,320 feet or less in the North South direction and 660 feet or less in the East West direction and more particularly described as follows:

Commencing at a 1939 GLO brass cap at the southwest corner of said section 20, thence N00°54'05"W a distance of 4,160.58 feet along the west line of section 20 thence N90°00'00"E a distance of 2,067.70 feet to a post, the location monument, thence S45°00'00"E a distance of 5.00 feet to a post at the southeast corner of the claim and THE POINT OF BEGINNING; thence N01°18'08"E a distance of 1,150.20 feet to a post; thence S88°59'29"W a distance of 660.00 feet to a post; thence S01°16'27"W a distance of 1,161.77 feet to a post; thence N87°59'07"E a distance of 660.00 feet to THE POINT OF BEGINNING. Said claim has an area of 17.49 Acres+/-more or less.

The undersigned agent claims the ground as described above and set forth on the attached map of White Cliffs 95 in Section 20, Township 9 South, Range 18 East of the Gila and Salt River Meridian.

ocated and posted on the ground this $\frac{2^{nq}}{2^{nq}}$ day of June, 20	201
--	-----

Locator

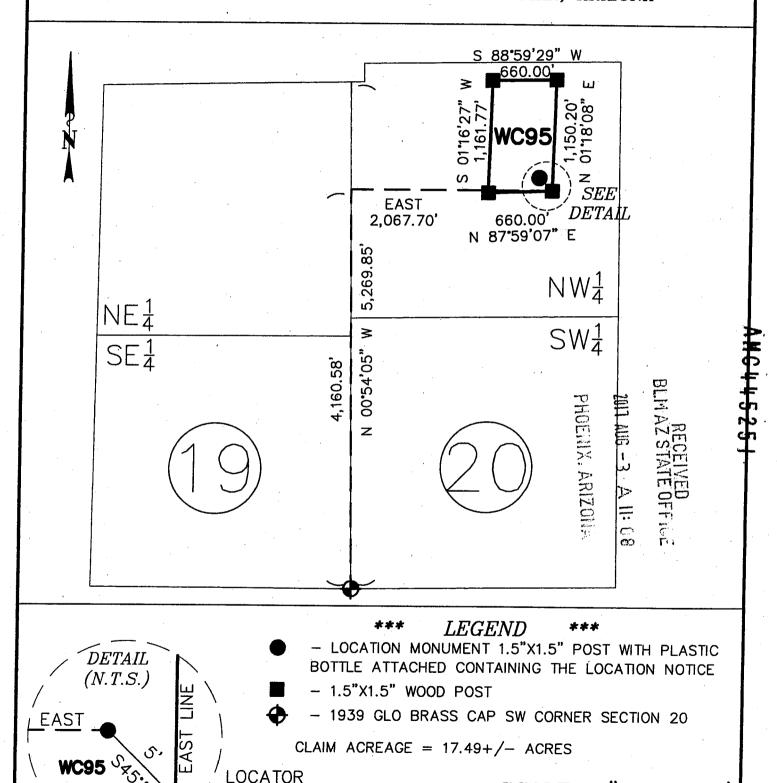
**Phoenix Cement Company (Owner)** 

Martin T. Etcheverry, RLS/Agent)

BLM AZ STATE OFFICE
2011 AUG -3 A II: C8

PLACER MINING CLAIM

MAMMOTH MINING DISTRICT, PINAL COUNTY, ARIZONA
LOCATED IN THE NW4, OF SECTION 20, TOWNSHIP 9 SOUTH, RANGE 18
EAST OF THE GILA AND SALT RIVER MERIDIAN, ARIZONA



PHOENIX CEMENT COMPANY

CLARKDALE, ARIZONA 86324

P.O. BOX 428

SCALE:

500

1000

1000'

2000







# OFFICIAL RECORDS OF PINAL COUNTY RECORDER VIRGINIA ROSS

DATE/TIME:

08/14/2017 829

FEE: PAGES: \$10.00

FEE NUMBER:

2017-057816



## **Notice of Mining Location - Placer Claim**

Notice is hereby given that the **WHITE CLIFFS 96** placer mining claim has been located by Phoenix Cement Company, a Division of the Salt River Pima Maricopa Indian Community, a Federally-recognized Indian Tribe, doing business as Salt River Materials Group, whose current mailing address is: P.O. Box 428, Clarkdale, AZ 86324.

The claim is located in the Mammoth Mining District, Pinal County, Arizona, and lies within the northwest quarter of Section 20, Township 9 South, Range 18 East of the Gila and Salt River Meridian. The course of the claim is North to South.

The claim is marked by five substantial posts; one post at the location monument and one post at each corner. All monuments are appropriately labeled  $1\,\%$ " x  $1\,\%$ " wood posts extending 4 feet above the ground. The location monument is set inside the southwest corner of the claim, approximately 3.5 feet east of the West line and 3.5 feet north of the South line of the claim.

The claim is 1,320 feet or less in the North South direction and 660 feet or less in the East West direction and more particularly described as follows:

Commencing at a 1939 GLO brass cap at the southwest corner of said section 20, thence N00°54'05"W a distance of 4,160.58 feet along the west line of section 20 thence N90°00'00"E a distance of 2,074.77 feet to a post, the location monument, thence S45°00'00"W a distance of 5.00 feet to a post at the southwest corner of the claim and THE POINT OF BEGINNING; thence N87°59'07"E a distance of 660.00 feet to a post; thence N00°21'52"W a distance of 1,137.75 feet to a post; thence S88°59'29"W a distance of 626.31 feet to a post; thence S01°18'08"W a distance of 1,150.20 feet to THE POINT OF BEGINNING. Said claim has an area of 16.88 Acres+/-more or less.

The undersigned agent claims the ground as described above and set forth on the attached map of White Cliffs 96 in Section 20, Township 9 South, Range 18 East of the Gila and Salt River Meridian.

ocated and posted on the ground this	2nd	day of June,	201

Locator
Phoenix Cement Company (Owner)

Martin T. Etcheverry, RLS (Agent)

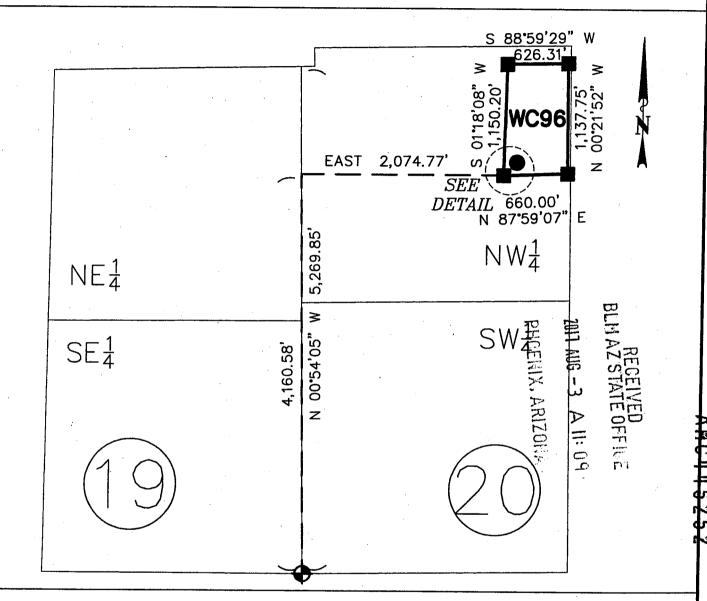
BLM AZ STATE OFF

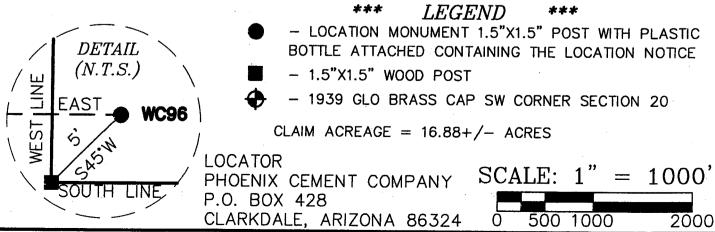
PLACER MINING CLAIM

MAMMOTH MINING DISTRICT, PINAL COUNTY, ARIZONA

LOCATED IN THE NW1, OF SECTION 20, TOWNSHIP 9 SOUTH, RANGE 18

EAST OF THE GILA AND SALT RIVER MERIDIAN. ARIZONA





## Notice of Mining Location - Placer Claim

Notice is hereby given that the WHITE CLIFFS 97 placer mining claim has been located by Phoenix Cement Company, a Division of the Salt River Pima Maricopa Indian Community, a Federally-recognized Indian Tribe, doing business as Salt River Materials Group, whose current mailing address is: P.O. Box 428, Clarkdale, AZ 86324.

The claim is located in the Mammoth Mining District, Pinal County, Arizona, and lies within the northwest quarter and northeast quarter of Section 20, Township 9 South, Range 18 East of the Gila and Salt River Meridian. The course of the claim is North to South.

The claim is marked by five substantial posts; one post at the location monument and one post at each corner. All monuments are appropriately labeled 1 ½" x 1 ½" wood posts extending 4 feet above the ground. The location monument is set inside the southeast corner of the claim, approximately 3.5 feet west of the East line and 3.5 feet north of the South line of the claim.

The claim is 1,320 feet or less in the North South direction and 660 feet or less in the East West direction and more particularly described as follows:

Commencing at a 1939 GLO brass cap at the southwest corner of said section 20, thence N00°54'05"W a distance of 4,193.43 feet along the west line of section 20 thence N90°00'00"E a distance of 3,387.74 feet to a post, the location monument, thence S45°00'00"E a distance of 5.00 feet to a post at the southeast corner of the claim and THE POINT OF BEGINNING; thence N00°21'52"W a distance of 1,318.67 feet to a post; thence S89°10'57"W a distance of 632.31 feet to a post; thence S00°50'17"W a distance of 1,319.41 feet to a post; thence N89°09'45"E a distance of 660.00 feet to THE POINT OF BEGINNING. Said claim has an area of 19.56 Acres+/more or less.

The undersigned agent claims the ground as described above and set forth on the attached  $\varpi$ map of White Cliffs 97 in Section 20, Township 9 South, Range 18 East of the Gila and Salt River Meridian.

Located and posted on the ground this day of June, 2017

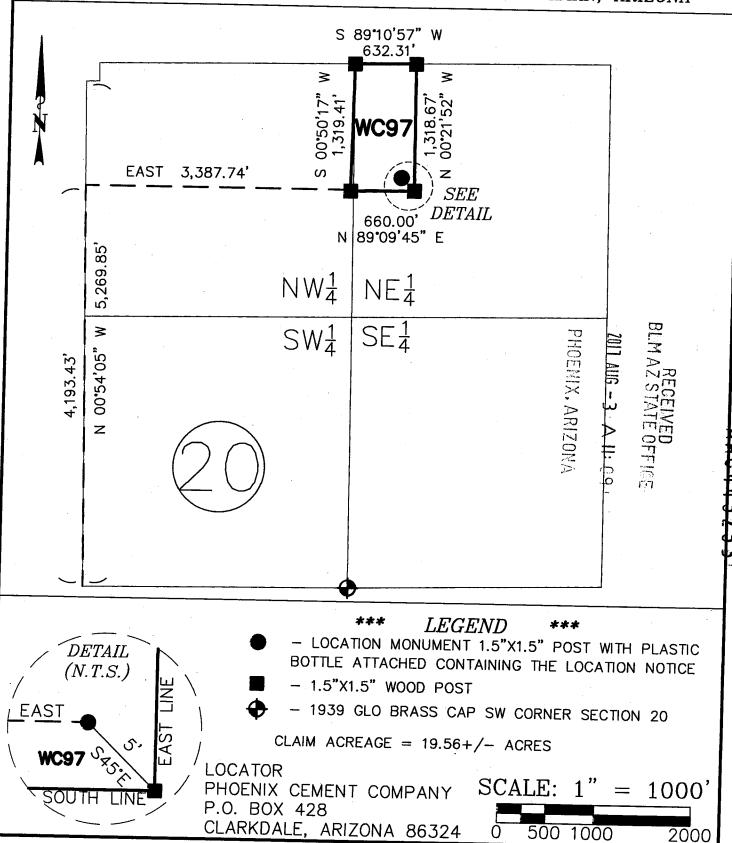
Locator **Phoenix Cement Company (Owner)** 

Martin T. Etcheverry, RLS (Agent)

## WHITE CLIFFS 9-

PLACER MINING CLAIM

MAMMOTH MINING DISTRICT, PINAL COUNTY, ARIZONA LOCATED IN THE  $NW_4^1$  &  $NE_4^1$ , OF SECTION 20, TOWNSHIP 9 SOUTH, RANGE 18 EAST OF THE GILA AND SALT RIVER MERIDIAN, ARIZONA



## **Notice of Mining Location - Placer Claim**

Notice is hereby given that the **WHITE CLIFFS 98** placer mining claim has been located by Phoenix Cement Company, a Division of the Salt River Pima Maricopa Indian Community, a Federally-recognized Indian Tribe, doing business as Salt River Materials Group, whose current mailing address is: P.O. Box 428, Clarkdale, AZ 86324.

The claim is located in the Mammoth Mining District, Pinal County, Arizona, and lies within the northeast quarter of Section 20, Township 9 South, Range 18 East of the Gila and Salt River Meridian. The course of the claim is North to South.

The claim is marked by five substantial posts; one post at the location monument and one post at each corner. All monuments are appropriately labeled  $1\,\%$ " x  $1\,\%$ " wood posts extending 4 feet above the ground. The location monument is set inside the southwest corner of the claim, approximately 3.5 feet east of the West line and 3.5 feet north of the South line of the claim.

The claim is 1,320 feet or less in the North South direction and 660 feet or less in the East West direction and more particularly described as follows:

Commencing at a 1939 GLO brass cap at the southwest corner of said section 20, thence N00°54'05"W a distance of 4,193.43 feet along the west line of section 20 thence N90°00'00"E a distance of 3,394.81 feet to a post, the location monument, thence S45°00'00"W a distance of 5.00 feet to a post at the southwest corner of the claim and THE POINT OF BEGINNING; thence N89°09'45"E a distance of 660.00 feet to a post; thence N00°21'51"W a distance of 1,318.50 feet to a post; thence S89°10'36"W a distance of 660.00 feet to a post; thence S00°21'52"E a distance of 1,318.67 feet to THE POINT OF BEGINNING. Said claim has an area of 19.98 Acres+/-more or less.

The undersigned agent claims the ground as described above and set forth on the attached map of White Cliffs 98 in Section 20, Township 9 South, Range 18 East of the Gila and Salt River Meridian.

Located and posted on the ground this day of June, 2017

Locator

Phoenix Cement Company (Owner)

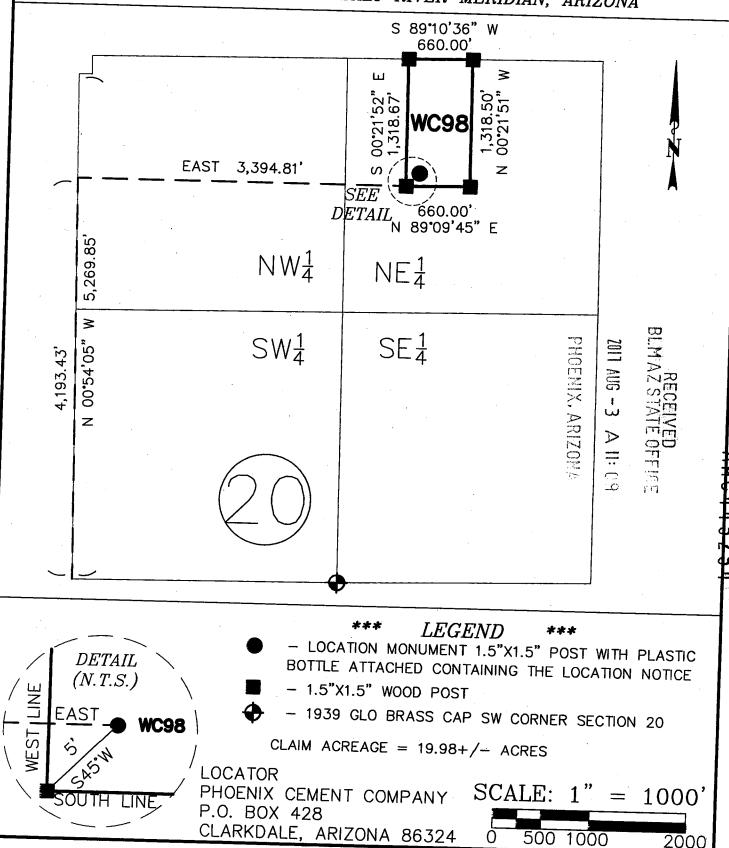
Martin T. Etcheverry, RLS (Agent)

PLACER MINING CLAIM

MAMMOTH MINING DISTRICT, PINAL COUNTY, ARIZONA

LOCATED IN THE NE<sup>4</sup>, OF SECTION 20, TOWNSHIP 9 SOUTH, RANGE 18

EAST OF THE GILA AND SALT RIVER MERIDIAN, ARIZONA



## **Notice of Mining Location - Placer Claim**

Notice is hereby given that the **WHITE CLIFFS 99** placer mining claim has been located by Phoenix Cement Company, a Division of the Salt River Pima Maricopa Indian Community, a Federally-recognized Indian Tribe, doing business as Salt River Materials Group, whose current mailing address is: P.O. Box 428, Clarkdale, AZ 86324.

The claim is located in the Mammoth Mining District, Pinal County, Arizona, and lies within the northeast quarter of Section 20, Township 9 South, Range 18 East of the Gila and Salt River Meridian. The course of the claim is North to South.

The claim is marked by five substantial posts; one post at the location monument and one post at each corner. All monuments are appropriately labeled 1 %" x 1 %" wood posts extending 4 feet above the ground. The location monument is set inside the southeast corner of the claim, approximately 3.5 feet west of the East line and 3.5 feet north of the South line of the claim.

The claim is 1,320 feet or less in the North South direction and 660 feet or less in the East West direction and more particularly described as follows:

Commencing at a 1939 GLO brass cap at the southwest corner of said section 20, thence N00°54'05"W a distance of 4,212.73 feet along the west line of section 20 thence N90°00'00"E a distance of 4,707.90 feet to a post, the location monument, thence S45°00'00"E a distance of 5.00 feet to a post at the southeast corner of the claim and THE POINT OF BEGINNING; thence N00°21'51"W a distance of 1,318.34 feet to a post; thence S89°10'36"W a distance of 660.00 feet to a post; thence S00°21'51"E a distance of 1,318.50 feet to a post; thence N89°09'45"E a distance of 660.00 feet to THE POINT OF BEGINNING. Said claim has an area of 19.98 Acres+/-more or less.

The undersigned agent claims the ground as described above and set forth on the attached map of White Cliffs 99 in Section 20, Township 9 South, Range 18 East of the Gila and Salt River Meridian.

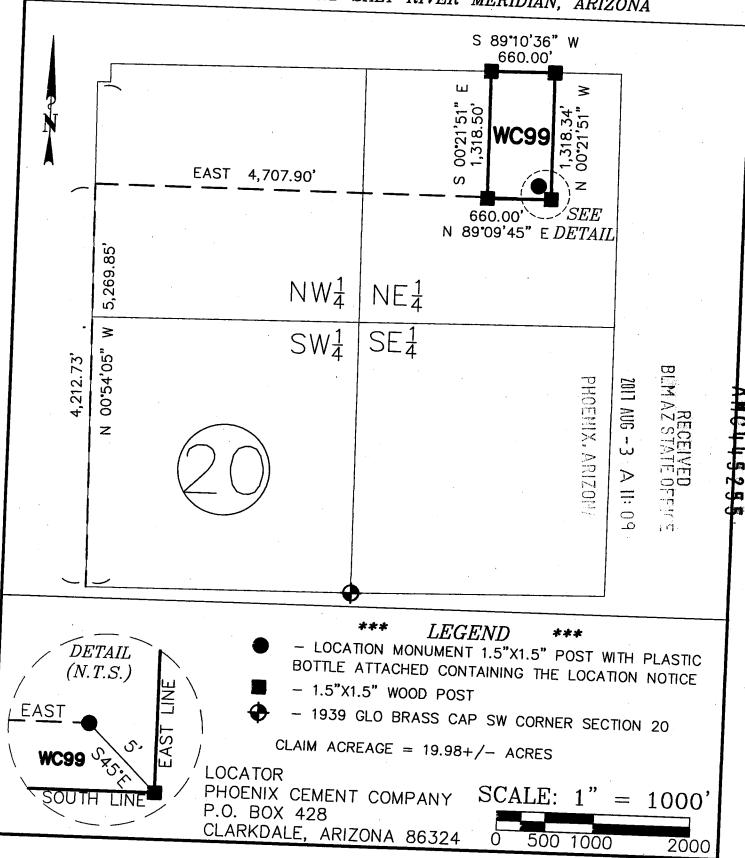
	H		A
0.04	><	9	SC
Located and posted on the ground this $\frac{2^{nq}}{2^{nq}}$ day of June, 2017	> = = = = = = = = = = = = = = = = = = =	W	3.5
	N	$\supset$	OE
Locator Matint			1
Phoenix Cement Company (Owner)  Martin T. Etcheverry, RLS (Agent)		9	m

PLACER MINING CLAIM

MAMMOTH MINING DISTRICT, PINAL COUNTY, ARIZONA

LOCATED IN THE NE<sup>1</sup><sub>4</sub>, OF SECTION 20, TOWNSHIP 9 SOUTH, RANGE 18

EAST OF THE GILA AND SALT RIVER MERIDIAN, ARIZONA



# Notice of Mining Location - Placer Claim

Notice is hereby given that the **WHITE CLIFFS 100** placer mining claim has been located by Phoenix Cement Company, a Division of the Salt River Pima Maricopa Indian Community, a Federally-recognized Indian Tribe, doing business as Salt River Materials Group, whose current mailing address is: P.O. Box 428, Clarkdale, AZ 86324.

The claim is located in the Mammoth Mining District, Pinal County, Arizona, and lies within the northeast quarter of Section 20, Township 9 South, Range 18 East of the Gila and Salt River Meridian. The course of the claim is North to South.

The claim is marked by five substantial posts; one post at the location monument and one post at each corner. All monuments are appropriately labeled  $1 \frac{1}{2}$ " x  $1 \frac{1}{2}$ " wood posts extending 4 feet above the ground. The location monument is set inside the southwest corner of the claim, approximately 3.5 feet east of the West line and 3.5 feet north of the South line of the claim.

The claim is 1,320 feet or less in the North South direction and 660 feet or less in the East West direction and more particularly described as follows:

Commencing at a 1939 GLO brass cap at the southwest corner of said section 20, thence N00°54'05"W a distance of 4,212.73 feet along the west line of section 20 thence N90°00'00"E a distance of 4,714.97 feet to a post, the location monument, thence S45°00'00"W a distance of 5.00 feet to a post at the southwest corner of the claim and THE POINT OF BEGINNING; thence N89°09'45"E a distance of 660.00 feet to a post; thence N00°21'51"W a distance of 1,318.18 feet to a post; thence S89°10'36"W a distance of 660.00 feet to a post; thence S00°21'51"E a distance of 1,318.34 feet to THE POINT OF BEGINNING. Said claim has an area of 19.97 Acres+/-more or less.

The undersigned agent claims the ground as described above and set forth on the attached map of White Cliffs 100 in Section 20, Township 9 South, Range 18 East of the Gila and Salt River Meridian.

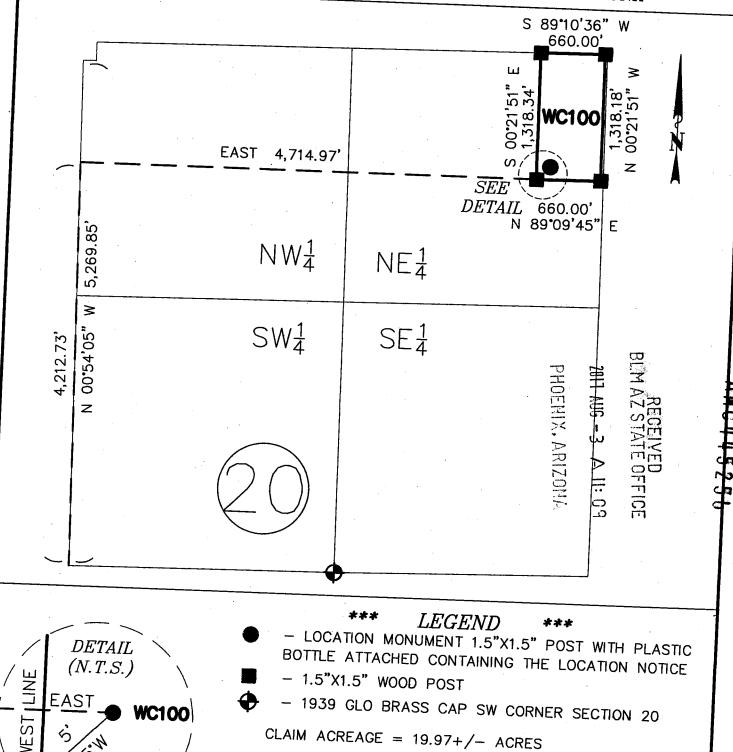
		100		77.77
Located and posted on the ground this_	) nd	( .A	ů	
5 · · · · · · · · · · · · · · · · · · ·	day of June, 2017	REZ	$\supset$	
Locator	Motor	<u> </u>	=	7
Phoenix Cement Company (Owner)	Martin T. Etcheverry, RLS (Agent)	17		हम्

PLACER MINING CLAIM

MAMMOTH MINING DISTRICT, PINAL COUNTY, ARIZONA

LOCATED IN THE NE4, OF SECTION 20, TOWNSHIP 9 SOUTH, RANGE 18

EAST OF THE GILA AND SALT RIVER MERIDIAN, ARIZONA



LOCATOR

P.O. BOX 428

PHOENIX CEMENT COMPANY

CLARKDALE, ARIZONA 86324

SCALE: 1" =

1000

500

1000'

2000





DATE/TIME:

FEE NUMBER:

04/17/2019 1700

FEE:

\$9.00 2

PAGES:

2019-028779

### **Amended Notice of Mining Location – Placer Claim**

Notice is hereby given that the WHITE CLIFFS 101 placer mining claim has been located by Phoenix Cement Company, a Division of the Salt River Pima Maricopa Indian Community, a Federallyrecognized Indian Tribe, doing business as Salt River Materials Group, whose current mailing address is: P.O. Box 428, Clarkdale, AZ 86324.

The claim is located in the Mammoth Mining District, Pinal County, Arizona, and lies within a portion of Lot 7 of Section 19, Township 9 South, Range 18 East of the Gila and Salt River Meridian. The course of the claim is North to South.

The claim is marked by five substantial posts; one post at the location monument and one post at each corner. All monuments are appropriately labeled 1 ½" x 1 ½" wood posts extending 4 feet above the ground. The location monument is set inside the northeast corner of the claim, approximately 3.5 feet west of the East line and 3.5 feet south of the North line of the claim.

The claim is described as follows:

Commencing at a 1939 GLO brass cap at the northwest corner of said section 19; thence N88°59'39"E a distance of 613.44 feet along the north line of section 19; thence S00°00'00"E a distance of 1,294.04 feet to a post, the location monument; thence N45°00'00"E a distance of 5.00 feet to a post at the northeast corner of the claim and THE POINT OF BEGINNING; thence S01°06'28"W a distance of 1,291.30 feet to a post; thence S89°40'13"W a distance of 657.76 feet to a post; thence N01°27'53"E a distance of 1,287.71 feet to a post; thence N89°20'02"E a distance of 649.84 feet to THE POINT OF BEGINNING. Said claim has an area of 19.34 acres, half of the area according to the official plat(s) of the survey(s) of the said land(s), on file with the BLM.

This amended location is made for the purpose of correcting any defects which may exist in the original location or record thereof, hereby waiving no rights acquired under and by virtue of said original location. The original location notice is recorded in the Official Records of Pinal County Arizona, and filed with the Bureau of Land Management Arizona State Office as follows:

Claim Name White Cliffs 101

Date 5/30/2017 Pinal County Fee # 2017-057822

BLM AMC # AMC 445257

The undersigned agent claims the ground as described above and set forth on the attached map of White Cliffs 101 in Section 19, Township 9 South, Range 18 East of the Gila and Salt River Meridian.

Located and posted on the ground this 22nd day of March, 2019.

Locator

Phoenix Cement Company (Owner)

Martin T. Etcheverry, RLS (Agent)

AMENDED PLACER MINING CLAIM

MAMMOTH MINING DISTRICT, PINAL COUNTY, ARIZONA

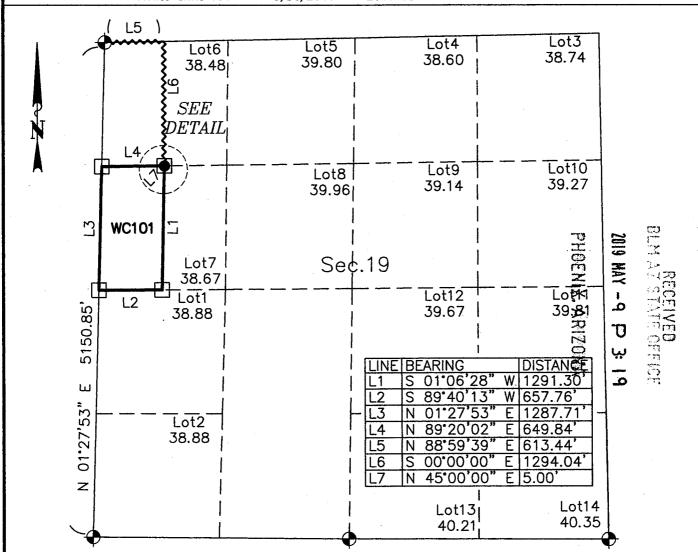
LOCATED IN A PORTION OF LOT 7, SECTION 19, TOWNSHIP 9 SOUTH, RANGE 18

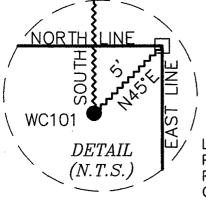
EAST OF THE GILA AND SALT RIVER MERIDIAN, ARIZONA

Original Claim Information:

 Claim Name
 Date
 Pinal County Fee #
 BLM AMC #

 White Cliffs 101
 5/30/2017
 2017-057822
 AMC 445257



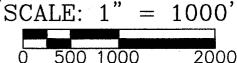


#### \*\*\* LEGEND \*\*\*

- LOCATION MONUMENT 1.5"X1.5" POST WITH PLASTIC BOTTLE ATTACHED CONTAINING THE LOCATION NOTICE
- 1.5"X1.5" WOOD POST [ALL CORNERS AND ANGLE POINTS(IF ANY)]
- 🗦 1939 GLO BRASS CAP

CLAIM ACREAGE = 19.34+/- ACRES PER SURVEY

LOCATOR
PHOENIX CEMENT COMPANY
P.O. BOX 428
CLARKDALE, ARIZONA 86324



## **Notice of Mining Location - Placer Claim**

Notice is hereby given that the **WHITE CLIFFS 101** placer mining claim has been located by Phoenix Cement Company, a Division of the Salt River Pima Maricopa Indian Community, a Federally-recognized Indian Tribe, doing business as Salt River Materials Group, whose current mailing address is: P.O. Box 428, Clarkdale, AZ 86324.

The claim is located in the Mammoth Mining District, Pinal County, Arizona, and lies within the northwest quarter of Section 19, Township 9 South, Range 18 East of the Gila and Salt River Meridian. The course of the claim is North to South.

The claim is marked by five substantial posts; one post at the location monument and one post at each corner. All monuments are appropriately labeled  $1\,\%$ " x  $1\,\%$ " wood posts extending 4 feet above the ground. The location monument is set inside the northeast corner of the claim, approximately 3.5 feet west of the East line and 3.5 feet south of the North line of the claim.

The claim is 1,320 feet or less in the North South direction and 660 feet or less in the East West direction and more particularly described as follows:

Commencing at a 1939 GLO brass cap at the northwest corner of said section 19, thence N88°59'39"E a distance of 625.21 feet along the north line of section 19 thence S00°00'00"E a distance of 1,269.04 feet to a post, the location monument, thence N45°00'00"E a distance of 5.00 feet to a post at the northeast corner of the claim and THE POINT OF BEGINNING; thence S87°59'07"W a distance of 660.00 feet to a post; thence S01°23'14"W a distance of 1,278.10 feet to a post; thence N88°16'26"E a distance of 660.00 feet to a post; thence N01°22'43"E a distance of 1,281.42 feet to THE POINT OF BEGINNING. Said claim has an area of 19.36 Acres+/-more or less.

The undersigned agent claims the ground as described above and set forth on the attached map of White Cliffs 101 in Section 19, Township 9 South, Range 18 East of the Gila and Salt River Meridian.

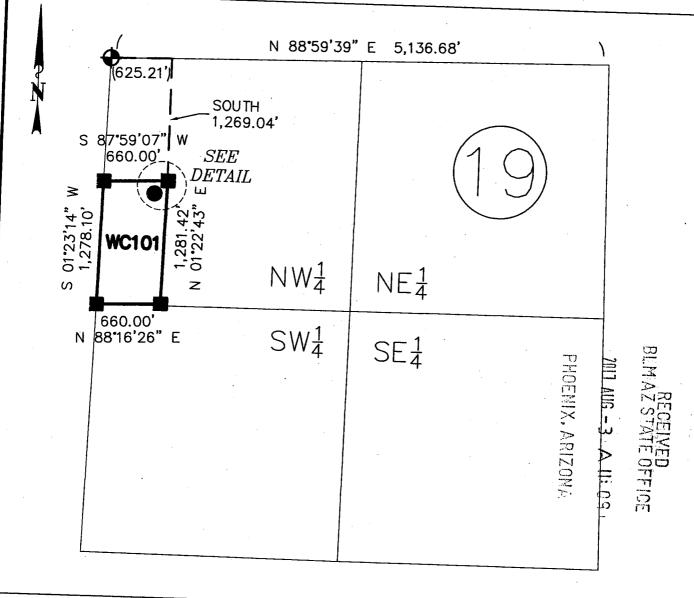
Located and posted on the ground this	ady of Iviay, 2017	2011	B
Locator Phoenix Cement Company (Owner)	Martin T. Etcheverry, RLS (Agent)	ΛUG - B	RECEIN VZ STAT
	RIZONA	A II: 09	E OFFICE

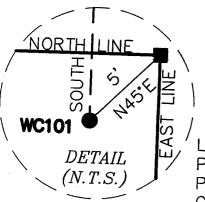
PLACER MINING CLAIM

MAMMOTH MINING DISTRICT, PINAL COUNTY, ARIZONA

LOCATED IN THE NW4, OF SECTION 19, TOWNSHIP 9 SOUTH, RANGE 18

EAST OF THE GILA AND SALT RIVER MERIDIAN, ARIZONA





\*\*\* LEGEND \*\*\*

- LOCATION MONUMENT 1.5"X1.5" POST WITH PLASTIC BOTTLE ATTACHED CONTAINING THE LOCATION NOTICE

- 1.5"X1.5" WOOD POST
- 1939 GLO BRASS CAP NW CORNER SECTION 19

CLAIM ACREAGE = 19.36+/- ACRES

LOCATOR
PHOENIX CEMENT COMPANY
P.O. BOX 428

SCALE: 1" = 1000' 0 500 1000 2000

CLARKDALE, ARIZONA 86324





DATE/TIME:

04/17/2019 1700

FEE:

\$9.00 2

PAGES: FEE NUMBER:

2019-028780

### Amended Notice of Mining Location – Placer Claim

Notice is hereby given that the WHITE CLIFFS 102 placer mining claim has been located by Phoenix Cement Company, a Division of the Salt River Pima Maricopa Indian Community, a Federallyrecognized Indian Tribe, doing business as Salt River Materials Group, whose current mailing address is: P.O. Box 428, Clarkdale, AZ 86324.

The claim is located in the Mammoth Mining District, Pinal County, Arizona, and lies within a portion of Lot 7 of Section 19, Township 9 South, Range 18 East of the Gila and Salt River Meridian. The course of the claim is North to South.

The claim is marked by five substantial posts; one post at the location monument and one post at each corner. All monuments are appropriately labeled 1 ½" x 1 ½" wood posts extending 4 feet above the ground. The location monument is set inside the northwest corner of the claim, approximately 3.5 feet east of the West line and 3.5 feet south of the North line of the claim.

The is claim described as follows:

Commencing at a 1939 GLO brass cap at the northwest corner of said section 19; thence N88°59'39"E a distance of 620.51 feet along the north line of section 19; thence S00°00'00"E a distance of 1,294.17 feet to a post, the location monument; thence N45°00'00"W a distance of 5.00 feet to a post at the northwest corner of the claim and THE POINT OF BEGINNING; thence N89°20'02"E a distance of 647.88 feet to a post; thence S00°45'02"W a distance of 1,294.93 feet to a post; thence S89°40'13"W a distance of 655.84 feet to a post; thence N01°06'28"E a distance of 1,291.30 feet to THE POINT OF BEGINNING. Said claim has an area of 19.33 acres, half of the area according to the official plat(s) of the survey(s) of the said land(s), on file with the BLM.

This amended location is made for the purpose of correcting any defects which may exist in the original location or record thereof, hereby waiving no rights acquired under and by virtue of said original location. The original location notice is recorded in the Official Records of Pinal County Arizona, and filed with the Bureau of Land Management Arizona State Office as follows:

Claim Name White Cliffs 102

Date 5/30/2017 Pinal County Fee # 2017-057823

BLM AMC# AMC 445258

The undersigned agent claims the ground as described above and set forth on the attached map of White Cliffs 102 in Section 19, Township 9 South, Range 18 East of the Gila and Salt River Meridian.

Located and posted on the ground this and day of March, 2019.

Locator

Phoenix Cement Company (Owner)

Martin T. Etcheverry, RLS (Agent)

AMENDED PLACER MINING CLAIM

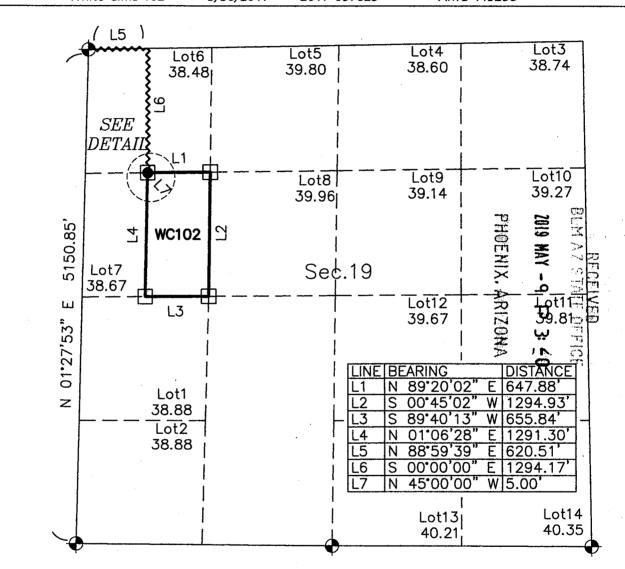
MAMMOTH MINING DISTRICT, PINAL COUNTY, ARIZONA LOCATED IN A PORTION OF LOT 7, SECTION 19, TOWNSHIP 9 SOUTH, RANGE 18 EAST OF THE GILA AND SALT RIVER MERIDIAN, ARIZONA

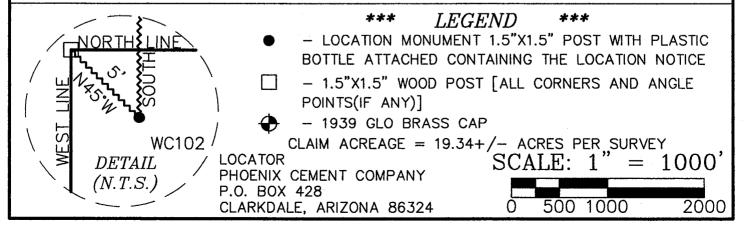
Original Claim Information:

Claim Name White Cliffs 102 <u>Date</u> 5/30/2017

Pinal County Fee # 2017-057823

BLM AMC # AMC 445258





# Notice of Mining Location - Placer Claim

Notice is hereby given that the **WHITE CLIFFS 102** placer mining claim has been located by Phoenix Cement Company, a Division of the Salt River Pima Maricopa Indian Community, a Federally-recognized Indian Tribe, doing business as Salt River Materials Group, whose current mailing address is: P.O. Box 428, Clarkdale, AZ 86324.

The claim is located in the Mammoth Mining District, Pinal County, Arizona, and lies within the northwest quarter of Section 19, Township 9 South, Range 18 East of the Gila and Salt River / Meridian. The course of the claim is North to South.

The claim is marked by five substantial posts; one post at the location monument and one post at each corner. All monuments are appropriately labeled  $1\,\%$ " x  $1\,\%$ " wood posts extending 4 feet above the ground. The location monument is set inside the northwest corner of the claim, approximately 3.5 feet east of the West line and 3.5 feet south of the North line of the claim.

The claim is 1,320 feet or less in the North South direction and 660 feet or less in the East West direction and more particularly described as follows:

Commencing at a 1939 GLO brass cap at the northwest corner of said section 19, thence N88°59'39"E a distance of 632.29 feet along the north line of section 19 thence S00°00'00"E a distance of 1,269.16 feet to a post, the location monument, thence N45°00'00"W a distance of 5.00 feet to a post at the northwest corner of the claim and THE POINT OF BEGINNING; thence S01°22'43"W a distance of 1,281.42 feet to a post; thence N88°16'26"E a distance of 660.00 feet to a post; thence N01°22'13"E a distance of 1,284.74 feet to a post; thence S87°59'07"W a distance of 660.00 feet to THE POINT OF BEGINNING. Said claim has an area of 19.41 Acres+/-more or less.

The undersigned agent claims the ground as described above and set forth on the attached map of White Cliffs 102 in Section 19, Township 9 South, Range 18 East of the Gila and Salt River Meridian.

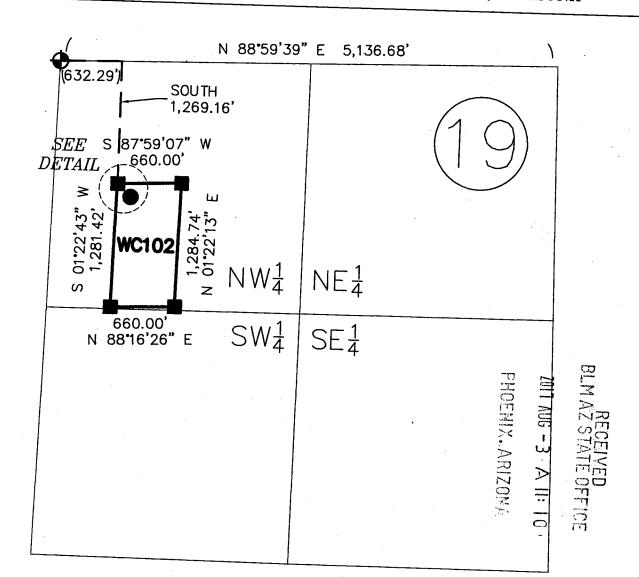
Located and posted on the ground this  $30^{10}$  day of May, 2017  $\frac{2}{30}$  Locator  $\frac{2}{30}$ 

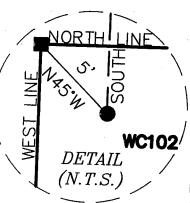
Phoenix Cement Company (Owner)

Martin T. Etcheverry, RLS (Agent)

PLACER MINING CLAIM

MAMMOTH MINING DISTRICT, PINAL COUNTY, ARIZONA LOCATED IN THE NW4, OF SECTION 19, TOWNSHIP 9 SOUTH, RANGE 18 EAST OF THE GILA AND SALT RIVER MERIDIAN, ARIZONA





\*\*\* LEGEND \*\*\*

 LOCATION MONUMENT 1.5"X1.5" POST WITH PLASTIC BOTTLE ATTACHED CONTAINING THE LOCATION NOTICE

- 1.5"X1.5" WOOD POST

- 1939 GLO BRASS CAP NW CORNER SECTION 19

CLAIM ACREAGE = 19.41+/- ACRES

LOCATOR
PHOENIX CEMENT COMPANY
P.O. BOX 428
CLARKDALE, ARIZONA 86324

SCALE: 1" = 1000'

2000

0 500 1000

1 - h

OFFICIAL RECORDS OF PINAL COUNTY RECORDER Virginia Ross

DATE/TIME:

FEE NUMBER:

04/17/2019 1700

FEE:

\$9.00 2

PAGES:

2019-028781

When recorded, Mail to: Robert Prouty Phoenix Cement Company P.O. Box 428 Clarkdale, AZ 86324

### Amended Notice of Mining Location - Placer Claim

Notice is hereby given that the **WHITE CLIFFS 103** placer mining claim has been located by Phoenix Cement Company, a Division of the Salt River Pima Maricopa Indian Community, a Federally-recognized Indian Tribe, doing business as Salt River Materials Group, whose current mailing address is: P.O. Box 428, Clarkdale, AZ 86324.

The claim is located in the Mammoth Mining District, Pinal County, Arizona, and lies within a portion of Lot 8 of Section 19, Township 9 South, Range 18 East of the Gila and Salt River Meridian. The course of the claim is North to South.

The claim is marked by five substantial posts; one post at the location monument and one post at each corner. All monuments are appropriately labeled 1 ½" x 1 ½" wood posts extending 4 feet above the ground. The location monument is set inside the northeast corner of the claim, approximately 3.5 feet west of the East line and 3.5 feet south of the North line of the claim.

The claim is described as follows:

Commencing at a 1939 GLO brass cap at the northwest corner of said section 19; thence N88°59'39"E a distance of 1,920.50 feet along the north line of section 19; thence S00°00'03"W a distance of 1,301.80 feet to a post, the location monument; thence N45°00'00"E a distance of 5.00 feet to a post at the northeast corner of the claim and THE POINT OF BEGINNING; thence S00°48'11"W a distance of 1,298.83 feet to a post; thence S89°40'13"W a distance of 657.78 feet to a post; thence N00°45'02"E a distance of 1,294.93 feet to a post; thence N89°20'02"E a distance of 659.05 feet to THE POINT OF BEGINNING. Said claim has an area of 19.98 acres, half of the area according to the official plat(s) of the survey(s) of the said land(s), on file with the BLM.

This amended location is made for the purpose of correcting any defects which may exist in the original location or record thereof, hereby waiving no rights acquired under and by virtue of said original location. The original location notice is recorded in the Official Records of Pinal County Arizona, and filed with the Bureau of Land Management Arizona State Office as follows:

 Claim Name
 Date
 Pinal County Fee #
 BLM AMC #

 White Cliffs 103
 5/24/2017
 2017-057824
 AMC 445259

The undersigned agent claims the ground as described above and set forth on the attached map of White Cliffs 103 in Section 19, Township 9 South, Range 18 East of the Gila and Salt River Meridian.

Located and posted on the ground this  $22n\theta$  day of March, 2019.

Locator

Phoenix Cement Company (Owner)

Martin T. Etcheverry, RLS (Agent)

W - 9 P 3 A

AMENDED PLACER MINING CLAIM

MAMMOTH MINING DISTRICT, PINAL COUNTY, ARIZONA

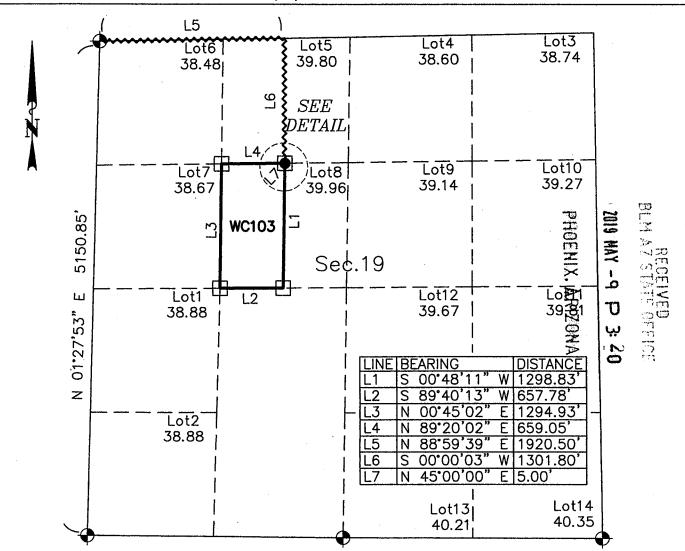
LOCATED IN A PORTION OF LOT 8, SECTION 19, TOWNSHIP 9 SOUTH, RANGE 18

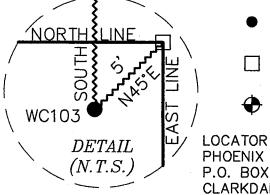
EAST OF THE GILA AND SALT RIVER MERIDIAN, ARIZONA

Original Claim Information:

 Claim Name
 Date
 Pinal County Fee #
 BLM AMC #

 White Cliffs 103
 5/30/2017
 2017-057824
 AMC 445259



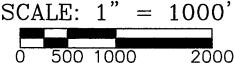


#### \*\*\* LEGEND \*\*\*

- LOCATION MONUMENT 1.5"X1.5" POST WITH PLASTIC BOTTLE ATTACHED CONTAINING THE LOCATION NOTICE
- 1.5"X1.5" WOOD POST [ALL CORNERS AND ANGLE POINTS(IF ANY)]
- 1939 GLO BRASS CAP

CLAIM ACREAGE = 19.60+/- ACRES PER SURVEY

PHOENIX CEMENT COMPANY P.O. BOX 428 CLARKDALE, ARIZONA 86324



# Notice of Mining Location - Placer Claim

Notice is hereby given that the **WHITE CLIFFS 103** placer mining claim has been located by Phoenix Cement Company, a Division of the Salt River Pima Maricopa Indian Community, a Federally-recognized Indian Tribe, doing business as Salt River Materials Group, whose current mailing address is: P.O. Box 428, Clarkdale, AZ 86324.

The claim is located in the Mammoth Mining District, Pinal County, Arizona, and lies within the northwest quarter of Section 19, Township 9 South, Range 18 East of the Gila and Salt River Meridian. The course of the claim is North to South.

The claim is marked by five substantial posts; one post at the location monument and one post at each corner. All monuments are appropriately labeled  $1\,\%$ " x  $1\,\%$ " wood posts extending 4 feet above the ground. The location monument is set inside the northeast corner of the claim, approximately 3.5 feet west of the East line and 3.5 feet south of the North line of the claim.

The claim is 1,320 feet or less in the North South direction and 660 feet or less in the East West direction and more particularly described as follows:

Commencing at a 1939 GLO brass cap at the northwest corner of said section 19, thence N88°59'39"E a distance of 1,944.60 feet along the north line of section 19 thence S00°00'00"E a distance of 1,245.79 feet to a post, the location monument, thence N45°00'00"E a distance of 5.00 feet to a post at the northeast corner of the claim and THE POINT OF BEGINNING; thence S87°59'07"W a distance of 660.00 feet to a post; thence S01°22'13"W a distance of 1,284.74 feet to a post; thence N88°16'26"E a distance of 660.00 feet to a post; thence N01°21'43"E a distance of 1,288.06 feet to THE POINT OF BEGINNING. Said claim has an area of 19.46 Acres+/-more or less.

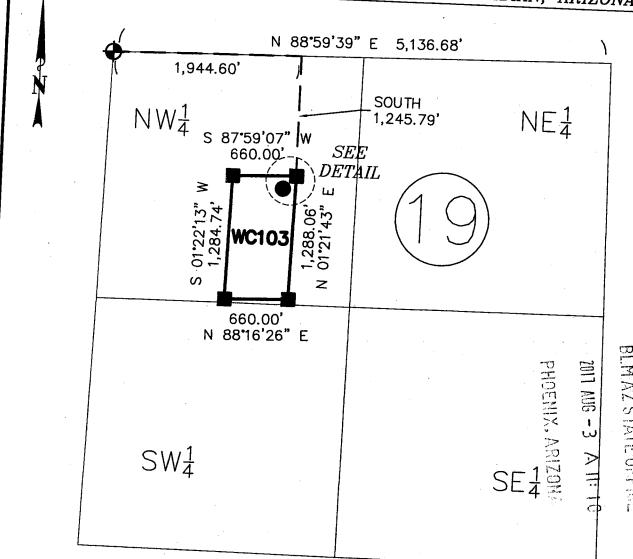
map of White Cliffs 103 in Section 19, To	d as described above and set forth on the ownship 9 South, Range 18 East of the Gila	attache	d B
Mivel Meridian.	y was to rast of the diff	and Sal	t :
			حكنس
	m	-	AZ
	el Come	3	COM
Located and posted on the ground this	20th	1	33
posted on the ground this _	day of May, 2017	w	
	20		mm
Locator	, r-1	2	$\bigcirc$
	Mit Poll		-0
Phoenix Cement Company (Owner)	Martin T Factor		
	Martin T. Etcheverry, RLS (Agent)	$\bigcirc$	èá

PLACER MINING CLAIM

MAMMOTH MINING DISTRICT, PINAL COUNTY, ARIZONA

LOCATED IN THE NW4, OF SECTION 19, TOWNSHIP 9 SOUTH, RANGE 18

EAST OF THE GILA AND SALT RIVER MERIDIAN, ARIZONA



EIVED

Ċ

525

WC103

DETAIL
(N.T.S.)

\*\*\* LEGEND \*\*\*

- LOCATION MONUMENT 1.5"X1.5" POST WITH PLASTIC BOTTLE ATTACHED CONTAINING THE LOCATION NOTICE


- 1.5"X1.5" WOOD POST

- 1939 GLO BRASS CAP NW CORNER SECTION 19

CLAIM ACREAGE = 19.46+/- ACRES

LOCATOR
PHOENIX CEMENT COMPANY
P.O. BOX 428
CLARKDALE, ARIZONA 86324

SCALE: 1" = 1000'







DATE/TIME:

04/17/2019 1700

FEE:

\$9.00 2

PAGES: FEE NUMBER:

2019-028782

#### **Amended Notice of Mining Location – Placer Claim**

Notice is hereby given that the WHITE CLIFFS 104 placer mining claim has been located by Phoenix Cement Company, a Division of the Salt River Pima Maricopa Indian Community, a Federallyrecognized Indian Tribe, doing business as Salt River Materials Group, whose current mailing address is: P.O. Box 428, Clarkdale, AZ 86324.

The claim is located in the Mammoth Mining District, Pinal County, Arizona, and lies within a portion of Lot 8 of Section 19, Township 9 South, Range 18 East of the Gila and Salt River Meridian. The course of the claim is North to South.

The claim is marked by five substantial posts; one post at the location monument and one post at each corner. All monuments are appropriately labeled 1 ½" x 1 ½" wood posts extending 4 feet above the ground. The location monument is set inside the northwest corner of the claim, approximately 3.5 feet east of the West line and 3.5 feet south of the North line of the claim.

The is claim described as follows:

Commencing at a 1939 GLO brass cap at the northwest corner of said section 19; thence N88°59'39"E a distance of 1,927.55 feet along the north line of section 19; thence S00°00'00"E a distance of 1,301.92 feet to a post, the location monument; thence N45°00'00"W a distance of 5.00 feet to a post at the northwest corner of the claim and THE POINT OF BEGINNING; thence N89°20'02"E a distance of 657.10 feet to a post; thence S00°51'20"W a distance of 1,302.71 feet to a post; thence S89°40'13"W a distance of 655.82 feet to a post; thence N00°48'11"E a distance of 1,298.83 feet to THE POINT OF BEGINNING. Said claim has an area of 19.98 acres, half of the area according to the official plat(s) of the survey(s) of the said land(s), on file with the BLM.

This amended location is made for the purpose of correcting any defects which may exist in the original location or record thereof, hereby waiving no rights acquired under and by virtue of said original location. The original location notice is recorded in the Official Records of Pinal County Arizona, and filed with the Bureau of Land Management Arizona State Office as follows:

Claim Name White Cliffs 104 Date 5/30/2017

Pinal County Fee # 2017-057825

BLM AMC # AMC 445260

The undersigned agent claims the ground as described above and set forth on the attached map of White Cliffs 104 in Section 19, Township 9 South, Range 18 East of the Gila and Salt River Meridian.

Located and posted on the ground this & And day of March, 2019.

Locator

Phoenix Cement Company (Owner)

Martin T. Etcheverry, RLS (Agent)

AMENDED PLACER MINING CLAIM

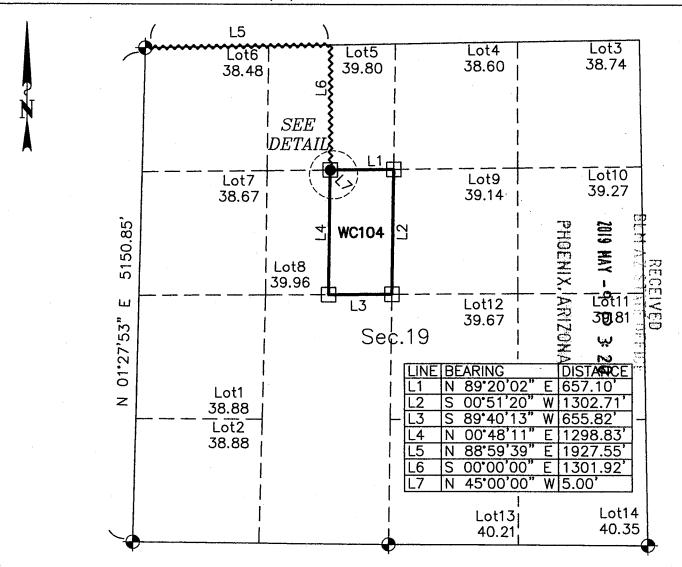
MAMMOTH MINING DISTRICT, PINAL COUNTY, ARIZONA LOCATED IN A PORTION OF LOT 8, SECTION 19, TOWNSHIP 9 SOUTH, RANGE 18 EAST OF THE GILA AND SALT RIVER MERIDIAN, ARIZONA

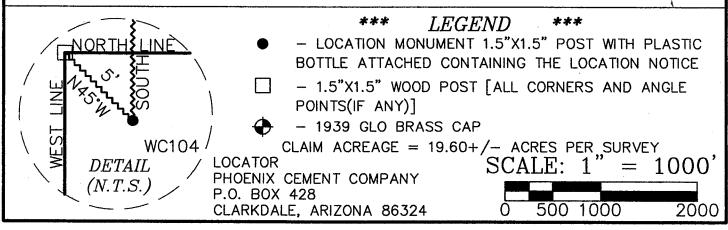
Original Claim Information:

Claim Name White Cliffs 104 <u>Date</u> 5/30/2017

Pinal County Fee # 2017-057825

BLM AMC # AMC 445260





## **Notice of Mining Location - Placer Claim**

Notice is hereby given that the **WHITE CLIFFS 104** placer mining claim has been located by Phoenix Cement Company, a Division of the Salt River Pima Maricopa Indian Community, a Federally-recognized Indian Tribe, doing business as Salt River Materials Group, whose current mailing address is: P.O. Box 428, Clarkdale, AZ 86324.

The claim is located in the Mammoth Mining District, Pinal County, Arizona, and lies within the northwest quarter and northeast quarter of Section 19, Township 9 South, Range 18 East of the Gila and Salt River Meridian. The course of the claim is North to South.

The claim is marked by five substantial posts; one post at the location monument and one post at each corner. All monuments are appropriately labeled  $1\,\%$ " x  $1\,\%$ " wood posts extending 4 feet above the ground. The location monument is set inside the northwest corner of the claim, approximately 3.5 feet east of the West line and 3.5 feet south of the North line of the claim.

The claim is 1,320 feet or less in the North South direction and 660 feet or less in the East West direction and more particularly described as follows:

Commencing at a 1939 GLO brass cap at the northwest corner of said section 19, thence N88°59'39"E a distance of 1,951.67 feet along the north line of section 19 thence S00°00'00"E a distance of 1,245.92 feet to a post, the location monument, thence N45°00'00"W a distance of 5.00 feet to a post at the northwest corner of the claim and THE POINT OF BEGINNING; thence S01°21'43"W a distance of 1,288.06 feet to a post; thence N88°16'26"E a distance of 660.00 feet to a post; thence N01°21'13"E a distance of 1,291.38 feet to a post; thence S87°59'07"W a distance of 660.00 feet to THE POINT OF BEGINNING. Said claim has an area of 19.51 Acres+/-more or less.

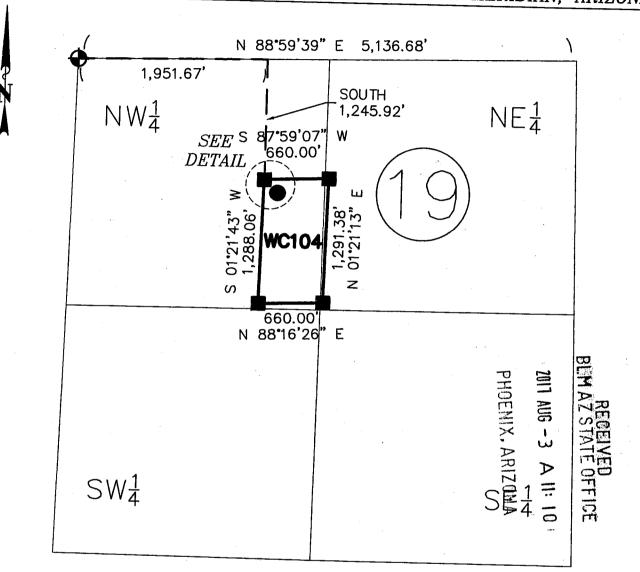
The undersigned agent claims the ground as described above and set forth on to map of White Cliffs 104 in Section 19, Township 9 South, Range 18 East of the G	h <u>e</u> attac	hed B
River Meridian.	and	Salt 3
	ELL E	> A
	$\stackrel{}{\times}$	T Z SE
	$\sim$ 4	- 7E
Located and posted on the ground this $30^{12}$ day of May, 2017	ARIZ	ATE O
	9 =	: F
Locator M. A. T. C.	A -	5.
Phoenix Cement Company (Owner)  Martin T. Etcheverry, RLS (Agent)		ببر

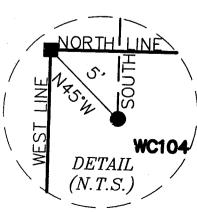
PLACER MINING CLAIM

MAMMOTH MINING DISTRICT, PINAL COUNTY, ARIZONA

LOCATED IN THE NW1 & NE1, OF SECTION 19, TOWNSHIP 9 SOUTH,

RANGE 18 EAST OF THE GILA AND SALT RIVER MERIDIAN, ARIZONA





### \*\*\* LEGEND \*\*\*

- LOCATION MONUMENT 1.5"X1.5" POST WITH PLASTIC BOTTLE ATTACHED CONTAINING THE LOCATION NOTICE
- = 1.5"X1.5" WOOD POST
- → 1939 GLO BRASS CAP NW CORNER SECTION 19

CLAIM ACREAGE = 19.51+/- ACRES

LOCATOR
PHOENIX CEMENT COMPANY
P.O. BOX 428
CLARKDALE, ARIZONA 86324

SCALE: 1" = 1000' 0 500 1000 2000

452Ь





DATE/TIME:

04/17/2019 1700

FEE:

\$9.00 2

PAGES: FEE NUMBER:

2019-028783

When recorded, Mail to: Robert Prouty Phoenix Cement Company P.O. Box 428 Clarkdale, AZ 86324

#### Amended Notice of Mining Location - Placer Claim

Notice is hereby given that the **WHITE CLIFFS 105** placer mining claim has been located by Phoenix Cement Company, a Division of the Salt River Pima Maricopa Indian Community, a Federally-recognized Indian Tribe, doing business as Salt River Materials Group, whose current mailing address is: P.O. Box 428, Clarkdale, AZ 86324.

The claim is located in the Mammoth Mining District, Pinal County, Arizona, and lies within a portion of Lot 9 of Section 19, Township 9 South, Range 18 East of the Gila and Salt River Meridian. The course of the claim is North to South.

The claim is marked by five substantial posts; one post at the location monument and one post at each corner. All monuments are appropriately labeled 1 ½" x 1 ½" wood posts extending 4 feet above the ground. The location monument is set inside the northeast corner of the claim, approximately 3.5 feet west of the East line and 3.5 feet south of the North line of the claim.

The claim is described as follows:

Commencing at a 1939 GLO brass cap at the northwest corner of said section 19; thence N88°59'39"E a distance of 3,222.69 feet along the north line of section 19; thence S00°00'00"E a distance of 1,309.56 feet to a post, the location monument; thence N45°00'00"E a distance of 5.00 feet to a post at the northeast corner of the claim and THE POINT OF BEGINNING; thence S00°24'53"W a distance of 1,306.29 feet to a post; thence S89°40'13"W a distance of 654.97 feet to a post; thence N00°51'20"E a distance of 1,302.71 feet to a post; thence N89°20'15"E a distance of 645.00 feet to THE POINT OF BEGINNING. Said claim has an area of 19.57 acres, half of the area according to the official plat(s) of the survey(s) of the said land(s), on file with the BLM.

This amended location is made for the purpose of correcting any defects which may exist in the original location or record thereof, hereby waiving no rights acquired under and by virtue of said original location. The original location notice is recorded in the Official Records of Pinal County Arizona, and filed with the Bureau of Land Management Arizona State Office as follows:

Claim Name
White Cliffs 105

Date 5/30/2017

<u>Pinal County Fee #</u> 2017-057826

BLM AMC # AMC 445261

The undersigned agent claims the ground as described above and set forth on the attached map of White Cliffs 105 in Section 19, Township 9 South, Range 18 East of the Gila and Salt River Meridian.

Located and posted on the ground this 22n day of March, 2019.

Locator

Phoenix Cement Company (Owner)

Martin T. Etcheverry, RLS (Agent)

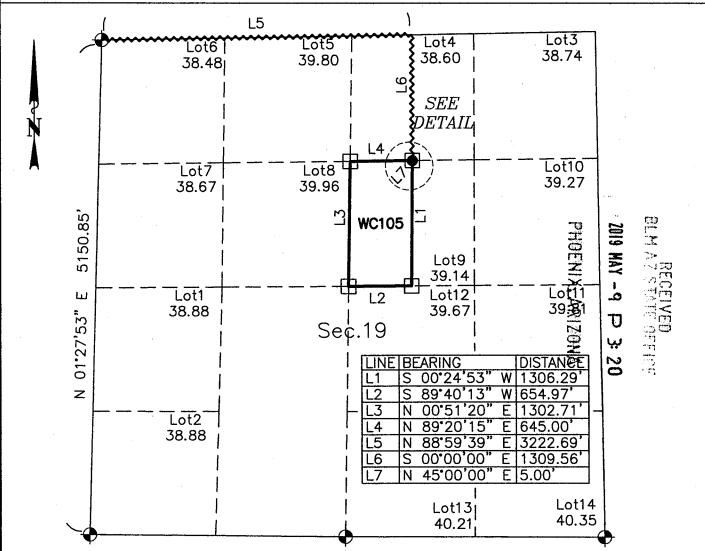
2019 MAY -9 P 3: 2

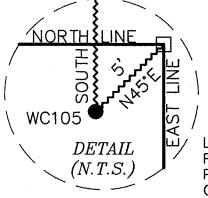
### CLIFFS 105

AMENDED PLACER MINING CLAIM MAMMOTH MINING DISTRICT, PINAL COUNTY, ARIZONA LOCATED IN A PORTION OF LOT 9, SECTION 19, TOWNSHIP 9 SOUTH, RANGE 18 EAST OF THE GILA AND SALT RIVER MERIDIAN, ARIZONA

Original Claim Information:

Claim Name Pinal County Fee # Date BLM AMC # White Cliffs 105 2017-057826 AMC 445261 5/30/2017





#### LEGEND

- LOCATION MONUMENT 1.5"X1.5" POST WITH PLASTIC BOTTLE ATTACHED CONTAINING THE LOCATION NOTICE
- 1.5"X1.5" WOOD POST [ALL CORNERS AND ANGLE POINTS(IF ANY)]
- 1939 GLO BRASS CAP

CLAIM ACREAGE = 19.46+/- ACRES PER SURVEY

**LOCATOR** PHOENIX CEMENT COMPANY P.O. BOX 428 CLARKDALE, ARIZONA 86324 1000 2000

1000

### **Notice of Mining Location - Placer Claim**

Notice is hereby given that the **WHITE CLIFFS 105** placer mining claim has been located by Phoenix Cement Company, a Division of the Salt River Pima Maricopa Indian Community, a Federally-recognized Indian Tribe, doing business as Salt River Materials Group, whose current mailing address is: P.O. Box 428, Clarkdale, AZ 86324.

The claim is located in the Mammoth Mining District, Pinal County, Arizona, and lies within the northeast quarter of Section 19, Township 9 South, Range 18 East of the Gila and Salt River Meridian. The course of the claim is North to South.

The claim is marked by five substantial posts; one post at the location monument and one post at each corner. All monuments are appropriately labeled  $1\,\%$ " x  $1\,\%$ " wood posts extending 4 feet above the ground. The location monument is set inside the northeast corner of the claim, approximately 3.5 feet west of the East line and 3.5 feet south of the North line of the claim.

The claim is 1,320 feet or less in the North South direction and 660 feet or less in the East West direction and more particularly described as follows:

Commencing at a 1939 GLO brass cap at the northwest corner of said section 19, thence N88°59'39"E a distance of 3,263.99 feet along the north line of section 19 thence S00°00'00"E a distance of 1,222.55 feet to a post, the location monument, thence N45°00'00"E a distance of 5.00 feet to a post at the northeast corner of the claim and THE POINT OF BEGINNING; thence S87°59'07"W a distance of 660.00 feet to a post; thence S01°21'13"W a distance of 1,291.38 feet to a post; thence N88°16'26"E a distance of 660.00 feet to a post; thence N01°20'43"E a distance of 1,294.70 feet to THE POINT OF BEGINNING. Said claim has an area of 19.56 Acres+/-more or less.

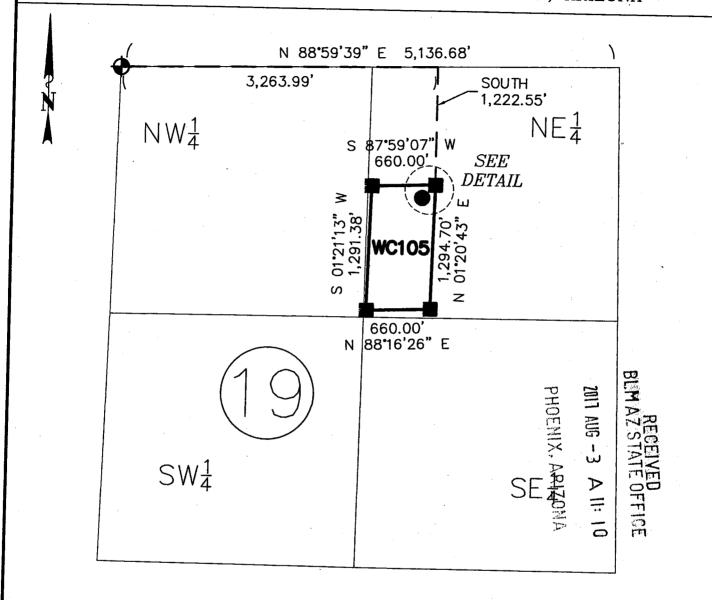
The undersigned agent claims the ground as described map of White Cliffs 105 in Section 19, Township 9 S River Meridian	bed above and set forth on the a	⊞che €
River Meridian.	The state of the stat a	Salt N
	-	S SM
	><	1 38
		$\omega = \frac{1}{2}$
Located and posted on the ground this $30^{13}$		D ITIM
- source and posted on the ground this	day of May, 2017	<u>-</u> 90
Locator		9 E
Locator	11/2/11/11	
Phoenix Cement Company (Owner)  Martin 1	T. Ftcheverry RIS (Agent)	

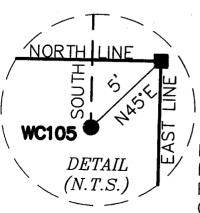
PLACER MINING CLAIM

MAMMOTH MINING DISTRICT, PINAL COUNTY, ARIZONA

LOCATED IN THE NE<sup>1</sup><sub>4</sub>, OF SECTION 19, TOWNSHIP 9 SOUTH, RANGE 18

EAST OF THE GILA AND SALT RIVER MERIDIAN, ARIZONA





#### 

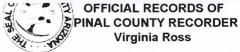
- LOCATION MONUMENT 1.5"X1.5" POST WITH PLASTIC BOTTLE ATTACHED CONTAINING THE LOCATION NOTICE
- - 1.5"X1.5" WOOD POST
- 1939 GLO BRASS CAP NW CORNER SECTION 19

CLAIM ACREAGE = 19.56+/- ACRES

LOCATOR
PHOENIX CEMENT COMPANY
P.O. BOX 428
CLARKDALE, ARIZONA 86324

SCALE: 1" = 1000' 0 500 1000 2000





DATE/TIME:

04/17/2019 1700

FEE:

\$9.00

PAGES:

2

FEE NUMBER:

2019-028784

#### Amended Notice of Mining Location – Placer Claim

Notice is hereby given that the WHITE CLIFFS 106 placer mining claim has been located by Phoenix Cement Company, a Division of the Salt River Pima Maricopa Indian Community, a Federallyrecognized Indian Tribe, doing business as Salt River Materials Group, whose current mailing address is: P.O. Box 428, Clarkdale, AZ 86324.

The claim is located in the Mammoth Mining District, Pinal County, Arizona, and lies within a portion of Lot 9 of Section 19, Township 9 South, Range 18 East of the Gila and Salt River Meridian. The course of the claim is North to South.

The claim is marked by five substantial posts; one post at the location monument and one post at each corner. All monuments are appropriately labeled 1 1/2" x 1 1/2" wood posts extending 4 feet above the ground. The location monument is set inside the northwest corner of the claim, approximately 3.5 feet east of the West line and 3.5 feet south of the North line of the claim.

The is claim described as follows:

Commencing at a 1939 GLO brass cap at the northwest corner of said section 19; thence N88°59'39"E a distance of 3,229.77 feet along the north line of section 19; thence S00°00'00"E a distance of 1,309.69 feet to a post, the location monument; thence N45°00'00"W a distance of 5.00 feet to a post at the northwest corner of the claim and THE POINT OF BEGINNING; thence N89°20'15"E a distance of 643.10 feet to a post; thence S00°01'35"E a distance of 1,309.93 feet to a post; thence S89°40'13"W a distance of 653.12 feet to a post; thence N00°24'53"E a distance of 1,306.29 feet to THE POINT OF BEGINNING. Said claim has an area of 19.57 acres, half of the area according to the official plat(s) of the survey(s) of the said land(s), on file with the BLM.

This amended location is made for the purpose of correcting any defects which may exist in the original location or record thereof, hereby waiving no rights acquired under and by virtue of said original location. The original location notice is recorded in the Official Records of Pinal County Arizona, and filed with the Bureau of Land Management Arizona State Office as follows:

Claim Name Pinal County Fee # BLM AMC# Date 5/30/2017 2017-057827 AMC 445262 White Cliffs 106

The undersigned agent claims the ground as described above and set forth on the attached map of White Cliffs 106 in Section 19, Township 9 South, Range 18 East of the Gila and Salt River Meridian.

Located and posted on the ground this 22n day of March, 2019.

Locator Phoenix Cement Company (Owner)

AMENDED PLACER MINING CLAIM

MAMMOTH MINING DISTRICT, PINAL COUNTY, ARIZONA

LOCATED IN A PORTION OF LOT 9, SECTION 19, TOWNSHIP 9 SOUTH, RANGE 18

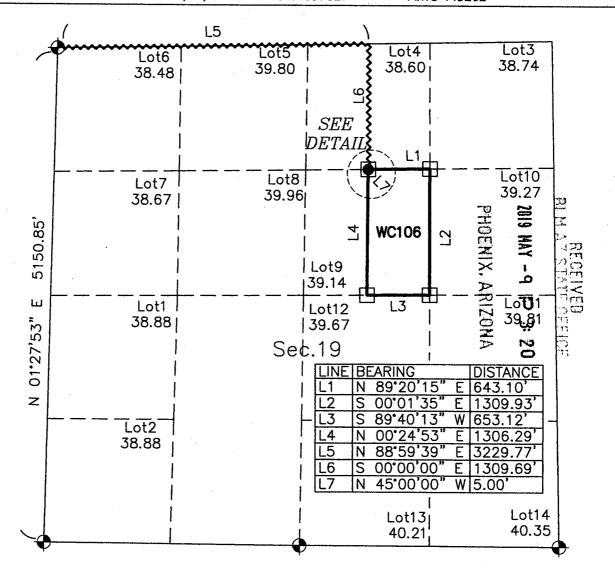
EAST OF THE GILA AND SALT RIVER MERIDIAN, ARIZONA

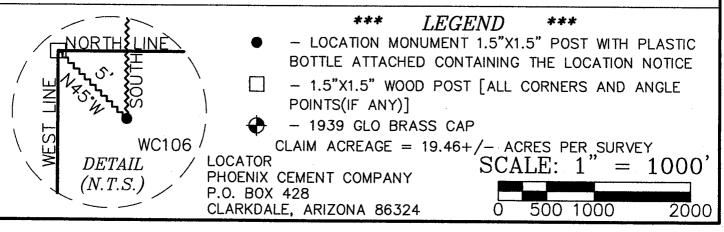
Original Claim Information:

Claim Name White Cliffs 106 <u>Date</u> 5/30/2017

Pinal County Fee # 2017-057827

BLM AMC # AMC 445262





# **Notice of Mining Location - Placer Claim**

Notice is hereby given that the **WHITE CLIFFS 106** placer mining claim has been located by Phoenix Cement Company, a Division of the Salt River Pima Maricopa Indian Community, a Federally-recognized Indian Tribe, doing business as Salt River Materials Group, whose current mailing address is: P.O. Box 428, Clarkdale, AZ 86324.

The claim is located in the Mammoth Mining District, Pinal County, Arizona, and lies within the northeast quarter of Section 19, Township 9 South, Range 18 East of the Gila and Salt River Meridian. The course of the claim is North to South.

The claim is marked by five substantial posts; one post at the location monument and one post at each corner. All monuments are appropriately labeled  $1\,\%$ " x  $1\,\%$ " wood posts extending 4 feet above the ground. The location monument is set inside the northwest corner of the claim, approximately 3.5 feet east of the West line and 3.5 feet south of the North line of the claim.

The claim is 1,320 feet or less in the North South direction and 660 feet or less in the East West direction and more particularly described as follows:

Commencing at a 1939 GLO brass cap at the northwest corner of said section 19, thence N88°59'39"E a distance of 3,271.06 feet along the north line of section 19 thence S00°00'00"W a distance of 1,222.67 feet to a post, the location monument, thence N45°00'00"W a distance of 5.00 feet to a post at the northwest corner of the claim and THE POINT OF BEGINNING; thence S01°20'43"W a distance of 1,294.70 feet to a post; thence N88°16'26"E a distance of 660.00 feet to a post; thence N01°20'14"E a distance of 1,298.02 feet to a post; thence S87°59'07"W a distance of 660.00 feet to THE POINT OF BEGINNING. Said claim has an area of 19.61 Acres+/- more or less.

The undersigned agent claims the ground as described above and set forth on the attached map of White Cliffs 106 in Section 19, Township 9 South, Range 18 East of the Gita and Salt River Meridian.

Located and posted on the ground this \_\_\_\_\_\_ day of May, 2017

Locator

**Phoenix Cement Company (Owner)** 

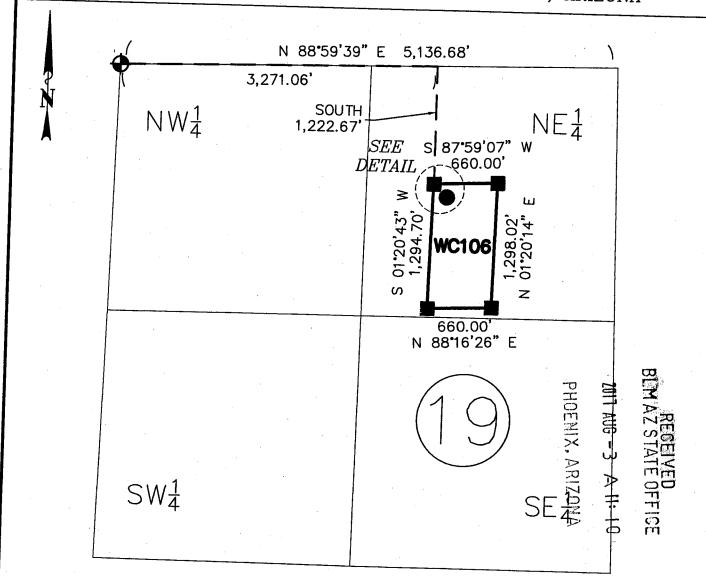
Martin T. Etcheverry, RIS (Agent)

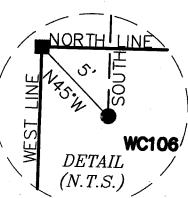
PLACER MINING CLAIM

MAMMOTH MINING DISTRICT, PINAL COUNTY, ARIZONA

LOCATED IN THE NE<sup>1</sup>4, OF SECTION 19, TOWNSHIP 9 SOUTH, RANGE 18

EAST OF THE GILA AND SALT RIVER MERIDIAN, ARIZONA






\*\*\* LEGEND \*\*\*

- LOCATION MONUMENT 1.5"X1.5" POST WITH PLASTIC BOTTLE ATTACHED CONTAINING THE LOCATION NOTICE
- - 1.5"X1.5" WOOD POST
- → 1939 GLO BRASS CAP NW CORNER SECTION 19

CLAIM ACREAGE = 19.61+/- ACRES

LOCATOR
PHOENIX CEMENT COMPANY
P.O. BOX 428
CLARKDALE, ARIZONA 86324

SCALE: 1" = 1000'







DATE/TIME:

04/17/2019 1700

FEE:

\$9.00

PAGES:

2

FEE NUMBER:

2019-028785

#### **Amended Notice of Mining Location – Placer Claim**

Notice is hereby given that the WHITE CLIFFS 107 placer mining claim has been located by Phoenix Cement Company, a Division of the Salt River Pima Maricopa Indian Community, a Federallyrecognized Indian Tribe, doing business as Salt River Materials Group, whose current mailing address is: P.O. Box 428, Clarkdale, AZ 86324.

The claim is located in the Mammoth Mining District, Pinal County, Arizona, and lies within a portion of Lot 10 of Section 19, Township 9 South, Range 18 East of the Gila and Salt River Meridian. The course of the claim is North to South.

The claim is marked by five substantial posts; one post at the location monument and one post at each corner. All monuments are appropriately labeled 1 ½" x 1 ½" wood posts extending 4 feet above the ground. The location monument is set inside the northeast corner of the claim, approximately 3.5 feet west of the East line and 3.5 feet south of the North line of the claim.

The claim is described as follows:

Commencing at a 1939 GLO brass cap at the northwest corner of said section 19; thence N88°59'39"E a distance of 4,510.90 feet along the north line of section 19; thence S00°00'00"E a distance of 1,317.28 feet to a post, the location monument; thence N45°00'00"E a distance of 5.00 feet to a post at the northeast corner of the claim and THE POINT OF BEGINNING; thence S00°27'45"E a distance of 1,313.67 feet to a post; thence S89°40'13"W a distance of 654.96 feet to a post; thence N00°01'35"W a distance of 1,309.93 feet to a post; thence N89°20'15"E a distance of 645.00 feet to THE POINT OF BEGINNING. Said claim has an area of 19.64 acres, half of the area according to the official plat(s) of the survey(s) of the said land(s), on file with the BLM.

This amended location is made for the purpose of correcting any defects which may exist in the original location or record thereof, hereby waiving no rights acquired under and by virtue of said original location. The original location notice is recorded in the Official Records of Pinal County Arizona, and filed with the Bureau of Land Management Arizona State Office as follows:

Claim Name White Cliffs 107

Date 5/30/2017

Pinal County Fee # 2017-057828

BLM AMC# AMC 445263

The undersigned agent claims the ground as described above and set forth on the attached map of White Cliffs 107 in Section 19, Township 9 South, Range 18 East of the Gila and Salt River Meridian.

Located and posted on the ground this 22 nd day of March, 2019.

Locator

Phoenix Cement Company (Owner)

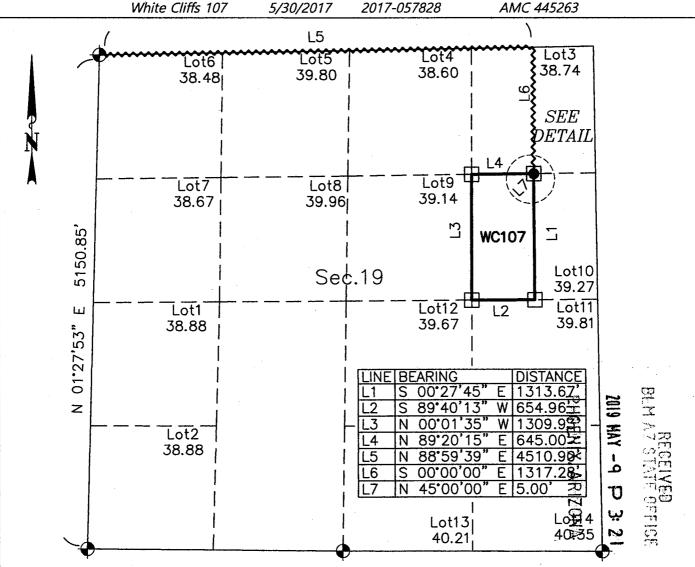
MENDED PLACER MINING CLAIM

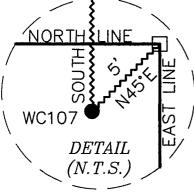
MAMMOTH MINING DISTRICT, PINAL COUNTY, ARIZONA LOCATED IN A PORTION OF LOT 10, SECTION 19, TOWNSHIP 9 SOUTH, RANGE 18 EAST OF THE GILA AND SALT RIVER MERIDIAN, ARIZONA

Original Claim Information:

 Claim Name
 Date
 Pinal County Fee #

 White Cliffs 107
 5/30/2017
 2017-057828





#### \*\*\* LEGEND \*\*\*

LOCATION MONUMENT 1.5"X1.5" POST WITH PLASTIC
 BOTTLE ATTACHED CONTAINING THE LOCATION NOTICE

BLM AMC #

- 1.5"X1.5" WOOD POST [ALL CORNERS AND ANGLE POINTS(IF ANY)]
- 1939 GLO BRASS CAP

CLAIM ACREAGE = 19.57+/- ACRES PER SURVEY

LOCATOR
PHOENIX CEMENT COMPANY
P.O. BOX 428

CLARKDALE, ARIZONA 86324

SCALE: 1" = 1000'

2000

# **Notice of Mining Location - Placer Claim**

Notice is hereby given that the **WHITE CLIFFS 107** placer mining claim has been located by Phoenix Cement Company, a Division of the Salt River Pima Maricopa Indian Community, a Federally-recognized Indian Tribe, doing business as Salt River Materials Group, whose current mailing address is: P.O. Box 428, Clarkdale, AZ 86324.

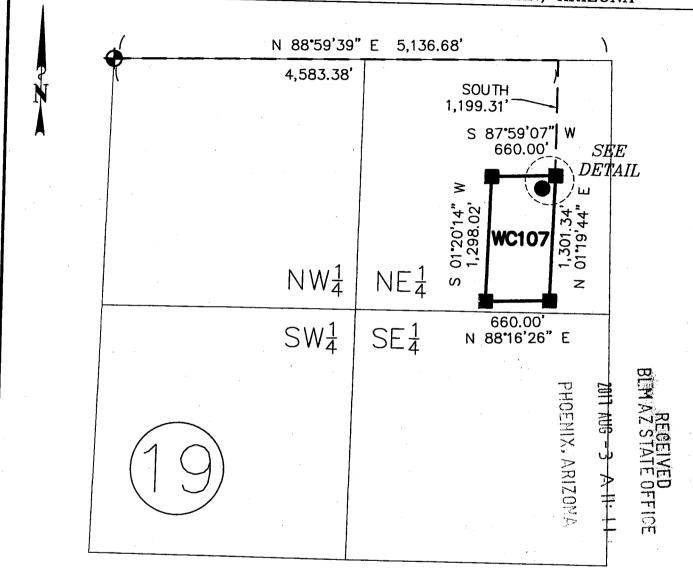
The claim is located in the Mammoth Mining District, Pinal County, Arizona, and lies within the northeast quarter of Section 19, Township 9 South, Range 18 East of the Gila and Salt River Meridian. The course of the claim is North to South.

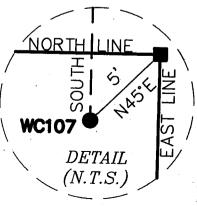
The claim is marked by five substantial posts; one post at the location monument and one post at each corner. All monuments are appropriately labeled  $1\,\%$ " x  $1\,\%$ " wood posts extending 4 feet above the ground. The location monument is set inside the northeast corner of the claim, approximately 3.5 feet west of the East line and 3.5 feet south of the North line of the claim.

The claim is 1,320 feet or less in the North South direction and 660 feet or less in the East West direction and more particularly described as follows:

Commencing at a 1939 GLO brass cap at the northwest corner of said section 19, thence N88°59'39"E a distance of 4,583.38 feet along the north line of section 19 thence S00°00'00"E a distance of 1,199.31 feet to a post, the location monument, thence N45°00'00"E a distance of 5.00 feet to a post at the northeast corner of the claim and THE POINT OF BEGINNING; thence S87°59'07"W a distance of 660.00 feet to a post; thence S01°20'14"W a distance of 1,298.02 feet to a post; thence N88°16'26"E a distance of 660.00 feet to a post; thence N01°19'44"E a distance of 1,301.34 feet to THE POINT OF BEGINNING. Said claim has an area of 19.66 Acres+/-more or less.

PLACER MINING CLAIM
MAMMOTH MINING DISTRICT, PINAL COUNTY, ARIZONA
LOCATED IN THE NE<sup>1</sup><sub>4</sub>, OF SECTION 19, TOWNSHIP 9 SOUTH, RANGE 18
EAST OF THE GILA AND SALT RIVER MERIDIAN, ARIZONA





\*\*\* LEGEND \*\*\*

 LOCATION MONUMENT 1.5"X1.5" POST WITH PLASTIC BOTTLE ATTACHED CONTAINING THE LOCATION NOTICE

- 1.5"X1.5" WOOD POST

- 1939 GLO BRASS CAP NW CORNER SECTION 19

CLAIM ACREAGE = 19.66+/- ACRES

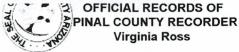
LOCATOR
PHOENIX CEMENT COMPANY
P.O. BOX 428
CLARKDALE, ARIZONA 86324

SCALE: 1" = 1000'

0 500 1000

<u>20</u>00





DATE/TIME:

04/17/2019 1700

FEE:

\$9.00

PAGES:

2

FEE NUMBER:

2019-028786

#### **Amended Notice of Mining Location – Placer Claim**

Notice is hereby given that the **WHITE CLIFFS 108** placer mining claim has been located by Phoenix Cement Company, a Division of the Salt River Pima Maricopa Indian Community, a Federally-recognized Indian Tribe, doing business as Salt River Materials Group, whose current mailing address is: P.O. Box 428, Clarkdale, AZ 86324.

The claim is located in the Mammoth Mining District, Pinal County, Arizona, and lies within a portion of Lot 10 of Section 19, Township 9 South, Range 18 East of the Gila and Salt River Meridian. The course of the claim is North to South.

The claim is marked by five substantial posts; one post at the location monument and one post at each corner. All monuments are appropriately labeled 1 ½" x 1 ½" wood posts extending 4 feet above the ground. The location monument is set inside the northwest corner of the claim, approximately 3.5 feet east of the West line and 3.5 feet south of the North line of the claim.

The is claim described as follows:

Commencing at a 1939 GLO brass cap at the northwest corner of said section 19; thence N88°59'39"E a distance of 4,517.97 feet along the north line of section 19; thence S00°00'00"E a distance of 1,317.41 feet to a post, the location monument; thence N45°00'00"W a distance of 5.00 feet to a post at the northwest corner of the claim and THE POINT OF BEGINNING; thence N89°20'15"E a distance of 643.10 feet to a post; thence S00°53'55"E a distance of 1,317.46 feet to a post; thence S89°40'13"W a distance of 653.13 feet to a post; thence N00°27'45"W a distance of 1,313.67 feet to THE POINT OF BEGINNING. Said claim has an area of 19.63 acres, half of the area according to the official plat(s) of the survey(s) of the said land(s), on file with the BLM.

This amended location is made for the purpose of correcting any defects which may exist in the original location or record thereof, hereby waiving no rights acquired under and by virtue of said original location. The original location notice is recorded in the Official Records of Pinal County Arizona, and filed with the Bureau of Land Management Arizona State Office as follows:

 Claim Name
 Date
 Pinal County Fee #
 BLM AMC #

 White Cliffs 108
 5/30/2017
 2017-057829
 AMC 445264

The undersigned agent claims the ground as described above and set forth on the attached map of White Cliffs 108 in Section 19, Township 9 South, Range 18 East of the Gila and Salt River Meridian.

Located and posted on the ground this 2200 day of March, 2019.

Locator

Phoenix Cement Company (Owner)

Martin T. Etcheverry, RLS (Agent)

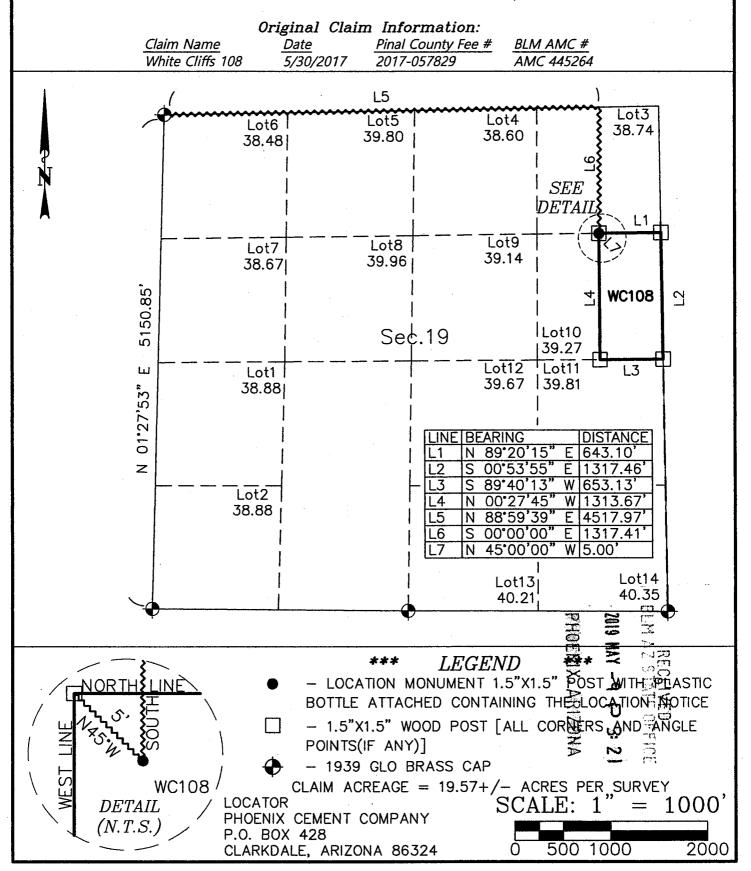
ARIZON

٦ بي د

FIGH

MENDED PLACER MINING CLAIM

MAMMOTH MINING DISTRICT, PINAL COUNTY, ARIZONA LOCATED IN A PORTION OF LOT 10, SECTION 19, TOWNSHIP 9 SOUTH, RANGE 18 EAST OF THE GILA AND SALT RIVER MERIDIAN, ARIZONA



# Notice of Mining Location - Placer Claim

Notice is hereby given that the **WHITE CLIFFS 108** placer mining claim has been located by Phoenix Cement Company, a Division of the Salt River Pima Maricopa Indian Community, a Federally-recognized Indian Tribe, doing business as Salt River Materials Group, whose current mailing address is: P.O. Box 428, Clarkdale, AZ 86324.

The claim is located in the Mammoth Mining District, Pinal County, Arizona, and lies within the northeast quarter of Section 19, and the northwest quarter and southwest quarter of Section 20, Township 9 South, Range 18 East of the Gila and Salt River Meridian. The course of the claim is North to South.

The claim is marked by five substantial posts; one post at the location monument and one post at each corner. All monuments are appropriately labeled  $1\,\%$ " x  $1\,\%$ " wood posts extending 4 feet above the ground. The location monument is set inside the northwest corner of the claim, approximately 3.5 feet east of the West line and 3.5 feet south of the North line of the claim.

The claim is 1,320 feet or less in the North South direction and 660 feet or less in the East West direction and more particularly described as follows:

Commencing at a 1939 GLO brass cap at the southwest corner of said section 20, thence N00°54'05"W a distance of 4,060.68 feet along the west line of section 20 thence N90°00'00"W a distance of 565.17 feet to a post, the location monument, thence N45°00'00"W a distance of 5.00 feet to a post at the northwest corner of the claim and THE POINT OF BEGINNING; thence S01°19'44"W a distance of 1,301.34 feet to a post; thence N88°16'26"E a distance of 660.00 feet to a post; thence N01°19'15"E a distance of 1,304.66 feet to a post; thence S87°59'07"W a distance of 660.00 feet to THE POINT OF BEGINNING. Said claim has an area of 19.71 Acres+/-more or less.

The undersigned agent claims the ground as described above and set forth on the attached map of White Cliffs 108 in Section 19 and Section 20, Township 9 South, Range 18 East of the Gila and Salt River Meridian.

Located and posted on the ground this \_\_\_\_\_\_\_ day of May, 2017

Locator
Phoenix Cement Company (Owner)

Martin T. Etcheverry, RLS (Agent)

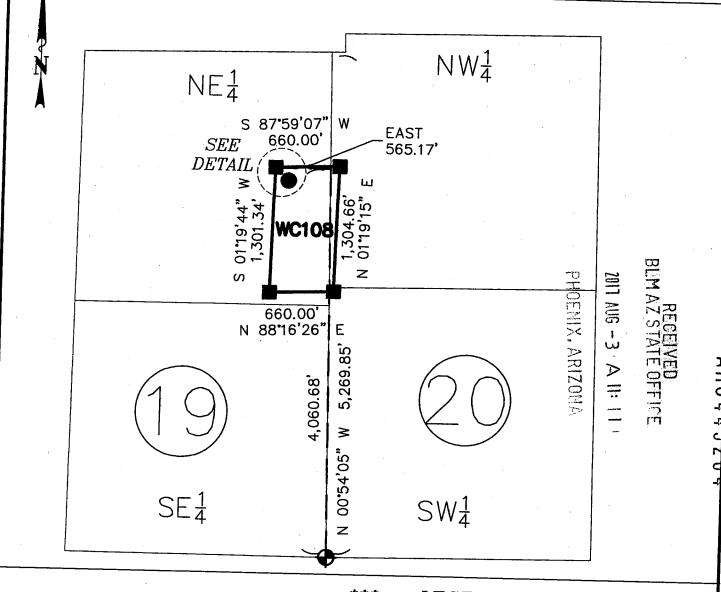
PLACER MINING CLAIM

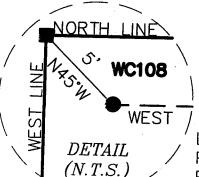
MAMMOTH MINING DISTRICT, PINAL COUNTY, ARIZONA

LOCATED IN THE NE<sup>1</sup>, OF SECTION 19, AND THE NW<sup>1</sup> & SW<sup>1</sup>, OF SECTION

20, TOWNSHIP 9 SOUTH, RANGE 18 EAST OF THE GILA AND SALT RIVER

MERIDIAN, ARIZONA





\*\*\* LEGEND \*\*\*

 LOCATION MONUMENT 1.5"X1.5" POST WITH PLASTIC BOTTLE ATTACHED CONTAINING THE LOCATION NOTICE

- 1.5"X1.5" WOOD POST

- 1939 GLO BRASS CAP SW CORNER SECTION 20

CLAIM ACREAGE = 19.71+/- ACRES

LOCATOR
PHOENIX CEMENT COMPANY
P.O. BOX 428
CLARKDALE, ARIZONA 86324

SCALE: 1" = 1000' 0 500 1000 2000 When recorded, Mail to

When recorded, Mail to: Robert Prouty Phoenix Cement Company P.O. Box 428 Clarkdale, AZ 86324



DATE/TIME:

04/17/2019 1700

FEE:

\$9.00

PAGES:

2

FEE NUMBER:

2019-028787

#### **Amended Notice of Mining Location – Placer Claim**

Notice is hereby given that the **WHITE CLIFFS 109** placer mining claim has been located by Phoenix Cement Company, a Division of the Salt River Pima Maricopa Indian Community, a Federally-recognized Indian Tribe, doing business as Salt River Materials Group, whose current mailing address is: P.O. Box 428, Clarkdale, AZ 86324.

The claim is located in the Mammoth Mining District, Pinal County, Arizona, and lies within a portion of Lot 2 of Section 20, Township 9 South, Range 18 East of the Gila and Salt River Meridian. The course of the claim is North to South.

The claim is marked by five substantial posts; one post at the location monument and one post at each corner. All monuments are appropriately labeled 1 ½" x 1 ½" wood posts extending 4 feet above the ground. The location monument is set inside the northeast corner of the claim, approximately 3.5 feet west of the East line and 3.5 feet south of the North line of the claim.

The claim is described as follows:

Commencing at a 1939 GLO brass cap at the southwest corner of said section 20; thence N89°20'46"E a distance of 645.73 feet along the south line of section 20; thence N00°00'00"E a distance of 4,140.41 feet to a post, the location monument; thence N45°00'00"E a distance of 5.00 feet to a post at the northeast corner of the claim and THE POINT OF BEGINNING; thence S00°21'55"E a distance of 1,317.32 feet to a post; thence S89°09'09"W a distance of 701.99 feet to a post; thence N00°53'55"W a distance of 1,317.50 feet to a post; thence N89°10'13"E a distance of 714.25 feet to THE POINT OF BEGINNING. Said claim has an area of 21.91 acres, half of the area according to the official plat(s) of the survey(s) of the said land(s), on file with the BLM.

This amended location is made for the purpose of correcting any defects which may exist in the original location or record thereof, hereby waiving no rights acquired under and by virtue of said original location. The original location notice is recorded in the Official Records of Pinal County Arizona, and filed with the Bureau of Land Management Arizona State Office as follows:

<u>Claim Name</u> <u>Date</u> <u>Pinal County Fee #</u> <u>BLM AMC #</u> White Cliffs 109 6/2/2017 2017-057830 <u>AMC 445265</u>

The undersigned agent claims the ground as described above and set forth on the attached map of White Cliffs 109 in Section 20, Township 9 South, Range 18 East of the Gila and Salt River Meridian.

Located and posted on the ground this 22n day of March, 2019.

Locator
Phoenix Cement Company (Owner)

Martin T. Etcheverry, RLS (Agent)

Y-9 P 3 2

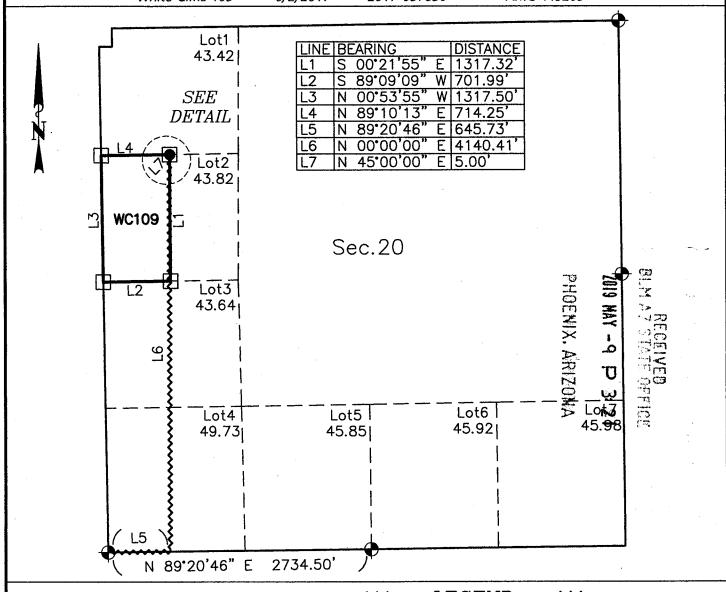
DED PLACER MINING CLAIM MAMMOTH MINING DISTRICT. PINAL COUNTY, ARIZONA LOCATED IN A PORTION OF LOT 2, SECTION 20, TOWNSHIP 9 SOUTH, RANGE 18 EAST OF THE GILA AND SALT RIVER MERIDIAN, ARIZONA

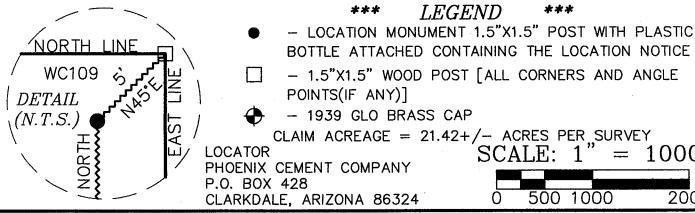
Original Claim Information:

Claim Name White Cliffs 109 Date 6/2/2017 Pinal County Fee # 2017-057830

BLM AMC # AMC 445265

= 1000'





### **Notice of Mining Location - Placer Claim**

Notice is hereby given that the **WHITE CLIFFS 109** placer mining claim has been located by Phoenix Cement Company, a Division of the Salt River Pima Maricopa Indian Community, a Federally-recognized Indian Tribe, doing business as Salt River Materials Group, whose current mailing address is: P.O. Box 428, Clarkdale, AZ 86324.

The claim is located in the Mammoth Mining District, Pinal County, Arizona, and lies within the northwest quarter and southwest quarter of Section 20, Township 9 South, Range 18 East of the Gila and Salt River Meridian. The course of the claim is North to South.

The claim is marked by five substantial posts; one post at the location monument and one post at each corner. All monuments are appropriately labeled  $1\,\%$ " x  $1\,\%$ " wood posts extending 4 feet above the ground. The location monument is set inside the northeast corner of the claim, approximately 3.5 feet west of the East line and 3.5 feet south of the North line of the claim.

The claim is 1,320 feet or less in the North South direction and 660 feet or less in the East West direction and more particularly described as follows:

Commencing at a 1939 GLO brass cap at the southwest corner of said section 20, thence N00°54'05"W a distance of 4,107.09 feet along the west line of section 20 thence N90°00'00"E a distance of 747.67 feet to a post, the location monument, thence N45°00'00"E a distance of 5.00 feet to a post at the northeast corner of the claim and THE POINT OF BEGINNING; thence S87°59'07"W a distance of 660.00 feet to a post; thence S01°19'15"W a distance of 1,304.66 feet to a post; thence N88°16'26"E a distance of 660.00 feet to a post; thence N01°18'46"E a distance of 1,307.97 feet to THE POINT OF BEGINNING. Said claim has an area of 19.76 Acres+/-more or less.

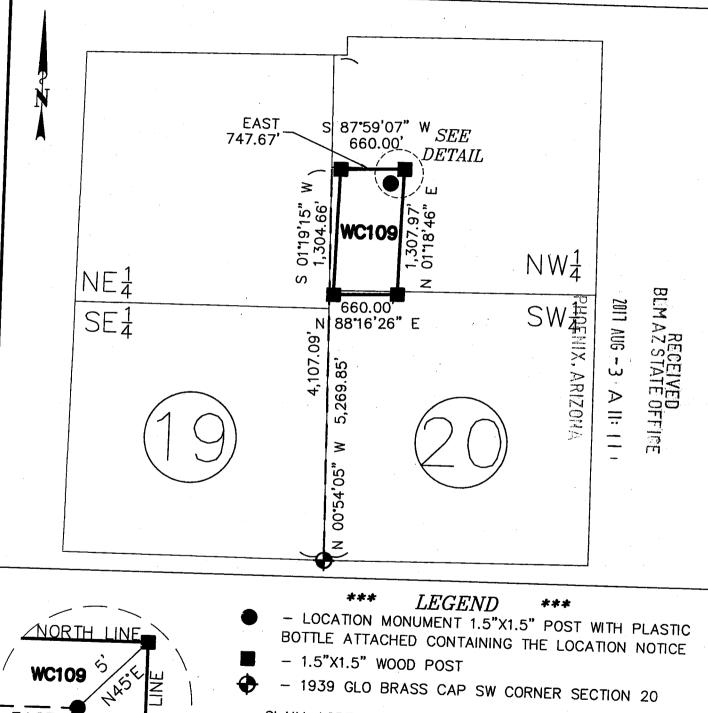
The undersigned agent claims the ground as described above and set forth on the attached map of White Cliffs 109 in Section 20, Township 9 South, Range 18 East of the Gila and Salta River Meridian.

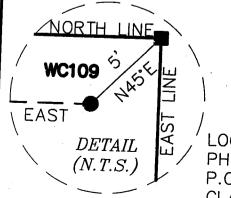
Located and posted on the ground this \_\_\_\_\_\_\_ day of June, 2017

Locator
Phoenix Cement Company (Owner)

Martin T. Etcheverry, RLS (Agent)

PLACER MINING CLAIM MAMMOTH MINING DISTRICT, PINAL COUNTY, ARIZONA LOCATED IN THE NW1 & SW1, OF SECTION 20, TOWNSHIP 9 SOUTH, RANGE 18 EAST OF THE GILA AND SALT RIVER MERIDIAN, ARIZONA





CLAIM ACREAGE = 19.76+/- ACRES

LOCATOR PHOENIX CEMENT COMPANY P.O. BOX 428 CLARKDALE, ARIZONA 86324

SCALE: 1" 1000'

### **Notice of Mining Location - Placer Claim**

Notice is hereby given that the **WHITE CLIFFS 110** placer mining claim has been located by Phoenix Cement Company, a Division of the Salt River Pima Maricopa Indian Community, a Federally-recognized Indian Tribe, doing business as Salt River Materials Group, whose current mailing address is: P.O. Box 428, Clarkdale, AZ 86324.

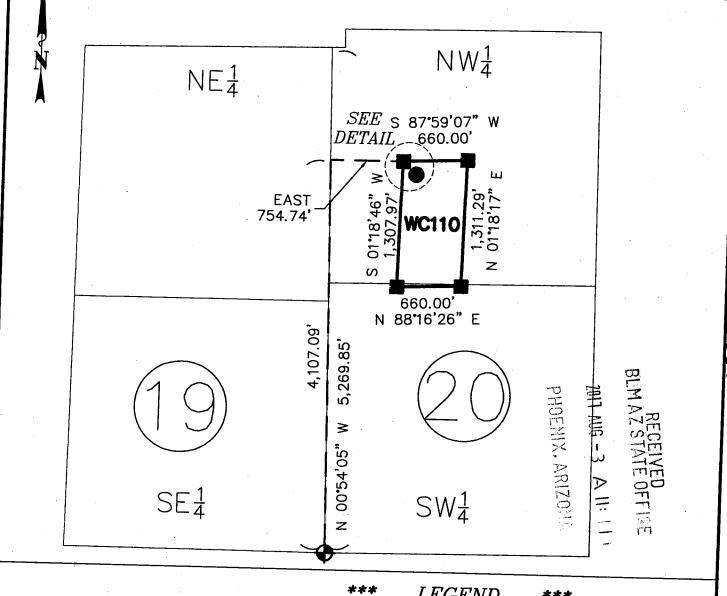
The claim is located in the Mammoth Mining District, Pinal County, Arizona, and lies within the northwest quarter and southwest quarter of Section 20, Township 9 South, Range 18 East of the Gila and Salt River Meridian. The course of the claim is North to South.

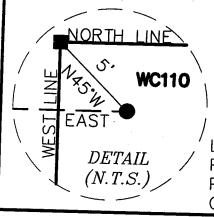
The claim is marked by five substantial posts; one post at the location monument and one post at each corner. All monuments are appropriately labeled  $1\,\%$ " x  $1\,\%$ " wood posts extending 4 feet above the ground. The location monument is set inside the northwest corner of the claim, approximately 3.5 feet east of the West line and 3.5 feet south of the North line of the claim.

The claim is 1,320 feet or less in the North South direction and 660 feet or less in the East West direction and more particularly described as follows:

Commencing at a 1939 GLO brass cap at the southwest corner of said section 20, thence N00°54'05"W a distance of 4,107.09 feet along the west line of section 20 thence N90°00'00"E a distance of 754.74 feet to a post, the location monument, thence N45°00'00"W a distance of 5.00 feet to a post at the northwest corner of the claim and THE POINT OF BEGINNING; thence S01°18'46"W a distance of 1,307.97 feet to a post; thence N88°16'26"E a distance of 660.00 feet to a post; thence N01°18'17"E a distance of 1,311.29 feet to a post; thence S87°59'07"W a distance of 660.00 feet to THE POINT OF BEGINNING. Said claim has an area of 19.81 Acres+/-more or less.

PLACER MINING CLAIM MAMMOTH MINING DISTRICT, PINAL COUNTY, ARIZONA LOCATED IN THE NW1 & SW1, OF SECTION 20, TOWNSHIP 9 SOUTH, RANGE 18 EAST OF THE GILA AND SALT RIVER MERIDIAN, ARIZONA





- *LEGEND* \*\*\*
- LOCATION MONUMENT 1.5"X1.5" POST WITH PLASTIC BOTTLE ATTACHED CONTAINING THE LOCATION NOTICE
- 1.5"X1.5" WOOD POST
- 1939 GLO BRASS CAP SW CORNER SECTION 20

CLAIM ACREAGE = 19.81+/- ACRES

LOCATOR PHOENIX CEMENT COMPANY P.O. BOX 428 CLARKDALE, ARIZONA 86324

SCALE: 1" =1000' 500 1000 2000

### **Notice of Mining Location - Placer Claim**

Notice is hereby given that the **WHITE CLIFFS 111** placer mining claim has been located by Phoenix Cement Company, a Division of the Salt River Pima Maricopa Indian Community, a Federally-recognized Indian Tribe, doing business as Salt River Materials Group, whose current mailing address is: P.O. Box 428, Clarkdale, AZ 86324.

The claim is located in the Mammoth Mining District, Pinal County, Arizona, and lies within the northwest quarter and southwest quarter of Section 20, Township 9 South, Range 18 East of the Gila and Salt River Meridian. The course of the claim is North to South.

The claim is marked by five substantial posts; one post at the location monument and one post at each corner. All monuments are appropriately labeled  $1\,\%$ " x  $1\,\%$ " wood posts extending 4 feet above the ground. The location monument is set inside the northeast corner of the claim, approximately 3.5 feet west of the East line and 3.5 feet south of the North line of the claim.

The claim is 1,320 feet or less in the North South direction and 660 feet or less in the East West direction and more particularly described as follows:

Commencing at a 1939 GLO brass cap at the southwest corner of said section 20, thence N00°54'05"W a distance of 4,153.51 feet along the west line of section 20 thence N90°00'00"E a distance of 2,067.59 feet to a post, the location monument, thence N45°00'00"E a distance of 5.00 feet to a post at the northeast corner of the claim and THE POINT OF BEGINNING; thence S87°59'07"W a distance of 660.00 feet to a post; thence S01°18'17"W a distance of 1,311.29 feet to a post; thence N88°16'26"E a distance of 660.00 feet to a post; thence N01°17'48"E a distance of 1,314.61 feet to THE POINT OF BEGINNING. Said claim has an area of 19.86 Acres+/more or less.

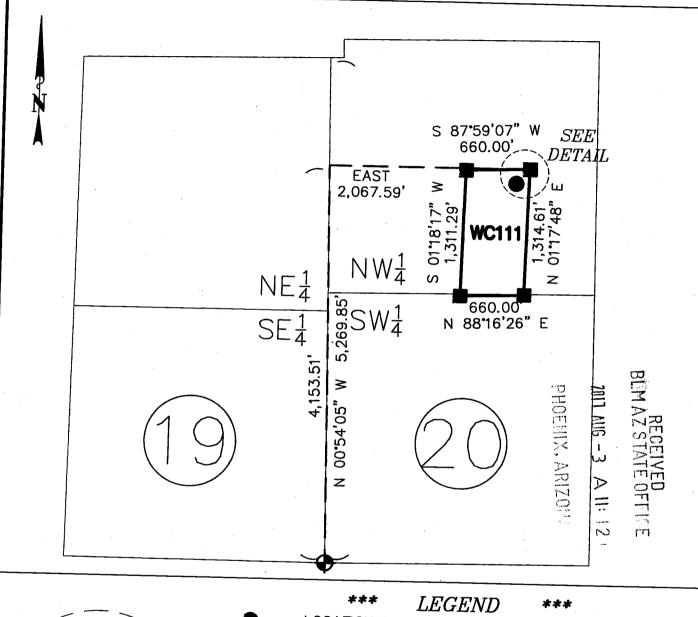
The undersigned agent claims the ground as described above and set forth on the attached map of White Cliffs 111 in Section 20, Township 9 South, Range 18 East of the Gila and Salf River Meridian.

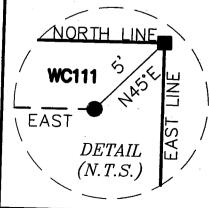
Located and posted on the ground this day of June, 2017

Locator

Phoenix Cement Company (Owner)

Martin T. Etcheverry, RI





- LOCATION MONUMENT 1.5"X1.5" POST WITH PLASTIC BOTTLE ATTACHED CONTAINING THE LOCATION NOTICE
- 1.5"X1.5" WOOD POST
- 1939 GLO BRASS CAP SW CORNER SECTION 20

CLAIM ACREAGE = 19.86+/- ACRES

LOCATOR PHOENIX CEMENT COMPANY P.O. BOX 428

SCALE: 1" =1000' CLARKDALE, ARIZONA 86324

### **Notice of Mining Location - Placer Claim**

Notice is hereby given that the **WHITE CLIFFS 112** placer mining claim has been located by Phoenix Cement Company, a Division of the Salt River Pima Maricopa Indian Community, a Federally-recognized Indian Tribe, doing business as Salt River Materials Group, whose current mailing address is: P.O. Box 428, Clarkdale, AZ 86324.

The claim is located in the Mammoth Mining District, Pinal County, Arizona, and lies within the northwest quarter and southwest quarter of Section 20, Township 9 South, Range 18 East of the Gila and Salt River Meridian. The course of the claim is North to South.

The claim is marked by five substantial posts; one post at the location monument and one post at each corner. All monuments are appropriately labeled  $1\,\%$ " x  $1\,\%$ " wood posts extending 4 feet above the ground. The location monument is set inside the northwest corner of the claim, approximately 3.5 feet east of the West line and 3.5 feet south of the North line of the claim.

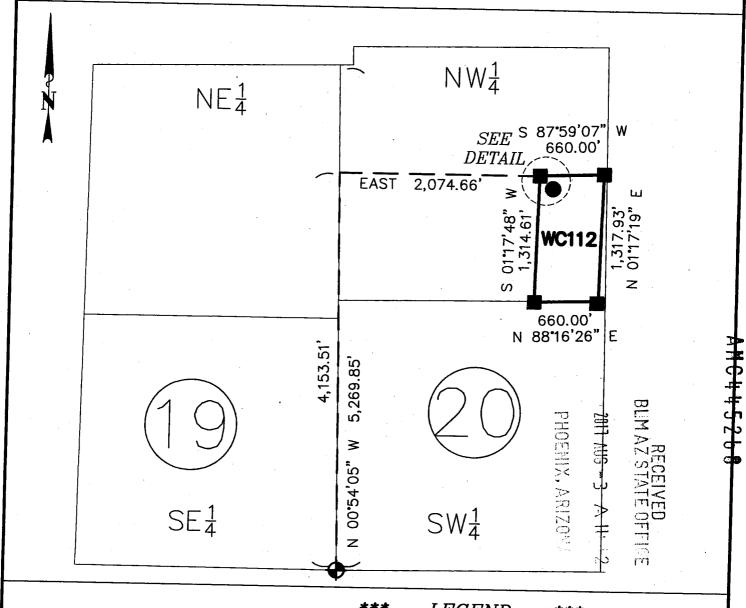
The claim is 1,320 feet or less in the North South direction and 660 feet or less in the East West direction and more particularly described as follows:

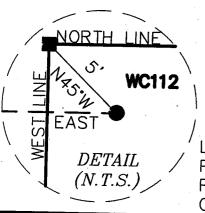
Commencing at a 1939 GLO brass cap at the southwest corner of said section 20, thence N00°54'05"W a distance of 4,153.51 feet along the west line of section 20 thence N90°00'00"E a distance of 2,074.66 feet to a post, the location monument, thence N45°00'00"W a distance of 5.00 feet to a post at the northwest corner of the claim and THE POINT OF BEGINNING; thence S01°17'48"W a distance of 1,314.61 feet to a post; thence N88°16'26"E a distance of 660.00 feet to a post; thence N01°17'19"E a distance of 1,317.93 feet to a post; thence S87°59'07"W a distance of 660.00 feet to THE POINT OF BEGINNING. Said claim has an area of 19.91 Acres+/- more or less.

The undersigned agent claims the ground as described above and set forth on the attached map of White Cliffs 112 in Section 20, Township 9 South, Range 18 East of the Gila and Salt River Meridian.

Located and posted on the ground this	<u> day of June, 2017</u>	<u>.</u>	2011	BL.M/
Locator Phoenix Cement Company (Owner)			NUG AB A II: 12	AZ STATE OFFIC

PLACER MINING CLAIM MAMMOTH MINING DISTRICT, PINAL COUNTY, ARIZONA LOCATED IN THE NW1 & SW1, OF SECTION 20, TOWNSHIP 9 SOUTH, RANGE 18 EAST OF THE GILA AND SALT RIVER MERIDIAN, ARIZONA





LEGEND

- LOCATION MONUMENT 1.5"X1.5" POST WITH PLASTIC BOTTLE ATTACHED CONTAINING THE LOCATION NOTICE

1.5"X1.5" WOOD POST

- 1939 GLO BRASS CAP SW CORNER SECTION 20

CLAIM ACREAGE = 19.91+/- ACRES

LOCATOR PHOENIX CEMENT COMPANY P.O. BOX 428 CLARKDALE, ARIZONA 86324

SCALE: 1" = 1000'500 1000 <u>20</u>00

# **Notice of Mining Location - Placer Claim**

Notice is hereby given that the **WHITE CLIFFS 113** placer mining claim has been located by Phoenix Cement Company, a Division of the Salt River Pima Maricopa Indian Community, a Federally-recognized Indian Tribe, doing business as Salt River Materials Group, whose current mailing address is: P.O. Box 428, Clarkdale, AZ 86324.

The claim is located in the Mammoth Mining District, Pinal County, Arizona, and lies within the northwest quarter and northeast quarter of Section 20, Township 9 South, Range 18 East of the Gila and Salt River Meridian. The course of the claim is North to South.

The claim is marked by five substantial posts; one post at the location monument and one post at each corner. All monuments are appropriately labeled  $1\,\%$ " x  $1\,\%$ " wood posts extending 4 feet above the ground. The location monument is set inside the northeast corner of the claim, approximately 3.5 feet west of the East line and 3.5 feet south of the North line of the claim.

The claim is 1,320 feet or less in the North South direction and 660 feet or less in the East West direction and more particularly described as follows:

Commencing at a 1939 GLO brass cap at the southwest corner of said section 20, thence N00°54'05"W a distance of 4,186.36 feet along the west line of section 20 thence N90°00'00"E a distance of 3,387.62 feet to a post, the location monument, thence N45°00'00"E a distance of 5.00 feet to a post at the northeast corner of the claim and THE POINT OF BEGINNING; thence S89°09'45"W a distance of 660.00 feet to a post; thence S01°17'19"W a distance of 1,317.93 feet to a post; thence N89°11'09"E a distance of 660.00 feet to a post; thence N01°17'17"E a distance of 1,318.20 feet to THE POINT OF BEGINNING. Said claim has an area of 19.96 Acres+/-more or less.

The undersigned agent claims the ground as described above and set forth on the attached map of White Cliffs 113 in Section 20, Township 9 South, Range 18 East of the Gila and Salt River Meridian.

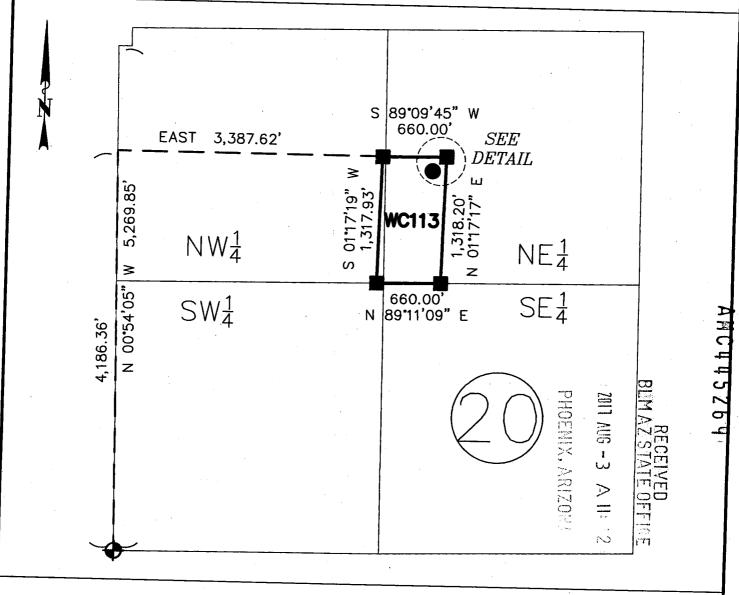
Located and posted on the ground this	day of June, 2017	HOENIX	2017 1006 -	SZV WTG
Locator Phoenix Cement Company (Owner)	Martin T. Etcheverry, RLS (Agent)	file.	3	TATE OFF

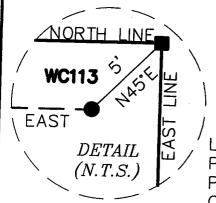
PLACER MINING CLAIM

MAMMOTH MINING DISTRICT, PINAL COUNTY, ARIZONA

LOCATED IN THE NW4 & NE4, OF SECTION 20, TOWNSHIP 9 SOUTH,

RANGE 18 EAST OF THE GILA AND SALT RIVER MERIDIAN, ARIZONA





- \*\*\* LEGEND \*\*\*
- LOCATION MONUMENT 1.5"X1.5" POST WITH PLASTIC BOTTLE ATTACHED CONTAINING THE LOCATION NOTICE
- - 1.5"X1.5" WOOD POST
- → − 1939 GLO BRASS CAP SW CORNER SECTION 20

CLAIM ACREAGE = 19.96+/- ACRES

LOCATOR
PHOENIX CEMENT COMPANY
P.O. BOX 428
CLARKDALE, ARIZONA 86324

SCALE: 1" = 1000'
0 500 1000 2000

### **Notice of Mining Location - Placer Claim**

Notice is hereby given that the **WHITE CLIFFS 114** placer mining claim has been located by Phoenix Cement Company, a Division of the Salt River Pima Maricopa Indian Community, a Federally-recognized Indian Tribe, doing business as Salt River Materials Group, whose current mailing address is: P.O. Box 428, Clarkdale, AZ 86324.

The claim is located in the Mammoth Mining District, Pinal County, Arizona, and lies within the northeast quarter of Section 20, Township 9 South, Range 18 East of the Gila and Salt River Meridian. The course of the claim is North to South.

The claim is marked by five substantial posts; one post at the location monument and one post at each corner. All monuments are appropriately labeled  $1\,\%$ " x  $1\,\%$ " wood posts extending 4 feet above the ground. The location monument is set inside the northwest corner of the claim, approximately 3.5 feet east of the West line and 3.5 feet south of the North line of the claim.

The claim is 1,320 feet or less in the North South direction and 660 feet or less in the East West direction and more particularly described as follows:

Commencing at a 1939 GLO brass cap at the southwest corner of said section 20, thence N00°54'05"W a distance of 4,186.36 feet along the west line of section 20 thence N90°00'00"E a distance of 3,394.70 feet to a post, the location monument, thence N45°00'00"W a distance of 5.00 feet to a post at the northwest corner of the claim and THE POINT OF BEGINNING; thence S01°17'17"W a distance of 1,318.20 feet to a post; thence N89°11'09"E a distance of 660.00 feet to a post; thence N01°17'16"E a distance of 1,318.47 feet to a post; thence S89°09'45"W a distance of 660.00 feet to THE POINT OF BEGINNING. Said claim has an area of 19.96 Acres+/- more or less.

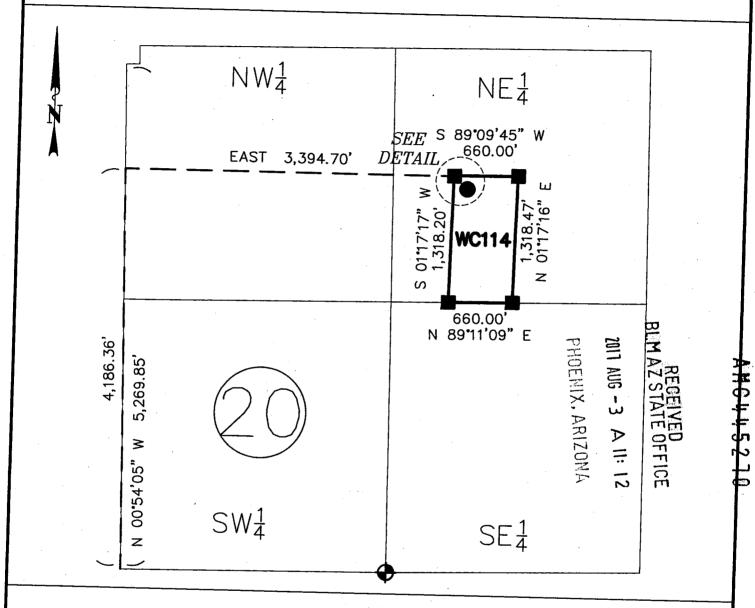
The undersigned agent claims the ground a map of White Cliffs 114 in Section 20, Town River Meridian.	as described above and set forth or nship 9 South, Range 18 East of the	the a	ittached and Salt	년 원
Miver Meridian.	1		=	3
Located and posted on the ground this 2	<u>ഫ</u> day of June, 2017	DENIX	AUG -	AZ S
Locator Phoenix Cement Company (Owner)	Martin T. Etcheverry, RLS (Agent)	Police	-ω 	TATE OFF
		A	2	ICE

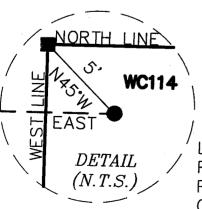
PLACER MINING CLAIM

MAMMOTH MINING DISTRICT, PINAL COUNTY, ARIZONA

LOCATED IN THE NE<sup>1</sup><sub>4</sub>, OF SECTION 20, TOWNSHIP 9 SOUTH, RANGE 18

EAST OF THE GILA AND SALT RIVER MERIDIAN, ARIZONA





 LOCATION MONUMENT 1.5"X1.5" POST WITH PLASTIC BOTTLE ATTACHED CONTAINING THE LOCATION NOTICE

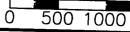
■ - 1.5"X1.5" WOOD POST

— 1939 GLO BRASS CAP SW CORNER SECTION 20

CLAIM ACREAGE = 19.96+/- ACRES

LOCATOR
PHOENIX CEMENT COMPANY
P.O. BOX 428
CLARKDALE, ARIZONA 86324

SCALE: 1" = 1000'



# **Notice of Mining Location - Placer Claim**

Notice is hereby given that the **WHITE CLIFFS 115** placer mining claim has been located by Phoenix Cement Company, a Division of the Salt River Pima Maricopa Indian Community, a Federally-recognized Indian Tribe, doing business as Salt River Materials Group, whose current mailing address is: P.O. Box 428, Clarkdale, AZ 86324.

The claim is located in the Mammoth Mining District, Pinal County, Arizona, and lies within the northeast quarter of Section 20, Township 9 South, Range 18 East of the Gila and Salt River Meridian. The course of the claim is North to South.

The claim is marked by five substantial posts; one post at the location monument and one post at each corner. All monuments are appropriately labeled 1 %" x 1 %" wood posts extending 4 feet above the ground. The location monument is set inside the northeast corner of the claim, approximately 3.5 feet west of the East line and 3.5 feet south of the North line of the claim.

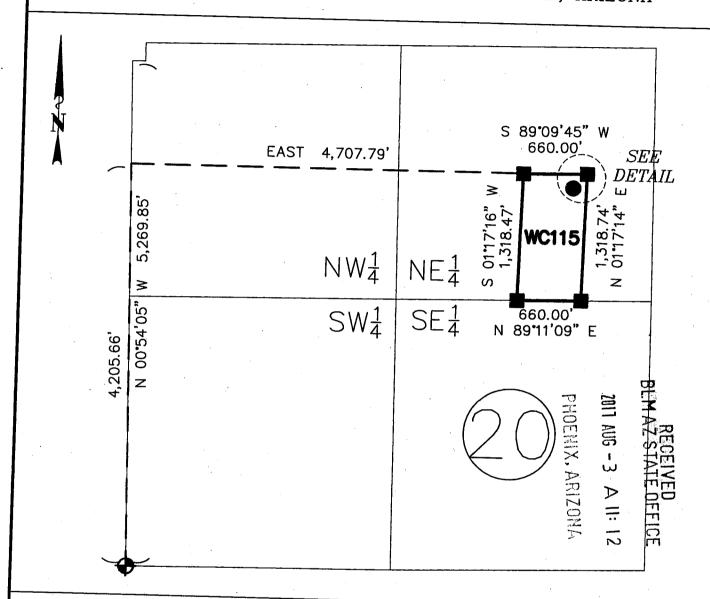
The claim is 1,320 feet or less in the North South direction and 660 feet or less in the East West direction and more particularly described as follows:

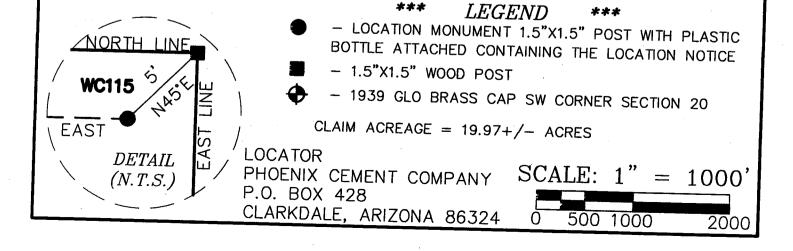
Commencing at a 1939 GLO brass cap at the southwest corner of said section 20, thence N00°54'05"W a distance of 4,205.66 feet along the west line of section 20 thence N90°00'00"E a distance of 4,707.79 feet to a post, the location monument, thence N45°00'00"E a distance of 5.00 feet to a post at the northeast corner of the claim and THE POINT OF BEGINNING; thence S89°09'45"W a distance of 660.00 feet to a post; thence S01°17'16"W a distance of 1,318.47 feet to a post; thence N89°11'09"E a distance of 660.00 feet to a post; thence N01°17'14"E a distance of 1,318.74 feet to THE POINT OF BEGINNING. Said claim has an area of 19.97 Acres+/more or less.

The undersigned agent claims the ground as described above and set forth on the attached map of White Cliffs 115 in Section 20, Township 9 South, Range 18 East of the Gila and Salt River Meridian.

Located and posted on the ground this	nd ay of June, 2017	2011 AUG -	BLM AZ ST/
Locator Phoenix Cement Company (Owner)	Martin T. Etcheverry, RLS (Agent)	3 A : 12	ATE OFFICE

PLACER MINING CLAIM MAMMOTH MINING DISTRICT, PINAL COUNTY, ARIZONA LOCATED IN THE NE<sup>1</sup>, OF SECTION 20, TOWNSHIP 9 SOUTH, RANGE 18 EAST OF THE GILA AND SALT RIVER MERIDIAN, ARIZONA





\*\*\*

# **Notice of Mining Location - Placer Claim**

Notice is hereby given that the **WHITE CLIFFS 116** placer mining claim has been located by Phoenix Cement Company, a Division of the Salt River Pima Maricopa Indian Community, a Federally-recognized Indian Tribe, doing business as Salt River Materials Group, whose current mailing address is: P.O. Box 428, Clarkdale, AZ 86324.

The claim is located in the Mammoth Mining District, Pinal County, Arizona, and lies within the northeast quarter of Section 20, Township 9 South, Range 18 East of the Gila and Salt River Meridian. The course of the claim is North to South.

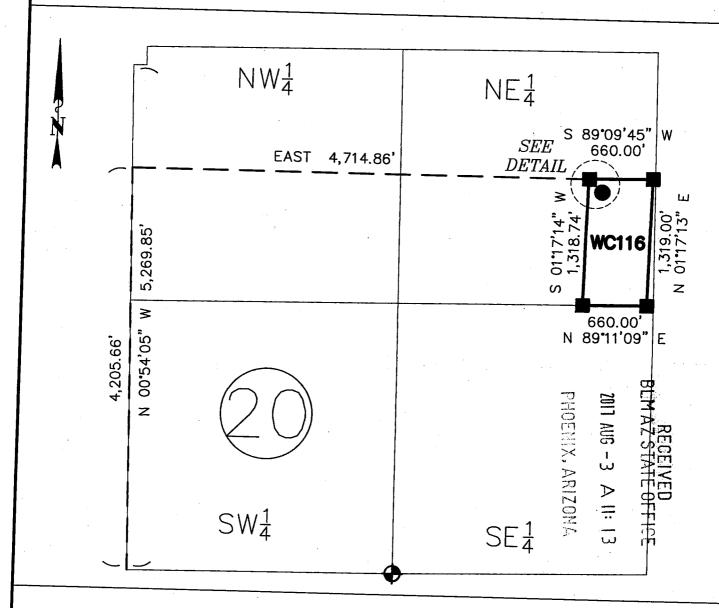
The claim is marked by five substantial posts; one post at the location monument and one post at each corner. All monuments are appropriately labeled  $1\,\%$ " x  $1\,\%$ " wood posts extending 4 feet above the ground. The location monument is set inside the northwest corner of the claim, approximately 3.5 feet east of the West line and 3.5 feet south of the North line of the claim.

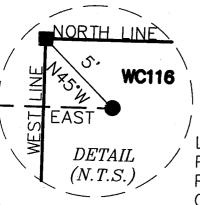
The claim is 1,320 feet or less in the North South direction and 660 feet or less in the East West direction and more particularly described as follows:

Commencing at a 1939 GLO brass cap at the southwest corner of said section 20, thence N00°54'05"W a distance of 4,205.66 feet along the west line of section 20 thence N90°00'00"E a distance of 4,714.86 feet to a post, the location monument, thence N45°00'00"W a distance of 5.00 feet to a post at the northwest corner of the claim and THE POINT OF BEGINNING; thence S01°17'14"W a distance of 1,318.74 feet to a post; thence N89°11'09"E a distance of 660.00 feet to a post; thence N01°17'13"E a distance of 1,319.00 feet to a post; thence S89°09'45"W a distance of 660.00 feet to THE POINT OF BEGINNING. Said claim has an area of 19.97 Acres+/- more or less.

map of White Cliffs 116 in Section 20, Township 9 South, Range 18 East of the Gila River Meridian.	attache and Sal	d t <u>B</u>
Located and posted on the ground this day of June, 2017	2017 AUG	MAZ
Locator Phoenix Cement Company (Owner)  Martin T. Etcheverry, RLS (Agent)	-3	STATE OFFICE

PLACER MINING CLAIM MAMMOTH MINING DISTRICT, PINAL COUNTY, ARIZONA LOCATED IN THE NE4, OF SECTION 20, TOWNSHIP 9 SOUTH, RANGE 18 EAST OF THE GILA AND SALT RIVER MERIDIAN, ARIZONA





#### LEGEND


- LOCATION MONUMENT 1.5"X1.5" POST WITH PLASTIC BOTTLE ATTACHED CONTAINING THE LOCATION NOTICE
- 1.5"X1.5" WOOD POST
- 1939 GLO BRASS CAP SW CORNER SECTION 20

CLAIM ACREAGE = 19.97+/- ACRES

LOCATOR PHOENIX CEMENT COMPANY P.O. BOX 428 CLARKDALE, ARIZONA 86324

SCALE: 1" =1000' 500 1000





DATE/TIME:

04/17/2019 1700

FEE:

\$9.00

PAGES:

2

FEE NUMBER:

2019-028788

#### Amended Notice of Mining Location - Placer Claim

Notice is hereby given that the WHITE CLIFFS 117 placer mining claim has been located by Phoenix Cement Company, a Division of the Salt River Pima Maricopa Indian Community, a Federallyrecognized Indian Tribe, doing business as Salt River Materials Group, whose current mailing address is: P.O. Box 428, Clarkdale, AZ 86324.

The claim is located in the Mammoth Mining District, Pinal County, Arizona, and lies within a portion of Lot 1 of Section 19, Township 9 South, Range 18 East of the Gila and Salt River Meridian. The course of the claim is South to North.

The claim is marked by five substantial posts; one post at the location monument and one post at each corner. All monuments are appropriately labeled 1 ½" x 1 ½" wood posts extending 4 feet above the ground. The location monument is set inside the southeast corner of the claim, approximately 3.5 feet west of the East line and 3.5 feet north of the South line of the claim.

The claim is described as follows:

Commencing at a 1939 GLO brass cap at the northwest corner of said section 19; thence N88°59'39"E a distance of 554.42 feet along the north line of section 19; thence S00°00'00"E a distance of 3,868.97 feet to a post, the location monument; thence S45°00'00"E a distance of 5.00 feet to a post at the southeast corner of the claim and THE POINT OF BEGINNING; thence N89°55'19"W a distance of 656.62 feet to a post; thence N01°27'53"E a distance of 1,287.71 feet to a post; thence N89°40'13"E a distance of 657.98 feet to a post; thence S01°31'09"W a distance of 1,292.43 feet to THE POINT OF BEGINNING. Said claim has an area of 19.44 acres, half of the area according to the official plat(s) of the survey(s) of the said land(s), on file with the BLM.

This amended location is made for the purpose of correcting any defects which may exist in the original location or record thereof, hereby waiving no rights acquired under and by virtue of said original location. The original location notice is recorded in the Official Records of Pinal County Arizona, and filed with the Bureau of Land Management Arizona State Office as follows:

Claim Name White Cliffs 117 Date 5/30/2017 Pinal County Fee #

2017-057838

BLM AMC# AMC 445273

The undersigned agent claims the ground as described above and set forth on the attached map of White

Cliffs 117 in Section 19, Township 9 South, Range 18 East of the Gila and Salt River Meridian.

Located and posted on the ground this 2

day of March, 2019.

Locator

Phoenix Cement Company (Owner)

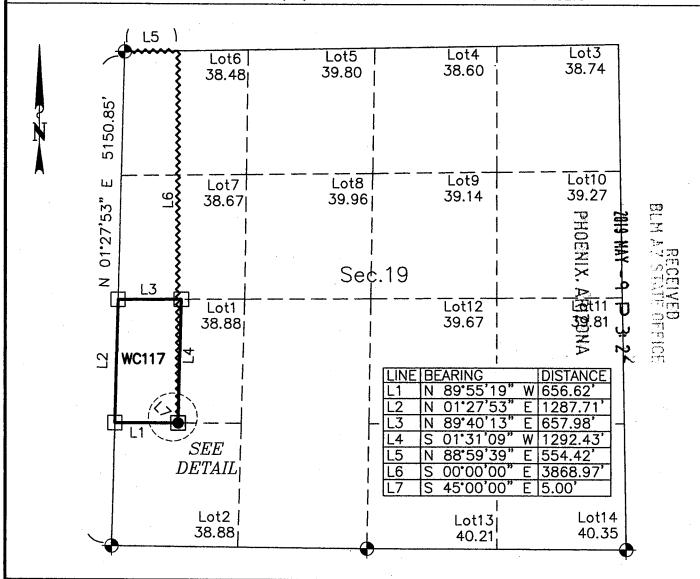
Martin T. Etcheverry, RLS (Agent)

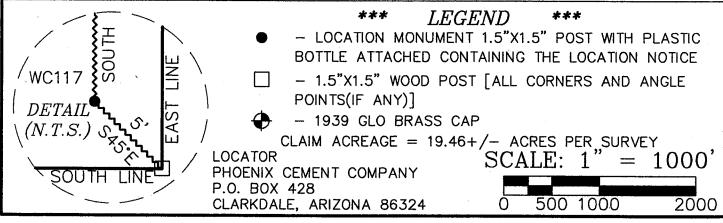
MAMMOTH MINING DISTRICT, PINAL COUNTY, ARIZONA LOCATED IN A PORTION OF LOT 1, SECTION 19, TOWNSHIP 9 SOUTH, RANGE 18 EAST OF THE GILA AND SALT RIVER MERIDIAN, ARIZONA

Original Claim Information:

Claim Name White Cliffs 117 <u>Date</u> 5/30/2017 Pinal County Fee # 2017-057838

BLM AMC # AMC 445273





### **Notice of Mining Location - Placer Claim**

Notice is hereby given that the **WHITE CLIFFS 117** placer mining claim has been located by Phoenix Cement Company, a Division of the Salt River Pima Maricopa Indian Community, a Federally-recognized Indian Tribe, doing business as Salt River Materials Group, whose current mailing address is: P.O. Box 428, Clarkdale, AZ 86324.

The claim is located in the Mammoth Mining District, Pinal County, Arizona, and lies within the northwest quarter and southwest quarter of Section 19, Township 9 South, Range 18 East of the Gila and Salt River Meridian. The course of the claim is North to South.

The claim is marked by five substantial posts; one post at the location monument and one post at each corner. All monuments are appropriately labeled  $1\,\%$ " x  $1\,\%$ " wood posts extending 4 feet above the ground. The location monument is set inside the southeast corner of the claim, approximately 3.5 feet west of the East line and 3.5 feet north of the South line of the claim.

The claim is 1,320 feet or less in the North South direction and 660 feet or less in the East West direction and more particularly described as follows:

Commencing at a 1939 GLO brass cap at the northwest corner of said section 19, thence N88°59'39"E a distance of 559.49 feet along the north line of section 24 thence S00°00'00"E a distance of 3,840.64 feet to a post, the location monument, thence S45°00'00"E a distance of 5.00 feet to a post at the southeast corner of the claim and THE POINT OF BEGINNING; thence N01°32'19"E a distance of 1,299.24 feet to a post; thence S88°16'26"W a distance of 660.00 feet to a post; thence S01°32'36"W a distance of 1,297.35 feet to a post; thence N88°26'17"E a distance of 660.00 feet to THE POINT OF BEGINNING. Said claim has an area of 19.64 Acres+/-more or less.

The undersigned agent claims the ground as described above and set forth on the attached map of White Cliffs 117 in Section 19, Township 9 South, Range 18 East of the Gila and Salt River Meridian.

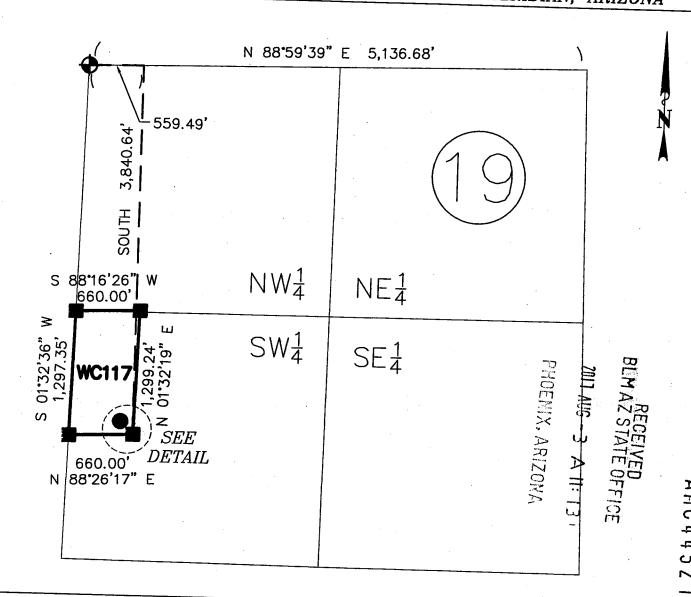
Located and posted on the ground this day of May, 20	017	SOLV LIBZ	BLMAZ
Phoenix Cement Company (Owner)  Martin T. Etcheverry, RL	ARIZONA S (Agent)	-3 A 11: 13	STATE OFFICE

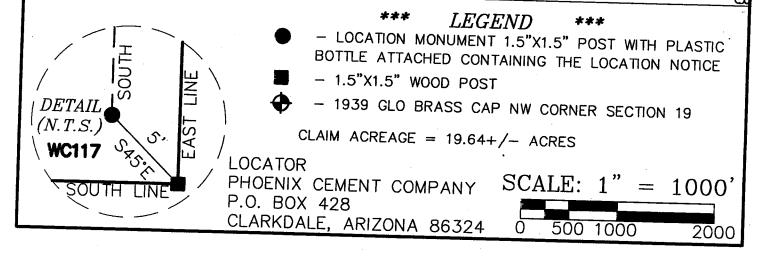
PLACER MINING CLAIM

MAMMOTH MINING DISTRICT, PINAL COUNTY, ARIZONA

LOCATED IN THE NW1 & SW1, OF SECTION 19, TOWNSHIP 9 SOUTH,

RANGE 18 EAST OF THE GILA AND SALT RIVER MERIDIAN, ARIZONA









DATE/TIME:

04/17/2019 1700

FEE:

\$9.00

PAGES:

2

FEE NUMBER:

2019-028789

#### Notice of Mining Location – Placer Claim

Notice is hereby given that the WHITE CLIFFS 118 placer mining claim has been located by Phoenix Cement Company, a Division of the Salt River Pima Maricopa Indian Community, a Federallyrecognized Indian Tribe, doing business as Salt River Materials Group, whose current mailing address is: P.O. Box 428, Clarkdale, AZ 86324.

The claim is located in the Mammoth Mining District, Pinal County, Arizona, and lies within a portion of Lot 1 of Section 19, Township 9 South, Range 18 East of the Gila and Salt River Meridian. The course of the claim is South to North.

The claim is marked by five substantial posts; one post at the location monument and one post at each corner. All monuments are appropriately labeled 1 ½" x 1 ½" wood posts extending 4 feet above the ground. The location monument is set inside the southwest corner of the claim, approximately 3.5 feet east of the West line and 3.5 feet north of the South line of the claim.

The claim is described as follows:

Commencing at a 1939 GLO brass cap at the northwest corner of said section 19; thence N88°59'39"E a distance of 561.50 feet along the north line of section 19; thence S00°00'00"E a distance of 3,869.09 feet to a post, the location monument; thence S45°00'00"W a distance of 5.00 feet to a post at the southwest corner of the claim and THE POINT OF BEGINNING; thence N01°31'09"E a distance of 1,292.43 feet to a post; thence N89°40'13"E a distance of 655.62 feet to a post; thence S01°34'25"W a distance of 1,297.12 feet to a post; thence N89°55'19"W a distance of 654.25 feet to THE POINT OF BEGINNING. Said claim has an area of 19.44 acres, half of the area according to the official plat(s) of the survey(s) of the said land(s), on file with the BLM.

This amended location is made for the purpose of correcting any defects which may exist in the original location or record thereof, hereby waiving no rights acquired under and by virtue of said original location. The original location notice is recorded in the Official Records of Pinal County Arizona, and filed with the Bureau of Land Management Arizona State Office as follows:

Pinal County Fee # BLM AMC# Claim Name Date AMC 445274 White Cliffs 118 5/30/2017 2017-057839

The undersigned agent claims the ground as described above and set forth on the attached map of White Cliffs 118 in Section 19, Township 9 South, Range 18 East of the Gila and Salt River Meridian.

Located and posted on the ground this also

Locator

Phoenix Cement Company (Owner)

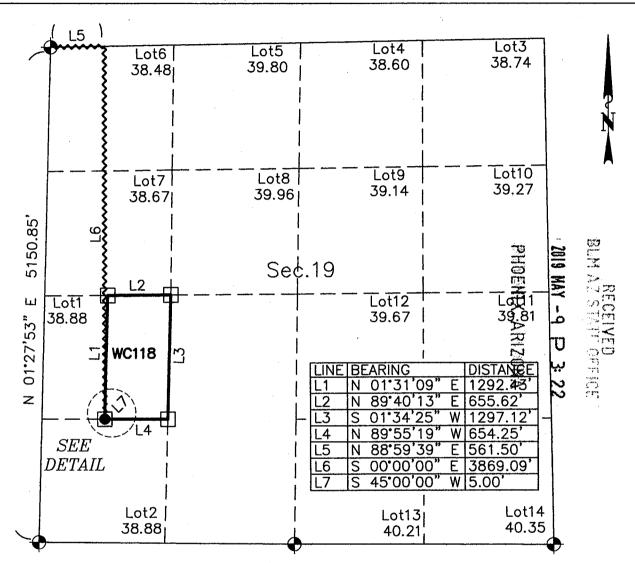
IDED PLACER MINING CLAIM

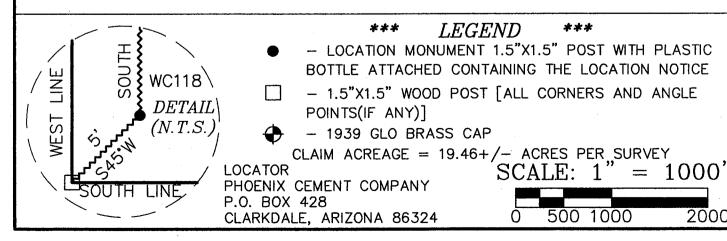
MAMMOTH MINING DISTRICT. PINAL COUNTY, ARIZONA LOCATED IN A PORTION OF LOT 1, SECTION 19, TOWNSHIP 9 SOUTH, RANGE 18 EAST OF THE GILA AND SALT RIVER MERIDIAN, ARIZONA

Original Claim Information:

Claim Name White Cliffs 118 Date 5/30/2017 Pinal County Fee # 2017-057839

BLM AMC # AMC 445274







#### OFFICIAL RECORDS OF PINAL COUNTY RECORDER **VIRGINIA ROSS**

DATE/TIME:

08/14/2017 830

FEE: PAGES: \$10.00

FEE NUMBER:

2017-057839



### **Notice of Mining Location - Placer Claim**

Notice is hereby given that the WHITE CLIFFS 118 placer mining claim has been located by Phoenix Cement Company, a Division of the Salt River Pima Maricopa Indian Community, a Federally-recognized Indian Tribe, doing business as Salt River Materials Group, whose current mailing address is: P.O. Box 428, Clarkdale, AZ 86324.

The claim is located in the Mammoth Mining District, Pinal County, Arizona, and lies within the northwest quarter and southwest quarter of Section 19, Township 9 South, Range 18 East of the Gila and Salt River Meridian. The course of the claim is North to South.

The claim is marked by five substantial posts; one post at the location monument and one post at each corner. All monuments are appropriately labeled 1 ½" x 1 ½" wood posts extending 4 feet above the ground. The location monument is set inside the southwest corner of the claim, approximately 3.5 feet east of the West line and 3.5 feet north of the South line of the claim.

The claim is 1,320 feet or less in the North South direction and 660 feet or less in the East West direction and more particularly described as follows:

Commencing at a 1939 GLO brass cap at the northwest corner of said section 19, thence N88°59'39"E a distance of 566.56 feet along the north line of section 19 thence S00°00'00"E a distance of 3,840.76 feet to a post, the location monument, thence S45°00'00"W a distance of 5.00 feet to a post at the southwest corner of the claim and THE POINT OF BEGINNING; thence N88°26'17"E a distance of 660.00 feet to a post; thence N01°32'03"E a distance of 1,301.13 feet to a post; thence S88°16'26"W a distance of 660.00 feet to a post; thence S01°32'19"W a distance of 1,299.24 feet to THE POINT OF BEGINNING. Said claim has an area of 19.67 Acres+/more or less.

The undersigned agent claims the ground as described above and set forth on the attached map of White Cliffs 118 in Section 19, Township 9 South, Range 18 East of the Gila and Salt River Meridian.

Located and posted on the ground this  $30^{45}$ 

Locator

Phoenix Cement Company (Owner)

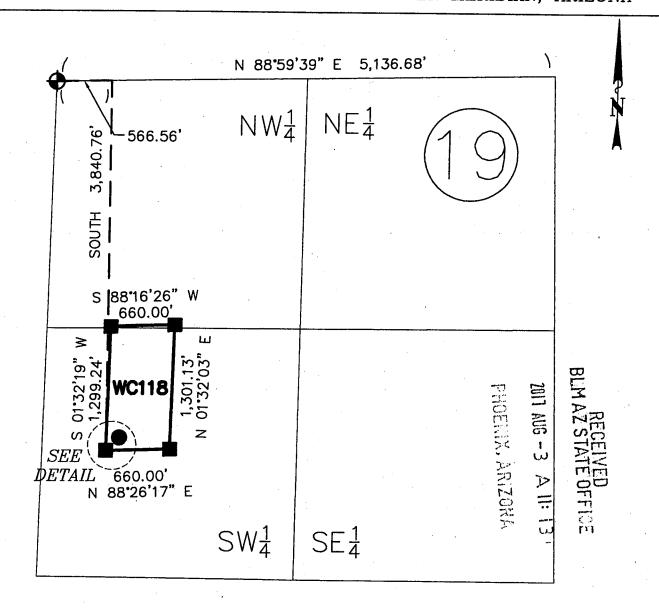
Martin T. Etcheverry, RLS (Agent)

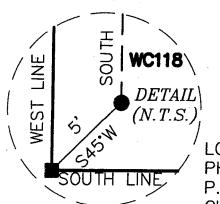
PLACER MINING CLAIM

MAMMOTH MINING DISTRICT, PINAL COUNTY, ARIZONA

LOCATED IN THE NW1/4 & SW1/4, OF SECTION 19, TOWNSHIP 9 SOUTH,

RANGE 18 EAST OF THE GILA AND SALT RIVER MERIDIAN, ARIZONA





- \*\*\* LEGEND \*\*\*
- LOCATION MONUMENT 1.5"X1.5" POST WITH PLASTIC BOTTLE ATTACHED CONTAINING THE LOCATION NOTICE
- - 1.5"X1.5" WOOD POST
- 1939 GLO BRASS CAP NW CORNER SECTION 19

CLAIM ACREAGE = 19.67+/- ACRES

LOCATOR
PHOENIX CEMENT COMPANY
P.O. BOX 428
CLARKDALE, ARIZONA 86324

SCALE: 1" = 1000' 0 500 1000 2000



DATE/TIME:

04/17/2019 1700

FEE:

\$9.00

ree.

2

PAGES: FEE NUMBER:

2019-028790

#### **Amended Notice of Mining Location – Placer Claim**

Notice is hereby given that the **WHITE CLIFFS 119** placer mining claim has been located by Phoenix Cement Company, a Division of the Salt River Pima Maricopa Indian Community, a Federally-recognized Indian Tribe, doing business as Salt River Materials Group, whose current mailing address is: P.O. Box 428, Clarkdale, AZ 86324.

The claim is located in the Mammoth Mining District, Pinal County, Arizona, and lies within the southwest quarter of Section 19, Township 9 South, Range 18 East of the Gila and Salt River Meridian. The course of the claim is South to North.

The claim is marked by five substantial posts; one post at the location monument and one post at each corner. All monuments are appropriately labeled 1 ½" x 1 ½" wood posts extending 4 feet above the ground. The location monument is set inside the southeast corner of the claim, approximately 3.5 feet west of the East line and 3.5 feet north of the South line of the claim.

The claim is 1,320 feet in the South-North direction and 660 feet in the East-West direction being the W1/2 of the NE1/4 of the SW 1/4 of said section 19, having an area of 20.00 acres more or less.

This amended location is made for the purpose of correcting any defects which may exist in the original location or record thereof, hereby waiving no rights acquired under and by virtue of said original location. The original location notice is recorded in the Official Records of Pinal County Arizona, and filed with the Bureau of Land Management Arizona State Office as follows:

Claim Name
White Cliffs 119

<u>Date</u> 5/30/2017

<u>Pinal County Fee #</u> 2017-057840

BLM AMC # AMC 445275

The undersigned agent claims the ground as described above and set forth on the attached map of White Cliffs 119 in Section 19, Township 9 South, Range 18 East of the Gila and Salt River Meridian.

Located and posted on the ground this 215t day of March, 2019.

Locator

Phoenix Cement Company (Owner)

Mat Collins

Martin T. Etcheverry, RLS (Agent)

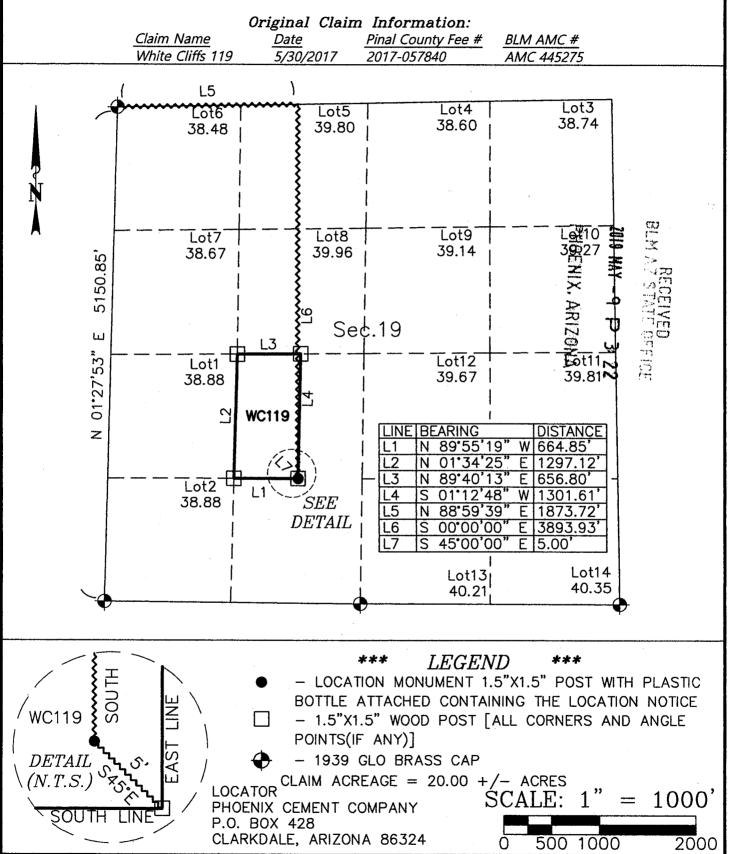
PHOENIX, ARIZONA

2019 MAY -9 P 3: 22

BECEIVED RECEIVED

IDED PLACER MINING CLAIM MAMMOTH MINING DISTRICT. PINAL COUNTY, ARIZONA

LOCATED IN THE W1/2 OF THE NE1/4 OF THE SW1/4 OF SECTION 19, TOWNSHIP 9 SOUTH, RANGE 18 EAST OF THE GILA AND SALT RIVER MERIDIAN. ARIZONA



100 S

When recorded, Mail to: Robert Prouty Phoenix Cement Company P.O. Box 428 Clarkdale, AZ 86324



#### OFFICIAL RECORDS OF PINAL COUNTY RECORDER **VIRGINIA ROSS**

DATE/TIME:

08/14/2017 830

FEE: PAGES:

\$10.00

FEE NUMBER:

2017-057840



### **Notice of Mining Location - Placer Claim**

Notice is hereby given that the WHITE CLIFFS 119 placer mining claim has been located by Phoenix Cement Company, a Division of the Salt River Pima Maricopa Indian Community, a Federally-recognized Indian Tribe, doing business as Salt River Materials Group, whose current mailing address is: P.O. Box 428, Clarkdale, AZ 86324.

The claim is located in the Mammoth Mining District, Pinal County, Arizona, and lies within the northwest quarter and southwest quarter of Section 19, Township 9 South, Range 18 East of the Gila and Salt River Meridian. The course of the claim is North to South.

The claim is marked by five substantial posts; one post at the location monument and one post at each corner. All monuments are appropriately labeled 1 ½" x 1 ½" wood posts extending 4 feet above the ground. The location monument is set inside the southeast corner of the claim, approximately 3.5 feet west of the East line and 3.5 feet north of the South line of the claim.

The claim is 1,320 feet or less in the North South direction and 660 feet or less in the East West direction and more particularly described as follows:

Commencing at a 1939 GLO brass cap at the northwest corner of said section 19, thence N88°59'39"E a distance of 1,879.20 feet along the north line of section 24 thence S00°00'00"E a distance of 3,827.82 feet to a post, the location monument, thence S45°00'00"E a distance of 5.00 feet to a post at the southeast corner of the claim and THE POINT OF BEGINNING; thence N01°31'46"E a distance of 1,303.01 feet to a post; thence S88°16'26"W a distance of 660.00 feet to a post; thence S01°32'03"W a distance of 1,301.13 feet to a post; thence N88°26'17"E a distance of 660.00 feet to THE POINT OF BEGINNING. Said claim has an area of 19.70 Acres+/more or less.

The undersigned agent claims the ground as described above and set forth on the attached map of White Cliffs 119 in Section 19, Township 9 South, Range 18 East of the Gila and Salt. River Meridian.

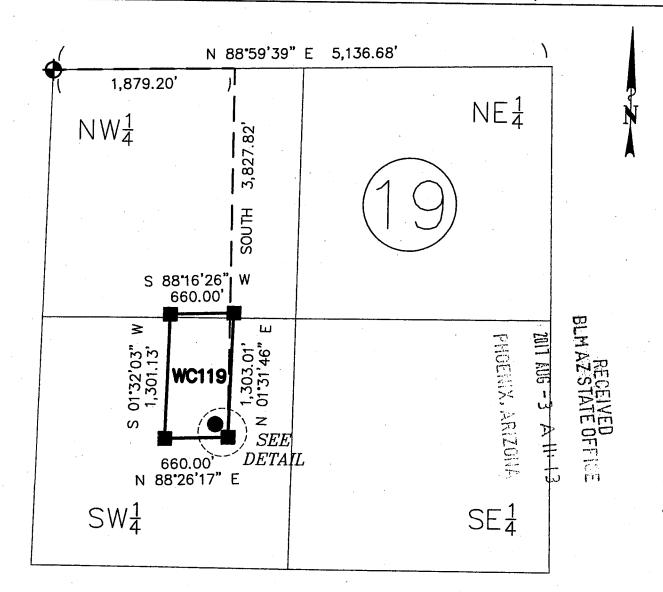
Located and posted on the ground this  $30^{+0}$ 

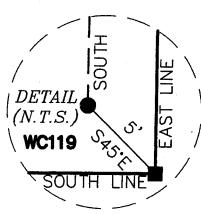
Locator

Phoenix Cement Company (Owner)

Martin T. Etcheverry, RLS (Agent)

PLACER MINING CLAIM MAMMOTH MINING DISTRICT, PINAL COUNTY, ARIZONA LOCATED IN THE NW $^1_4$  & SW $^1_4$ , OF SECTION 19, TOWNSHIP 9 SOUTH, RANGE 18 EAST OF THE GILA AND SALT RIVER MERIDIAN, ARIZONA





LEGEND

- LOCATION MONUMENT 1.5"X1.5" POST WITH PLASTIC BOTTLE ATTACHED CONTAINING THE LOCATION NOTICE

1.5"X1.5" WOOD POST

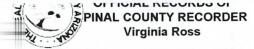
- 1939 GLO BRASS CAP NW CORNER SECTION 19

CLAIM ACREAGE = 19.70+/- ACRES

LOCATOR PHOENIX CEMENT COMPANY P.O. BOX 428 CLARKDALE, ARIZONA 86324

SCALE: 1" =1000'





DATE/TIME:

04/17/2019 1700

FEE:

\$9.00

PAGES:

2

FEE NUMBER: 2019-028791

#### **Notice of Mining Location – Placer Claim**

Notice is hereby given that the WHITE CLIFFS 120 placer mining claim has been located by Phoenix Cement Company, a Division of the Salt River Pima Maricopa Indian Community, a Federallyrecognized Indian Tribe, doing business as Salt River Materials Group, whose current mailing address is: P.O. Box 428, Clarkdale, AZ 86324.

The claim is located in the Mammoth Mining District, Pinal County, Arizona, and lies within the southwest quarter of Section 19, Township 9 South, Range 18 East of the Gila and Salt River Meridian. The course of the claim is South to North.

The claim is marked by five substantial posts; one post at the location monument and one post at each corner. All monuments are appropriately labeled 1 ½" x 1 ½" wood posts extending 4 feet above the ground. The location monument is set inside the southwest corner of the claim, approximately 3.5 feet east of the West line and 3.5 feet north of the South line of the claim.

The claim is 1,320 feet in the South-North direction and 660 feet in the West-East direction being the E1/2 of the NE1/4 of the SW1/4 of said section 19, having an area of 20.00 acres more or less.

This amended location is made for the purpose of correcting any defects which may exist in the original location or record thereof, hereby waiving no rights acquired under and by virtue of said original location. The original location notice is recorded in the Official Records of Pinal County Arizona, and filed with the Bureau of Land Management Arizona State Office as follows:

Claim Name White Cliffs 120 Date 5/30/2017 Pinal County Fee #

2017-057841

BLM AMC # AMC 445276

The undersigned agent claims the ground as described above and set forth on the attached map of White Cliffs 120 in Section 19, Township 9 South, Range 18 East of the Gila and Salt River Meridian.

Located and posted on the ground this 215+

Locator

Phoenix Cement Company (Owner)

Martin T. Etcheverry, RLS (Agent)

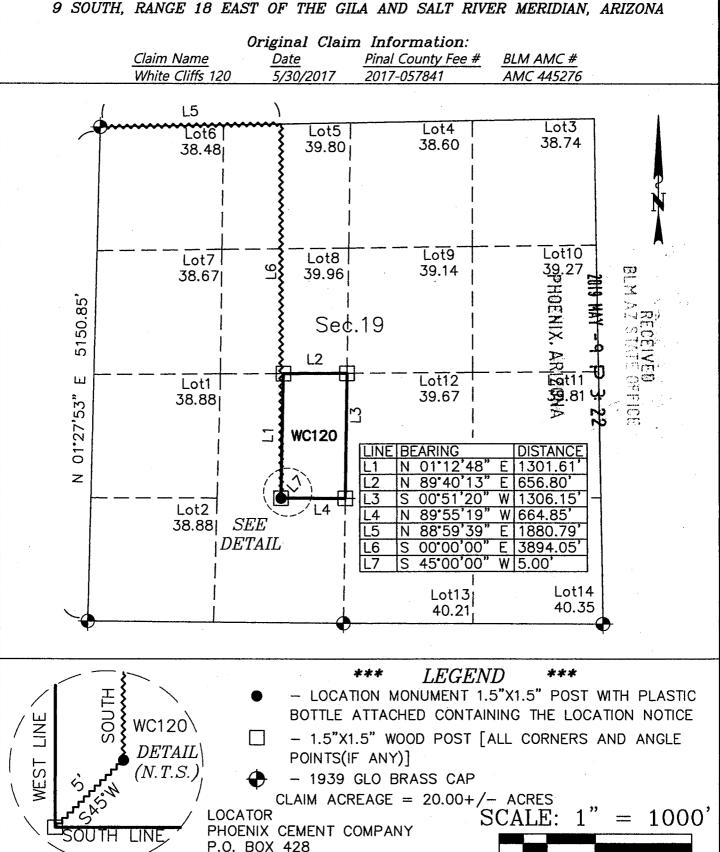
PHOENIX, ARIZONA

25 E G P- YAM 8105

## WHITE CLIFFS 12 AMENDED PLACER MINING CLAIM

MAMMOTH MINING DISTRICT, PINAL COUNTY, ARIZONA

LOCATED IN THE EAST 1/2 OF THE NE 1/4 OF THE SW1/4 OF SECTION 19, TOWNSHIP 9 SOUTH, RANGE 18 EAST OF THE GILA AND SALT RIVER MERIDIAN, ARIZONA



CLARKDALE, ARIZONA 86324

500

1000

# Notice of Mining Location - Placer Claim

Notice is hereby given that the **WHITE CLIFFS 120** placer mining claim has been located by Phoenix Cement Company, a Division of the Salt River Pima Maricopa Indian Community, a Federally-recognized Indian Tribe, doing business as Salt River Materials Group, whose current mailing address is: P.O. Box 428, Clarkdale, AZ 86324.

The claim is located in the Mammoth Mining District, Pinal County, Arizona, and lies within the northwest quarter, northeast quarter, southwest quarter, and southeast quarter of Section 19, Township 9 South, Range 18 East of the Gila and Salt River Meridian. The course of the claim is North to South.

The claim is marked by five substantial posts; one post at the location monument and one post at each corner. All monuments are appropriately labeled 1 ½" x 1 ½" wood posts extending 4 feet above the ground. The location monument is set inside the southwest corner of the claim, approximately 3.5 feet east of the West line and 3.5 feet north of the South line of the claim.

The claim is 1,320 feet or less in the North South direction and 660 feet or less in the East West direction and more particularly described as follows:

Commencing at a 1939 GLO brass cap at the northwest corner of said section 19, thence N88°59'39"E a distance of 1,886.27 feet along the north line of section 19 thence S00°00'00"E a distance of 3,827.95 feet to a post, the location monument, thence S45°00'00"W a distance of 5.00 feet to a post at the southwest corner of the claim and THE POINT OF BEGINNING; thence N88°26'17"E a distance of 660.00 feet to a post; thence N01°31'29"E a distance of 1,304.90 feet to a post; thence S88°16'26"W a distance of 660.00 feet to a post; thence S01°31'46"W a distance of 1,303.01 feet to THE POINT OF BEGINNING. Said claim has an area of 19.73 Acres+/-more or less.

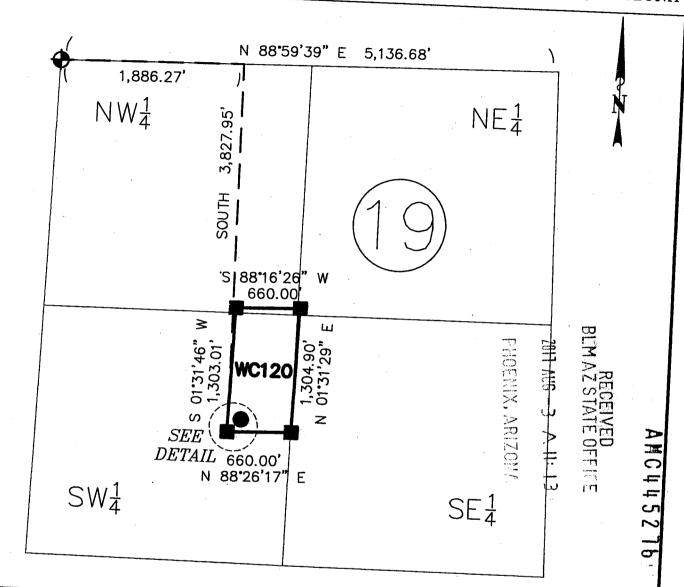
The undersigned agent claims the ground as described above and set forth on the attached map of White Cliffs 120 in Section 19, Township 9 South, Range 18 East of the Gila and Salt River Meridian.

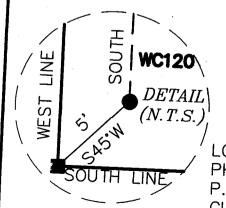
PLACER MINING CLAIM

MAMMOTH MINING DISTRICT, PINAL COUNTY, ARIZONA

LOCATED IN THE  $NW_4^1$ ,  $NE_4^1$ ,  $SW_4^1$ , &  $SE_4^1$ , OF SECTION 19, TOWNSHIP 9

SOUTH, RANGE 18 EAST OF THE GILA AND SALT RIVER MERIDIAN, ARIZONA





- \*\*\* LEGEND \*\*\*
- LOCATION MONUMENT 1.5"X1.5" POST WITH PLASTIC BOTTLE ATTACHED CONTAINING THE LOCATION NOTICE
- - 1.5"X1.5" WOOD POST
- → 1939 GLO BRASS CAP NW CORNER SECTION 19

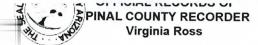
CLAIM ACREAGE = 19.73+/- ACRES

LOCATOR
PHOENIX CEMENT COMPANY
P.O. BOX 428
CLARKDALE, ARIZONA 86324

SCALE: 1" = 1000'

0 500 1000 2000





DATE/TIME:

04/17/2019 1700

FEE:

\$9.00

EE:

2

PAGES: FEE NUMBER:

2019-028792

#### Amended Notice of Mining Location - Placer Claim

Notice is hereby given that the **WHITE CLIFFS 121** placer mining claim has been located by Phoenix Cement Company, a Division of the Salt River Pima Maricopa Indian Community, a Federally-recognized Indian Tribe, doing business as Salt River Materials Group, whose current mailing address is: P.O. Box 428, Clarkdale, AZ 86324.

The claim is located in the Mammoth Mining District, Pinal County, Arizona, and lies within a portion of Lot 12 of Section 19, Township 9 South, Range 18 East of the Gila and Salt River Meridian. The course of the claim is South to North.

The claim is marked by five substantial posts; one post at the location monument and one post at each corner. All monuments are appropriately labeled 1 ½" x 1 ½" wood posts extending 4 feet above the ground. The location monument is set inside the southeast corner of the claim, approximately 3.5 feet west of the East line and 3.5 feet north of the South line of the claim.

The claim is described as follows:

Commencing at a 1939 GLO brass cap at the northwest corner of said section 19; thence N88°59'39"E a distance of 3,203.56 feet along the north line of section 19; thence S00°00'00"W a distance of 3,917.24 feet to a post, the location monument; thence S45°00'00"E a distance of 5.00 feet to a post at the southeast corner of the claim and THE POINT OF BEGINNING; thence S89°55'09"W a distance of 664.79 feet to a post; thence N00°51'20"E a distance of 1,306.15 feet to a post; thence N89°40'13"E a distance of 654.78 feet to a post; thence S00°24'55"W a distance of 1,308.87 feet to THE POINT OF BEGINNING. Said claim has an area of 19.84 acres, half of the area according to the official plat(s) of the survey(s) of the said land(s), on file with the BLM.

This amended location is made for the purpose of correcting any defects which may exist in the original location or record thereof, hereby waiving no rights acquired under and by virtue of said original location. The original location notice is recorded in the Official Records of Pinal County Arizona, and filed with the Bureau of Land Management Arizona State Office as follows:

 Claim Name
 Date
 Pinal County Fee #
 BLM AMC #

 White Cliffs 121
 5/30/2017
 2017-057842
 AMC 445277

The undersigned agent claims the ground as described above and set forth on the attached map of White Cliffs 121 in Section 19, Township 9 South, Range 18 East of the Gila and Salt River Meridian.

Located and posted on the ground this 215+ day of March, 2019.

Locator

Phoenix Cement Company (Owner)

Martin T. Etcheverry, RLS (Agent)

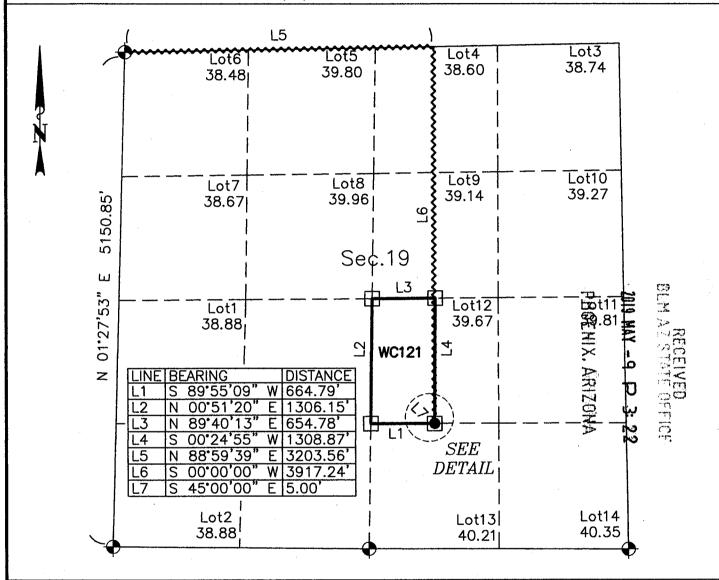
JOENIX, ARIZONA

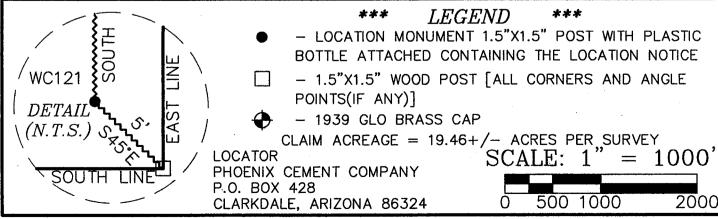
MAMMOTH MINING DISTRICT, PINAL COUNTY, ARIZONA LOCATED IN A PORTION OF LOT 12, SECTION 19, TOWNSHIP 9 SOUTH, RANGE 18 EAST OF THE GILA AND SALT RIVER MERIDIAN, ARIZONA

Original Claim Information:

Claim Name White Cliffs 121 <u>Date</u> 5/30/2017 Pinal County Fee # 2017-057842

BLM AMC # AMC 445277





# Notice of Mining Location - Placer Claim

Notice is hereby given that the **WHITE CLIFFS 121** placer mining claim has been located by Phoenix Cement Company, a Division of the Salt River Pima Maricopa Indian Community, a Federally-recognized Indian Tribe, doing business as Salt River Materials Group, whose current mailing address is: P.O. Box 428, Clarkdale, AZ 86324.

The claim is located in the Mammoth Mining District, Pinal County, Arizona, and lies within the northeast quarter and southeast quarter of Section 19, Township 9 South, Range 18 East of the Gila and Salt River Meridian. The course of the claim is North to South.

The claim is marked by five substantial posts; one post at the location monument and one post at each corner. All monuments are appropriately labeled  $1\,\%$ " x  $1\,\%$ " wood posts extending 4 feet above the ground. The location monument is set inside the southeast corner of the claim, approximately 3.5 feet west of the East line and 3.5 feet north of the South line of the claim.

The claim is 1,320 feet or less in the North South direction and 660 feet or less in the East West direction and more particularly described as follows:

Commencing at a 1939 GLO brass cap at the northwest corner of said section 19, thence N88°59'39"E a distance of 3,198.91 feet along the north line of section 24 thence S00°00'00"E a distance of 3,815.01 feet to a post, the location monument, thence S45°00'00"E a distance of 5.00 feet to a post at the southeast corner of the claim and THE POINT OF BEGINNING; thence N01°31'13"E a distance of 1,306.79 feet to a post; thence S88°16'26"W a distance of 660.00 feet to a post; thence S01°31'29"W a distance of 1,304.90 feet to a post; thence N88°26'17"E a distance of 660.00 feet to THE POINT OF BEGINNING. Said claim has an area of 19.76 Acres+/-more or less.

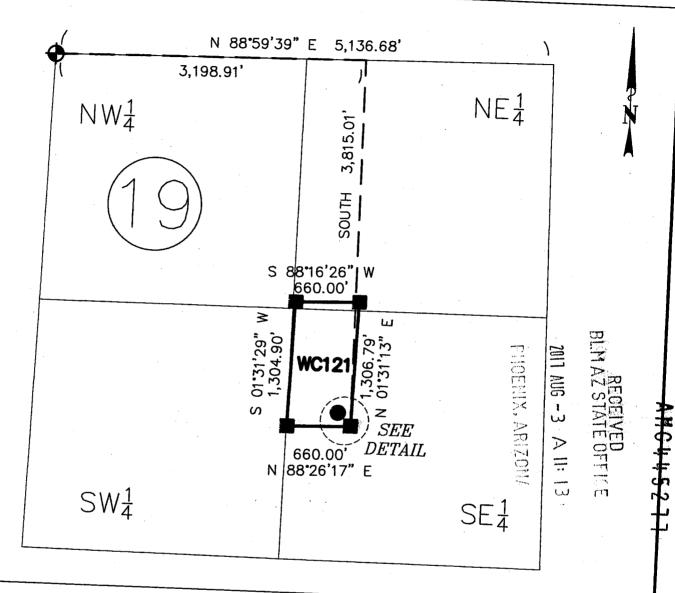
The undersigned agent claims the ground as described above and set forth on the attached map of White Cliffs 121 in Section 19, Township 9 South, Range 18 East of the Gila and Salt River Meridian.

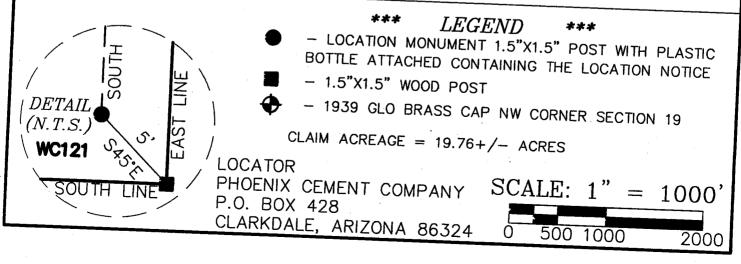
PLACER MINING CLAIM

MAMMOTH MINING DISTRICT, PINAL COUNTY, ARIZONA

LOCATED IN THE NE4 & SE4, OF SECTION 19, TOWNSHIP 9 SOUTH, RANGE

18 EAST OF THE GILA AND SALT RIVER MERIDIAN, ARIZONA





# Notice of Mining Location - Placer Claim

Notice is hereby given that the **WHITE CLIFFS 122** placer mining claim has been located by Phoenix Cement Company, a Division of the Salt River Pima Maricopa Indian Community, a Federally-recognized Indian Tribe, doing business as Salt River Materials Group, whose current mailing address is: P.O. Box 428, Clarkdale, AZ 86324.

The claim is located in the Mammoth Mining District, Pinal County, Arizona, and lies within the northeast quarter and southeast quarter of Section 19, Township 9 South, Range 18 East of the Gila and Salt River Meridian. The course of the claim is North to South.

The claim is marked by five substantial posts; one post at the location monument and one post at each corner. All monuments are appropriately labeled  $1\,\%$ " x  $1\,\%$ " wood posts extending 4 feet above the ground. The location monument is set inside the southwest corner of the claim, approximately 3.5 feet east of the West line and 3.5 feet north of the South line of the claim.

The claim is 1,320 feet or less in the North South direction and 660 feet or less in the East West direction and more particularly described as follows:

Commencing at a 1939 GLO brass cap at the northwest corner of said section 19, thence N88°59'39"E a distance of 3,205.98 feet along the north line of section 19 thence S00°00'00"E a distance of 3,815.13 feet to a post, the location monument, thence S45°00'00"W a distance of 5.00 feet to a post at the southwest corner of the claim and THE POINT OF BEGINNING; thence N88°26'17"E a distance of 660.00 feet to a post; thence N01°30'56"E a distance of 1,308.68 feet to a post; thence S88°16'26"W a distance of 660.00 feet to a post; thence S01°31'13"W a distance of 1,306.79 feet to THE POINT OF BEGINNING. Said claim has an area of 19.78 Acres+/-more or less.

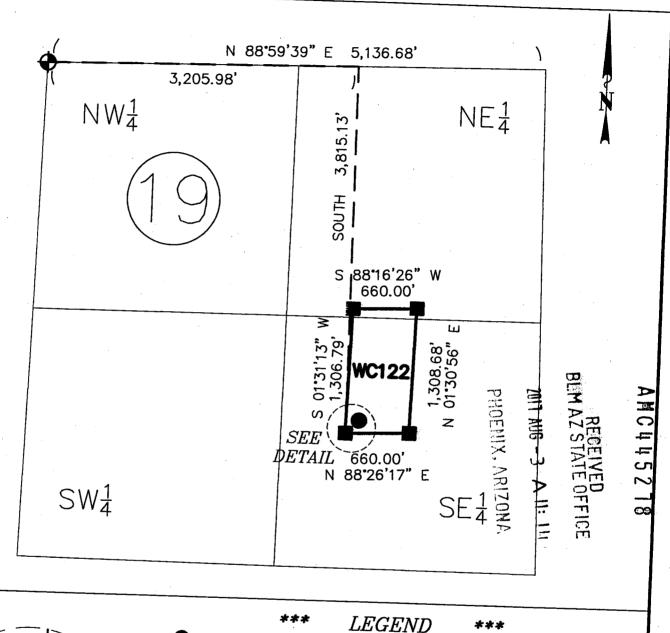
The undersigned agent claims the ground as described above and set forth on the attached map of White Cliffs 122 in Section 19, Township 9 South, Range 18 East of the Gila and Salt River Meridian.

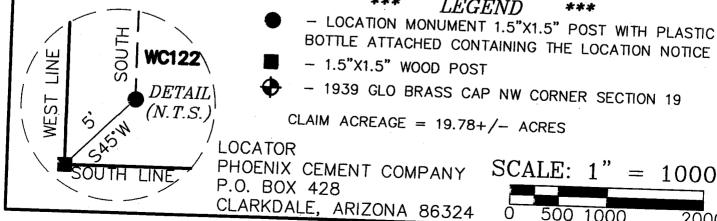
Located and posted on the ground this \_\_\_\_\_ day of May, 2017

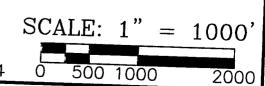
Locator
Phoenix Cement Company (Owner)

Martin T. Etcheverry, RLS (Agent)

PLACER MINING CLAIM MAMMOTH MINING DISTRICT, PINAL COUNTY, ARIZONA LOCATED IN THE NE4 & SE4, OF SECTION 19, TOWNSHIP 9 SOUTH, RANGE 18 EAST OF THE GILA AND SALT RIVER MERIDIAN, ARIZONA







## Notice of Mining Location - Placer Claim

Notice is hereby given that the **WHITE CLIFFS 123** placer mining claim has been located by Phoenix Cement Company, a Division of the Salt River Pima Maricopa Indian Community, a Federally-recognized Indian Tribe, doing business as Salt River Materials Group, whose current mailing address is: P.O. Box 428, Clarkdale, AZ 86324.

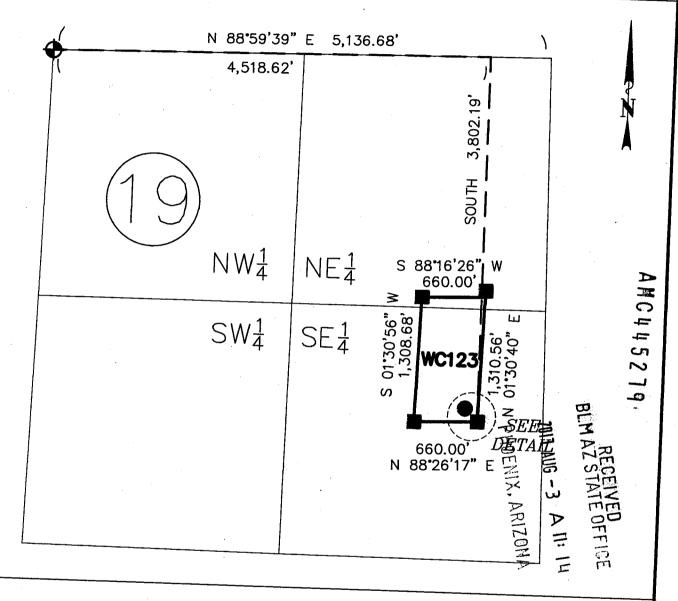
The claim is located in the Mammoth Mining District, Pinal County, Arizona, and lies within the northeast quarter and southeast quarter of Section 19, Township 9 South, Range 18 East of the Gila and Salt River Meridian. The course of the claim is North to South.

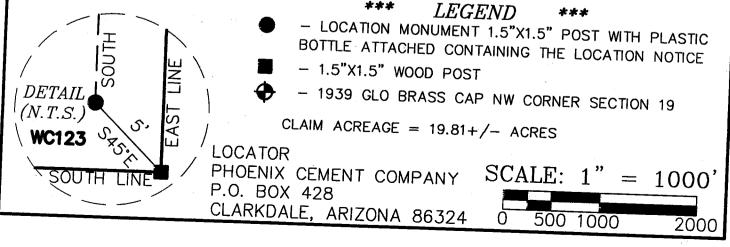
The claim is marked by five substantial posts; one post at the location monument and one post at each corner. All monuments are appropriately labeled  $1 \frac{1}{2}$ " x  $1 \frac{1}{2}$ " wood posts extending 4 feet above the ground. The location monument is set inside the southeast corner of the claim, approximately 3.5 feet west of the East line and 3.5 feet north of the South line of the claim.

The claim is 1,320 feet or less in the North South direction and 660 feet or less in the East West direction and more particularly described as follows:

Commencing at a 1939 GLO brass cap at the northwest corner of said section 19, thence N88°59'39"E a distance of 4,518.62 feet along the north line of section 24 thence S00°00'00"E a distance of 3,802.19 feet to a post, the location monument, thence S45°00'00"E a distance of 5.00 feet to a post at the southeast corner of the claim and THE POINT OF BEGINNING; thence N01°30'40"E a distance of 1,310.56 feet to a post; thence S88°16'26"W a distance of 660.00 feet to a post; thence S01°30'56"W a distance of 1,308.68 feet to a post; thence N88°26'17"E a distance of 660.00 feet to THE POINT OF BEGINNING. Said claim has an area of 19.81 Acres+/-more or less.

PLACER MINING CLAIM
MAMMOTH MINING DISTRICT, PINAL COUNTY, ARIZONA
LOCATED IN THE NE4 & SE4, OF SECTION 19, TOWNSHIP 9 SOUTH, RANGE
18 EAST OF THE GILA AND SALT RIVER MERIDIAN, ARIZONA





# Notice of Mining Location - Placer Claim

Notice is hereby given that the **WHITE CLIFFS 124** placer mining claim has been located by Phoenix Cement Company, a Division of the Salt River Pima Maricopa Indian Community, a Federally-recognized Indian Tribe, doing business as Salt River Materials Group, whose current mailing address is: P.O. Box 428, Clarkdale, AZ 86324.

The claim is located in the Mammoth Mining District, Pinal County, Arizona, and lies within the northeast quarter and southeast quarter of Section 19, and the southwest quarter of Section 20, Township 9 South, Range 18 East of the Gila and Salt River Meridian. The course of the claim is North to South.

The claim is marked by five substantial posts; one post at the location monument and one post at each corner. All monuments are appropriately labeled  $1\,\%$ " x  $1\,\%$ " wood posts extending 4 feet above the ground. The location monument is set inside the southwest corner of the claim, approximately 3.5 feet east of the West line and 3.5 feet north of the South line of the claim.

The claim is 1,320 feet or less in the North South direction and 660 feet or less in the East West direction and more particularly described as follows:

Commencing at a 1939 GLO brass cap at the southwest corner of said section 20, thence N00°54'05"W a distance of 1,456.34 feet along the west line of section 20 thence N90°00'00"W a distance of 670.88 feet to a post, the location monument, thence S45°00'00"W a distance of 5.00 feet to a post at the southwest corner of the claim and THE POINT OF BEGINNING; thence N88°26'17"E a distance of 660.00 feet to a post; thence N01°30'24"E a distance of 1,312.45 feet to a post; thence S88°16'26"W a distance of 660.00 feet to a post; thence S01°30'40"W a distance of 1,310.56 feet to THE POINT OF BEGINNING. Said claim has an area of 19.84 Acres+/-more or less.

The undersigned agent claims the ground as described above and set forth on the attached map of White Cliffs 124 in Section 19 and Section 20, Township 9 South, Range 18 East of the Gila and Salt River Meridian.

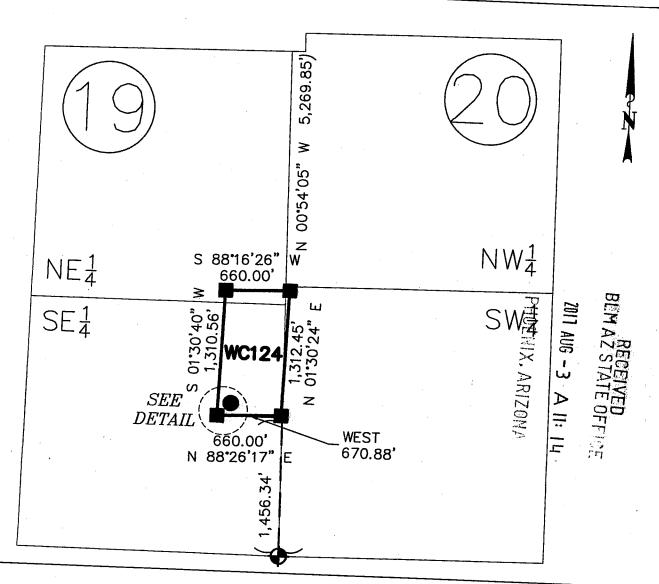
PLACER MINING CLAIM

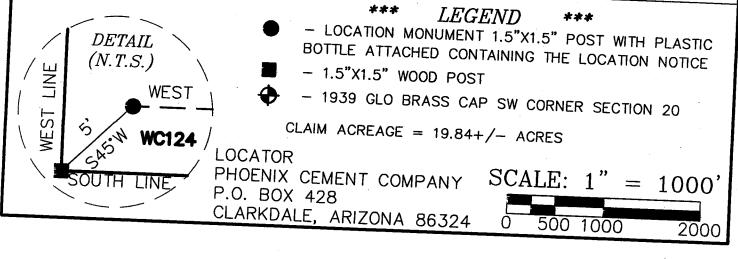
MAMMOTH MINING DISTRICT, PINAL COUNTY, ARIZONA

LOCATED IN THE NE<sup>1</sup><sub>4</sub> & SE<sup>1</sup><sub>4</sub>, OF SECTION 19, AND THE SW<sup>1</sup><sub>4</sub> OF SECTION

20, TOWNSHIP 9 SOUTH, RANGE 18 EAST OF THE GILA AND SALT RIVER

MERIDIAN, ARIZONA





## Notice of Mining Location - Placer Claim

Notice is hereby given that the **WHITE CLIFFS 125** placer mining claim has been located by Phoenix Cement Company, a Division of the Salt River Pima Maricopa Indian Community, a Federally-recognized Indian Tribe, doing business as Salt River Materials Group, whose current mailing address is: P.O. Box 428, Clarkdale, AZ 86324.

The claim is located in the Mammoth Mining District, Pinal County, Arizona, and lies within the southeast quarter of Section 19 and the southwest quarter of Section 20, Township 9 South, Range 18 East of the Gila and Salt River Meridian. The course of the claim is North to South.

The claim is marked by five substantial posts; one post at the location monument and one post at each corner. All monuments are appropriately labeled 1 %" x 1 %" wood posts extending 4 feet above the ground. The location monument is set inside the southeast corner of the claim, approximately 3.5 feet west of the East line and 3.5 feet north of the South line of the claim.

The claim is 1,320 feet or less in the North South direction and 660 feet or less in the East West direction and more particularly described as follows:

Commencing at a 1939 GLO brass cap at the southwest corner of said section 20, thence N00°54'05"W a distance of 1,492.32 feet along the west line of section 20 thence N90°00'00"E a distance of 642.13 feet to a post, the location monument, thence S45°00'00"E a distance of 5.00 feet to a post at the southeast corner of the claim and THE POINT OF BEGINNING; thence N01°30'07"E a distance of 1,314.34 feet to a post; thence S88°16'26"W a distance of 660.00 feet to a post; thence S01°30'24"W a distance of 1,312.45 feet to a post; thence N88°26'17"E a distance of 660.00 feet to THE POINT OF BEGINNING. Said claim has an area of 19.87 Acres+/-more or less.

The undersigned agent claims the ground as described above and set forth on the attached map of White Cliffs 125 in Section 19 and Section 20, Township 9 South, Range 18 East of the Gila and Salt River Meridian.

Located and posted on the ground this day of June, 2017	PHOENIX.	2017 AUG -	BLM AZ ST
Phoenix Cement Company (Owner)  Martin T. Etcheverry, RLS (Agent)	ARIZOMA	3 A II: 14	ATE OFFICE

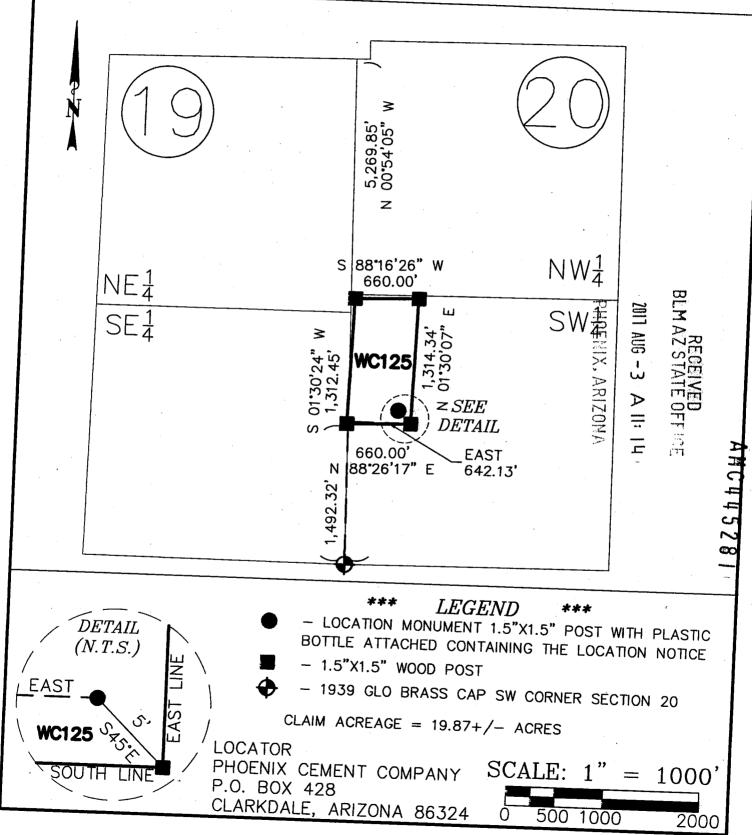
PLACER MINING CLAIM

MAMMOTH MINING DISTRICT, PINAL COUNTY, ARIZONA

LOCATED IN THE SE<sup>1</sup><sub>4</sub>, OF SECTION 19 AND THE SW<sup>1</sup><sub>4</sub>, OF SECTION 20,

TOWNSHIP 9 SOUTH, RANGE 18 EAST OF THE GILA AND SALT RIVER

MERIDIAN, ARIZONA



## Notice of Mining Location - Placer Claim

Notice is hereby given that the **WHITE CLIFFS 126** placer mining claim has been located by Phoenix Cement Company, a Division of the Salt River Pima Maricopa Indian Community, a Federally-recognized Indian Tribe, doing business as Salt River Materials Group, whose current mailing address is: P.O. Box 428, Clarkdale, AZ 86324.

The claim is located in the Mammoth Mining District, Pinal County, Arizona, and lies within the southwest quarter of Section 20, Township 9 South, Range 18 East of the Gila and Salt River Meridian. The course of the claim is North to South.

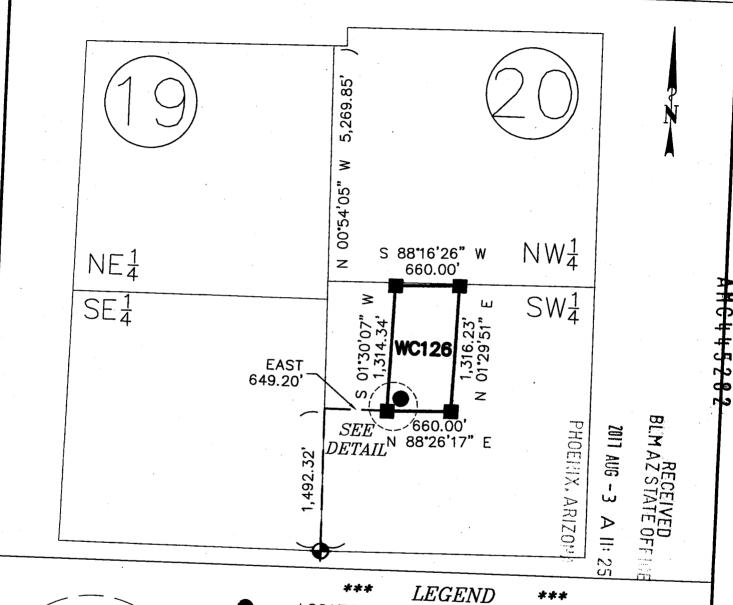
The claim is marked by five substantial posts; one post at the location monument and one post at each corner. All monuments are appropriately labeled  $1 \frac{1}{2}$ " x  $1 \frac{1}{2}$ " wood posts extending 4 feet above the ground. The location monument is set inside the southwest corner of the claim, approximately 3.5 feet east of the West line and 3.5 feet north of the South line of the claim.

The claim is 1,320 feet or less in the North South direction and 660 feet or less in the East West direction and more particularly described as follows:

Commencing at a 1939 GLO brass cap at the southwest corner of said section 20, thence N00°54'05"W a distance of 1,492.32 feet along the west line of section 20 thence N90°00'00"E a distance of 649.20 feet to a post, the location monument, thence S45°00'00"W a distance of 5.00 feet to a post at the southwest corner of the claim and THE POINT OF BEGINNING; thence N88°26'17"E a distance of 660.00 feet to a post; thence N01°29'51"E a distance of 1,316.23 feet to a post; thence S88°16'26"W a distance of 660.00 feet to a post; thence S01°30'07"W a distance of 1,314.34 feet to THE POINT OF BEGINNING. Said claim has an area of 19.90 Acres+/-more or less.

The undersigned agent claims the ground map of White Cliffs 126 in Section 20, Tow River Meridian.	as described above and set forth on the nship 9 South, Range 18 East of the Gila	attach and Sa	ed alt
	PHO	2017	BL.M.
Located and posted on the ground this $2$	day of June, 2017	AUG - 3	AZ STA
Locator Phoenix Cement Company (Owner)	Martin T. Etcheverry, RLS (Agent)	A N 25	VED TE OFFICE

PLACER MINING CLAIM MAMMOTH MINING DISTRICT, PINAL COUNTY, ARIZONA LOCATED IN THE SW4, OF SECTION 20, TOWNSHIP 9 SOUTH, RANGE 18 EAST OF THE GILA AND SALT RIVER MERIDIAN, ARIZONA





- LOCATION MONUMENT 1.5"X1.5" POST WITH PLASTIC

BOTTLE ATTACHED CONTAINING THE LOCATION NOTICE

- 1.5"X1.5" WOOD POST

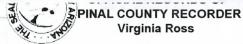
- 1939 GLO BRASS CAP SW CORNER SECTION 20

CLAIM ACREAGE = 19.90+/- ACRES

LOCATOR PHOENIX CEMENT COMPANY P.O. BOX 428 CLARKDALE, ARIZONA 86324

SCALE: 1" 1000'

500 1000 <u>20</u>00



DATE/TIME:

04/17/2019 1700

FEE:

\$9.00

PAGES:

2

FEE NUMBER:

2019-028793

#### Notice of Mining Location – Placer Claim

Notice is hereby given that the WHITE CLIFFS 127 placer mining claim has been located by Phoenix Cement Company, a Division of the Salt River Pima Maricopa Indian Community, a Federallyrecognized Indian Tribe, doing business as Salt River Materials Group, whose current mailing address is: P.O. Box 428, Clarkdale, AZ 86324.

The claim is located in the Mammoth Mining District, Pinal County, Arizona, and lies within the southwest quarter of Section 20, Township 9 South, Range 18 East of the Gila and Salt River Meridian. The course of the claim is South to North.

The claim is marked by five substantial posts; one post at the location monument and one post at each corner. All monuments are appropriately labeled 1 ½" x 1 ½" wood posts extending 4 feet above the ground. The location monument is set inside the southeast corner of the claim, approximately 3.5 feet west of the East line and 3.5 feet north of the South line of the claim.

The claim is 1,320 feet in the South-North direction and 660 feet in the West-East direction being the W1/2 of the NE1/4 of the SW1/4 of said section 20, having an area of 20.00 acres more or less.

This amended location is made for the purpose of correcting any defects which may exist in the original location or record thereof, hereby waiving no rights acquired under and by virtue of said original location. The original location notice is recorded in the Official Records of Pinal County Arizona, and filed with the Bureau of Land Management Arizona State Office as follows:

Claim Name White Cliffs 127

Date 6/2/2017

Pinal County Fee # 2017-057848

BLM AMC# AMC 445283

The undersigned agent claims the ground as described above and set forth on the attached map of White Cliffs 127 in Section 20, Township 9 South, Range 18 East of the Gila and Salt River Meridian.

Located and posted on the ground this 2 15<sup>†</sup> day of March, 2019.

Locator

Phoenix Cement Company (Owner)

Martin T. Etcheverry, RLS (Agent)

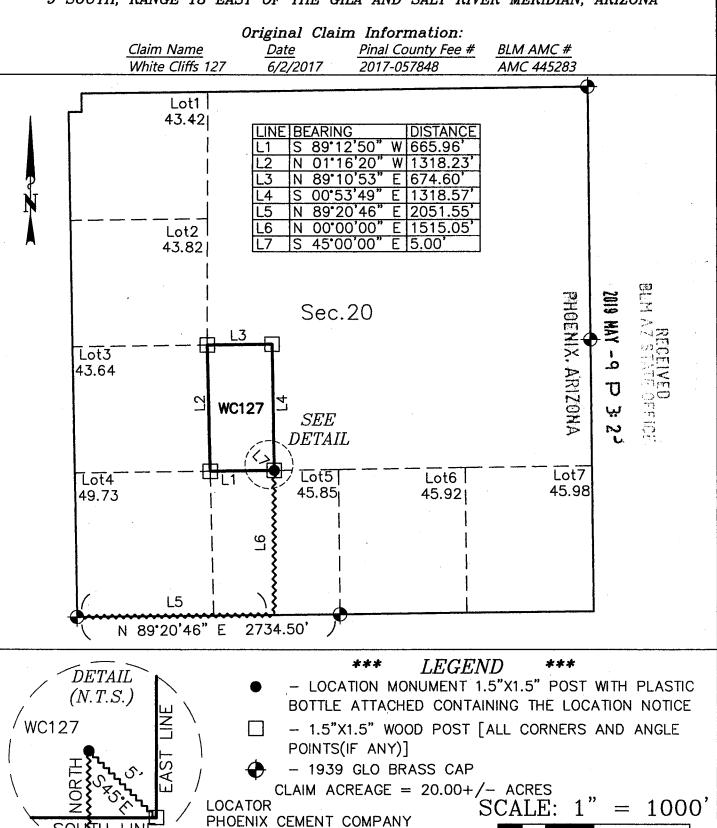
PHOENIX, ARIZONA

22 :E C P - YAM 81UY

BLM AZ STATE OFFICE RECEIVED

AMENDED PLACER MINING CLAIM
MAMMOTH MINING DISTRICT, PINAL COUNTY, ARIZONA

LOCATED IN THE W1/2 OF THE NE1/4 OF THE SW1/4 OF SECTION 20, TOWNSHIP 9 SOUTH, RANGE 18 EAST OF THE GILA AND SALT RIVER MERIDIAN, ARIZONA



P.O. BOX 428

CLARKDALE, ARIZONA 86324

500

1000

# Notice of Mining Location - Placer Claim

Notice is hereby given that the **WHITE CLIFFS 127** placer mining claim has been located by Phoenix Cement Company, a Division of the Salt River Pima Maricopa Indian Community, a Federally-recognized Indian Tribe, doing business as Salt River Materials Group, whose current mailing address is: P.O. Box 428, Clarkdale, AZ 86324.

The claim is located in the Mammoth Mining District, Pinal County, Arizona, and lies within the southwest quarter of Section 20, Township 9 South, Range 18 East of the Gila and Salt River Meridian. The course of the claim is North to South.

The claim is marked by five substantial posts; one post at the location monument and one post at each corner. All monuments are appropriately labeled  $1\,\%$ " x  $1\,\%$ " wood posts extending 4 feet above the ground. The location monument is set inside the southeast corner of the claim, approximately 3.5 feet west of the East line and 3.5 feet north of the South line of the claim.

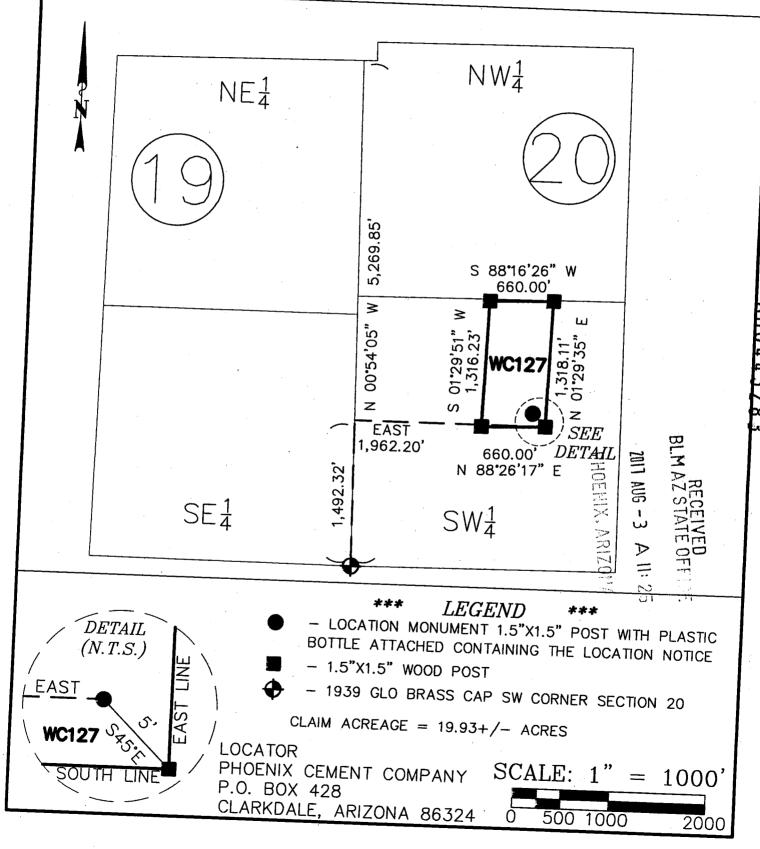
The claim is 1,320 feet or less in the North South direction and 660 feet or less in the East West direction and more particularly described as follows:

Commencing at a 1939 GLO brass cap at the southwest corner of said section 20, thence N00°54'05"W a distance of 1,528.31 feet along the west line of section 20 thence N90°00'00"E a distance of 1,962.20 feet to a post, the location monument, thence S45°00'00"E a distance of 5.00 feet to a post at the southeast corner of the claim and THE POINT OF BEGINNING; thence N01°29'35"E a distance of 1,318.11 feet to a post; thence S88°16'26"W a distance of 660.00 feet to a post; thence S01°29'51"W a distance of 1,316.23 feet to a post; thence N88°26'17"E a distance of 660.00 feet to THE POINT OF BEGINNING. Said claim has an area of 19.93 Acres+/-more or less.

The undersigned agent claims the ground as described above and set forth on the attached map of White Cliffs 127 in Section 20, Township 9 South, Range 18 East of the Gila and Salt River Meridian.

Located and posted on the ground this day of June, 2017	PHOEIN	2011 AUG	BLMAZ
Phoenix Cement Company (Owner)  Martin T. Etcheverry, RLS (Agent)	X. ANZON	-3 A II:	STATE OFF
		$\sim$	5 3

PLACER MINING CLAIM MAMMOTH MINING DISTRICT, PINAL COUNTY, ARIZONA LOCATED IN THE SW1, OF SECTION 20, TOWNSHIP 9 SOUTH, RANGE 18 EAST OF THE GILA AND SALT RIVER MERIDIAN, ARIZONA





DATE/TIME:

04/17/2019 1700

FEE:

\$9.00

PAGES:

2

FEE NUMBER:

2019-028794

#### Notice of Mining Location - Placer Claim

Notice is hereby given that the WHITE CLIFFS 128 placer mining claim has been located by Phoenix Cement Company, a Division of the Salt River Pima Maricopa Indian Community, a Federallyrecognized Indian Tribe, doing business as Salt River Materials Group, whose current mailing address is: P.O. Box 428, Clarkdale, AZ 86324.

The claim is located in the Mammoth Mining District, Pinal County, Arizona, and lies within the southwest quarter of Section 20, Township 9 South, Range 18 East of the Gila and Salt River Meridian. The course of the claim is South to North.

The claim is marked by five substantial posts; one post at the location monument and one post at each corner. All monuments are appropriately labeled 1 ½" x 1 ½" wood posts extending 4 feet above the ground. The location monument is set inside the southwest corner of the claim, approximately 3.5 feet east of the West line and 3.5 feet north of the South line of the claim.

The claim is 1,320 feet in the South-North direction and 660 feet in the West-East direction being the E1/2 of the NE1/4 of the SW 1/4 of said section 20, having an area of 20.00 acres more or less.

This amended location is made for the purpose of correcting any defects which may exist in the original location or record thereof, hereby waiving no rights acquired under and by virtue of said original location. The original location notice is recorded in the Official Records of Pinal County Arizona, and filed with the Bureau of Land Management Arizona State Office as follows:

Claim Name White Cliffs 128 Date 6/2/2017 Pinal County Fee # 2017-057849

BLM AMC# AMC 445284

The undersigned agent claims the ground as described above and set forth on the attached map of White Cliffs 128 in Section 20, Township 9 South, Range 18 East of the Gila and Salt River Meridian.

Located and posted on the ground this  $215^{+}$  day of March, 2019.

Locator

Phoenix Cement Company (Owner)

Martin T. Etcheverry, RLS (Agent)

PHOENIX, ARIZONA

2019 MAY -9 P 3: 23

MAMMOTH MINING DISTRICT, PINAL COUNTY, ARIZONA
LOCATED IN THE E1/2 OF THE NE1/4 OF THE SW1/4 OF SECTION 20, TOWNSHIP
9 SOUTH, RANGE 18 EAST OF THE GILA AND SALT RIVER MERIDIAN, ARIZONA

Original Claim Information: Claim Name Date Pinal County Fee # BLM AMC # White Cliffs 128 6/2/2017 2017-057849 AMC 445284 Lot1 43.42| LINE BEARING DISTANCE N 00°53'49" W 1318.57 N 89'10'53" E 674.60 00°31'18" E 1318.96 S 89'12'50" W 665.96' N 89°20'55" L5 E 2058.62 L6 N 00'00'00" W 1515.05 Lot2 S 45'00'00" W 5.00' 43.82 Sec. 20 Lot3 43.64 WC128 Lot7 Lot6 Lot4 Lot5 45.98 45.921 49.73 | 45.85 SEE DETAILL5 N 89'20'46" E 2734.50 \*\*\* \*\*\* LEGEND DETAIL - LOCATION MONUMENT 1.5"X1.5" POST WITH PLASTIC (N.T.S.) BOTTLE ATTACHED CONTAINING THE LOCATION NOTICE WC128 - 1.5"X1.5" WOOD POST [ALL CORNERS AND ANGLE POINTS(IF ANY)] - 1939 GLO BRASS CAP CLAIM ACREAGE = 20.00+/- ACRES = 1000LOCATOR SCALE:

PHOENIX CEMENT COMPANY

CLARKDALE, ARIZONA 86324

500

1000

2000

P.O. BOX 428

## Notice of Mining Location - Placer Claim

Notice is hereby given that the **WHITE CLIFFS 128** placer mining claim has been located by Phoenix Cement Company, a Division of the Salt River Pima Maricopa Indian Community, a Federally-recognized Indian Tribe, doing business as Salt River Materials Group, whose current mailing address is: P.O. Box 428, Clarkdale, AZ 86324.

The claim is located in the Mammoth Mining District, Pinal County, Arizona, and lies within the southwest quarter of Section 20, Township 9 South, Range 18 East of the Gila and Salt River Meridian. The course of the claim is North to South.

The claim is marked by five substantial posts; one post at the location monument and one post at each corner. All monuments are appropriately labeled  $1\,\%$ " x  $1\,\%$ " wood posts extending 4 feet above the ground. The location monument is set inside the southwest corner of the claim, approximately 3.5 feet east of the West line and 3.5 feet north of the South line of the claim.

The claim is 1,320 feet or less in the North South direction and 660 feet or less in the East West direction and more particularly described as follows:

Commencing at a 1939 GLO brass cap at the southwest corner of said section 20, thence N00°54'05"W a distance of 1,528.31 feet along the west line of section 20 thence N90°00'00"E a distance of 1,969.27 feet to a post, the location monument, thence S45°00'00"W a distance of 5.00 feet to a post at the southwest corner of the claim and THE POINT OF BEGINNING; thence N88°26'17"E a distance of 660.00 feet to a post; thence N01°29'19"E a distance of 1,320.00 feet to a post; thence S88°16'26"W a distance of 660.00 feet to a post; thence S01°29'35"W a distance of 1,318.11 feet to THE POINT OF BEGINNING. Said claim has an area of 19.96 Acres+/-more or less.

The undersigned agent claims the ground as described above and set forth on the attached map of White Cliffs 128 in Section 20, Township 9 South, Range 18 East of the Gila and Salt River Meridian.

Located and posted on the ground this 2nd day of June, 2017

Locator Phoenix Cement Company (Owner)

ARECHYPE

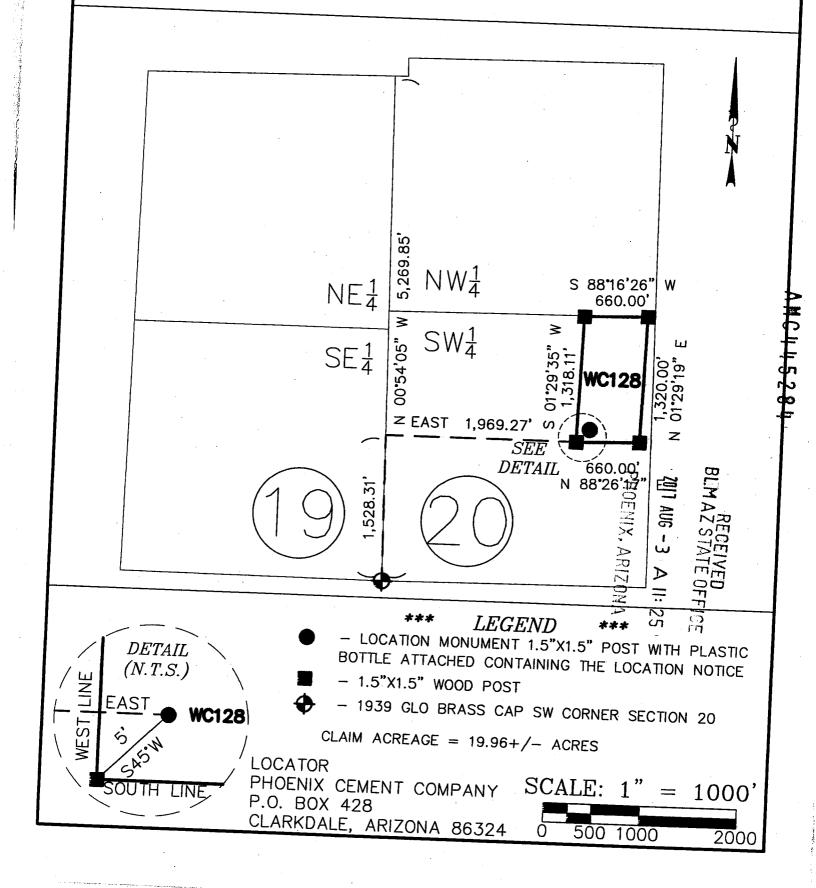
Martin T. Etcheverry, RLS (Agent)

PLACER MINING CLAIM

MAMMOTH MINING DISTRICT, PINAL COUNTY, ARIZONA

LOCATED IN THE SW4, OF SECTION 20, TOWNSHIP 9 SOUTH, RANGE 18

EAST OF THE GILA AND SALT RIVER MERIDIAN, ARIZONA



(1)

When recorded, Mail to: Robert Prouty Phoenix Cement Company P.O. Box 428 Clarkdale, AZ 86324



DATE/TIME:

04/17/2019 1700

FEE:

\$9.00

PAGES:

2

FEE NUMBER:

2019-028795

#### **Amended Notice of Mining Location – Placer Claim**

Notice is hereby given that the **WHITE CLIFFS 129** placer mining claim has been located by Phoenix Cement Company, a Division of the Salt River Pima Maricopa Indian Community, a Federally-recognized Indian Tribe, doing business as Salt River Materials Group, whose current mailing address is: P.O. Box 428, Clarkdale, AZ 86324.

The claim is located in the Mammoth Mining District, Pinal County, Arizona, and lies within a portion of Lot 2 of Section 19, Township 9 South, Range 18 East of the Gila and Salt River Meridian. The course of the claim is North to South.

The claim is marked by five substantial posts; one post at the location monument and one post at each corner. All monuments are appropriately labeled 1 ½" x 1 ½" wood posts extending 4 feet above the ground. The location monument is set inside the northeast corner of the claim, approximately 3.5 feet west of the East line and 3.5 feet south of the North line of the claim.

The claim is described as follows:

Commencing at a 1939 GLO brass cap at the northwest corner of said section 19; thence N88°59'39"E a distance of 554.40 feet along the north line of section 19; thence S00°00'00"E a distance of 3,876.04 feet to a post, the location monument; thence N45°00'00"E a distance of 5.00 feet to a post at the northeast corner of the claim and THE POINT OF BEGINNING; thence S01°31'09"W a distance of 1,292.36 feet to a post; thence N89°31'06"W a distance of 655.28 feet to a brass cap; thence N01°27'53"E a distance of 1,287.71 feet to a post; thence S89°55'19"E a distance of 656.60 feet to THE POINT OF BEGINNING. Said claim has an area of 19.44 acres, half of the area according to the official plat(s) of the survey(s) of the said land(s), on file with the BLM.

This amended location is made for the purpose of correcting any defects which may exist in the original location or record thereof, hereby waiving no rights acquired under and by virtue of said original location. The original location notice is recorded in the Official Records of Pinal County Arizona, and filed with the Bureau of Land Management Arizona State Office as follows:

Claim NameDatePinal County Fee #BLM AMC #White Cliffs 1295/30/20172017-057850AMC 445285

The undersigned agent claims the ground as described above and set forth on the attached map of White Cliffs 129 in Section 19. Township 9 South, Range 18 East of the Gila and Salt River Meridian.

Cliffs 129 in Section 19, Township 9 South, Range 18 East of the Gila and Salt River Meridian.

Located and posted on the ground this 2 5 day of March, 2019.

Locator

Phoenix Cement Company (Owner)

Martin T. Etcheverry, RLS (Agent)

NAY -9 P 3:

### ĦHITE CLIFFS 12年

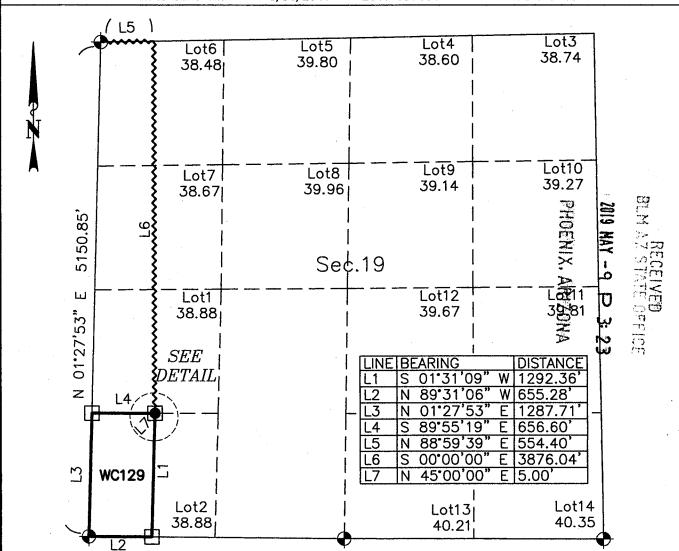
AMENDED PLACER MINING CLAIM

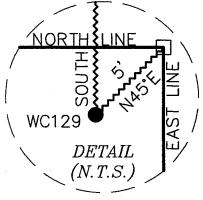
MAMMOTH MINING DISTRICT, PINAL COUNTY, ARIZONA
LOCATED IN A PORTION OF LOT 2, SECTION 19, TOWNSHIP 9 SOUTH, RANGE 18
EAST OF THE GILA AND SALT RIVER MERIDIAN, ARIZONA

Original Claim Information:

 Claim Name
 Date
 Pinal County Fee #
 BLM AMC #

 White Cliffs 129
 5/30/2017
 2017-057850
 AMC 445285





#### \*\*\* LEGEND \*\*\*

- LOCATION MONUMENT 1.5"X1.5" POST WITH PLASTIC BOTTLE ATTACHED CONTAINING THE LOCATION NOTICE
- 1.5"X1.5" WOOD POST [ALL CORNERS AND ANGLE POINTS(IF ANY)]
- 🕂 1939 GLO BRASS CAP

CLAIM ACREAGE = 19.42+/- ACRES PER SURVEY

LOCATOR
PHOENIX CEMENT COMPANY
P.O. BOX 428
CLARKDALE, ARIZONA 86324

(

500 1000

2000

1000'

# Notice of Mining Location - Placer Claim

Notice is hereby given that the **WHITE CLIFFS 129** placer mining claim has been located by Phoenix Cement Company, a Division of the Salt River Pima Maricopa Indian Community, a Federally-recognized Indian Tribe, doing business as Salt River Materials Group, whose current mailing address is: P.O. Box 428, Clarkdale, AZ 86324.

The claim is located in the Mammoth Mining District, Pinal County, Arizona, and lies within the southwest quarter of Section 19, Township 9 South, Range 18 East of the Gila and Salt River Meridian. The course of the claim is North to South.

The claim is marked by five substantial posts; one post at the location monument and one post at each corner. All monuments are appropriately labeled  $1\,\%$ " x  $1\,\%$ " wood posts extending 4 feet above the ground. The location monument is set inside the northeast corner of the claim, approximately 3.5 feet west of the East line and 3.5 feet south of the North line of the claim.

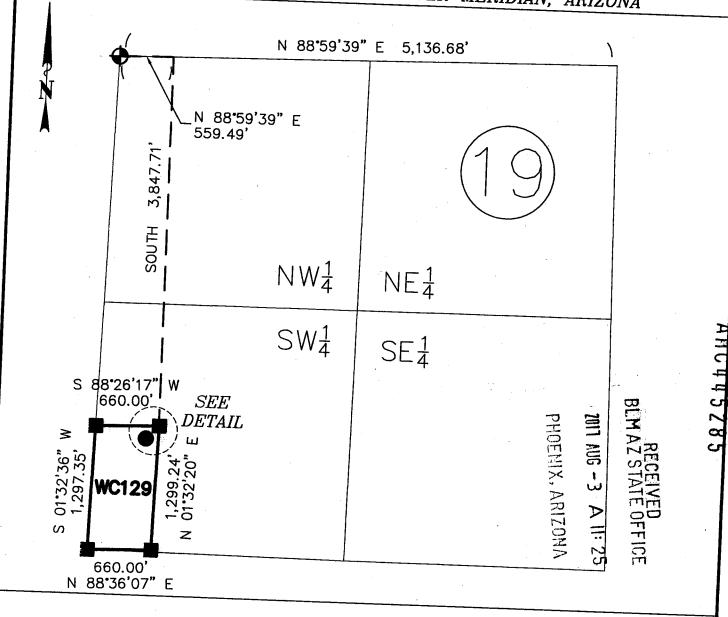
The claim is 1,320 feet or less in the North South direction and 660 feet or less in the East West direction and more particularly described as follows:

Commencing at a 1939 GLO brass cap at the northwest corner of said section 19, thence N88°59'39"E a distance of 559.49 feet along the north line of section 19 thence S00°00'00"E a distance of 3,847.71 feet to a post, the location monument, thence N45°00'00"E a distance of 5.00 feet to a post at the northeast corner of the claim and THE POINT OF BEGINNING; thence S88°26'17"W a distance of 660.00 feet to a post; thence S01°32'36"W a distance of 1,297.35 feet to a post; thence N88°36'07"E a distance of 660.00 feet to a post; thence N01°32'20"E a distance of 1,299.24 feet to THE POINT OF BEGINNING. Said claim has an area of 19.64 Acres+/-more or less.

The undersigned agent claims the ground as described above and set forth on the attached map of White Cliffs 129 in Section 19, Township 9 South, Range 18 East of the Gila and Salt River Meridian.

Located and posted on the ground this _	30 <sup>+b</sup> day of May, 2017	PHOENIX	2017 AUG -	BLMAZS
Locator Phoenix Cement Company (Owner)	Martin T. Etcheverry, RLS (Agent)	ARONA	-3 AII: 25	TATE OFFICE

PLACER MINING CLAIM MAMMOTH MINING DISTRICT, PINAL COUNTY, ARIZONA LOCATED IN THE SW1, OF SECTION 19, TOWNSHIP 9 SOUTH, RANGE 18 EAST OF THE GILA AND SALT RIVER MERIDIAN, ARIZONA





#### **LEGEND** \*\*\*

- LOCATION MONUMENT 1.5"X1.5" POST WITH PLASTIC BOTTLE ATTACHED CONTAINING THE LOCATION NOTICE
- 1.5"X1.5" WOOD POST
- 1939 GLO BRASS CAP NW CORNER SECTION 19

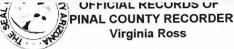
CLAIM ACREAGE = 19.64+/- ACRES

LOCATOR PHOENIX CEMENT COMPANY P.O. BOX 428 CLARKDALE, ARIZONA 86324

SCALE: 1" =1000' 500 1000

<u> 20</u>00





DATE/TIME:

04/17/2019 1700

FEE:

\$9.00

PAGES:

2

FEE NUMBER:

2019-028796

#### Amended Notice of Mining Location - Placer Claim

Notice is hereby given that the **WHITE CLIFFS 130** placer mining claim has been located by Phoenix Cement Company, a Division of the Salt River Pima Maricopa Indian Community, a Federally-recognized Indian Tribe, doing business as Salt River Materials Group, whose current mailing address is: P.O. Box 428, Clarkdale, AZ 86324.

The claim is located in the Mammoth Mining District, Pinal County, Arizona, and lies within a portion of Lot 2 of Section 19, Township 9 South, Range 18 East of the Gila and Salt River Meridian. The course of the claim is North to South.

The claim is marked by five substantial posts; one post at the location monument and one post at each corner. All monuments are appropriately labeled 1 ½" x 1 ½" wood posts extending 4 feet above the ground. The location monument is set inside the northwest corner of the claim, approximately 3.5 feet east of the West line and 3.5 feet south of the North line of the claim.

The is claim described as follows:

Commencing at a 1939 GLO brass cap at the northwest corner of said section 19; thence N88°59'39"E a distance of 561.48 feet along the north line of section 19; thence S00°00'00"E a distance of 3,876.16 feet to a post, the location monument; thence N45°00'00"W a distance of 5.00 feet to a post at the northwest corner of the claim and THE POINT OF BEGINNING; thence S89°55'19"E a distance of 654.27 feet to a post; thence S01°34'25"W a distance of 1,296.99 feet to a post; thence N89°31'06"W a distance of 652.94 feet to a post; thence N01°31'09"E a distance of 1,292.36 feet to THE POINT OF BEGINNING. Said claim has an area of 19.44 acres, half of the area according to the official plat(s) of the survey(s) of the said land(s), on file with the BLM.

This amended location is made for the purpose of correcting any defects which may exist in the original location or record thereof, hereby waiving no rights acquired under and by virtue of said original location. The original location notice is recorded in the Official Records of Pinal County Arizona, and filed with the Bureau of Land Management Arizona State Office as follows:

 Claim Name
 Date
 Pinal County Fee #
 BLM AMC #

 White Cliffs 130
 5/30/2017
 2017-057851
 AMC 445286

The undersigned agent claims the ground as described above and set forth on the attached map of White Cliffs 130 in Section 19, Township 9 South, Range 18 East of the Gila and Salt River Meridian.

Located and posted on the ground this AST day of March, 2019.

Locator Phoenix Cement Company (Owner)

Martin T. Etcheverry, RLS (Agent)

ABOVE TO THE Phoenix Cement Company (Owner)

### WHITE CLIFFS 13C

AMENDED PLACER MINING CLAIM

MAMMOTH MINING DISTRICT, PINAL COUNTY, ARIZONA

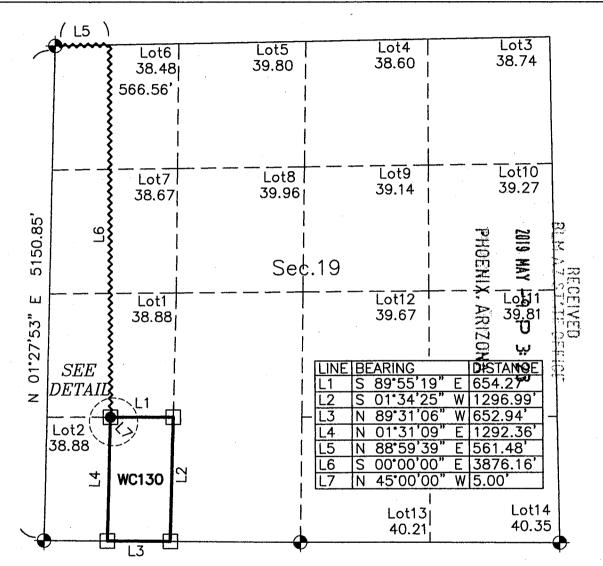
LOCATED IN A PORTION OF LOT 2, SECTION 19, TOWNSHIP 9 SOUTH, RANGE 18

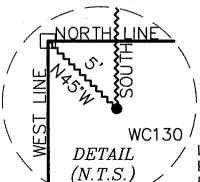
EAST OF THE GILA AND SALT RIVER MERIDIAN, ARIZONA

Original Claim Information:

Claim Name White Cliffs 130 <u>Date</u> 5/30/2017 Pinal County Fee # 2017-057851

BLM AMC # AMC 445286





- LOCATION MONUMENT 1.5"X1.5" POST WITH PLASTIC BOTTLE ATTACHED CONTAINING THE LOCATION NOTICE
  - 1.5"X1.5" WOOD POST [ALL CORNERS AND ANGLE POINTS(IF ANY)]
- → − 1939 GLO BRASS CAP

CLAIM ACREAGE = 19.42+/- ACRES PER SURVEY

LOCATOR
PHOENIX CEMENT COMPANY
P.O. BOX 428

CLARKDALE, ARIZONA 86324

SCALE: 1" = 1000' 0 500 1000 2000

# **Notice of Mining Location - Placer Claim**

Notice is hereby given that the **WHITE CLIFFS 130** placer mining claim has been located by Phoenix Cement Company, a Division of the Salt River Pima Maricopa Indian Community, a Federally-recognized Indian Tribe, doing business as Salt River Materials Group, whose current mailing address is: P.O. Box 428, Clarkdale, AZ 86324.

The claim is located in the Mammoth Mining District, Pinal County, Arizona, and lies within the southeast quarter of Section 19, Township 9 South, Range 18 East of the Gila and Salt River Meridian. The course of the claim is North to South.

The claim is marked by five substantial posts; one post at the location monument and one post at each corner. All monuments are appropriately labeled  $1\,\%$ " x  $1\,\%$ " wood posts extending 4 feet above the ground. The location monument is set inside the northwest corner of the claim, approximately 3.5 feet east of the West line and 3.5 feet south of the North line of the claim.

The claim is 1,320 feet or less in the North South direction and 660 feet or less in the East West direction and more particularly described as follows:

Commencing at a 1939 GLO brass cap at the northwest corner of said section 19, thence N88°59'39"E a distance of 566.56 feet along the north line of section 19 thence S00°00'00"E a distance of 3,847.83 feet to a post, the location monument, thence N45°00'00"W a distance of 5.00 feet to a post at the northwest corner of the claim and THE POINT OF BEGINNING; thence S01°32'20"W a distance of 1,299.24 feet to a post; thence N88°36'07"E a distance of 660.00 feet to a post; thence N01°32'04"E a distance of 1,301.13 feet to a post; thence S88°26'17"W a distance of 660.00 feet to THE POINT OF BEGINNING. Said claim has an area of 19.67 Acres+/-more or less.

The undersigned agent claims the ground as described above and set forth on the attached map of White Cliffs 130 in Section 19, Township 9 South, Range 18 East of the Gila and Salt River Meridian.

Located and posted on the ground this 30th day of May, 2017

Locator Phoenix Cement Company (Owner)

A STATE OFFICE Martin T. Etcheverry, RLS (Agent)

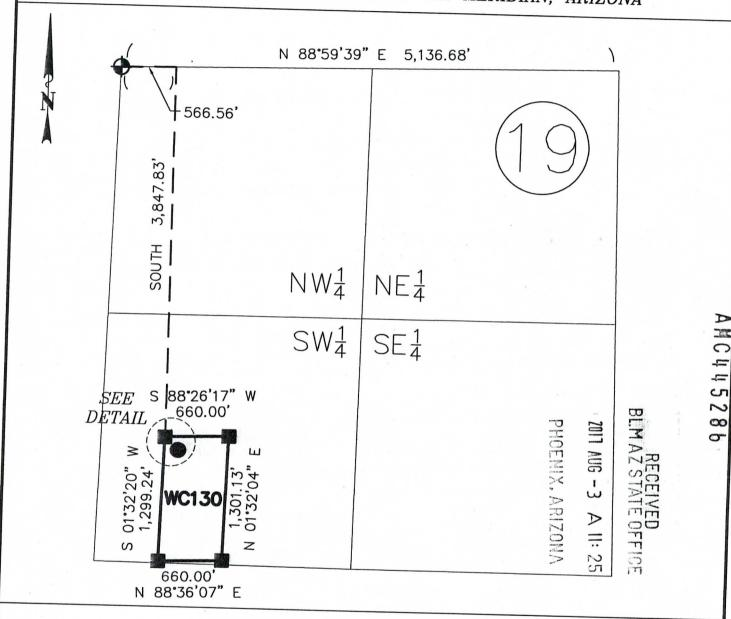
A H.S. CENTRE OFFICE Martin T. Etcheverry, RLS (Agent)

PLACER MINING CLAIM

MAMMOTH MINING DISTRICT, PINAL COUNTY, ARIZONA

LOCATED IN THE  $SW_{4}^{1}$ , OF SECTION 19, TOWNSHIP 9 SOUTH, RANGE 18

EAST OF THE GILA AND SALT RIVER MERIDIAN, ARIZONA





- LOCATION MONUMENT 1.5"X1.5" POST WITH PLASTIC BOTTLE ATTACHED CONTAINING THE LOCATION NOTICE

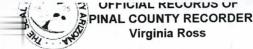
- 1.5"X1.5" WOOD POST
- 1939 GLO BRASS CAP NW CORNER SECTION 19

CLAIM ACREAGE = 19.67+/- ACRES

LOCATOR
PHOENIX CEMENT COMPANY
P.O. BOX 428
CLARKDALE, ARIZONA 86324

SCALE: 1" = 1000' 0 500 1000 2000





DATE/TIME:

04/17/2019 1700

FEE:

\$9.00

PAGES:

2

FEE NUMBER:

2019-028797

#### **Amended Notice of Mining Location – Placer Claim**

Notice is hereby given that the WHITE CLIFFS 131 placer mining claim has been located by Phoenix Cement Company, a Division of the Salt River Pima Maricopa Indian Community, a Federallyrecognized Indian Tribe, doing business as Salt River Materials Group, whose current mailing address is: P.O. Box 428, Clarkdale, AZ 86324.

The claim is located in the Mammoth Mining District, Pinal County, Arizona, and lies within the southwest quarter of Section 19, Township 9 South, Range 18 East of the Gila and Salt River Meridian. The course of the claim is North to South.

The claim is marked by five substantial posts; one post at the location monument and one post at each corner. All monuments are appropriately labeled 1 ½" x 1 ½" wood posts extending 4 feet above the ground. The location monument is set inside the northeast corner of the claim, approximately 3.5 feet west of the East line and 3.5 feet south of the North line of the claim.

The claim is 1,320 feet in the South-North direction and 660 feet in the East-West direction being the W1/2 of the SE1/4 of the SW1/4 of said section 19, having an area of 20.00 acres more or less.

This amended location is made for the purpose of correcting any defects which may exist in the original location or record thereof, hereby waiving no rights acquired under and by virtue of said original location. The original location notice is recorded in the Official Records of Pinal County Arizona, and filed with the Bureau of Land Management Arizona State Office as follows:

Claim Name

Date

Pinal County Fee #

BLM AMC #

White Cliffs 131

5/30/2017

2017-057852

AMC 445287

The undersigned agent claims the ground as described above and set forth on the attached map of White Cliffs 131 in Section 19, Township 9 South, Range 18 East of the Gila and Salt River Meridian.

Located and posted on the ground this 215†

day of March, 2019.

Locator

Phoenix Cement Company (Owner)

Martin T. Etcheverry, RLS (Agent)

PHOENIX, ARIZONA

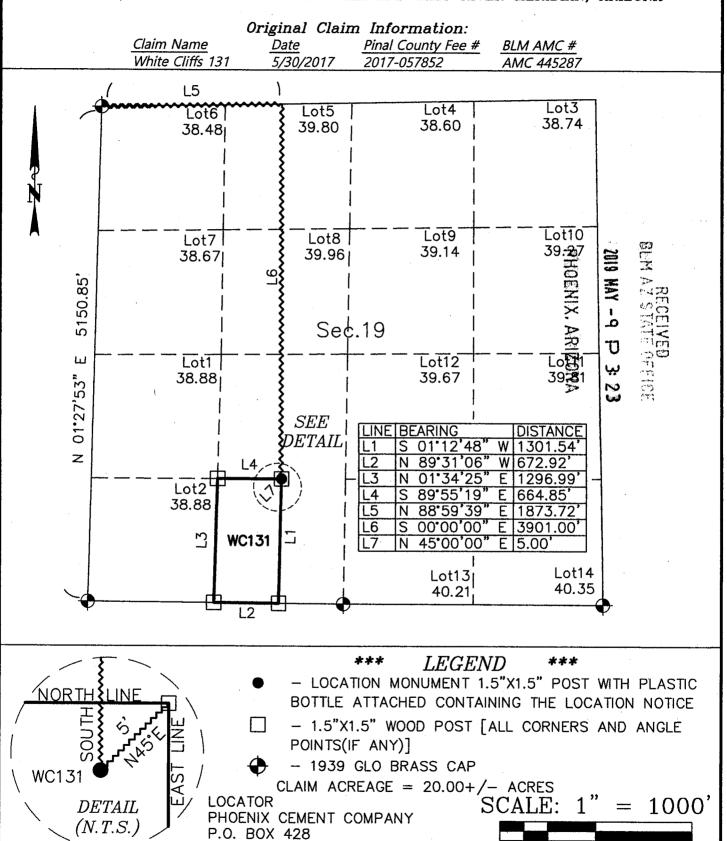
ES : E G P - YAM 8105

BEM AZ STATE OFFICE

### ₩HITE CLIFFS 13,

AMENDED PLACER MINING CLAIM

MAMMOTH MINING DISTRICT, PINAL COUNTY, ARIZONA LOCATED IN THE W1/2 OF THE SE1/4 OF THE SW1/4 OF SECTION 19, TOWNSHIP 9 SOUTH, RANGE 18 EAST OF THE GILA AND SALT RIVER MERIDIAN, ARIZONA



CLARKDALE, ARIZONA 86324

500

1000

2000

# Notice of Mining Location - Placer Claim

Notice is hereby given that the **WHITE CLIFFS 131** placer mining claim has been located by Phoenix Cement Company, a Division of the Salt River Pima Maricopa Indian Community, a Federally-recognized Indian Tribe, doing business as Salt River Materials Group, whose current mailing address is: P.O. Box 428, Clarkdale, AZ 86324.

The claim is located in the Mammoth Mining District, Pinal County, Arizona, and lies within the southwest quarter of Section 19, Township 9 South, Range 18 East of the Gila and Salt River Meridian. The course of the claim is North to South.

The claim is marked by five substantial posts; one post at the location monument and one post at each corner. All monuments are appropriately labeled 1 ½" x 1 ½" wood posts extending 4 feet above the ground. The location monument is set inside the northeast corner of the claim, approximately 3.5 feet west of the East line and 3.5 feet south of the North line of the claim.

The claim is 1,320 feet or less in the North South direction and 660 feet or less in the East West direction and more particularly described as follows:

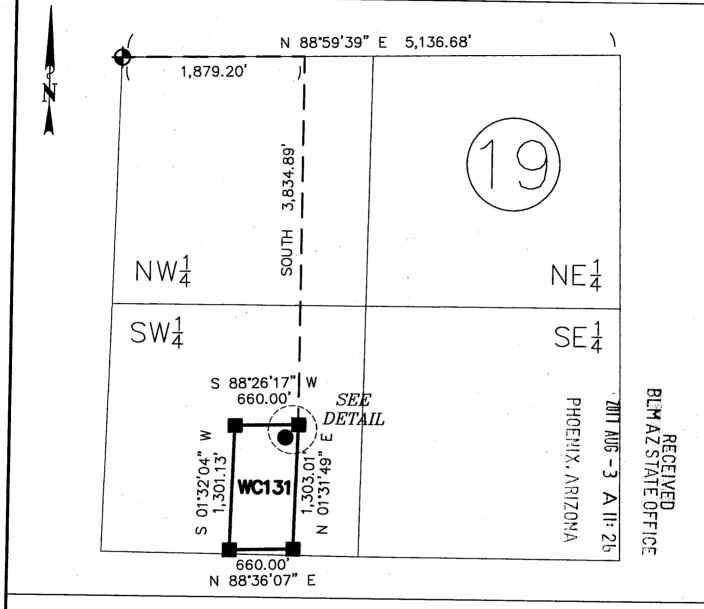
Commencing at a 1939 GLO brass cap at the northwest corner of said section 19, thence N88°59'39"E a distance of 1,879.20 feet along the north line of section 19 thence S00°00'00"E a distance of 3,834.89 feet to a post, the location monument, thence N45°00'00"E a distance of 5.00 feet to a post at the northeast corner of the claim and THE POINT OF BEGINNING; thence S88°26'17"W a distance of 660.00 feet to a post; thence S01°32'04"W a distance of 1,301.13 feet to a post; thence N88°36'07"E a distance of 660.00 feet to a post; thence N01°31'49"E a distance of 1,303.01 feet to THE POINT OF BEGINNING. Said claim has an area of 19.70 Acres+/-more or less.

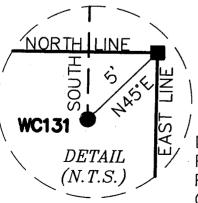
The undersigned agent claims the ground as described above and set forth on the attached map of White Cliffs 131 in Section 19, Township 9 South, Range 18 East of the Gila and Salt River Meridian.

Located and posted on the ground this	305 day of May, 2017	PHOEN	ZOIT AUG	BLMAZ
Locator Phoenix Cement Company (Owner)	Martin T. Etcheverry, RLS (Agent)	TON A	6-3 A 11: 2b	STATE OFFICE

PLACER MINING CLAIM

MAMMOTH MINING DISTRICT, PINAL COUNTY, ARIZONA LOCATED IN THE SW4, OF SECTION 19, TOWNSHIP 9 SOUTH, RANGE 18 EAST OF THE GILA AND SALT RIVER MERIDIAN, ARIZONA






#### \*\*\* LEGEND \*\*\*

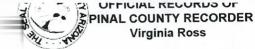
- LOCATION MONUMENT 1.5"X1.5" POST WITH PLASTIC BOTTLE ATTACHED CONTAINING THE LOCATION NOTICE
- - 1.5"X1.5" WOOD POST
- → 1939 GLO BRASS CAP NW CORNER SECTION 19

CLAIM ACREAGE = 19.70+/- ACRES

LOCATOR
PHOENIX CEMENT COMPANY
P.O. BOX 428
CLARKDALE, ARIZONA 86324

SCALE: 1" = 1000'





DATE/TIME:

04/17/2019 1700

FEE:

\$9.00

PAGES:

2

FEE NUMBER:

2019-028798

#### **Amended Notice of Mining Location – Placer Claim**

Notice is hereby given that the WHITE CLIFFS 132 placer mining claim has been located by Phoenix Cement Company, a Division of the Salt River Pima Maricopa Indian Community, a Federallyrecognized Indian Tribe, doing business as Salt River Materials Group, whose current mailing address is: P.O. Box 428, Clarkdale, AZ 86324.

The claim is located in the Mammoth Mining District, Pinal County, Arizona, and lies within the southwest quarter of Section 19, Township 9 South, Range 18 East of the Gila and Salt River Meridian. The course of the claim is North to South.

The claim is marked by five substantial posts; one post at the location monument and one post at each corner. All monuments are appropriately labeled 1 1/2" x 1 1/2" wood posts extending 4 feet above the ground. The location monument is set inside the northwest corner of the claim, approximately 3.5 feet east of the West line and 3.5 feet south of the North line of the claim.

The claim is 1,320 feet in the South-North direction and 660 feet in the East-West direction being the E1/2 of the SE1/4 of the SW1/4 of said section 19, having an area of 20.00 acres more or less.

This amended location is made for the purpose of correcting any defects which may exist in the original location or record thereof, hereby waiving no rights acquired under and by virtue of said original location. The original location notice is recorded in the Official Records of Pinal County Arizona, and filed with the Bureau of Land Management Arizona State Office as follows:

Claim Name White Cliffs 132 Date 5/30/2017 Pinal County Fee #

2017-057853

BLM AMC # AMC 445288

The undersigned agent claims the ground as described above and set forth on the attached map of White

Cliffs 132 in Section 19, Township 9 South, Range 18 East of the Gila and Salt River Meridian.

Located and posted on the ground this 215+ day of March, 2019.

Locator

Phoenix Cement Company (Owner)

Martin T. Etcheverry, RLS (Agent)

PHOENIX, ARIZONA

ES : E C P - YAM 8105

BOINT OFFICE BECEINED

AMENDED PLACER MINING CLAIM

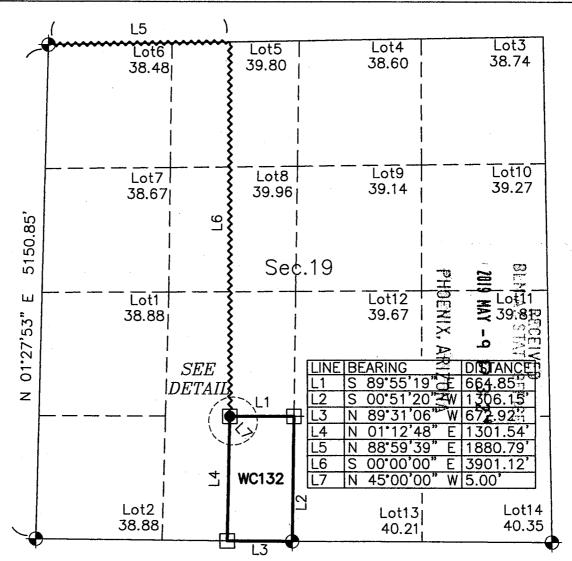
MAMMOTH MINING DISTRICT, PINAL COUNTY, ARIZONA

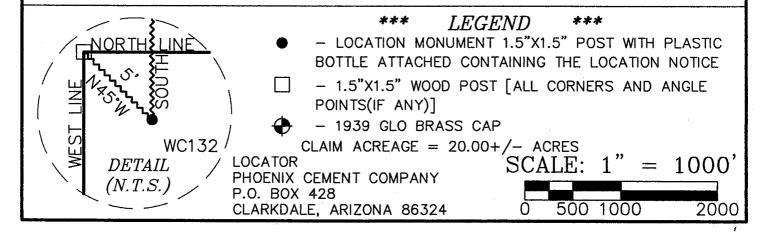
LOCATED IN THE E1/2 OF THE SE1/4 OF THE SW1/4 OF SECTION 19, TOWNSHIP 9 SOUTH, RANGE 18 EAST OF THE GILA AND SALT RIVER MERIDIAN, ARIZONA

Original Claim Information:

 Claim Name
 Date
 Pinal County Fee #
 BLM AMC #

 White Cliffs 132
 5/30/2017
 2017-057853
 AMC 445288





## Notice of Mining Location - Placer Claim

Notice is hereby given that the **WHITE CLIFFS 132** placer mining claim has been located by Phoenix Cement Company, a Division of the Salt River Pima Maricopa Indian Community, a Federally-recognized Indian Tribe, doing business as Salt River Materials Group, whose current mailing address is: P.O. Box 428, Clarkdale, AZ 86324.

The claim is located in the Mammoth Mining District, Pinal County, Arizona, and lies within the southwest quarter and southeast quarter of Section 19, Township 9 South, Range 18 East of the Gila and Salt River Meridian. The course of the claim is North to South.

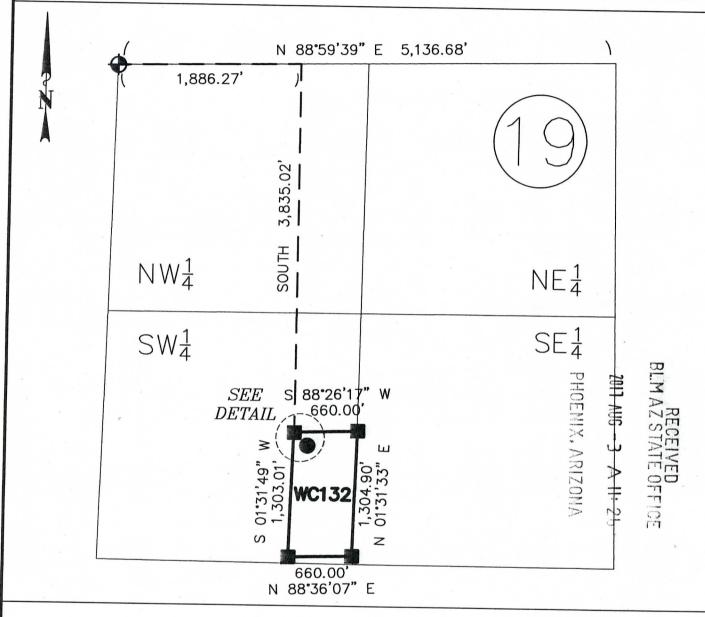
The claim is marked by five substantial posts; one post at the location monument and one post at each corner. All monuments are appropriately labeled  $1\,\%$ " x  $1\,\%$ " wood posts extending 4 feet above the ground. The location monument is set inside the northwest corner of the claim, approximately 3.5 feet east of the West line and 3.5 feet south of the North line of the claim.

The claim is 1,320 feet or less in the North South direction and 660 feet or less in the East West direction and more particularly described as follows:

Commencing at a 1939 GLO brass cap at the northwest corner of said section 19, thence N88°59'39"E a distance of 1,886.27 feet along the north line of section 19 thence S00°00'00"E a distance of 3,835.02 feet to a post, the location monument, thence N45°00'00"W a distance of 5.00 feet to a post at the northwest corner of the claim and THE POINT OF BEGINNING; thence S01°31'49"W a distance of 1,303.01 feet to a post; thence N88°36'07"E a distance of 660.00 feet to a post; thence N01°31'33"E a distance of 1,304.90 feet to a post; thence S88°26'17"W a distance of 660.00 feet to THE POINT OF BEGINNING. Said claim has an area of 19.73 Acres+/-more or less.

PLACER MINING CLAIM

MAMMOTH MINING DISTRICT, PINAL COUNTY, ARIZONA LOCATED IN THE  $SW_4^1$  &  $SE_4^1$ , OF SECTION 19, TOWNSHIP 9 SOUTH, RANGE 18 EAST OF THE GILA AND SALT RIVER MERIDIAN, ARIZONA





#### \*\*\* LEGEND \*\*\*


- LOCATION MONUMENT 1.5"X1.5" POST WITH PLASTIC BOTTLE ATTACHED CONTAINING THE LOCATION NOTICE
- 1.5"X1.5" WOOD POST
- → 1939 GLO BRASS CAP NW CORNER SECTION 19

CLAIM ACREAGE = 19.73+/- ACRES

LOCATOR
PHOENIX CEMENT COMPANY
P.O. BOX 428
CLARKDALE, ARIZONA 86324

SCALE: 1" = 1000' 0 500 1000 2000 ( ). I

When recorded, Mail to: Robert Prouty Phoenix Cement Company P.O. Box 428 Clarkdale, AZ 86324



DATE/TIME:

04/17/2019 1700

FEE:

\$9.00

PAGES:

2

FEE NUMBER:

2019-028799

#### Amended Notice of Mining Location – Placer Claim

Notice is hereby given that the **WHITE CLIFFS 133** placer mining claim has been located by Phoenix Cement Company, a Division of the Salt River Pima Maricopa Indian Community, a Federally-recognized Indian Tribe, doing business as Salt River Materials Group, whose current mailing address is: P.O. Box 428, Clarkdale, AZ 86324.

The claim is located in the Mammoth Mining District, Pinal County, Arizona, and lies within a portion of Lot 13 of Section 19, Township 9 South, Range 18 East of the Gila and Salt River Meridian. The course of the claim is North to South.

The claim is marked by five substantial posts; one post at the location monument and one post at each corner. All monuments are appropriately labeled 1 ½" x 1 ½" wood posts extending 4 feet above the ground. The location monument is set inside the northeast corner of the claim, approximately 3.5 feet west of the East line and 3.5 feet south of the North line of the claim.

The claim is described as follows:

Commencing at a 1939 GLO brass cap at the northwest corner of said section 19; thence N88°59'39"E a distance of 3,203.58 feet along the north line of section 19; thence S00°00'00"E a distance of 3,924.31 feet to a post, the location monument; thence N45°00'00"E a distance of 5.00 feet to a post at the northeast corner of the claim and THE POINT OF BEGINNING; thence S00°24'55"W a distance of 1,308.87 feet to a post; thence N89°50'23"W a distance of 674.83 feet to a brass cap; thence N00°51'20"E a distance of 1,306.15 feet to a post; thence N89°55'09"E a distance of 664.81 feet to THE POINT OF BEGINNING. Said claim has an area of 20.11 acres, half of the area according to the official plat(s) of the survey(s) of the said land(s), on file with the BLM.

This amended location is made for the purpose of correcting any defects which may exist in the original location or record thereof, hereby waiving no rights acquired under and by virtue of said original location. The original location notice is recorded in the Official Records of Pinal County Arizona, and filed with the Bureau of Land Management Arizona State Office as follows:

 Claim Name
 Date
 Pinal County Fee #
 BLM AMC #

 White Cliffs 133
 5/30/2017
 2017-057854
 AMC 445289

The undersigned agent claims the ground as described above and set forth on the attached map of White Cliffs 133 in Section 19, Township 9 South, Range 18 East of the Gila and Salt River Meridian.

Located and posted on the ground this 25t day of March, 2019.

Locator
Phoenix Cement Company (Owner)

Martin T. Etcheverry, RLS (Agent)

#### HITE CLIFFS 13:

AMENDED PLACER MINING CLAIM

MAMMOTH MINING DISTRICT, PINAL COUNTY, ARIZONA

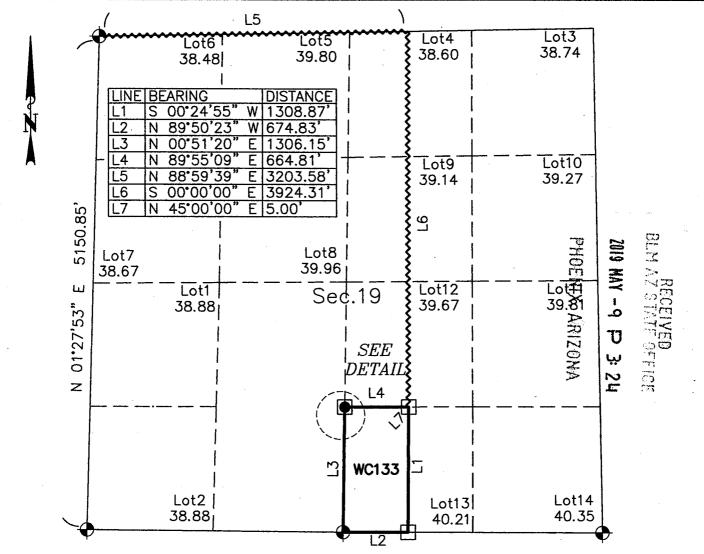
LOCATED IN A PORTION OF LOT 13 OF SECTION 19, TOWNSHIP 9 SOUTH, RANGE

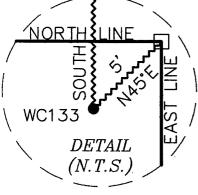
18 EAST OF THE GILA AND SALT RIVER MERIDIAN, ARIZONA

Original Claim Information:

 Claim Name
 Date
 Pinal County Fee #
 BLM AMC #

 White Cliffs 133
 5/30/2017
 2017-057854
 AMC 445289





#### \*\*\* *LEGEND* \*\*


- LOCATION MONUMENT 1.5"X1.5" POST WITH PLASTIC BOTTLE ATTACHED CONTAINING THE LOCATION NOTICE
- 1.5"X1.5" WOOD POST [ALL CORNERS AND ANGLE POINTS(IF ANY)]
- 1939 GLO BRASS CAP

CLAIM ACREAGE = 20.10+/- ACRES PER SURVEY

SCALE: 1" = 1000'

LOCATOR
PHOENIX CEMENT COMPANY
P.O. BOX 428

CLARKDALE, ARIZONA 86324



2000

## Notice of Mining Location - Placer Claim

Notice is hereby given that the **WHITE CLIFFS 133** placer mining claim has been located by Phoenix Cement Company, a Division of the Salt River Pima Maricopa Indian Community, a Federally-recognized Indian Tribe, doing business as Salt River Materials Group, whose current mailing address is: P.O. Box 428, Clarkdale, AZ 86324.

The claim is located in the Mammoth Mining District, Pinal County, Arizona, and lies within the southwest quarter and southeast quarter of Section 19, Township 9 South, Range 18 East of the Gila and Salt River Meridian. The course of the claim is North to South.

The claim is marked by five substantial posts; one post at the location monument and one post at each corner. All monuments are appropriately labeled  $1\,\%$ " x  $1\,\%$ " wood posts extending 4 feet above the ground. The location monument is set inside the northeast corner of the claim, approximately 3.5 feet west of the East line and 3.5 feet south of the North line of the claim.

The claim is 1,320 feet or less in the North South direction and 660 feet or less in the East West direction and more particularly described as follows:

Commencing at a 1939 GLO brass cap at the northwest corner of said section 19, thence N88°59'39"E a distance of 3,198.91 feet along the north line of section 19 thence S00°00'00"E a distance of 3,822.08 feet to a post, the location monument, thence N45°00'00"E a distance of 5.00 feet to a post at the northwest corner of the claim and THE POINT OF BEGINNING; thence S88°26'17"W a distance of 660.00 feet to a post; thence S01°31'33"W a distance of 1,304.90 feet to a post; thence N88°36'07"E a distance of 660.00 feet to a post; thence N01°31'17"E a distance of 1,306.79 feet to THE POINT OF BEGINNING. Said claim has an area of 19.76 Acres+/-more or less.

The undersigned agent claims the ground as described above and set forth on the attached map of White Cliffs 133 in Section 19, Township 9 South, Range 18 East of the Gila and Salt River Meridian.

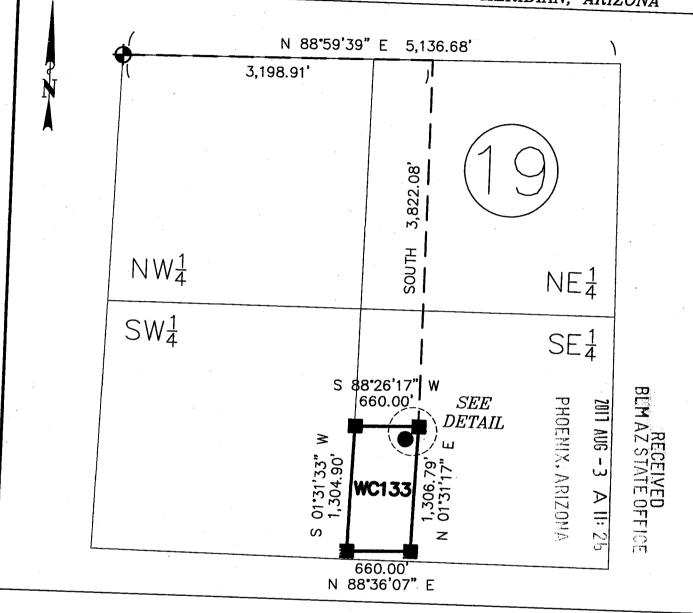
Located and posted on the ground this 30th day of May, 2017

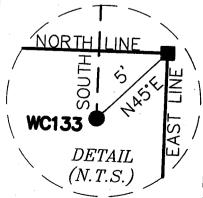
Locator Phoenix Cement Company (Owner)

A RECOMPLETED MARKET COMPANY (Owner)

Martin T. Etcheverry, RLS (Agent)

PLACER MINING CLAIM
MAMMOTH MINING DISTRICT, PINAL COUNTY, ARIZONA
LOCATED IN THE SW4 & SE4, OF SECTION 19, TOWNSHIP 9 SOUTH, RANGE
18 EAST OF THE GILA AND SALT RIVER MERIDIAN, ARIZONA





\*\*\* LEGEND \*\*\*

- LOCATION MONUMENT 1.5"X1.5" POST WITH PLASTIC BOTTLE ATTACHED CONTAINING THE LOCATION NOTICE


- 1.5"X1.5" WOOD POST

- 1939 GLO BRASS CAP NW CORNER SECTION 19

CLAIM ACREAGE = 19.76+/- ACRES

LOCATOR
PHOENIX CEMENT COMPANY
P.O. BOX 428
CLARKDALE, ARIZONA 86324

SCALE: 1" = 1000







DATE/TIME:

FEE NUMBER:

04/17/2019 1700

FEE:

\$9.00

PAGES:

2 2019-028800

#### Amended Notice of Mining Location - Placer Claim

Notice is hereby given that the WHITE CLIFFS 134 placer mining claim has been located by Phoenix Cement Company, a Division of the Salt River Pima Maricopa Indian Community, a Federallyrecognized Indian Tribe, doing business as Salt River Materials Group, whose current mailing address is: P.O. Box 428, Clarkdale, AZ 86324.

The claim is located in the Mammoth Mining District, Pinal County, Arizona, and lies within a portion of Lot 13 of Section 19, Township 9 South, Range 18 East of the Gila and Salt River Meridian. The course of the claim is North to South.

The claim is marked by five substantial posts; one post at the location monument and one post at each corner. All monuments are appropriately labeled 1 ½" x 1 ½" wood posts extending 4 feet above the ground. The location monument is set inside the northwest corner of the claim, approximately 3.5 feet east of the West line and 3.5 feet south of the North line of the claim.

The is claim described as follows:

Commencing at a 1939 GLO brass cap at the northwest corner of said section 19; thence N88°59'39"E a distance of 3,210.65 feet along the north line of section 19; thence S00°00'00"W a distance of 3,924.44 feet to a post, the location monument; thence N45°00'00"W a distance of 5.00 feet to a post at the northwest corner of the claim and THE POINT OF BEGINNING; thence N89°55'09"E a distance of 663.35 feet to a post; thence S00°01'31"E a distance of 1,311.65 feet to a post; thence N89°50'23"W a distance of 673.41 feet to a post; thence N00°24'55"E a distance of 1,308.87 feet to THE POINT OF BEGINNING.

Said claim has an area of 20.10 acres, half of the area according to the official plat(s) of the survey(s) of the said land(s), on file with the BLM.

This amended location is made for the purpose of correcting any defects which may exist in the original location or record thereof, hereby waiving no rights acquired under and by virtue of said original location. The original location notice is recorded in the Official Records of Pinal County Arizona, and filed with the Bureau of Land Management Arizona State Office as follows:

Claim Name Date White Cliffs 134 5/30/2017

Pinal County Fee # **BLM AMC #** AMC 445290 2017-057855

The undersigned agent claims the ground as described above and set forth on the attached map of White Cliffs 134 in Section 19, Township 9 South, Range 18 East of the Gila and Salt River Meridian.

Located and posted on the ground this 215†

day of March, 2019.

Martin T. Etcheverry, RLS

Locator

Phoenix Cement Company (Owner)

AMENDED PLACER MINING CLAIM

MAMMOTH MINING DISTRICT, PINAL COUNTY, ARIZONA

LOCATED IN A PORTION OF LOT 13 OF SECTION 19, TOWNSHIP 9 SOUTH, RANGE

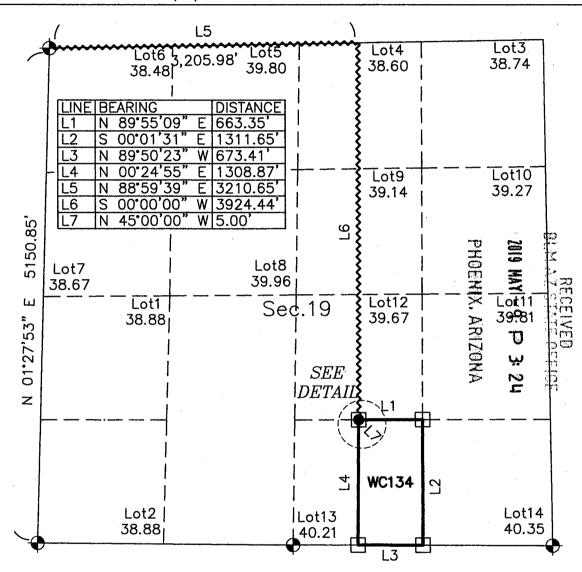
18 EAST OF THE GILA AND SALT RIVER MERIDIAN, ARIZONA

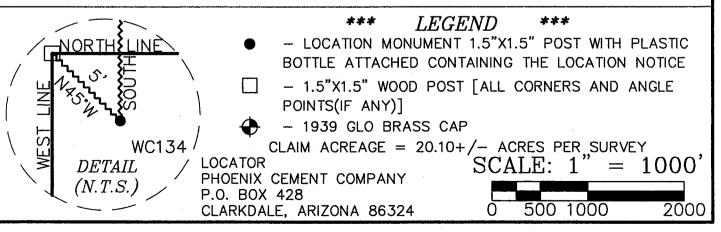
#### Original Claim Information:

Claim Name White Cliffs 134

<u>Date</u> 5/30/2017 Pinal County Fee # 2017-057855

BLM AMC # AMC 445290





## Notice of Mining Location - Placer Claim

Notice is hereby given that the **WHITE CLIFFS 134** placer mining claim has been located by Phoenix Cement Company, a Division of the Salt River Pima Maricopa Indian Community, a Federally-recognized Indian Tribe, doing business as Salt River Materials Group, whose current mailing address is: P.O. Box 428, Clarkdale, AZ 86324.

The claim is located in the Mammoth Mining District, Pinal County, Arizona, and lies within the southeast quarter of Section 19, Township 9 South, Range 18 East of the Gila and Salt River Meridian. The course of the claim is North to South.

The claim is marked by five substantial posts; one post at the location monument and one post at each corner. All monuments are appropriately labeled  $1\,\%$ " x  $1\,\%$ " wood posts extending 4 feet above the ground. The location monument is set inside the northwest corner of the claim, approximately 3.5 feet east of the West line and 3.5 feet south of the North line of the claim.

The claim is 1,320 feet or less in the North South direction and 660 feet or less in the East West direction and more particularly described as follows:

Commencing at a 1939 GLO brass cap at the northwest corner of said section 19, thence N88°59'39"E a distance of 3,205.98 feet along the north line of section 19 thence S00°00'00"E a distance of 3,822.20 feet to a post, the location monument, thence N45°00'00"W a distance of 5.00 feet to a post at the northwest corner of the claim and THE POINT OF BEGINNING; thence S01°31'17"W a distance of 1,306.79 feet to a post; thence N88°36'07"E a distance of 660.00 feet to a post; thence N01°31'02"E a distance of 1,308.68 feet to a post; thence S88°26'17"W a distance of 660.00 feet to THE POINT OF BEGINNING. Said claim has an area of 19.79 Acres+/-more or less.

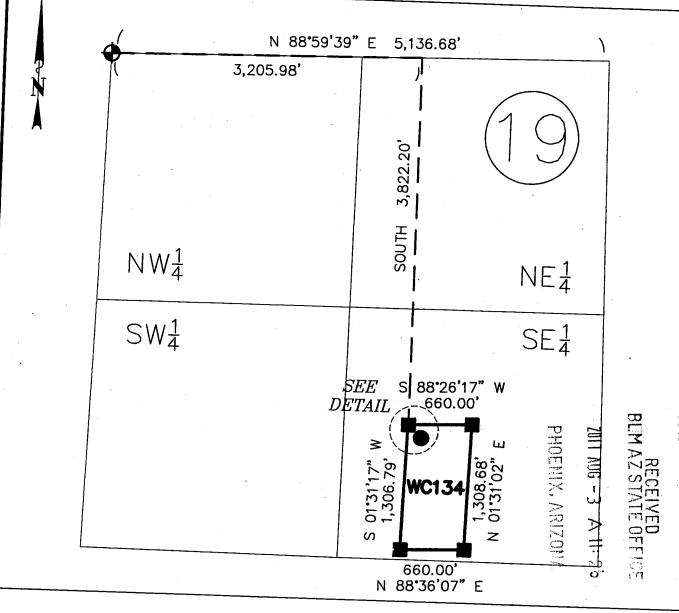
The undersigned agent claims the ground as described above and set forth on the attached map of White Cliffs 134 in Section 19, Township 9 South, Range 18 East of the Gila and Salt River Meridian.

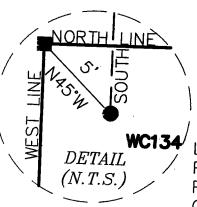
PLACER MINING CLAIM

MAMMOTH MINING DISTRICT, PINAL COUNTY, ARIZONA

LOCATED IN THE SE<sup>1</sup><sub>4</sub>, OF SECTION 19, TOWNSHIP 9 SOUTH, RANGE 18

EAST OF THE GILA AND SALT RIVER MERIDIAN, ARIZONA





- LOCATION MONUMENT 1.5"X1.5" POST WITH PLASTIC BOTTLE ATTACHED CONTAINING THE LOCATION NOTICE
- - 1.5"X1.5" WOOD POST
- 1939 GLO BRASS CAP NW CORNER SECTION 19

CLAIM ACREAGE = 19.79+/- ACRES

LOCATOR
PHOENIX CEMENT COMPANY
P.O. BOX 428
CLARKDALE, ARIZONA 86324

SCALE: 1" = 1000' 0 500 1000 2000





DATE/TIME:

04/17/2019 1700

FEE:

\$9.00

PAGES:

2

FEE NUMBER:

2019-028801

#### **Amended Notice of Mining Location – Placer Claim**

Notice is hereby given that the **WHITE CLIFFS 135** placer mining claim has been located by Phoenix Cement Company, a Division of the Salt River Pima Maricopa Indian Community, a Federally-recognized Indian Tribe, doing business as Salt River Materials Group, whose current mailing address is: P.O. Box 428, Clarkdale, AZ 86324.

The claim is located in the Mammoth Mining District, Pinal County, Arizona, and lies within a portion of Lot 14 of Section 19, Township 9 South, Range 18 East of the Gila and Salt River Meridian. The course of the claim is North to South.

The claim is marked by five substantial posts; one post at the location monument and one post at each corner. All monuments are appropriately labeled 1 ½" x 1 ½" wood posts extending 4 feet above the ground. The location monument is set inside the northeast corner of the claim, approximately 3.5 feet west of the East line and 3.5 feet south of the North line of the claim.

The claim is described as follows:

Commencing at a 1939 GLO brass cap at the northwest corner of said section 19; thence N88°59'39"E a distance of 4,531.94 feet along the north line of section 19; thence S00°00'00"E a distance of 3,945.76 feet to a post, the location monument; thence N45°00'00"E a distance of 5.00 feet to a post at the northeast corner of the claim and THE POINT OF BEGINNING; thence S00°27'43"E a distance of 1,314.52 feet to a post; thence N89°50'23"W a distance of 674.83 feet to a post; thence N00°01'31"W a distance of 1,311.65 feet to a post; thence N89°55'09"E a distance of 664.81 feet to THE POINT OF BEGINNING. Said claim has an area of 20.18 acres, half of the area according to the official plat(s) of the survey(s) of the said land(s), on file with the BLM.

This amended location is made for the purpose of correcting any defects which may exist in the original location or record thereof, hereby waiving no rights acquired under and by virtue of said original location. The original location notice is recorded in the Official Records of Pinal County Arizona, and filed with the Bureau of Land Management Arizona State Office as follows:

Claim Name
White Cliffs 135

<u>Date</u> 5/30/2017

<u>Pinal County Fee #</u> 2017-057856

BLM AMC # AMC 445291

The undersigned agent claims the ground as described above and set forth on the attached map of White Cliffs 135 in Section 19, Township 9 South, Range 18 East of the Gila and Salt River Meridian.

Located and posted on the ground this 215+

day of March, 2019.

Locator

Phoenix Cement Company (Owner)

Martin T. Etcheverry, RLS (Agent)

-9 P 3:

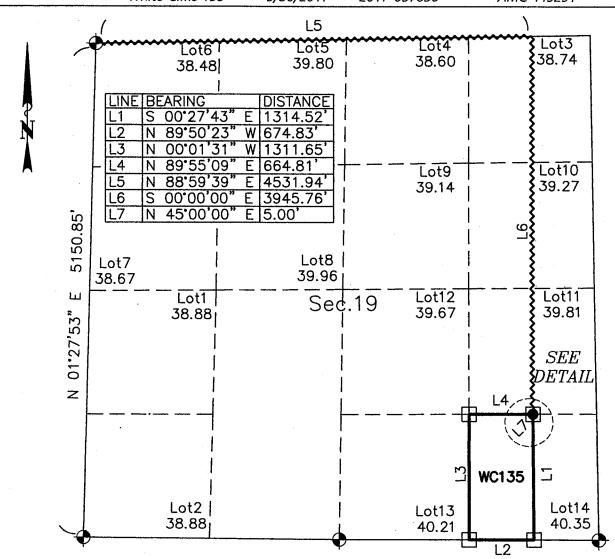
ا ب ع

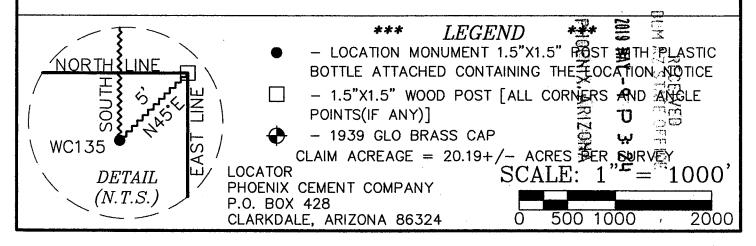
MENDED PLACER MINING CLAIM

MAMMOTH MINING DISTRICT, PINAL COUNTY, ARIZONA LOCATED IN A PORTION OF LOT 14 OF SECTION 19, TOWNSHIP 9 SOUTH, RANGE 18 EAST OF THE GILA AND SALT RIVER MERIDIAN, ARIZONA

Original Claim Information:

Claim Name Date Pinal County Fee # BLM AMC # White Cliffs 135 5/30/2017 2017-057856 AMC 445291 L5





## Notice of Mining Location - Placer Claim

Notice is hereby given that the **WHITE CLIFFS 135** placer mining claim has been located by Phoenix Cement Company, a Division of the Salt River Pima Maricopa Indian Community, a Federally-recognized Indian Tribe, doing business as Salt River Materials Group, whose current mailing address is: P.O. Box 428, Clarkdale, AZ 86324.

The claim is located in the Mammoth Mining District, Pinal County, Arizona, and lies within the southeast quarter of Section 19, Township 9 South, Range 18 East of the Gila and Salt River Meridian. The course of the claim is North to South.

The claim is marked by five substantial posts; one post at the location monument and one post at each corner. All monuments are appropriately labeled  $1\,\%$ " x  $1\,\%$ " wood posts extending 4 feet above the ground. The location monument is set inside the northeast corner of the claim, approximately 3.5 feet west of the East line and 3.5 feet south of the North line of the claim.

The claim is 1,320 feet or less in the North South direction and 660 feet or less in the East West direction and more particularly described as follows:

Commencing at a 1939 GLO brass cap at the northwest corner of said section 19, thence N88°59'39"E a distance of 4,518.62 feet along the north line of section 19 thence S00°00'00"E a distance of 3,809.26 feet to a post, the location monument, thence N45°00'00"E a distance of 5.00 feet to a post at the northeast corner of the claim and THE POINT OF BEGINNING; thence S88°26'17"W a distance of 660.00 feet to a post; thence S01°31'02"W a distance of 1,308.68 feet to a post; thence N88°36'07"E a distance of 660.00 feet to a post; thence N01°30'46"E a distance of 1,310.56 feet to THE POINT OF BEGINNING. Said claim has an area of 19.82 Acres+/-more or less.

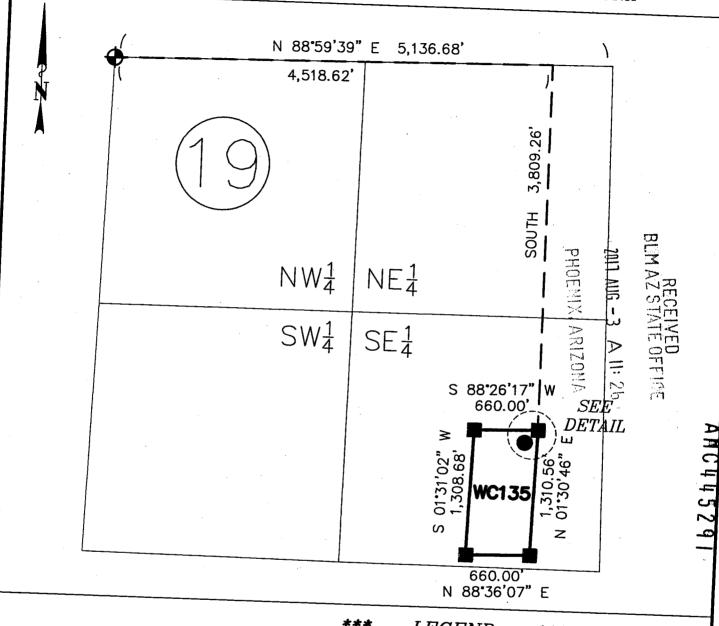
The undersigned agent claims the ground as described above and set forth on the attached map of White Cliffs 135 in Section 19, Township 9 South, Range 18 East of the Gila and Salt River Meridian.

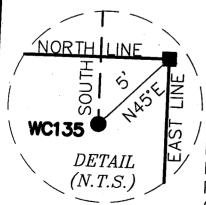
PLACER MINING CLAIM

MAMMOTH MINING DISTRICT, PINAL COUNTY, ARIZONA

LOCATED IN THE SE<sup>1</sup><sub>4</sub>, OF SECTION 19, TOWNSHIP 9 SOUTH, RANGE 18

EAST OF THE GILA AND SALT RIVER MERIDIAN, ARIZONA






- \*\*\* LEGEND \*\*\*
- LOCATION MONUMENT 1.5"X1.5" POST WITH PLASTIC BOTTLE ATTACHED CONTAINING THE LOCATION NOTICE
- 1.5"X1.5" WOOD POST
- 1939 GLO BRASS CAP NW CORNER SECTION 19

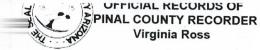
CLAIM ACREAGE = 19.82+/- ACRES

LOCATOR
PHOENIX CEMENT COMPANY
P.O. BOX 428
CLARKDALE, ARIZONA 86324

SCALE: 1" = 1000"







DATE/TIME:

04/17/2019 1700

FEE:

\$9.00

PAGES:

2

FEE NUMBER:

2019-028802

#### **Amended Notice of Mining Location – Placer Claim**

Notice is hereby given that the **WHITE CLIFFS 136** placer mining claim has been located by Phoenix Cement Company, a Division of the Salt River Pima Maricopa Indian Community, a Federally-recognized Indian Tribe, doing business as Salt River Materials Group, whose current mailing address is: P.O. Box 428, Clarkdale, AZ 86324.

The claim is located in the Mammoth Mining District, Pinal County, Arizona, and lies within a portion of Lot 14 of Section 19, Township 9 South, Range 18 East of the Gila and Salt River Meridian. The course of the claim is North to South.

The claim is marked by five substantial posts; one post at the location monument and one post at each corner. All monuments are appropriately labeled 1 ½" x 1 ½" wood posts extending 4 feet above the ground. The location monument is set inside the northwest corner of the claim, approximately 3.5 feet east of the West line and 3.5 feet south of the North line of the claim.

The is claim described as follows:

Commencing at a 1939 GLO brass cap at the northwest corner of said section 19; thence N88°59'39"E a distance of 4,539.01 feet along the north line of section 19; thence S00°00'00"E a distance of 3,945.88 feet to a post, the location monument; thence N45°00'00"W a distance of 5.00 feet to a post at the northwest corner of the claim and THE POINT OF BEGINNING; thence N89°55'09"E a distance of 663.35 feet to a post; thence S00°53'55"E a distance of 1,317.46 feet to a brass cap; thence N89°50'23"W a distance of 673.42 feet to a post; thence N00°27'43"W a distance of 1,314.52 feet to THE POINT OF BEGINNING. Said claim has an area of 20.17 acres, half of the area according to the official plat(s) of the survey(s) of the said land(s), on file with the BLM.

This amended location is made for the purpose of correcting any defects which may exist in the original location or record thereof, hereby waiving no rights acquired under and by virtue of said original location. The original location notice is recorded in the Official Records of Pinal County Arizona, and filed with the Bureau of Land Management Arizona State Office as follows:

Claim Name
White Cliffs 136

Date

5/30/2017

<u>Pinal County Fee #</u> 2017-057857

BLM AMC # AMC 445292

The undersigned agent claims the ground as described above and set forth on the attached map of White Cliffs 136 in Section 19, Township 9 South, Range 18 East of the Gila and Salt River Meridian.

Located and posted on the ground this \_

2 | 5 † day of March, 2019.

Martin T. Etcheverry, RLS (Agent)

RECEIVED AZ STATE OFFI

Locator

Phoenix Cement Company (Owner)

ARIZONA

3: 2°

AMENDED PLACER MINING CLAIM

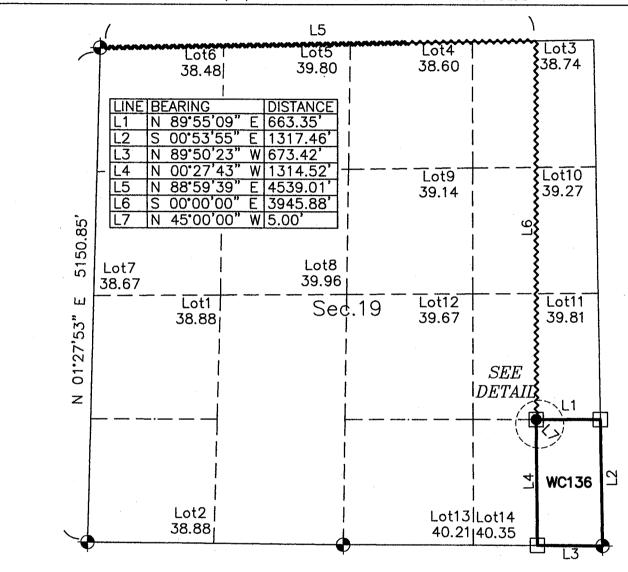
MAMMOTH MINING DISTRICT, PINAL COUNTY, ARIZONA LOCATED IN A PORTION OF LOT 14 OF SECTION 19, TOWNSHIP 9 SOUTH, RANGE 18 EAST OF THE GILA AND SALT RIVER MERIDIAN, ARIZONA

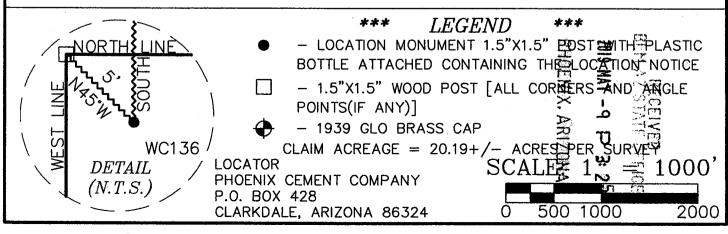
Original Claim Information:

Claim Name
White Cliffs 136

<u>Date</u> 5/30/2017 Pinal County Fee # 2017-057857

BLM AMC # AMC 445292





# Notice of Mining Location - Placer Claim

Notice is hereby given that the **WHITE CLIFFS 136** placer mining claim has been located by Phoenix Cement Company, a Division of the Salt River Pima Maricopa Indian Community, a Federally-recognized Indian Tribe, doing business as Salt River Materials Group, whose current mailing address is: P.O. Box 428, Clarkdale, AZ 86324.

The claim is located in the Mammoth Mining District, Pinal County, Arizona, and lies within the southeast quarter of Section 19, Township 9 South, Range 18 East of the Gila and Salt River Meridian. The course of the claim is North to South.

The claim is marked by five substantial posts; one post at the location monument and one post at each corner. All monuments are appropriately labeled  $1\,\%$ " x  $1\,\%$ " wood posts extending 4 feet above the ground. The location monument is set inside the northwest corner of the claim, approximately 3.5 feet east of the West line and 3.5 feet south of the North line of the claim.

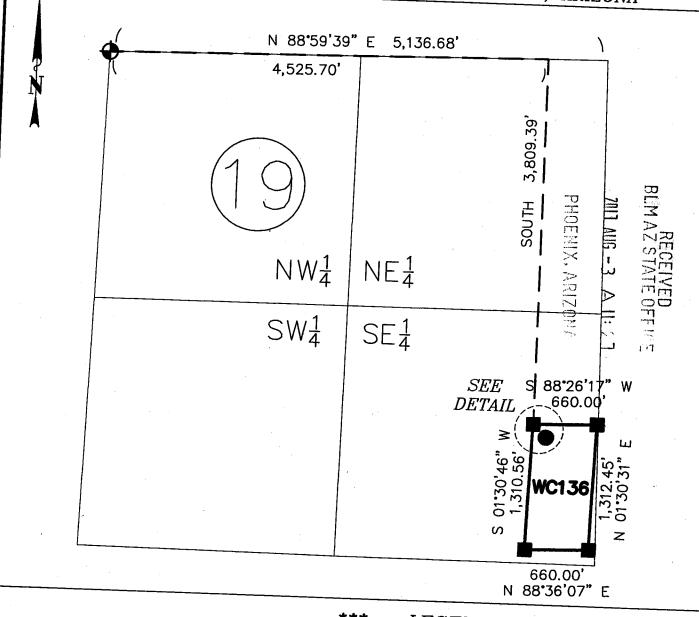
The claim is 1,320 feet or less in the North South direction and 660 feet or less in the East West direction and more particularly described as follows:

Commencing at a 1939 GLO brass cap at the northwest corner of said section 19, thence N88°59'39"E a distance of 4,525.70 feet along the north line of section 19 thence S00°00'00"E a distance of 3,809.39 feet to a post, the location monument, thence N45°00'00"W a distance of 5.00 feet to a post at the northwest corner of the claim and THE POINT OF BEGINNING; thence S01°30'46"W a distance of 1,310.56 feet to a post; thence N88°36'07"E a distance of 660.00 feet to a post; thence N01°30'31"E a distance of 1,312.45 feet to a post; thence S88°26'17"W a distance of 660.00 feet to THE POINT OF BEGINNING. Said claim has an area of 19.84 Acres+/-more or less.

The undersigned agent claims the ground as described above and set forth on the attached map of White Cliffs 136 in Section 19, Township 9 South, Range 18 East of the Gila and Salt River Meridian.

Located and posted on the ground this day of May, 2017	7	2017	BLM
Phoenix Cement Company (Owner)  Martin T. Etcheverry, RLS (Agent)	APIZONA APIZONA	AUG A II: 2	RECEIVED AZ STATE OFFIC

PLACER MINING CLAIM
MAMMOTH MINING DISTRICT, PINAL COUNTY, ARIZONA
LOCATED IN THE SE4, OF SECTION 19, TOWNSHIP 9 SOUTH, RANGE 18
EAST OF THE GILA AND SALT RIVER MERIDIAN, ARIZONA






- LOCATION MONUMENT 1.5"X1.5" POST WITH PLASTIC BOTTLE ATTACHED CONTAINING THE LOCATION NOTICE
- - 1.5"X1.5" WOOD POST
- → 1939 GLO BRASS CAP NW CORNER SECTION 19

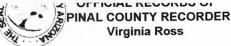
CLAIM ACREAGE = 19.84+/- ACRES

LOCATOR
PHOENIX CEMENT COMPANY
P.O. BOX 428
CLARKDALE, ARIZONA 86324

SCALE: 1" = 1000"







DATE/TIME:

04/17/2019 1700

FEE:

\$9.00

PAGES:

2

FEE NUMBER:

2019-028803

#### **Amended Notice of Mining Location – Placer Claim**

Notice is hereby given that the **WHITE CLIFFS 137** placer mining claim has been located by Phoenix Cement Company, a Division of the Salt River Pima Maricopa Indian Community, a Federally-recognized Indian Tribe, doing business as Salt River Materials Group, whose current mailing address is: P.O. Box 428, Clarkdale, AZ 86324.

The claim is located in the Mammoth Mining District, Pinal County, Arizona, and lies within a portion of Lot 4 of Section 20, Township 9 South, Range 18 East of the Gila and Salt River Meridian. The course of the claim is North to South.

The claim is marked by five substantial posts; one post at the location monument and one post at each corner. All monuments are appropriately labeled 1 ½" x 1 ½" wood posts extending 4 feet above the ground. The location monument is set inside the northeast corner of the claim, approximately 3.5 feet west of the East line and 3.5 feet south of the North line of the claim.

The claim is described as follows:

Commencing at a 1939 GLO brass cap at the southwest corner of said section 20; thence N89°20'46"E a distance of 679.45 feet along the south line of section 20; thence N00°00'00"W a distance of 1,504.81 feet to a post, the location monument; thence N45°00'00"E a distance of 5.00 feet to a post at the northeast corner of the claim and THE POINT OF BEGINNING; thence S01°05'08"E a distance of 1,508.25 feet to a post; thence S89°20'46"W a distance of 711.56 feet to a brass cap, thence N00°53'55"W a distance of 1,506.59 feet to a post thence N89°12'50"E a distance of 706.63 feet to THE POINT OF BEGINNING. Said claim has an area of 24.86 acres, half of the area according to the official plat(s) of the survey(s) of the said land(s), on file with the BLM.

This amended location is made for the purpose of correcting any defects which may exist in the original location or record thereof, hereby waiving no rights acquired under and by virtue of said original location. The original location notice is recorded in the Official Records of Pinal County Arizona, and filed with the Bureau of Land Management Arizona State Office as follows:

Claim Name
White Cliffs 137

<u>Date</u> 6/2/2017

<u>Pinal County Fee #</u> 2017-057858

BLM AMC # AMC 445293

The undersigned agent claims the ground as described above and set forth on the attached map of White Cliffs 137 in Section 20, Township 9 South, Range 18 East of the Gila and Salt River Meridian.

Located and posted on the ground this 2157

day of March, 2019.

MAY SING

Locator

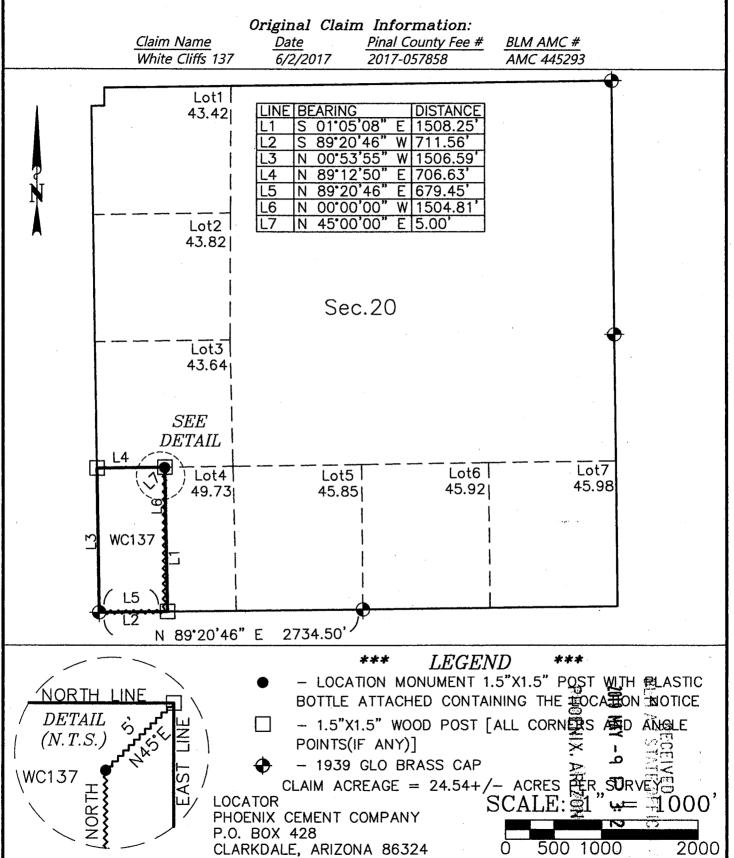
Phoenix Cement Company (Owner)

Martin T. Etcheverry, RLS Agen

D 3: 25

AMENDED PLACER MINING CLAIM

MAMMOTH MINING DISTRICT, PINAL COUNTY, ARIZONA LOCATED IN A PORTION OF LOT 4 OF SECTION 20, TOWNSHIP 9 SOUTH, RANGE 18 EAST OF THE GILA AND SALT RIVER MERIDIAN, ARIZONA



# Notice of Mining Location - Placer Claim

Notice is hereby given that the **WHITE CLIFFS 137** placer mining claim has been located by Phoenix Cement Company, a Division of the Salt River Pima Maricopa Indian Community, a Federally-recognized Indian Tribe, doing business as Salt River Materials Group, whose current mailing address is: P.O. Box 428, Clarkdale, AZ 86324.

The claim is located in the Mammoth Mining District, Pinal County, Arizona, and lies within the southeast quarter of Section 19 and the southwest quarter of Section 20, Township 9 South, Range 18 East of the Gila and Salt River Meridian. The course of the claim is North to South.

The claim is marked by five substantial posts; one post at the location monument and one post at each corner. All monuments are appropriately labeled 1 % x 1 % wood posts extending 4 feet above the ground. The location monument is set inside the northeast corner of the claim, approximately 3.5 feet west of the East line and 3.5 feet south of the North line of the claim.

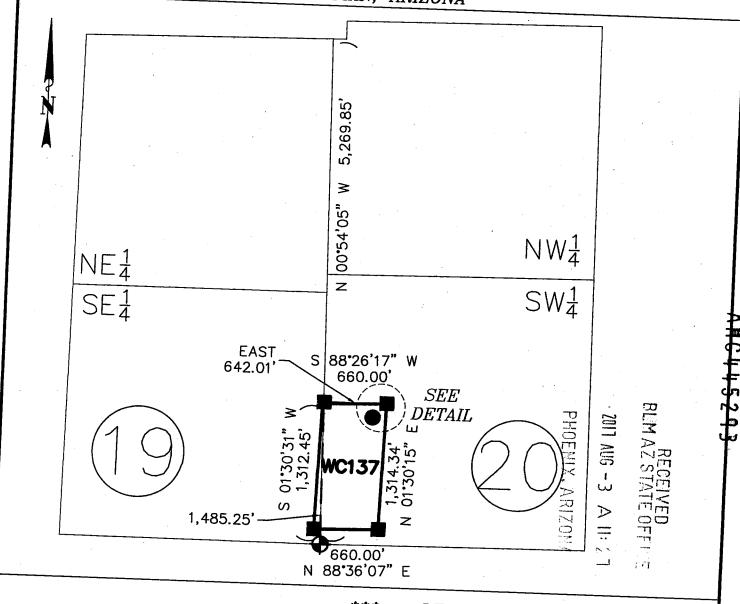
The claim is 1,320 feet or less in the North South direction and 660 feet or less in the East West direction and more particularly described as follows:

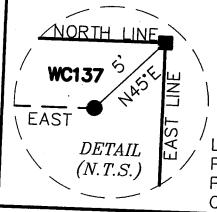
Commencing at a 1939 GLO brass cap at the southwest corner of said section 20, thence N00°54'05"W a distance of 1,485.25 feet along the west line of section 20 thence N90°00'00"E a distance of 642.01 feet to a post, the location monument, thence N45°00'00"E a distance of 5.00 feet to a post at the northeast corner of the claim and THE POINT OF BEGINNING; thence S88°26'17"W a distance of 660.00 feet to a post; thence S01°30'31"W a distance of 1,312.45 feet to a post; thence N88°36'07"E a distance of 660.00 feet to a post; thence N01°30'15"E a distance of 1,314.34 feet to THE POINT OF BEGINNING. Said claim has an area of 19.87 Acres+/-more or less.

The undersigned agent claims the ground as described above and set forth on the attached map of White Cliffs 137 in Section 19 and Section 20, Township 9 South, Range 18 East of the Gila and Salt River Meridian.

Located and posted on the ground this	2 hg day of June, 2017	PHOENIX.	2011 AUG -	LM AZ SI
Locator Phoenix Cement Company (Owner)	Martin T. Etcheverry, RLS (Agent)	) Rex	3 1:2	ATE OFF

PLACER MINING CLAIM MAMMOTH MINING DISTRICT, PINAL COUNTY, ARIZONA LOCATED IN THE SEA OF SECTION 19 AND THE SWA, OF SECTION 20, TOWNSHIP 9 SOUTH, RANGE 18 EAST OF THE GILA AND SALT RIVER MERIDIAN, ARIZONA





- **LEGEND** - LOCATION MONUMENT 1.5"X1.5" POST WITH PLASTIC BOTTLE ATTACHED CONTAINING THE LOCATION NOTICE
- 1.5"X1.5" WOOD POST
- 1939 GLO BRASS CAP SW CORNER SECTION 20

CLAIM ACREAGE = 19.87+/- ACRES

LOCATOR PHOENIX CEMENT COMPANY P.O. BOX 428

CLARKDALE, ARIZONA 86324

SCALE: 1" = 1000'500 1000 2000



DATE/TIME:

04/17/2019 1700

FEE:

\$9.00

2

PAGES: FEE NUMBER:

2019-028804

#### **Amended Notice of Mining Location – Placer Claim**

Notice is hereby given that the WHITE CLIFFS 138 placer mining claim has been located by Phoenix Cement Company, a Division of the Salt River Pima Maricopa Indian Community, a Federallyrecognized Indian Tribe, doing business as Salt River Materials Group, whose current mailing address is: P.O. Box 428, Clarkdale, AZ 86324.

The claim is located in the Mammoth Mining District, Pinal County, Arizona, and lies within a portion of Lot 4 of Section 20, Township 9 South, Range 18 East of the Gila and Salt River Meridian. The course of the claim is North to South.

The claim is marked by five substantial posts; one post at the location monument and one post at each corner. All monuments are appropriately labeled 1 ½" x 1 ½" wood posts extending 4 feet above the ground. The location monument is set inside the northwest corner of the claim, approximately 3.5 feet east of the West line and 3.5 feet south of the North line of the claim.

The is claim described as follows:

Commencing at a 1939 GLO brass cap at the southwest corner of said section 20; thence N89°20'46"E a distance of 686.52 feet along the west line of section 20; thence N00°00'00"W a distance of 1,504.73 feet to a post, the location monument; thence N45°00'00"W a distance of 5.00 feet to a post at the northeast corner of the claim and THE POINT OF BEGINNING; thence N89°12'50"E a distance of 705.86 feet to a post; thence S01°16'20"E a distance of 1,509.93 feet to a post; thence S89°20'46"W a distance of 710.79 feet to a post; thence N01°05'08"W a distance of 1,508.25 feet to THE POINT OF BEGINNING. Said claim has an area of 24.86 acres, half of the area according to the official plat(s) of the survey(s) of the said land(s), on file with the BLM.

This amended location is made for the purpose of correcting any defects which may exist in the original location or record thereof, hereby waiving no rights acquired under and by virtue of said original location. The original location notice is recorded in the Official Records of Pinal County Arizona, and filed with the Bureau of Land Management Arizona State Office as follows:

Claim Name Date White Cliffs 138

Pinal County Fee # 6/2/2017 2017-057859

BLM AMC# AMC 445294

The undersigned agent claims the ground as described above and set forth on the attached map of White Cliffs 138 in Section 20, Township 9 South, Range 18 East of the Gila and Salt River Meridian.

Located and posted on the ground this 2151 day of March, 2019.

Locator

Phoenix Cement Company (Owner)

Martin T. Etcheverry, RLS (Agent)

### HITE CLIFFS 13

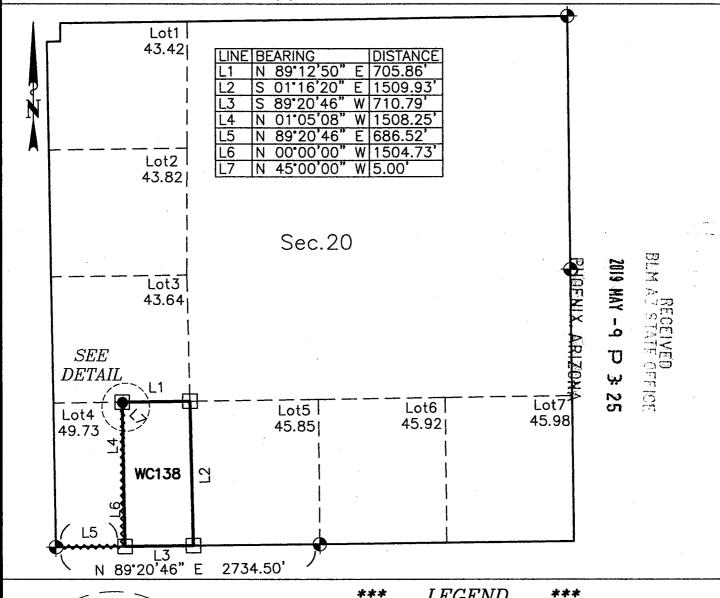
AMENDED PLACER MINING CLAIM

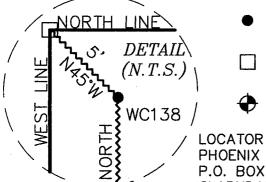
MAMMOTH MINING DISTRICT, PINAL COUNTY, ARIZONA LOCATED IN A PORTION OF LOT 4 OF SECTION 20, TOWNSHIP 9 SOUTH, RANGE 18 EAST OF THE GILA AND SALT RIVER MERIDIAN, ARIZONA

Original Claim Information:

 Claim Name
 Date
 Pinal County Fee #
 BLM AMC #

 White Cliffs 138
 6/2/2017
 2017-057859
 AMC 445294



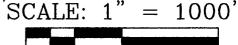


# \*\*\* LEGEND \*\*\* - LOCATION MONUMENT 1.5"X1.5" POST WITH PLASTIC BOTTLE ATTACHED CONTAINING THE LOCATION NOTICE

- 1.5"X1.5" WOOD POST [ALL CORNERS AND ANGLE POINTS(IF ANY)]
- 1939 GLO BRASS CAP

CLAIM ACREAGE = 24.54+/- ACRES PER, SURVEY

PHOENIX CEMENT COMPANY P.O. BOX 428 CLARKDALE, ARIZONA 86324



2000

500 1000

## Notice of Mining Location - Placer Claim

Notice is hereby given that the **WHITE CLIFFS 138** placer mining claim has been located by Phoenix Cement Company, a Division of the Salt River Pima Maricopa Indian Community, a Federally-recognized Indian Tribe, doing business as Salt River Materials Group, whose current mailing address is: P.O. Box 428, Clarkdale, AZ 86324.

The claim is located in the Mammoth Mining District, Pinal County, Arizona, and lies within the southwest quarter of Section 20, Township 9 South, Range 18 East of the Gila and Salt River Meridian. The course of the claim is North to South.

The claim is marked by five substantial posts; one post at the location monument and one post at each corner. All monuments are appropriately labeled  $1\,\%$ " x  $1\,\%$ " wood posts extending 4 feet above the ground. The location monument is set inside the northwest corner of the claim, approximately 3.5 feet east of the West line and 3.5 feet south of the North line of the claim.

The claim is 1,320 feet or less in the North South direction and 660 feet or less in the East West direction and more particularly described as follows:

Commencing at a 1939 GLO brass cap at the southwest corner of said section 20, thence N00°54'05"W a distance of 1,485.25 feet along the west line of section 20 thence N90°00'00"E a distance of 649.09 feet to a post, the location monument, thence N45°00'00"W a distance of 5.00 feet to a post at the northwest corner of the claim and THE POINT OF BEGINNING; thence S01°30'15"W a distance of 1,314.34 feet to a post; thence N88°36'07"E a distance of 660.00 feet to a post; thence N01°30'00"E a distance of 1,316.23 feet to a post; thence S88°26'17"W a distance of 660.00 feet to THE POINT OF BEGINNING. Said claim has an area of 19.90 Acres+/-more or less.

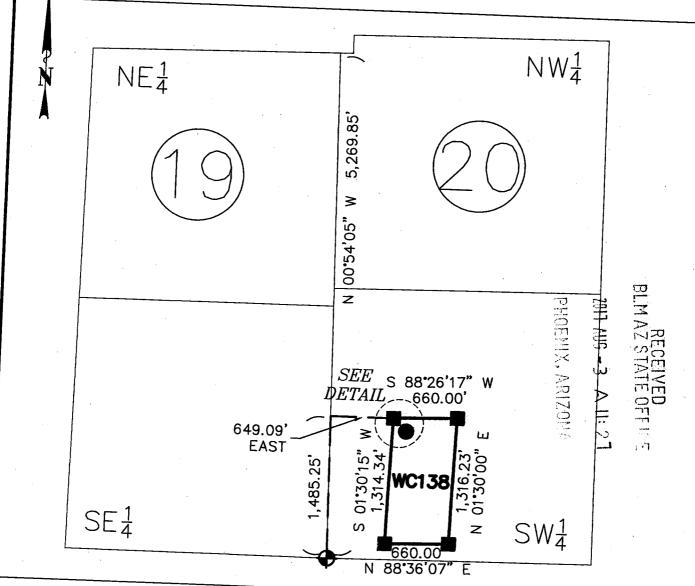
### WHITE CLIFFS 138

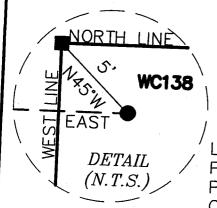
PLACER MINING CLAIM

MAMMOTH MINING DISTRICT, PINAL COUNTY, ARIZONA

LOCATED IN THE SW4, OF SECTION 20, TOWNSHIP 9 SOUTH, RANGE 18

EAST OF THE GILA AND SALT RIVER MERIDIAN, ARIZONA





- LOCATION MONUMENT 1.5"X1.5" POST WITH PLASTIC BOTTLE ATTACHED CONTAINING THE LOCATION NOTICE
- - 1.5"X1.5" WOOD POST
- → 1939 GLO BRASS CAP SW CORNER SECTION 20

CLAIM ACREAGE = 19.90+/- ACRES

LOCATOR
PHOENIX CEMENT COMPANY
P.O. BOX 428
CLARKDALE, ARIZONA 86324

SCALE: 1" = 1000'

0 500 1000 2000





DATE/TIME:

04/17/2019 1700

FEE:

\$9.00

PAGES:

2

FEE NUMBER:

2019-028805

#### Amended Notice of Mining Location - Placer Claim

Notice is hereby given that the **WHITE CLIFFS 139** placer mining claim has been located by Phoenix Cement Company, a Division of the Salt River Pima Maricopa Indian Community, a Federally-recognized Indian Tribe, doing business as Salt River Materials Group, whose current mailing address is: P.O. Box 428, Clarkdale, AZ 86324.

The claim is located in the Mammoth Mining District, Pinal County, Arizona, and lies within a portion of Lot 5 of Section 20, Township 9 South, Range 18 East of the Gila and Salt River Meridian. The course of the claim is North to South.

The claim is marked by five substantial posts; one post at the location monument and one post at each corner. All monuments are appropriately labeled 1 ½" x 1 ½" wood posts extending 4 feet above the ground. The location monument is set inside the northeast corner of the claim, approximately 3.5 feet west of the East line and 3.5 feet south of the North line of the claim.

The claim is described as follows:

Commencing at a 1939 GLO brass cap at the southwest corner of said section 20; thence N89°20'46"E a distance of 2,051.55 feet along the south line of section 20; thence N00°00'00"W a distance of 1,507.98 feet to a post, the location monument; thence N45°00'00"E a distance of 5.00 feet to a post at the northeast corner of the claim and THE POINT OF BEGINNING; thence S00°53'49"E a distance of 1,511.39 feet to a post; thence S89°20'46"W a distance of 656.40 feet to a post; thence N01°16'20"W a distance of 1,509.93 feet to a post; thence N89°12'50"E a distance of 666.29 feet to THE POINT OF BEGINNING. Said claim has an area of 22.93 acres, half of the area according to the official plat(s) of the survey(s) of the said land(s), on file with the BLM.

This amended location is made for the purpose of correcting any defects which may exist in the original location or record thereof, hereby waiving no rights acquired under and by virtue of said original location. The original location notice is recorded in the Official Records of Pinal County Arizona, and filed with the Bureau of Land Management Arizona State Office as follows:

Claim Name Date Pinal County Fee # 2017-057860

White Cliffs 139 6/2/2017 2017-057860 AMC 445295

The undersigned agent claims the ground as described above and set forth on the attached map of White Cliffs 139 in Section 20, Township 9 South, Range 18 East of the Gila and Salt River Meridian.

Located and posted on the ground this 215t day of March, 2019.

Locator

Phoenix Cement Company (Owner)

Martin T. Etcheverry, RLS (Agent)

BLM AMC#

M AZ STATE OFFI

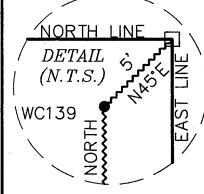
### CLIFFS 135

ENDED PLACER MINING CLA

MAMMOTH MINING DISTRICT, PINAL COUNTY, ARIZONA LOCATED IN A PORTION OF LOT 5 OF SECTION 20, TOWNSHIP 9 SOUTH, RANGE 18 EAST OF THE GILA AND SALT RIVER MERIDIAN, ARIZONA

Original Claim Information:

Claim Name Pinal County Fee # BLM AMC # Date White Cliffs 139 6/2/2017 2017-057860 AMC 445295 Lot1 43.421 BEARING DISTANCE S 00'53'49" 1511.39 89'20'46" W 656.40' 01°16'20" W 1509.93 89"12"50" E 666.29 89'20'46" E 2051.55 L5 00,00,00 W 1507.98 Lot2 45'00'00" E | 5.00' 43.821 Sec.20 Lot3 43.64 SEE **DETAIL** Lot6 Lot5 Lot4 45.98 45.921 45.851 49.73 WC139 **L**5 N 89°20'46" E 2734.50 \*\*\* \*\*\* LEGEND- LOCATION MONUMENT 1.5"X1.5" POST WITH PLASTIC NORTH LINE BOTTLE ATTACHED CONTAINING THE LOCATION NOTICE



- 1.5"X1.5" WOOD POST [ALL CORNERS AND ANGLE POINTS(IF ANY)]
- 1939 GLO BRASS CAP

CLAIM ACREAGE = 22.93+/- ACRES PER SURVEY

LOCATOR PHOENIX CEMENT COMPANY P.O. BOX 428

CLARKDALE, ARIZONA 86324

= 1000'

500 1000 2000

### Notice of Mining Location - Placer Claim

Notice is hereby given that the **WHITE CLIFFS 139** placer mining claim has been located by Phoenix Cement Company, a Division of the Salt River Pima Maricopa Indian Community, a Federally-recognized Indian Tribe, doing business as Salt River Materials Group, whose current mailing address is: P.O. Box 428, Clarkdale, AZ 86324.

The claim is located in the Mammoth Mining District, Pinal County, Arizona, and lies within the southwest quarter of Section 20, Township 9 South, Range 18 East of the Gila and Salt River Meridian. The course of the claim is North to South.

The claim is marked by five substantial posts; one post at the location monument and one post at each corner. All monuments are appropriately labeled  $1\,\%$ " x  $1\,\%$ " wood posts extending 4 feet above the ground. The location monument is set inside the northeast corner of the claim, approximately 3.5 feet west of the East line and 3.5 feet south of the North line of the claim.

The claim is 1,320 feet or less in the North South direction and 660 feet or less in the East West direction and more particularly described as follows:

Commencing at a 1939 GLO brass cap at the southwest corner of said section 20, thence N00°54'05"W a distance of 1,521.24 feet along the west line of section 20 thence N90°00'00"E a distance of 1,962.09 feet to a post, the location monument, thence N45°00'00"E a distance of 5.00 feet to a post at the northeast corner of the claim and THE POINT OF BEGINNING; thence S88°26'17"W a distance of 660.00 feet to a post; thence S01°30'00"W a distance of 1,316.23 feet to a post; thence N88°36'07"E a distance of 660.00 feet to a post; thence N01°29'44"E a distance of 1,318.11 feet to THE POINT OF BEGINNING. Said claim has an area of 19.93 Acres+/-more or less.

The undersigned agent claims the ground as described above and set forth on the attached map of White Cliffs 139 in Section 20, Township 9 South, Range 18 East of the Gila and Salto River Meridian.

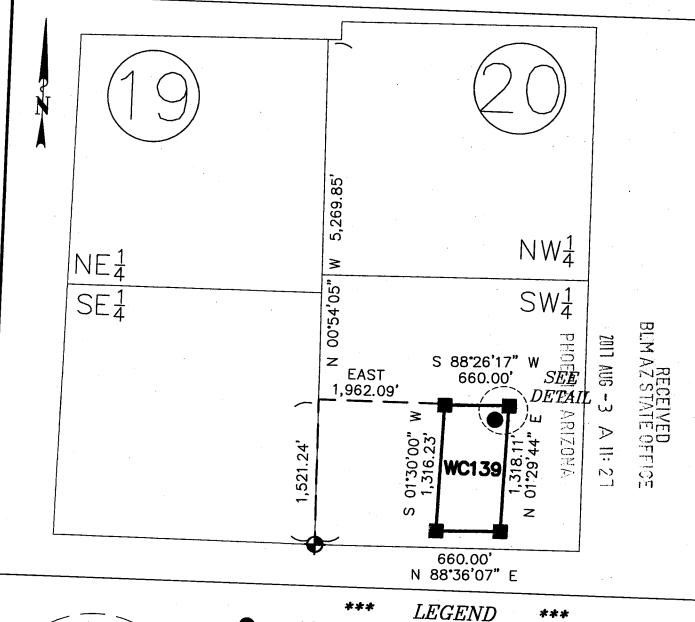
### WHITE CLIFFS 139

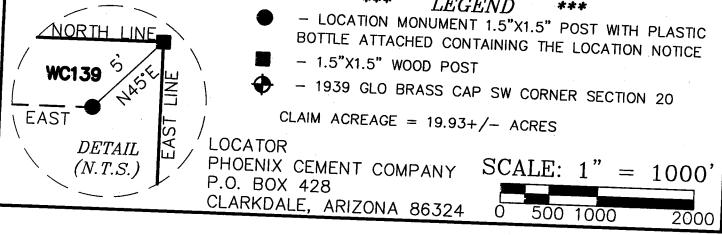
PLACER MINING CLAIM

MAMMOTH MINING DISTRICT, PINAL COUNTY, ARIZONA

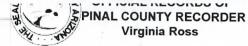
LOCATED IN THE SW4, OF SECTION 20, TOWNSHIP 9 SOUTH, RANGE 18

EAST OF THE GILA AND SALT RIVER MERIDIAN, ARIZONA









DATE/TIME:

04/17/2019 1700

FEE:

\$9.00

PAGES:

2

FEE NUMBER:

2019-028806

#### Amended Notice of Mining Location - Placer Claim

Notice is hereby given that the WHITE CLIFFS 140 placer mining claim has been located by Phoenix Cement Company, a Division of the Salt River Pima Maricopa Indian Community, a Federallyrecognized Indian Tribe, doing business as Salt River Materials Group, whose current mailing address is: P.O. Box 428, Clarkdale, AZ 86324.

The claim is located in the Mammoth Mining District, Pinal County, Arizona, and lies within a portion of Lot 5 of Section 20, Township 9 South, Range 18 East of the Gila and Salt River Meridian. The course of the claim is North to South.

The claim is marked by five substantial posts; one post at the location monument and one post at each corner. All monuments are appropriately labeled 1 ½" x 1 ½" wood posts extending 4 feet above the ground. The location monument is set inside the northwest corner of the claim, approximately 3.5 feet east of the West line and 3.5 feet south of the North line of the claim.

The is claim described as follows:

Commencing at a 1939 GLO brass cap at the southwest corner of said section 20; thence N89°20'46"E a distance of 2,058.62 feet along the west line of section 20; thence N00°00'00"W a distance of 1,507.90 feet to a post, the location monument; thence N45°00'00"W a distance of 5.00 feet to a post at the northwest corner of the claim and THE POINT OF BEGINNING; thence N89°12'50"E a distance of 665.63 feet to a post; thence S00°31'18"E a distance of 1,512.92 feet to a brass cap; thence S89°20'46"W a distance of 655.72 feet to a post; thence N00°53'49"W a distance of 1,511.39 feet to THE POINT OF BEGINNING. Said claim has an area of 22.92 acres, half of the area according to the official plat(s) of the survey(s) of the said land(s), on file with the BLM.

This amended location is made for the purpose of correcting any defects which may exist in the original location or record thereof, hereby waiving no rights acquired under and by virtue of said original location. The original location notice is recorded in the Official Records of Pinal County Arizona, and filed with the Bureau of Land Management Arizona State Office as follows:

Claim Name Pinal County Fee # BLM AMC # Date AMC 445296 White Cliffs 140 6/2/2017 2017-057861

The undersigned agent claims the ground as described above and set forth on the attached map of White

The undersigned agent claims the ground as described above and set form on the Cliffs 140 in Section 20, Township 9 South, Range 18 East of the Gila and Salt River Meridian.

Located and posted on the ground this 2157 day of March, 2019.

Locator

Phoenix Cement Company (Owner)

Martin T. Etcheverry, RLS (Agent)

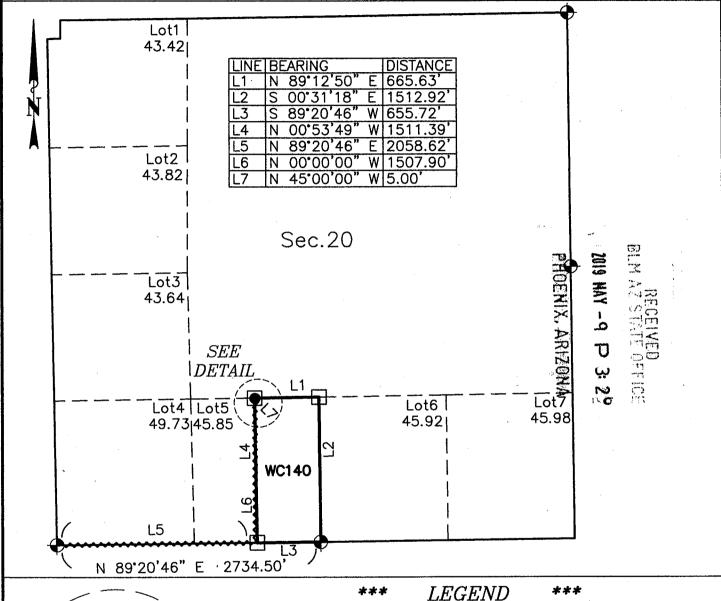
#### CLIFFS 140 DED PLACER MINING CLAIM

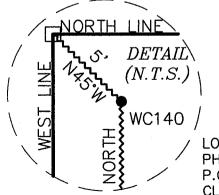
MAMMOTH MINING DISTRICT. PINAL COUNTY, ARIZONA LOCATED IN A PORTION OF LOT 5 OF SECTION 20, TOWNSHIP 9 SOUTH, RANGE 18 EAST OF THE GILA AND SALT RIVER MERIDIAN, ARIZONA

Original Claim Information:

Claim Name White Cliffs 140 Date 6/2/2017 Pinal County Fee # 2017-057861

BLM AMC # AMC 445296





- LOCATION MONUMENT 1.5"X1.5" POST WITH PLASTIC BOTTLE ATTACHED CONTAINING THE LOCATION NOTICE
- 1.5"X1.5" WOOD POST [ALL CORNERS AND ANGLE POINTS(IF ANY)]
- 1939 GLO BRASS CAP

CLAIM ACREAGE = 22.93+/- ACRES PER SURVEY 1000' SCALE:

LOCATOR PHOENIX CEMENT COMPANY P.O. BOX 428 CLARKDALE, ARIZONA 86324

500 1000

2000

## Notice of Mining Location - Placer Claim

Notice is hereby given that the **WHITE CLIFFS 140** placer mining claim has been located by Phoenix Cement Company, a Division of the Salt River Pima Maricopa Indian Community, a Federally-recognized Indian Tribe, doing business as Salt River Materials Group, whose current mailing address is: P.O. Box 428, Clarkdale, AZ 86324.

The claim is located in the Mammoth Mining District, Pinal County, Arizona, and lies within the southwest quarter of Section 20, Township 9 South, Range 18 East of the Gila and Salt River Meridian. The course of the claim is North to South.

The claim is marked by five substantial posts; one post at the location monument and one post at each corner. All monuments are appropriately labeled  $1\,\%$ " x  $1\,\%$ " wood posts extending 4 feet above the ground. The location monument is set inside the northwest corner of the claim, approximately 3.5 feet east of the West line and 3.5 feet south of the North line of the claim.

The claim is 1,320 feet or less in the North South direction and 660 feet or less in the East West direction and more particularly described as follows:

Commencing at a 1939 GLO brass cap at the southwest corner of said section 20, thence N00°54'05"W a distance of 1,521.24 feet along the west line of section 20 thence N90°00'00"E a distance of 1,969.16 feet to a post, the location monument, thence N45°00'00"W a distance of 5.00 feet to a post at the northwest corner of the claim and THE POINT OF BEGINNING; thence S01°29'44"W a distance of 1,318.11 feet to a post; thence N88°36'07"E a distance of 660.00 feet to a post; thence N01°29'29"E a distance of 1,320.00 feet to a post; thence S88°26'17"W a distance of 660.00 feet to THE POINT OF BEGINNING. Said claim has an area of 19.96 Acres+/- more or less.

The undersigned agent claims the ground as described above and set forth on the attached map of White Cliffs 140 in Section 20, Township 9 South, Range 18 East of the Gila and Salt River Meridian.

and it.				Juit
Located and posted on the ground this _	day of June, 2017	10E	2011 A	BLMA
Locator Phoenix Cement Company (Owner)	Martin T. Etcheverry, RLS (Agent)	Lien Zon A	A II: 27	RECEIVED Z STATE OFFICE

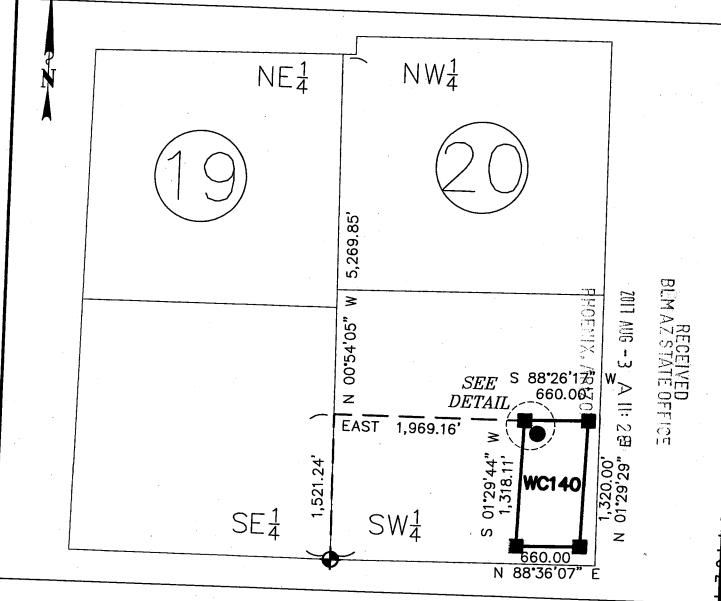
### WHITE CLIFFS 140

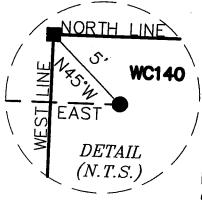
PLACER MINING CLAIM

MAMMOTH MINING DISTRICT, PINAL COUNTY, ARIZONA

LOCATED IN THE SW4, OF SECTION 20, TOWNSHIP 9 SOUTH, RANGE 18

EAST OF THE GILA AND SALT RIVER MERIDIAN, ARIZONA





- LOCATION MONUMENT 1.5"X1.5" POST WITH PLASTIC BOTTLE ATTACHED CONTAINING THE LOCATION NOTICE

- 1.5"X1.5" WOOD POST

- 1939 GLO BRASS CAP SW CORNER SECTION 20

CLAIM ACREAGE = 19.96+/- ACRES

LOCATOR
PHOENIX CEMENT COMPANY
P.O. BOX 428
CLARKDALE, ARIZONA 86324

SCALE: 1" = 1000'

0 500 1000 2000

(1)

When recorded, Mail to: Robert Prouty Phoenix Cement Company P.O. Box 428 Clarkdale, AZ 86324



DATE/TIME:

04/17/2019 1700

FEE:

\$9.00

\_\_\_.

2

PAGES: FEE NUMBER:

2019-028807

#### Amended Notice of Mining Location - Placer Claim

Notice is hereby given that the **WHITE CLIFFS 141** placer mining claim has been located by Phoenix Cement Company, a Division of the Salt River Pima Maricopa Indian Community, a Federally-recognized Indian Tribe, doing business as Salt River Materials Group, whose current mailing address is: P.O. Box 428, Clarkdale, AZ 86324.

The claim is located in the Mammoth Mining District, Pinal County, Arizona, and lies within a portion of Lot 1 of Section 30, Township 9 South, Range 18 East of the Gila and Salt River Meridian. The course of the claim is South to North.

The claim is marked by five substantial posts; one post at the location monument and one post at each corner. All monuments are appropriately labeled 1 ½" x 1 ½" wood posts extending 4 feet above the ground. The location monument is set inside the southeast corner of the claim, approximately 3.5 feet west of the East line and 3.5 feet north of the South line of the claim.

The claim is described as follows:

Commencing at a 1939 GLO brass cap at the northwest corner of said section 30; thence S89°31'06"E a distance of 692.71 feet along the north line of section 30; thence S00°00'00"E a distance of 1,306.22 feet to a post, the location monument; thence S45°00'00"E a distance of 5.00 feet to a post at the southeast corner of the claim and THE POINT OF BEGINNING; thence N89°47'00"W a distance of 662.04 feet to a post; thence N01°29'30"W a distance of 1,313.52 feet to a brass cap; thence S89°31'06"E a distance of 653.34 feet to a post; thence S01°52'33"E a distance of 1,310.79 feet to THE POINT OF BEGINNING. Said claim has an area of 19.45 acres, half of the area according to the official plat(s) of the survey(s) of the said land(s), on file with the BLM.

This amended location is made for the purpose of correcting any defects which may exist in the original location or record thereof, hereby waiving no rights acquired under and by virtue of said original location. The original location notice is recorded in the Official Records of Pinal County Arizona, and filed with the Bureau of Land Management Arizona State Office as follows:

 Claim Name
 Date
 Pinal County Fee #
 BLM AMC #

 White Cliffs 141
 6/1/2017
 2017-057862
 AMC 445297

The undersigned agent claims the ground as described above and set forth on the attached map of White Cliffs 141 in Section 30, Township 9 South, Range 18 East of the Gila and Salt River Median.

Located and posted on the ground this 20 Hz day of March, 2019.

Locator

Phoenix Cement Company (Owner)

Martin T. Etcheverry, RLS (Agent)

-9 P 3: 2
X. ARIZONA

2 5

### CLIFFS 141

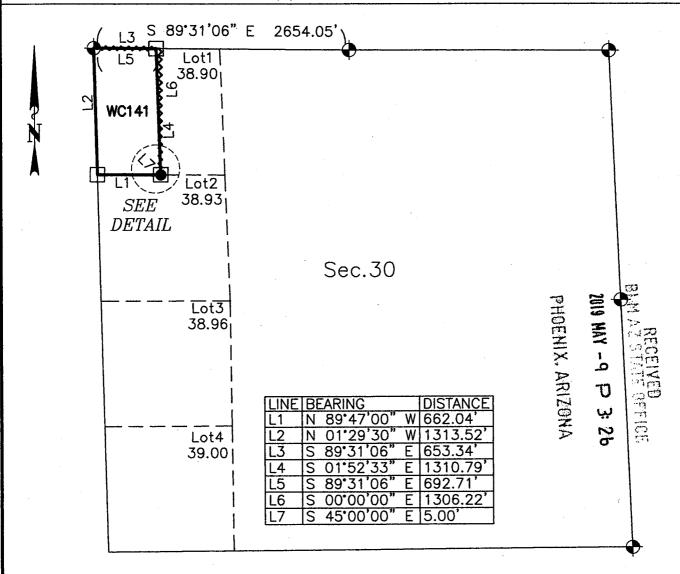
DED PLACER MINING CLAIM

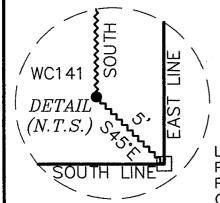
MAMMOTH MINING DISTRICT, PINAL COUNTY, ARIZONA LOCATED IN A PORTION OF LOT 1, SECTION 30, TOWNSHIP 9 SOUTH, RANGE 18 EAST OF THE GILA AND SALT RIVER MERIDIAN, ARIZONA

Original Claim Information:

Claim Name White Cliffs 141 Date 6/1/2017 Pinal County Fee # 2017-057862

BLM AMC # AMC 445297





#### LEGEND

- LOCATION MONUMENT 1.5"X1.5" POST WITH PLASTIC BOTTLE ATTACHED CONTAINING THE LOCATION NOTICE
- 1.5"X1.5" WOOD POST [ALL CORNERS AND ANGLE POINTS(IF ANY)]

500

1000

2000

- 1939 GLO BRASS CAP

CLAIM ACREAGE = 19.80+/- ACRES PER, SURVEY 1000'

SCALE: LOCATOR PHOENIX CEMENT COMPANY

P.O. BOX 428 CLARKDALE, ARIZONA 86324

AM0445297.

When recorded, Mail to: Robert Prouty Phoenix Cement Company P.O. Box 428 Clarkdale, AZ 86324



# OFFICIAL RECORDS OF PINAL COUNTY RECORDER VIRGINIA ROSS

DATE/TIME:

08/14/2017 830

FEE:

\$10.00

PAGES: FEE NUMBER:

2017-057862



### **Notice of Mining Location - Placer Claim**

Notice is hereby given that the **WHITE CLIFFS 141** placer mining claim has been located by Phoenix Cement Company, a Division of the Salt River Pima Maricopa Indian Community, a Federally-recognized Indian Tribe, doing business as Salt River Materials Group, whose current mailing address is: P.O. Box 428, Clarkdale, AZ 86324.

The claim is located in the Mammoth Mining District, Pinal County, Arizona, and lies within the southeast quarter of Section 19 and the northeast quarter of Section 30, Township 9 South, Range 18 East of the Gila and Salt River Meridian. The course of the claim is North to South.

The claim is marked by five substantial posts; one post at the location monument and one post at each corner. All monuments are appropriately labeled  $1\,\%$ " x  $1\,\%$ " wood posts extending 4 feet above the ground. The location monument is set inside the southeast corner of the claim, approximately 3.5 feet west of the East line and 3.5 feet north of the South line of the claim.

The claim is 1,320 feet or less in the North South direction and 660 feet or less in the East West direction and more particularly described as follows:

Commencing at a 1939 GLO brass cap at the north quarter corner of said section 30, thence N89°31'11"W a distance of 1,963.62 feet along the north line of section 30 thence S00°00'00"E a distance of 1,288.16 feet to a post, the location monument, thence S45°00'00"E a distance of 5.00 feet to a post at the southeast corner of the claim and THE POINT OF BEGINNING; thence N01°29'37"W a distance of 1,314.04 feet to a post; thence S88°36'07"W a distance of 660.00 feet to a post; thence S01°29'37"E a distance of 1,313.50 feet to a post; thence N88°38'57"E a distance of 660.00 feet to THE POINT OF BEGINNING. Said claim has an area of 19.91 Acres+/more or less.

The undersigned agent claims the ground as described above and set forth on the attached map of White Cliffs 141 in Section 19 and Section 30, Township 9 South, Range 18 East of the Gila and Salt River Meridian.

Located and posted on the ground this	day of June, 2017	
Locator Phoenix Cement Company (Owner)	Martin T. Etcheverry, RLS (Agent)	ANIZUM

BLM AZ STATE OFFICE

2011 AUG - 3 A 11: 08

PHOENIX, ARIZONA

### WHITE CLIFFS 141

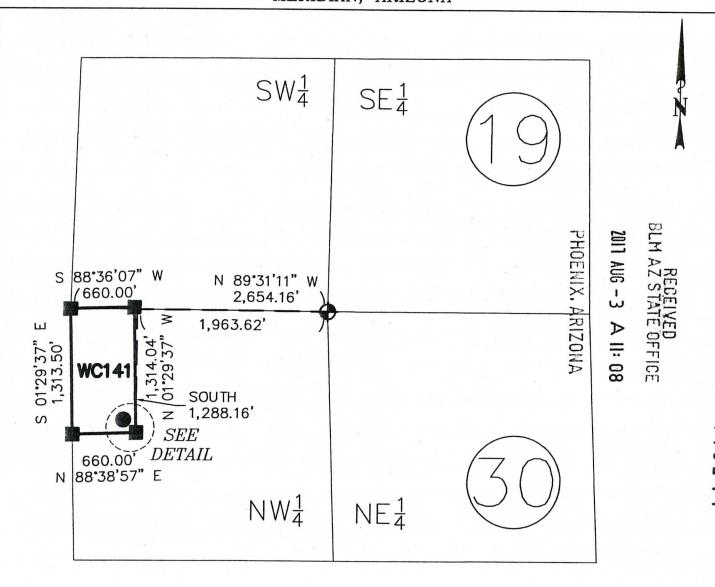
PLACER MINING CLAIM

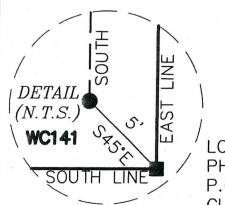
MAMMOTH MINING DISTRICT, PINAL COUNTY, ARIZONA

LOCATED IN THE  $SW_4^1$ , OF SECTION 19, AND  $NW_4^1$ , OF SECTION 30,

TOWNSHIP 9 SOUTH, RANGE 18 EAST OF THE GILA AND SALT RIVER

MERIDIAN, ARIZONA



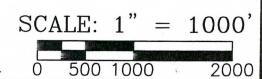


#### \*\*\* LEGEND \*\*\*


- LOCATION MONUMENT 1.5"X1.5" POST WITH PLASTIC BOTTLE ATTACHED CONTAINING THE LOCATION NOTICE
- 1.5"X1.5" WOOD POST
- 1939 GLO BRASS CAP N1/4 CORNER SECTION 30

CLAIM ACREAGE = 19.91+/- ACRES

LOCATOR
PHOENIX CEMENT COMPANY
P.O. BOX 428
CLARKDALE, ARIZONA 86324







DATE/TIME:

04/17/2019 1700

FEE:

\$9.00

PAGES:

2

FEE NUMBER:

2019-028808

#### Notice of Mining Location - Placer Claim

Notice is hereby given that the **WHITE CLIFFS 142** placer mining claim has been located by Phoenix Cement Company, a Division of the Salt River Pima Maricopa Indian Community, a Federally-recognized Indian Tribe, doing business as Salt River Materials Group, whose current mailing address is: P.O. Box 428, Clarkdale, AZ 86324.

The claim is located in the Mammoth Mining District, Pinal County, Arizona, and lies within a portion of Lot 1 of Section 30, Township 9 South, Range 18 East of the Gila and Salt River Meridian. The course of the claim is South to North.

The claim is marked by five substantial posts; one post at the location monument and one post at each corner. All monuments are appropriately labeled 1 ½" x 1 ½" wood posts extending 4 feet above the ground. The location monument is set inside the southwest corner of the claim, approximately 3.5 feet east of the West line and 3.5 feet north of the South line of the claim.

The claim is described as follows:

Commencing at a 1939 GLO brass cap at the north quarter corner of said section 30; thence 89°31'11"W a distance of 1,954.29 feet along the north line of section 30; thence S00°00'00"E a distance of 1,306.12 feet to a post, the location monument; thence S45°00'00"W a distance of 5.00 feet to a post at the southeast corner of the claim and THE POINT OF BEGINNING; thence N01°52'33"W a distance of 1,310.79 feet to a post; thence S89°31'06"E a distance of 654.88 feet to a post; thence S02°15'37"E a distance of 1,308.11 feet to a post; thence N89°47'00"W a distance of 663.55 feet to THE POINT OF BEGINNING. Said claim has an area of 19.45 acres, half of the area according to the official plat(s) of the survey(s) of the said land(s), on file with the BLM.

This amended location is made for the purpose of correcting any defects which may exist in the original location or record thereof, hereby waiving no rights acquired under and by virtue of said original location. The original location notice is recorded in the Official Records of Pinal County Arizona, and filed with the Bureau of Land Management Arizona State Office as follows:

 Claim Name
 Date
 Pinal County Fee #
 BLM AMC #

 White Cliffs 142
 6/1/2017
 2017-057863
 AMC 445298

The undersigned agent claims the ground as described above and set forth on the attached map of White Cliffs 142 in Section 30, Township 9 South, Range 18 East of the Gila and Salt River Meridian.

Located and posted on the ground this 20th day of March, 2019.

Locator Phoenix Cement Company (Owner)

Martin T. Etcheverry, RLS (Agent)

### HITE CLIFFS 142

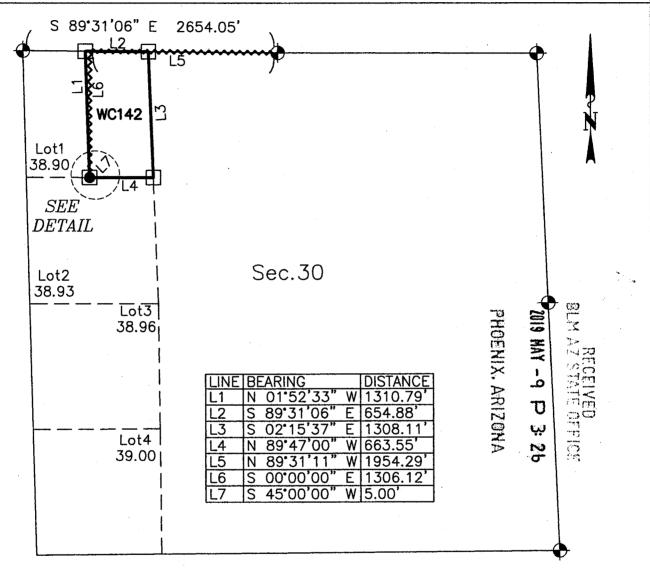
AMENDED PLACER MINING CLAIM

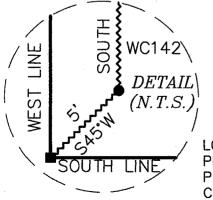
MAMMOTH MINING DISTRICT, PINAL COUNTY, ARIZONA
LOCATED IN A PORTION OF LOT 1, SECTION 30, TOWNSHIP 9 SOUTH, RANGE 18
EAST OF THE GILA AND SALT RIVER MERIDIAN, ARIZONA

Original Claim Information:

Claim Name White Cliffs 142 <u>Date</u> 6/1/2017 Pinal County Fee # 2017-057863

BLM AMC # AMC 445298





#### \*\*\* LEGEND \*\*\*

 LOCATION MONUMENT 1.5"X1.5" POST WITH PLASTIC BOTTLE ATTACHED CONTAINING THE LOCATION NOTICE

500

1000

2000


- - 1.5"X1.5" WOOD POST [ALL CORNERS AND ANGLE POINTS(IF ANY)]
  - 1939 GLO BRASS CAP

CLAIM ACREAGE = 19.80+/- ACRES PER SURVEY

LOCATOR
PHOENIX CEMENT COMPANY
P.O. BOX 428

SCALE: 1" = 1000'

CLARKDALE, ARIZONA 86324



OFFICIAL RECORDS OF PINAL COUNTY RECORDER VIRGINIA ROSS

08/14/2017 830

2017-057863

\$10.00

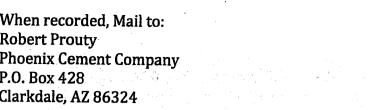
DATE/TIME:

FEE NUMBER:

FEE:

PAGES:

When recorded, Mail to: Robert Prouty **Phoenix Cement Company** P.O. Box 428 Clarkdale, AZ 86324



### Notice of Mining Location - Placer Claim

Notice is hereby given that the WHITE CLIFFS 142 placer mining claim has been located by Phoenix Cement Company, a Division of the Salt River Pima Maricopa Indian Community, a Federally-recognized Indian Tribe, doing business as Salt River Materials Group, whose current mailing address is: P.O. Box 428, Clarkdale, AZ 86324.

The claim is located in the Mammoth Mining District, Pinal County, Arizona, and lies within the southwest quarter of Section 19 and the northwest quarter of Section 30, Township 9 South, Range 18 East of the Gila and Salt River Meridian. The course of the claim is North to South.

The claim is marked by five substantial posts; one post at the location monument and one post at each corner. All monuments are appropriately labeled 1 1/2" x 1 1/2" wood posts extending 4 feet above the ground. The location monument is set inside the southwest corner of the claim, approximately 3.5 feet east of the West line and 3.5 feet north of the South line of the claim.

The claim is 1,320 feet or less in the North South direction and 660 feet or less in the East West direction and more particularly described as follows:

Commencing at a 1939 GLO brass cap at the north quarter corner of said section 30, thence N89°31'11"W a distance of 1,956.55 feet along the north line of section 30 thence S00°00'00"E a distance of 1,288.11 feet to a post, the location monument, thence S45°00'00"W a distance of 5.00 feet to a post at the southwest corner of the claim and THE POINT OF BEGINNING; thence N88°38'57"E a distance of 660.00 feet to a post; thence N01°29'37"W a distance of 1,314.58 feet to a post; thence S88°36'07"W a distance of 660.00 feet to a post; thence S01°29'37"E a distance of 1,314.04 feet to THE POINT OF BEGINNING. Said claim has an area of 19.91 Acres+/more or less.

The undersigned agent claims the ground as described above and set forth on the attached map of White Cliffs 142 in Section 19 and Section 30, Township 9 South, Range 18 East of the Gila and Salt River Meridian.

Located and posted on the ground this _	니와 day of June, 2017	PHOENIX	2017 AUG -	BLM AZ S
Locator Phoenix Cement Company (Owner)	Mater & Edding Martin T. Etcheverry, RLS (Agent)	. ARIZONA	-3 A II: 08	TATE OFFICE

### VHITE CLIFFS 142

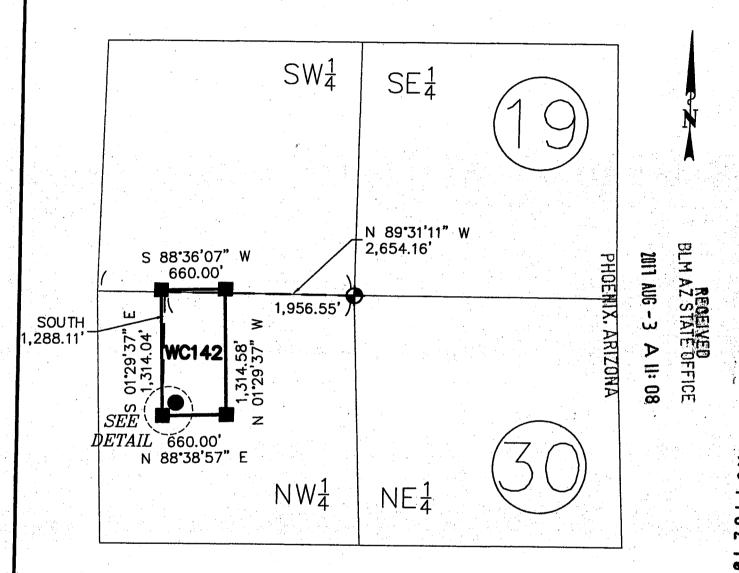
PLACER MINING CLAIM

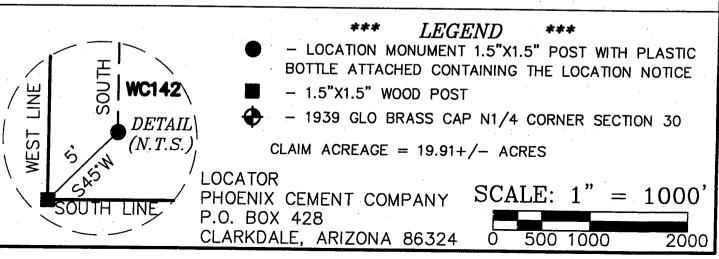
MAMMOTH MINING DISTRICT, PINAL COUNTY, ARIZONA

LOCATED IN THE SW4, OF SECTION 19, AND THE NW4 OF SECTION 30,

TOWNSHIP 9 SOUTH, RANGE 18 EAST OF THE GILA AND SALT RIVER

MERIDIAN, ARIZONA









DATE/TIME:

04/17/2019 1700

FEE:

\$9.00

PAGES:

2

FEE NUMBER:

2019-028809

#### Amended Notice of Mining Location – Placer Claim

Notice is hereby given that the WHITE CLIFFS 143 placer mining claim has been located by Phoenix Cement Company, a Division of the Salt River Pima Maricopa Indian Community, a Federallyrecognized Indian Tribe, doing business as Salt River Materials Group, whose current mailing address is: P.O. Box 428, Clarkdale, AZ 86324.

The claim is located in the Mammoth Mining District, Pinal County, Arizona, and lies within the northwest quarter of Section 30, Township 9 South, Range 18 East of the Gila and Salt River Meridian. The course of the claim is South to North.

The claim is marked by five substantial posts; one post at the location monument and one post at each corner. All monuments are appropriately labeled 1 ½" x 1 ½" wood posts extending 4 feet above the ground. The location monument is set inside the southeast corner of the claim, approximately 3.5 feet west of the East line and 3.5 feet north of the South line of the claim.

The claim is 1,320 feet in the South-North direction and 660 feet in the East-West direction being the W1/2 of the NE1/4 of the NW 1/4 of said section 30, having an area of 20.00 acres more or less.

This amended location is made for the purpose of correcting any defects which may exist in the original location or record thereof, hereby waiving no rights acquired under and by virtue of said original location. The original location notice is recorded in the Official Records of Pinal County Arizona, and filed with the Bureau of Land Management Arizona State Office as follows:

Claim Name White Cliffs 143 Date 6/1/2017 Pinal County Fee # 2017-057864

BLM AMC # AMC 445299

The undersigned agent claims the ground as described above and set forth on the attached map of White Cliffs 143 in Section 30, Township 9 South, Range 18 East of the Gila and Salt River Meridian.

Located and posted on the ground this 20 th day of March, 2019.

Locator

Phoenix Cement Company (Owner)

Martin T. Etcheverry, RLS (Agent)

PHOENIX, ARIZONA

3019 MAY -9 P 3: 26

BLM AZ STATE OFFICE BECEINED

### CLIFFS 143

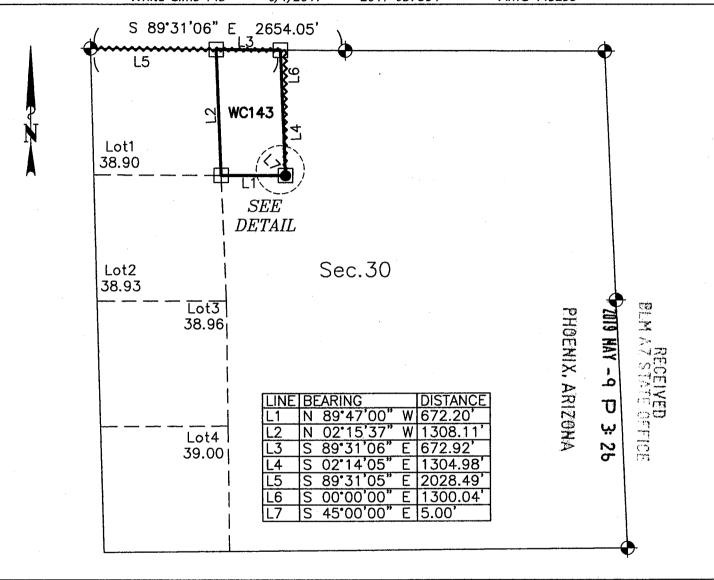
NDED PLACER MINING CLAIR

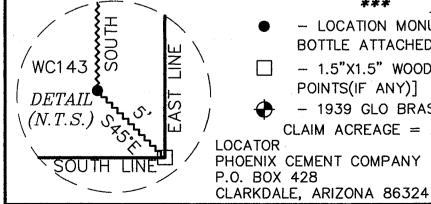
MAMMOTH MINING DISTRICT. PINAL COUNTY. ARIZONA LOCATED IN THE W1/2 OF THE NE1/4 OF THE NW1/4 SECTION 30, TOWNSHIP 9 SOUTH, RANGE 18 EAST OF THE GILA AND SALT RIVER MERIDIAN, ARIZONA

Original Claim Information:

Claim Name White Cliffs 143 Date 6/1/2017 Pinal County Fee # 2017-057864

BLM AMC # AMC 445299





#### LEGEND \*\*\*

- LOCATION MONUMENT 1.5"X1.5" POST WITH PLASTIC BOTTLE ATTACHED CONTAINING THE LOCATION NOTICE
- 1.5"X1.5" WOOD POST [ALL CORNERS AND ANGLE POINTS(IF ANY)]
- 1939 GLO BRASS CAP

CLAIM ACREAGE = 20.00+/- ACRES

PHOENIX CEMENT COMPANY P.O. BOX 428

1000' SCALE:

<u> 20</u>00 500 1000

### **Notice of Mining Location - Placer Claim**

Notice is hereby given that the **WHITE CLIFFS 143** placer mining claim has been located by Phoenix Cement Company, a Division of the Salt River Pima Maricopa Indian Community, a Federally-recognized Indian Tribe, doing business as Salt River Materials Group, whose current mailing address is: P.O. Box 428, Clarkdale, AZ 86324.

The claim is located in the Mammoth Mining District, Pinal County, Arizona, and lies within the southeast quarter of Section 19 and the northeast quarter of Section 30, Township 9 South, Range 18 East of the Gila and Salt River Meridian. The course of the claim is North to South.

The claim is marked by five substantial posts; one post at the location monument and one post at each corner. All monuments are appropriately labeled  $1 \frac{1}{2}$ " x  $1 \frac{1}{2}$ " wood posts extending 4 feet above the ground. The location monument is set inside the southeast corner of the claim, approximately 3.5 feet west of the East line and 3.5 feet north of the South line of the claim.

The claim is 1,320 feet or less in the North South direction and 660 feet or less in the East West direction and more particularly described as follows:

Commencing at a 1939 GLO brass cap at the north quarter corner of said section 30, thence N89°31'11"W a distance of 643.94 feet along the north line of section 30 thence S00°00'00"E a distance of 1,245.98 feet to a post, the location monument, thence S45°00'00"E a distance of 5.00 feet to a post at the southeast corner of the claim and THE POINT OF BEGINNING; thence N01°29'37"W a distance of 1,315.12 feet to a post; thence S88°36'07"W a distance of 660.00 feet to a post; thence S01°29'37"E a distance of 1,314.58 feet to a post; thence N88°38'57"E a distance of 660.00 feet to THE POINT OF BEGINNING. Said claim has an area of 19.92 Acres+/-more or less.

The undersigned agent claims the ground as described above and set forth on the attached map of White Cliffs 143 in Section 19 and Section 30, Township 9 South, Range 18 East of the Gila and Salt River Meridian.

Located and posted on the ground this day of June, 2017	PHOENIX	2017 AUG	BLM AZ S
Phoenix Cement Company (Owner)  Martin T. Etcheverry, RLS (Agent)	6 ARIZONA	-3 A II: 08	TATE OFFICE

### WHITE CLIFFS 1

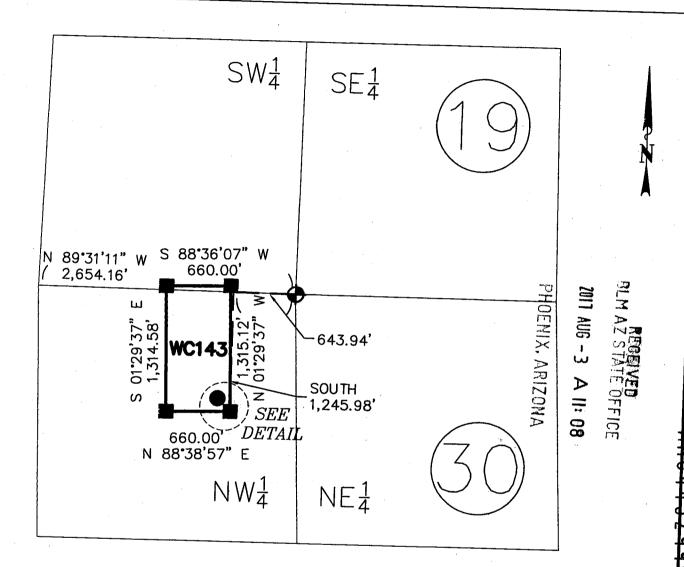
PLACER MINING CLAIM

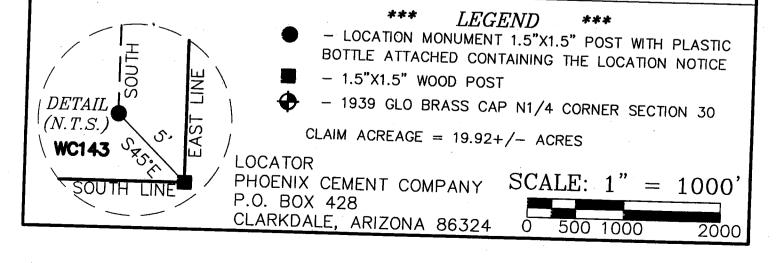
MAMMOTH MINING DISTRICT, PINAL COUNTY, ARIZONA

LOCATED IN THE SW<sup>1</sup><sub>4</sub>, OF SECTION 19, AND NW<sup>1</sup><sub>4</sub>, OF SECTION 30,

TOWNSHIP 9 SOUTH, RANGE 18 EAST OF THE GILA AND SALT RIVER


MERIDIAN, ARIZONA





1

When recorded, Mail to: Robert Prouty Phoenix Cement Company P.O. Box 428 Clarkdale, AZ 86324



DATE/TIME:

04/17/2019 1700

FEE:

\$9.00

LL.

2

PAGES: FEE NUMBER:

2019-028810

#### Notice of Mining Location - Placer Claim

Notice is hereby given that the **WHITE CLIFFS 144** placer mining claim has been located by Phoenix Cement Company, a Division of the Salt River Pima Maricopa Indian Community, a Federally-recognized Indian Tribe, doing business as Salt River Materials Group, whose current mailing address is: P.O. Box 428, Clarkdale, AZ 86324.

The claim is located in the Mammoth Mining District, Pinal County, Arizona, and lies within the northwest quarter of Section 30, Township 9 South, Range 18 East of the Gila and Salt River Meridian. The course of the claim is South to North.

The claim is marked by five substantial posts; one post at the location monument and one post at each corner. All monuments are appropriately labeled 1 ½" x 1 ½" wood posts extending 4 feet above the ground. The location monument is set inside the southwest corner of the claim, approximately 3.5 feet east of the West line and 3.5 feet north of the South line of the claim.

The claim is 1,320 feet in the South-North direction and 660 feet in the West-East direction being the E1/2 of the NE1/4 of the NW1/4 of said section 30, having an area of 20.00 acres more or less.

This amended location is made for the purpose of correcting any defects which may exist in the original location or record thereof, hereby waiving no rights acquired under and by virtue of said original location. The original location notice is recorded in the Official Records of Pinal County Arizona, and filed with the Bureau of Land Management Arizona State Office as follows:

Claim Name
White Cliffs 144

<u>Date</u> 6/1/2017

<u>Pinal County Fee #</u> 2017-057865

BLM AMC # AMC 445300

The undersigned agent claims the ground as described above and set forth on the attached map of White Cliffs 144 in Section 30, Township 9 South, Range 18 East of the Gila and Salt River Meridian.

Located and posted on the ground this 20% day of March, 2019.

Locator

Phoenix Cement Company (Owner)

Martin T. Etcheverry, RLS (Agent)

PHOENIX, ARIZONA

1019 MAY -9 P 3: 26

BFW VS SIVIE OFFICE RECEIVED

### THITE CLIFFS 144

AMENDED PLACER MINING CLAIM—

MAMMOTH MINING DISTRICT, PINAL COUNTY, ARIZONA

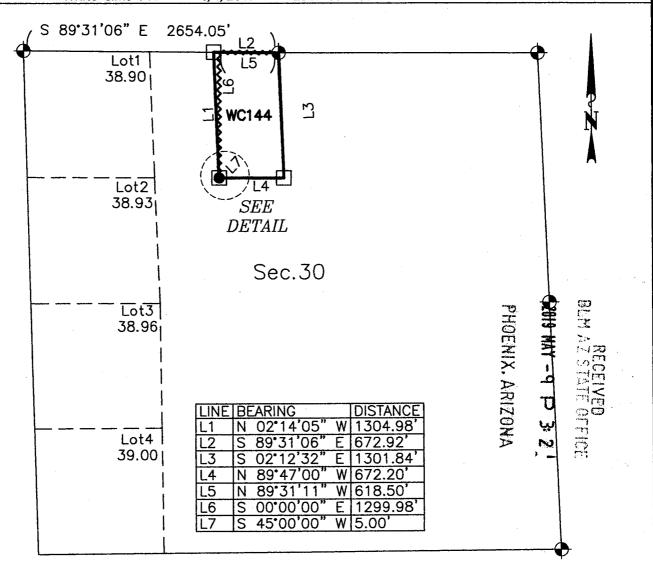
LOCATED IN THE E1/2 OF THE NE1/4 OF THE NW1/4 OF SECTION 30, TOWNSHIP

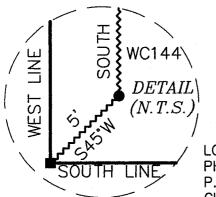
9 SOUTH, RANGE 18 EAST OF THE GILA AND SALT RIVER MERIDIAN, ARIZONA

Original Claim Information:

Claim Name White Cliffs 144 <u>Date</u> 6/1/2017 Pinal County Fee # 2017-057865

BLM AMC # AMC 445300





### \*\*\* LEGEND \*\*\*

- LOCATION MONUMENT 1.5"X1.5" POST WITH PLASTIC BOTTLE ATTACHED CONTAINING THE LOCATION NOTICE
- ─ 1.5"X1.5" WOOD POST [ALL CORNERS AND ANGLE POINTS(IF ANY)]
  - 1939 GLO BRASS CAP

CLAIM ACREAGE = 20.00+/- ACRES

LOCATOR
PHOENIX CEMENT COMPANY
P.O. BOX 428
CLARKDALE, ARIZONA 86324

SCALE: 1" = 1000' 0 500 1000 2000

### **Notice of Mining Location - Placer Claim**

Notice is hereby given that the **WHITE CLIFFS 144** placer mining claim has been located by Phoenix Cement Company, a Division of the Salt River Pima Maricopa Indian Community, a Federally-recognized Indian Tribe, doing business as Salt River Materials Group, whose current mailing address is: P.O. Box 428, Clarkdale, AZ 86324.

The claim is located in the Mammoth Mining District, Pinal County, Arizona, and lies within the southwest quarter of Section 19 and the northwest quarter of Section 30, Township 9 South, Range 18 East of the Gila and Salt River Meridian. The course of the claim is North to South.

The claim is marked by five substantial posts; one post at the location monument and one post at each corner. All monuments are appropriately labeled  $1 \frac{1}{2}$ " x  $1 \frac{1}{2}$ " wood posts extending 4 feet above the ground. The location monument is set inside the southwest corner of the claim, approximately 3.5 feet east of the West line and 3.5 feet north of the South line of the claim.

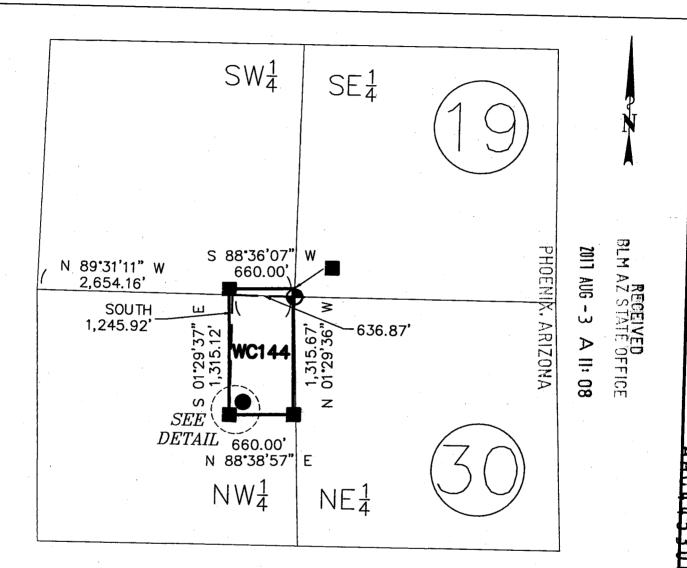
The claim is 1,320 feet or less in the North South direction and 660 feet or less in the East West direction and more particularly described as follows:

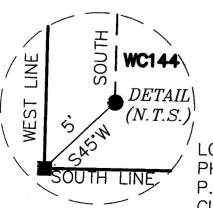
Commencing at a 1939 GLO brass cap at the north quarter corner of said section 30, thence N89°31'11"W a distance of 636.87 feet along the north line of section 30 thence S00°00'00"E a distance of 1,245.92 feet to a post, the location monument, thence S45°00'00"W a distance of 5.00 feet to a post at the southwest corner of the claim and THE POINT OF BEGINNING; thence N88°38'57"E a distance of 660.00 feet to a post; thence N01°29'36"W a distance of 1,315.67 feet to a post; thence S88°36'07"W a distance of 660.00 feet to a post; thence S01°29'37"E a distance of 1,315.12 feet to THE POINT OF BEGINNING. Said claim has an area of 19.93 Acres+/more or less.

The undersigned agent claims the ground as described above and set forth on the attached map of White Cliffs 144 in Section 19 and Section 30, Township 9 South, Range 18 East of the Gila and Salt River Meridian.

Located and posted on the ground this	day of June, 2017			
Locator Phoenix Cement Company (Owner)	Martin T. Etcheverry, RLS (Agent)	PHOENIX, AR	2011 AUG - 3	LM AZ STAT
		VNOZIN	A II: 08	E OFFICE

PLACER MINING CLAIM MAMMOTH MINING DISTRICT, PINAL COUNTY, ARIZONA LOCATED IN THE SW1, OF SECTION 19, AND THE NW1 OF SECTION 30, TOWNSHIP 9 SOUTH, RANGE 18 EAST OF THE GILA AND SALT RIVER MERIDIAN, ARIZONA





*LEGEND* 

- LOCATION MONUMENT 1.5"X1.5" POST WITH PLASTIC BOTTLE ATTACHED CONTAINING THE LOCATION NOTICE

- 1.5"X1.5" WOOD POST
- 1939 GLO BRASS CAP N1/4 CORNER SECTION 30

CLAIM ACREAGE = 19.93+/- ACRES

LOCATOR PHOENIX CEMENT COMPANY P.O. BOX 428

CLARKDALE, ARIZONA 86324

SCALE: 1" =1000 500 1000 2000





DATE/TIME:

04/17/2019 1700

FEE:

\$9.00

PAGES:

2

FEE NUMBER:

2019-028811

#### Amended Notice of Mining Location - Placer Claim

Notice is hereby given that the **WHITE CLIFFS 145** placer mining claim has been located by Phoenix Cement Company, a Division of the Salt River Pima Maricopa Indian Community, a Federally-recognized Indian Tribe, doing business as Salt River Materials Group, whose current mailing address is: P.O. Box 428, Clarkdale, AZ 86324.

The claim is located in the Mammoth Mining District, Pinal County, Arizona, and lies within the northeast quarter of Section 30, Township 9 South, Range 18 East of the Gila and Salt River Meridian. The course of the claim is South to North.

The claim is marked by five substantial posts; one post at the location monument and one post at each corner. All monuments are appropriately labeled 1 ½" x 1 ½" wood posts extending 4 feet above the ground. The location monument is set inside the southeast corner of the claim, approximately 3.5 feet west of the East line and 3.5 feet north of the South line of the claim.

The claim is 1,320 feet in the South-North direction and 660 feet in the East-West direction being the W1/2 of the NW1/4 of the NE 1/4 of said section 30, having an area of 20.00 acres more or less.

This amended location is made for the purpose of correcting any defects which may exist in the original location or record thereof, hereby waiving no rights acquired under and by virtue of said original location. The original location notice is recorded in the Official Records of Pinal County Arizona, and filed with the Bureau of Land Management Arizona State Office as follows:

Claim Name White Cliffs 145

<u>Date</u> 6/1/2017

<u>Pinal County Fee #</u> 2017-057866

BLM AMC # AMC 445301

The undersigned agent claims the ground as described above and set forth on the attached map of White Cliffs 145 in Section 30, Township 9 South, Range 18 East of the Gila and Salt River Meridian.

Located and posted on the ground this \_\_\_\_\_ day of March, 2019.

Locator

Phoenix Cement Company (Owner)

Martin T. Etcheverry, RLS (Agent)

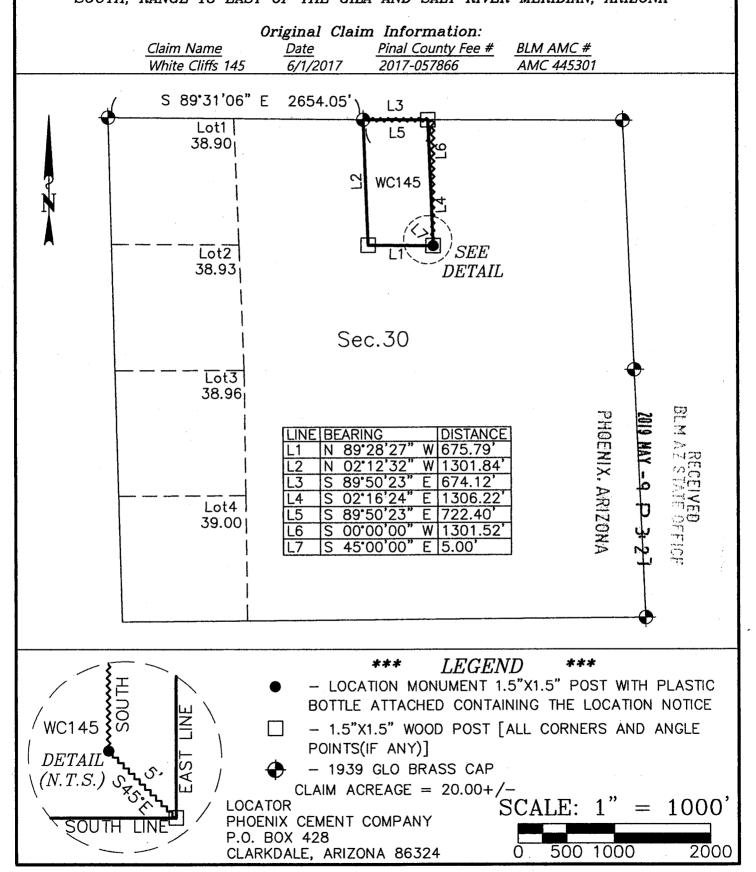
PHOENIX, ARIZONA

2019 MAY -9 P 3: 2 1

BEM AZ STATE OFFICE

## HITE CLIFFS 145

MAMMOTH MINING DISTRICT, PINAL COUNTY, ARIZONA
LOCATED IN THE W1/2 OF THE NW1/4 OF THE NE1/4 SECTION 30, TOWNSHIP 9
SOUTH, RANGE 18 EAST OF THE GILA AND SALT RIVER MERIDIAN, ARIZONA



## **Notice of Mining Location - Placer Claim**

Notice is hereby given that the WHITE CLIFFS 145 placer mining claim has been located by Phoenix Cement Company, a Division of the Salt River Pima Maricopa Indian Community, a Federally-recognized Indian Tribe, doing business as Salt River Materials Group, whose current mailing address is: P.O. Box 428, Clarkdale, AZ 86324.

The claim is located in the Mammoth Mining District, Pinal County, Arizona, and lies within the southwest quarter and southeast quarter of Section 19 and the northwest quarter and northeast quarter of Section 30, Township 9 South, Range 18 East of the Gila and Salt River Meridian. The course of the claim is North to South.

The claim is marked by five substantial posts; one post at the location monument and one post at each corner. All monuments are appropriately labeled 1  $\frac{1}{2}$ " x 1  $\frac{1}{2}$ " wood posts extending 4 feet above the ground. The location monument is set inside the southeast corner of the claim, approximately 3.5 feet west of the East line and 3.5 feet north of the South line of the claim.

The claim is 1,320 feet or less in the North South direction and 660 feet or less in the East West direction and more particularly described as follows:

Commencing at a 1939 GLO brass cap at the north quarter corner of said section 30, thence S89°50'23"E a distance of 675.72 feet along the north line of section 30 thence S00°00'00"E a distance of 1,207.57 feet to a post, the location monument, thence S45°00'00"E a distance of 5.00 feet to a post at the southeast corner of the claim and THE POINT OF BEGINNING; thence N01°29'36"W a distance of 1,316.21 feet to a post; thence S88°36'07"W a distance of 660.00 feet to a post; thence S01°29'36"E a distance of 1,315.67 feet to a post; thence N88°38'57"E a distance of 660.00 feet to THE POINT OF BEGINNING. Said claim has an area of 19.94 Acres+/-

The undersigned agent claims the ground as described above and set forth on the attached map of White Cliffs 145 in Section 19 and Section 30, Township 9 South, Range 18 East of the Gila and Salt River Meridian.

Located and posted on the ground this \_

Locator

**Phoenix Cement Company (Owner)** 

When recorded, Mail to:

**Phoenix Cement Company** 

Clarkdale, AZ 86324

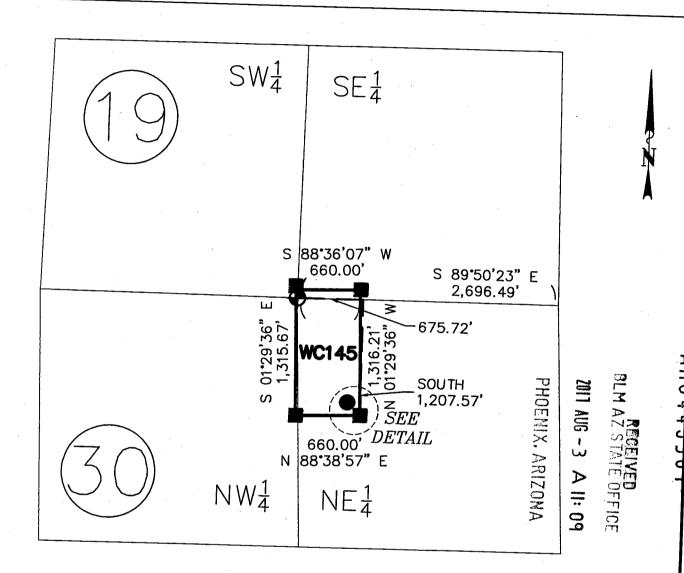
**Robert Prouty** 

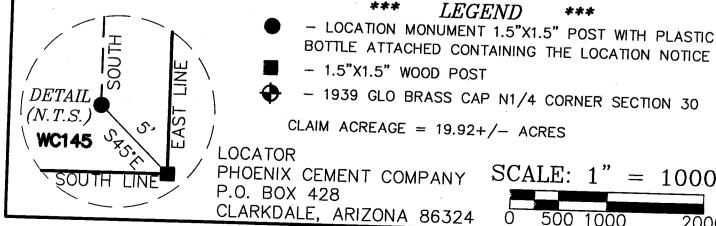
P.O. Box 428

Martin T. Etcheverry, Pts (Agent)

### WHITE CLIFFS 15

PLACER MINING CLAIM MAMMOTH MINING DISTRICT, PINAL COUNTY, ARIZONA LOCATED IN THE SW $^1_4$ , & SE $^1_4$ , OF SECTION 19, AND THE NW $^1_4$ , & NE $^1_4$ , OF SECTION 30, TOWNSHIP 9 SOUTH, RANGE 18 EAST OF THE GILA AND SALT RIVER MERIDIAN, ARIZONA





- 1939 GLO BRASS CAP N1/4 CORNER SECTION 30 SCALE: 1" =1000' 500 1000 2000





DATE/TIME:

04/17/2019 1700

FEE:

\$9.00

PAGES:

2

FEE NUMBER:

2019-028812

#### Notice of Mining Location - Placer Claim

Notice is hereby given that the WHITE CLIFFS 146 placer mining claim has been located by Phoenix Cement Company, a Division of the Salt River Pima Maricopa Indian Community, a Federallyrecognized Indian Tribe, doing business as Salt River Materials Group, whose current mailing address is: P.O. Box 428, Clarkdale, AZ 86324.

The claim is located in the Mammoth Mining District, Pinal County, Arizona, and lies within the northeast quarter of Section 30, Township 9 South, Range 18 East of the Gila and Salt River Meridian. The course of the claim is South to North.

The claim is marked by five substantial posts; one post at the location monument and one post at each corner. All monuments are appropriately labeled 1 ½" x 1 ½" wood posts extending 4 feet above the ground. The location monument is set inside the southwest corner of the claim, approximately 3.5 feet east of the West line and 3.5 feet north of the South line of the claim.

The claim is 1.320 feet in the South-North direction and 660 feet in the West-East direction being the E1/2 of the NW1/4 of the NE1/4 of said section 30, having an area of 20.00 acres more or less.

This amended location is made for the purpose of correcting any defects which may exist in the original location or record thereof, hereby waiving no rights acquired under and by virtue of said original location. The original location notice is recorded in the Official Records of Pinal County Arizona, and filed with the Bureau of Land Management Arizona State Office as follows:

Claim Name White Cliffs 146

Date 6/1/2017 Pinal County Fee # 2017-057867

BLM AMC # AMC 445302

The undersigned agent claims the ground as described above and set forth on the attached map of White Cliffs 146 in Section 30, Township 9 South, Range 18 East of the Gila and Salt River Meridian.

Located and posted on the ground this 20th day of March, 2019.

Locator

Phoenix Cement Company (Owner)

Martin T. Etcheverry, RLS (Agent)

PHOENIX, ARIZOHA

LZ :E d b - LVW 610Z

BUM AZ STATE OFFICE RECEIVED

### HITE CLIFFS 146

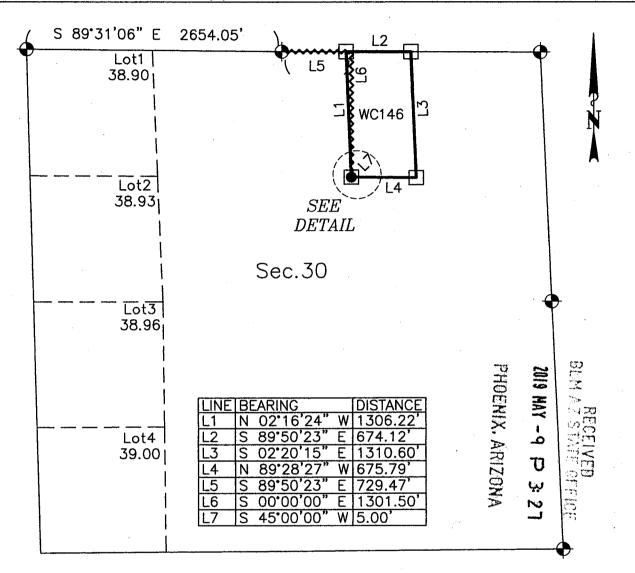
AMENDED PLACER MINING CLAIM
MAMMOTH MINING DISTRICT. PINAL COUNTY, ARIZONA

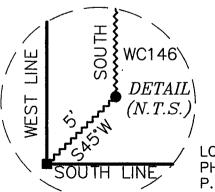
LOCATED IN THE E1/2 OF THE NW1/4 OF THE NE1/4 OF SECTION 30, TOWNSHIP 9 SOUTH, RANGE 18 EAST OF THE GILA AND SALT RIVER MERIDIAN, ARIZONA

Original Claim Information:

Claim Name White Cliffs 146 <u>Date</u> 6/1/2017 Pinal County Fee # 2017-057867

BLM AMC # AMC 445302





### \*\*\* LEGEND \*\*\*

- LOCATION MONUMENT 1.5"X1.5" POST WITH PLASTIC BOTTLE ATTACHED CONTAINING THE LOCATION NOTICE
- - 1.5"X1.5" WOOD POST [ALL CORNERS AND ANGLE POINTS(IF ANY)]
- + 1939 GLO BRASS CAP

CLAIM ACREAGE = 20.00+/- ACRES

LOCATOR
PHOENIX CEMENT COMPANY
P.O. BOX 428
CLARKDALE, ARIZONA 86324

SCALE: 1" = 1000' 0 500 1000 2000

### Notice of Mining Location - Placer Claim

Notice is hereby given that the **WHITE CLIFFS 146** placer mining claim has been located by Phoenix Cement Company, a Division of the Salt River Pima Maricopa Indian Community, a Federally-recognized Indian Tribe, doing business as Salt River Materials Group, whose current mailing address is: P.O. Box 428, Clarkdale, AZ 86324.

The claim is located in the Mammoth Mining District, Pinal County, Arizona, and lies within the southeast quarter of Section 19 and the northeast quarter of Section 30, Township 9 South, Range 18 East of the Gila and Salt River Meridian. The course of the claim is North to South.

The claim is marked by five substantial posts; one post at the location monument and one post at each corner. All monuments are appropriately labeled  $1\,\%$ " x  $1\,\%$ " wood posts extending 4 feet above the ground. The location monument is set inside the southwest corner of the claim, approximately 3.5 feet east of the West line and 3.5 feet north of the South line of the claim.

The claim is 1,320 feet or less in the North South direction and 660 feet or less in the East West direction and more particularly described as follows:

Commencing at a 1939 GLO brass cap at the north quarter corner of said section 30, thence S89°50'23"E a distance of 682.79 feet along the north line of section 30 thence S00°00'00"E a distance of 1,207.55 feet to a post, the location monument, thence S45°00'00"W a distance of 5.00 feet to a post at the southwest corner of the claim and THE POINT OF BEGINNING; thence N88°38'57"E a distance of 660.00 feet to a post; thence N01°29'36"W a distance of 1,316.75 feet to a post; thence S88°36'07"W a distance of 660.00 feet to a post; thence S01°29'36"E a distance of 1,316.21 feet to THE POINT OF BEGINNING. Said claim has an area of 19.95 Acres+/-more or less.

The undersigned agent claims the ground as described above and set forth on the attached map of White Cliffs 146 in Section 19 and Section 30, Township 9 South, Range 18 East of the Gila and Salt River Meridian.

Located and posted on the ground this day of June, 2017	DH0E	2017 A	BLMA
Phoenix Cement Company (Owner)  Martin T. Etcheverry, RLS (Agent)	NIX. ARIZONA	NG -3 A II: 0	Z STATE OFFIC

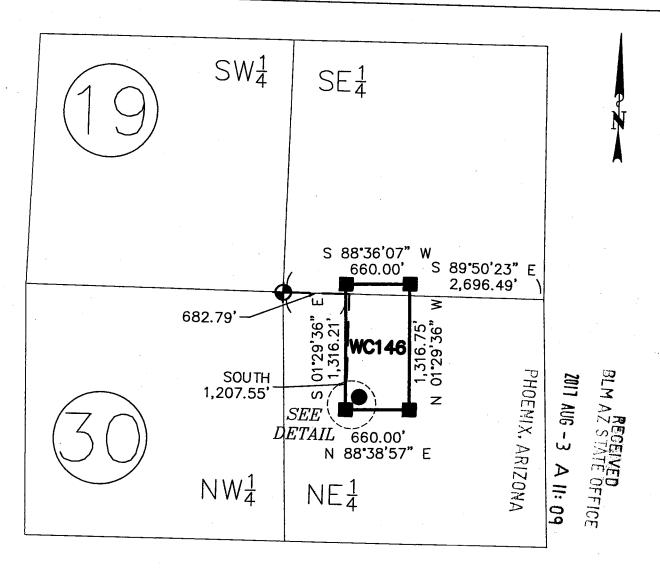
PLACER MINING CLAIM

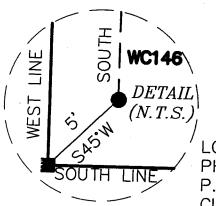
MAMMOTH MINING DISTRICT, PINAL COUNTY, ARIZONA

LOCATED IN THE SE<sup>1</sup><sub>4</sub>, OF SECTION 19, AND THE NE<sup>1</sup><sub>4</sub>, OF SECTION 30,

TOWNSHIP 9 SOUTH, RANGE 18 EAST OF THE GILA AND SALT RIVER

MERIDIAN, ARIZONA






#### \*\*\* *LEGEND* \*\*\*

- LOCATION MONUMENT 1.5"X1.5" POST WITH PLASTIC BOTTLE ATTACHED CONTAINING THE LOCATION NOTICE
- - 1.5"X1.5" WOOD POST
- → 1939 GLO BRASS CAP N1/4 CORNER SECTION 30

CLAIM ACREAGE = 19.95+/- ACRES
LOCATOR

PHOENIX CEMENT COMPANY P.O. BOX 428 CLARKDALE, ARIZONA 86324 SCALE: 1" = 1000'







DATE/TIME:

04/17/2019 1700

FEE:

\$9.00

---

2

PAGES: FEE NUMBER:

2019-028813

#### **Amended Notice of Mining Location – Placer Claim**

Notice is hereby given that the **WHITE CLIFFS 147** placer mining claim has been located by Phoenix Cement Company, a Division of the Salt River Pima Maricopa Indian Community, a Federally-recognized Indian Tribe, doing business as Salt River Materials Group, whose current mailing address is: P.O. Box 428, Clarkdale, AZ 86324.

The claim is located in the Mammoth Mining District, Pinal County, Arizona, and lies within the northeast quarter of Section 30, Township 9 South, Range 18 East of the Gila and Salt River Meridian. The course of the claim is South to North.

The claim is marked by five substantial posts; one post at the location monument and one post at each corner. All monuments are appropriately labeled 1 ½" x 1 ½" wood posts extending 4 feet above the ground. The location monument is set inside the southeast corner of the claim, approximately 3.5 feet west of the East line and 3.5 feet north of the South line of the claim.

The claim is 1,320 feet in the South-North direction and 660 feet in the East-West direction being the W1/2 of the NE1/4 of the NE 1/4 of said section 30, having an area of 20.00 acres more or less.

This amended location is made for the purpose of correcting any defects which may exist in the original location or record thereof, hereby waiving no rights acquired under and by virtue of said original location. The original location notice is recorded in the Official Records of Pinal County Arizona, and filed with the Bureau of Land Management Arizona State Office as follows:

Claim Name White Cliffs 147 <u>Date</u> 6/1/2017

<u>Pinal County Fee #</u> 2017-057868

BLM AMC # AMC 445303

The undersigned agent claims the ground as described above and set forth on the attached map of White Cliffs 147 in Section 30, Township 9 South, Range 18 East of the Gila and Salt River Meridian.

Located and posted on the ground this

<u>\( \)</u> day of March, 2019.

Locator

Phoenix Cement Company (Owner)

Martin T. Etcheverry, RLS (Agent)

PHOENIX, ARIZOHA

1019 MAY -9 P 3: 27

BEW AZ STATE OFFICE

AMENDED PLACER MINING CLAIM—

MAMMOTH MINING DISTRICT, PINAL COUNTY, ARIZONA

LOCATED IN THE W1/2 OF THE NE1/4 OF THE NE1/4 SECTION 30, TOWNSHIP 9

SOUTH, RANGE 18 EAST OF THE GILA AND SALT RIVER MERIDIAN, ARIZONA

Original Claim Information: Claim Name Pinal County Fee # BLM AMC # Date 6/1/2017 2017-057868 AMC 445303 White Cliffs 147 S 89'31'06" E 2654.05 Lot1 L5 38.901 WC147 Lot2 38.93 SEE**DETAIL** Sec.30 Lot3 38.96 LINE BEARING DISTANCE W 675.81 N 89°28'27 Lot4 N 02°20'15" W 1310.60 39.001 89'50'23" E 674.12 02\*24'08" 1314.98 89'50'23" E 2073.94 00,00,00 S E 1310.14 45'00'00 \*\*\* \*\*\* LEGEND LOCATION MONUMENT 1.5"X1.5" POST WITH PLASTIC BOTTLE ATTACHED CONTAINING THE LOCATION NOTICE WC147 - 1.5"X1.5" WOOD POST [ALL CORNERS AND ANGLE POINTS(IF ANY)] DETAIL- 1939 GLO BRASS CAP CLAIM ACREAGE = 20.00+/- ACRES 1000' SCALE: LOCATOR

PHOENIX CEMENT COMPANY

CLARKDALE, ARIZONA 86324

<u>20</u>00

500 1000

P.O. BOX 428

## **Notice of Mining Location - Placer Claim**

Notice is hereby given that the **WHITE CLIFFS 147** placer mining claim has been located by Phoenix Cement Company, a Division of the Salt River Pima Maricopa Indian Community, a Federally-recognized Indian Tribe, doing business as Salt River Materials Group, whose current mailing address is: P.O. Box 428, Clarkdale, AZ 86324.

The claim is located in the Mammoth Mining District, Pinal County, Arizona, and lies within the southeast quarter of Section 19 and the northeast quarter of Section 30, Township 9 South, Range 18 East of the Gila and Salt River Meridian. The course of the claim is North to South.

The claim is marked by five substantial posts; one post at the location monument and one post at each corner. All monuments are appropriately labeled 1 %" x 1 %" wood posts extending 4 feet above the ground. The location monument is set inside the southeast corner of the claim, approximately 3.5 feet west of the East line and 3.5 feet north of the South line of the claim.

The claim is 1,320 feet or less in the North South direction and 660 feet or less in the East West direction and more particularly described as follows:

Commencing at a 1939 GLO brass cap at the north quarter corner of said section 30, thence S89°50'23"E a distance of 1,995.36 feet along the north line of section 30 thence S00°00'00"E a distance of 1,172.76 feet to a post, the location monument, thence S45°00'00"E a distance of 5.00 feet to a post at the southeast corner of the claim and THE POINT OF BEGINNING; thence N01°29'36"W a distance of 1,317.29 feet to a post; thence S88°36'07"W a distance of 660.00 feet to a post; thence S01°29'36"E a distance of 1,316.75 feet to a post; thence N88°38'57"E a distance of 660.00 feet to THE POINT OF BEGINNING. Said claim has an area of 19.95 Acres+/-more or less.

The undersigned agent claims the ground as described above and set forth on the attached map of White Cliffs 147 in Section 19 and Section 30, Township 9 South, Range 18 East of the Gila and Salt River Meridian.

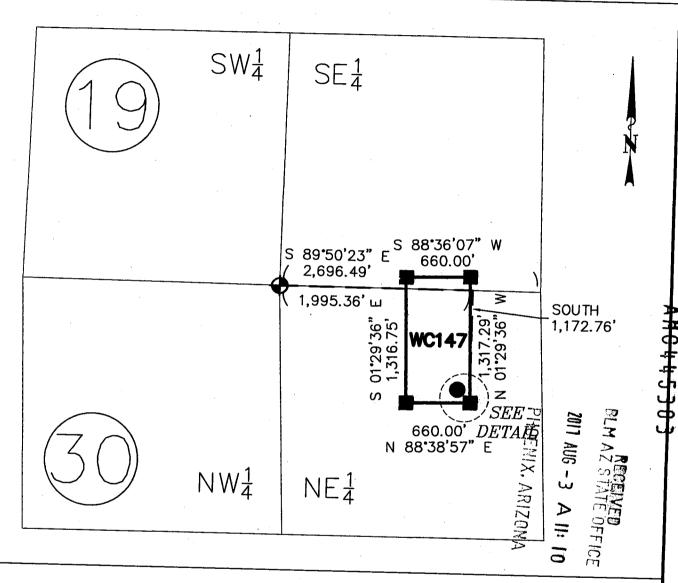
Located and posted on the ground	this day of June, 2017
Locator Phoenix Cement Company (Owner)	Martin T. Etcheverry, RLS (Agent)

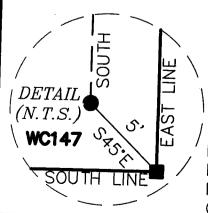
BLM AZ STATE OFFICE

2017 AUG - 3 A 11: 09

PHOENIX. ARIZONA

PLACER MINING CLAIM MAMMOTH MINING DISTRICT, PINAL COUNTY, ARIZONA LOCATED IN THE SE4, OF SECTION 19, AND THE NE4, OF SECTION 30, TOWNSHIP 9 SOUTH, RANGE 18 EAST OF THE GILA AND SALT RIVER MERIDIAN, ARIZONA





**LEGEND** \*\*\*

- LOCATION MONUMENT 1.5"X1.5" POST WITH PLASTIC BOTTLE ATTACHED CONTAINING THE LOCATION NOTICE

- 1.5"X1.5" WOOD POST

- 1939 GLO BRASS CAP N1/4 CORNER SECTION 30

CLAIM ACREAGE = 19.95+/- ACRES

LOCATOR PHOENIX CEMENT COMPANY P.O. BOX 428 CLARKDALE, ARIZONA 86324

SCALE: 1" = 1000'500 1000

2000





DATE/TIME:

04/17/2019 1700

FEE:

\$9.00

PAGES:

2

FEE NUMBER:

2019-028814

#### Notice of Mining Location - Placer Claim

Notice is hereby given that the WHITE CLIFFS 148 placer mining claim has been located by Phoenix Cement Company, a Division of the Salt River Pima Maricopa Indian Community, a Federallyrecognized Indian Tribe, doing business as Salt River Materials Group, whose current mailing address is: P.O. Box 428, Clarkdale, AZ 86324.

The claim is located in the Mammoth Mining District, Pinal County, Arizona, and lies within the northeast quarter of Section 30, Township 9 South, Range 18 East of the Gila and Salt River Meridian. The course of the claim is South to North.

The claim is marked by five substantial posts; one post at the location monument and one post at each corner. All monuments are appropriately labeled 1 ½" x 1 ½" wood posts extending 4 feet above the ground. The location monument is set inside the southwest corner of the claim, approximately 3.5 feet east of the West line and 3.5 feet north of the South line of the claim.

The claim is 1,320 feet in the South-North direction and 660 feet in the West-East direction being the E1/2 of the NE1/4 of the NE 1/4 of said section 30, having an area of 20.00 acres more or less.

This amended location is made for the purpose of correcting any defects which may exist in the original location or record thereof, hereby waiving no rights acquired under and by virtue of said original location. The original location notice is recorded in the Official Records of Pinal County Arizona, and filed with the Bureau of Land Management Arizona State Office as follows:

Claim Name White Cliffs 148

Date 6/1/2017 Pinal County Fee # 2017-057869

BLM AMC # AMC 445304

The undersigned agent claims the ground as described above and set forth on the attached map of White Cliffs 148 in Section 30, Township 9 South, Range 18 East of the Gila and Salt River Meridian.

Located and posted on the ground this 20th day of March, 2019.

Locator

Phoenix Cement Company (Owner)

Martin T. Etcheverry, RLS (Agent

PHOENIX, ARIZONA

TS & G P- YAM BIOS

BUM AZ STATE OFFICE BECEINED

AMENDED PLACER MINING CLAIM—

MAMMOTH MINING DISTRICT, PINAL COUNTY, ARIZONA
LOCATED IN THE E1/2 OF THE NE1/4 OF THE NE1/4 OF SECTION 30, TOWNSHIP
9 SOUTH, RANGE 18 EAST OF THE GILA AND SALT RIVER MERIDIAN. ARIZONA

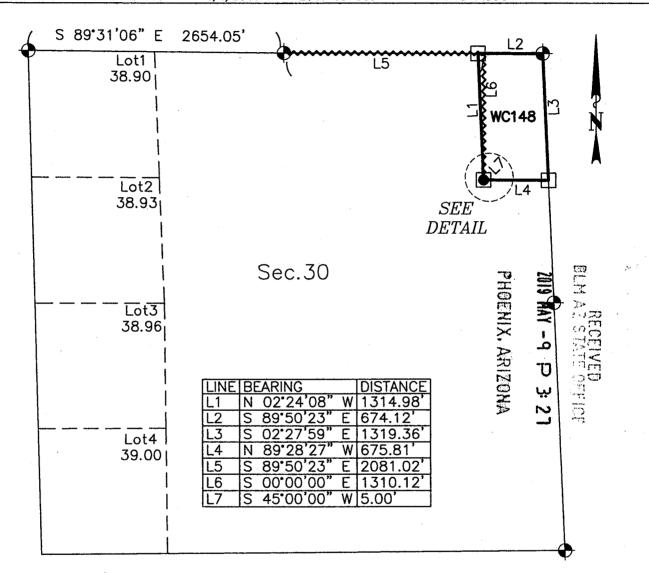
Original Claim Information:

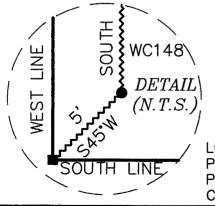
Claim Name
White Cliffs 148

1002

<u>Date</u> 6/1/2017 Pinal County Fee # 2017-057869

BLM AMC # AMC 445304





#### \*\*\* LEGEND \*\*\*

- LOCATION MONUMENT 1.5"X1.5" POST WITH PLASTIC BOTTLE ATTACHED CONTAINING THE LOCATION NOTICE
- - 1.5"X1.5" WOOD POST [ALL CORNERS AND ANGLE POINTS(IF ANY)]
  - 1939 GLO BRASS CAP

CLAIM ACREAGE = 20.00+/- ACRES

LOCATOR
PHOENIX CEMENT COMPANY
P.O. BOX 428

CLARKDALE, ARIZONA 86324

SCALE: 1" = 1000' 0 500 1000 2000

## **Notice of Mining Location - Placer Claim**

Notice is hereby given that the **WHITE CLIFFS 148** placer mining claim has been located by Phoenix Cement Company, a Division of the Salt River Pima Maricopa Indian Community, a Federally-recognized Indian Tribe, doing business as Salt River Materials Group, whose current mailing address is: P.O. Box 428, Clarkdale, AZ 86324.

The claim is located in the Mammoth Mining District, Pinal County, Arizona, and lies within the southeast quarter of Section 19 and the northeast quarter of Section 30, Township 9 South, Range 18 East of the Gila and Salt River Meridian. The course of the claim is North to South.

The claim is marked by five substantial posts; one post at the location monument and one post at each corner. All monuments are appropriately labeled  $1\,\%$ " x  $1\,\%$ " wood posts extending 4 feet above the ground. The location monument is set inside the southwest corner of the claim, approximately 3.5 feet east of the West line and 3.5 feet north of the South line of the claim.

The claim is 1,320 feet or less in the North South direction and 660 feet or less in the East West direction and more particularly described as follows:

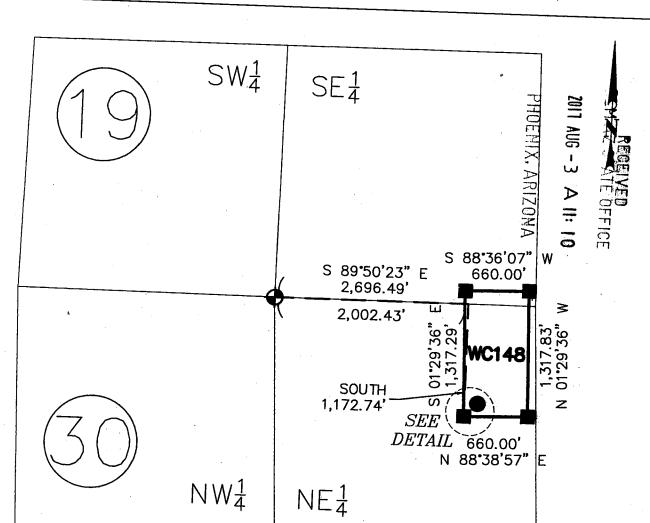
Commencing at a 1939 GLO brass cap at the north quarter corner of said section 30, thence S89°50'23"E a distance of 2,002.43 feet along the north line of section 30 thence S00°00'00"E a distance of 1,172.74 feet to a post, the location monument, thence S45°00'00"W a distance of 5.00 feet to a post at the southwest corner of the claim and THE POINT OF BEGINNING; thence N88°38'57"E a distance of 660.00 feet to a post; thence N01°29'36"W a distance of 1,317.83 feet to a post; thence S88°36'07"W a distance of 660.00 feet to a post; thence S01°29'36"E a distance of 1,317.29 feet to THE POINT OF BEGINNING. Said claim has an area of 19.96 Acres+/more or less.

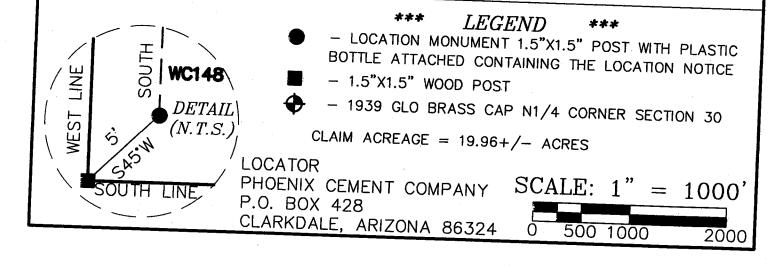
The undersigned agent claims the ground as described above and set forth on the attached map of White Cliffs 148 in Section 19 and Section 30, Township 9 South, Range 18 East of the Gila and Salt River Meridian.

Located and posted on the ground this	S day of June, 2017	PHOEMIX	2017 AUG .	BLM AZ S
Locator Phoenix Cement Company (Owner)	Martin T. Etcheverry, RLS (Agent)	ARIZONA	-3 A 11: 10	CEIVED TATE OFFICE

PLACER MINING CLAIM MAMMOTH MINING DISTRICT, PINAL COUNTY, ARIZONA LOCATED IN THE SE4, OF SECTION 19, AND THE NE4, OF SECTION 30,

TOWNSHIP 9 SOUTH, RANGE 18 EAST OF THE GILA AND SALT RIVER MERIDIAN, ARIZONA





When recorded, Mail to:
Robert Prouty

When recorded, Mail to: Robert Prouty Phoenix Cement Company P.O. Box 428 Clarkdale, AZ 86324



DATE/TIME:

04/17/2019 1700

FEE:

\$9.00

PAGES:

φ9.0 2

FEE NUMBER:

2019-028815

#### Amended Notice of Mining Location - Placer Claim

Notice is hereby given that the **WHITE CLIFFS 149** placer mining claim has been located by Phoenix Cement Company, a Division of the Salt River Pima Maricopa Indian Community, a Federally-recognized Indian Tribe, doing business as Salt River Materials Group, whose current mailing address is: P.O. Box 428, Clarkdale, AZ 86324.

The claim is located in the Mammoth Mining District, Pinal County, Arizona, and lies within a portion of Lot 4 of Section 29, Township 9 South, Range 18 East of the Gila and Salt River Meridian. The course of the claim is South to North.

The claim is marked by six substantial posts; one post at the location monument and one post at each corner and one angle point. All monuments are appropriately labeled 1 ½" x 1 ½" wood posts extending 4 feet above the ground. The location monument is set inside the southeast corner of the claim, approximately 3.5 feet west of the East line and 3.5 feet north of the South line of the claim.

The claim is described as follows:

Commencing at a 1939 GLO brass cap at the northwest corner of said section 29; thence N89°20'46"E a distance of 719.24 feet along the north line of section 29; thence S00°00'00"E a distance of 1,303.33 feet to a post, the location monument; thence S45°00'00"E a distance of 5.00 feet to a post at the southeast corner of the claim and THE POINT OF BEGINNING; thence S88°19'28"W a distance of 666.24 feet to a post; thence N02°27'59"W a distance of 1,319.36 feet to a brass cap; thence N89°20'46"E a distance of 666.51 feet to a post; thence S02°27'59"E a distance of 1,307.47 feet to THE POINT OF BEGINNING. Said claim has an area of 20.34 acres, half of the area according to the official plat(s) of the survey(s) of the said land(s), on file with the BLM.

This amended location is made for the purpose of correcting any defects which may exist in the original location or record thereof, hereby waiving no rights acquired under and by virtue of said original location. The original location notice is recorded in the Official Records of Pinal County Arizona, and filed with the Bureau of Land Management Arizona State Office as follows:

Claim Name
White Cliffs 149

<u>Date</u> 6/1/2017

Pinal County Fee #

2017-057870

BLM AMC # AMC 445305

The undersigned agent claims the ground as described above and set forth on the attached map of White Cliffs 149 in Section 29, Township 9 South, Range 18 East of the Gila and Salt River Meridian.

Located and posted on the ground this 20th

day of March, 2019.

Locator

Phoenix Cement Company (Owner)

Martin T. Etcheverry, RLS (Agent

ARIZONA

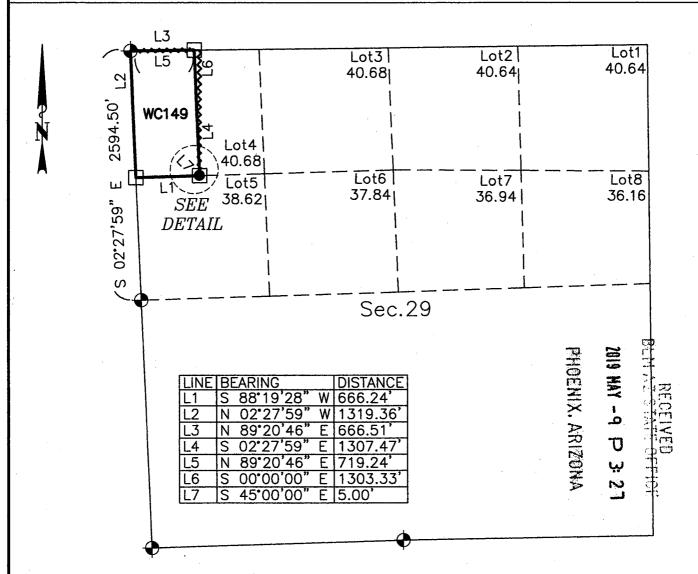
AMENDED PLACER MINING CLAIM

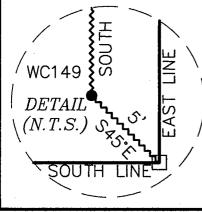
MAMMOTH MINING DISTRICT, PINAL COUNTY, ARIZONA
LOCATED IN A PORTION OF LOT 4, SECTION 29, TOWNSHIP 9 SOUTH, RANGE 18
EAST OF THE GILA AND SALT RIVER MERIDIAN, ARIZONA

Original Claim Information:

Claim Name White Cliffs 149 <u>Date</u> 6/1/2017 Pinal County Fee # 2017-057870

BLM AMC # AMC 445305





#### \*\*\* LEGEND \*\*\*

- LOCATION MONUMENT 1.5"X1.5" POST WITH PLASTIC BOTTLE ATTACHED CONTAINING THE LOCATION NOTICE
- 1.5"X1.5" WOOD POST [ALL CORNERS AND ANGLE POINTS(IF ANY)]
- 1939 GLO BRASS CAP

CLAIM ACREAGE = 20.09+/- ACRES PER SURVEY

SCALE: 1" = 1000'

LOCATOR
PHOENIX CEMENT COMPANY
P.O. BOX 428
CLARKDALE, ARIZONA 86324

o 500 1000

2000

## Notice of Mining Location - Placer Claim

Notice is hereby given that the **WHITE CLIFFS 149** placer mining claim has been located by Phoenix Cement Company, a Division of the Salt River Pima Maricopa Indian Community, a Federally-recognized Indian Tribe, doing business as Salt River Materials Group, whose current mailing address is: P.O. Box 428, Clarkdale, AZ 86324.

The claim is located in the Mammoth Mining District, Pinal County, Arizona, and lies within the southeast quarter of Section 19 and the southwest quarter of Section 20 and the northeast quarter of Section 30 and the northwest quarter of Section 29, Township 9 South, Range 18 East of the Gila and Salt River Meridian. The course of the claim is North to South.

The claim is marked by five substantial posts; one post at the location monument and one post at each corner. All monuments are appropriately labeled  $1 \frac{1}{2}$ " x  $1 \frac{1}{2}$ " wood posts extending 4 feet above the ground. The location monument is set inside the southeast corner of the claim, approximately 3.5 feet west of the East line and 3.5 feet north of the South line of the claim.

The claim is 1,320 feet or less in the North South direction and 660 feet or less in the East West direction and more particularly described as follows:

Commencing at a 1939 GLO brass cap at the northwest corner of said section 29, thence N89°20'46"E a distance of 618.55 feet along the north line of section 29 thence S00°00'00"E a distance of 1,146.73 feet to a post, the location monument, thence S45°00'00"E a distance of 5.00 feet to a post at the southeast corner of the claim and THE POINT OF BEGINNING; thence N01°29'36"W a distance of 1,318.38 feet to a post; thence S88°36'07"W a distance of 660.00 feet to a post; thence S01°29'36"E a distance of 1,317.83 feet to a post; thence N88°38'57"E a distance of 660.00 feet to THE POINT OF BEGINNING. Said claim has an area of 19.97 Acres+/-more or less.

The undersigned agent claims the ground as described above and set forth on the attached map of White Cliffs 149 in Section 19, Section 20, Section 30, and Section 29, Township 9 South, Range 18 East of the Gila and Salt River Meridian.

Located and posted on the ground this	day of June, 2
cocated and posted on the ground this	day of June, 2

Locator
Phoenix Cement Company (Owner)

Martin T. Etcheverry, RLS (Agent)

2011 AUG - 3 A 11: 10

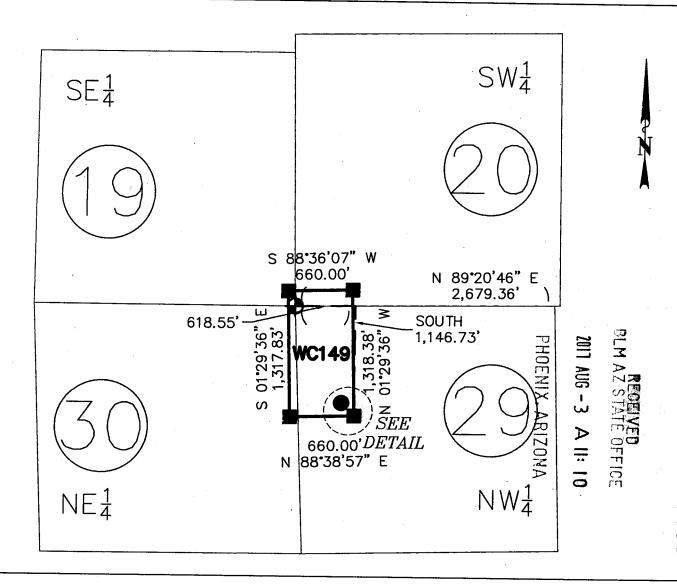
PLACER MINING CLAIM

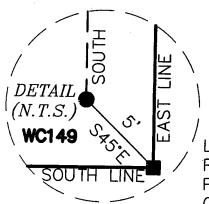
MAMMOTH MINING DISTRICT, PINAL COUNTY, ARIZONA

LOCATED IN THE  $SE_4^1$ , OF SECTION 19, THE  $SW_4^1$ , OF SECTION 20, THE  $NE_4^1$ ,

OF SECTION 30, AND THE  $NW_4^1$ , OF SECTION 29, TOWNSHIP 9 SOUTH,

RANGE 18 EAST OF THE GILA AND SALT RIVER MERIDIAN, ARIZONA





- LOCATION MONUMENT 1.5"X1.5" POST WITH PLASTIC BOTTLE ATTACHED CONTAINING THE LOCATION NOTICE

- 1.5"X1.5" WOOD POST

► - 1939 GLO BRASS CAP NW CORNER SECTION 29

CLAIM ACREAGE = 19.97+/- ACRES

LOCATOR
PHOENIX CEMENT COMPANY
P.O. BOX 428
CLARKDALE, ARIZONA 86324

SCALE: 1" = 1000' 0 500 1000 2000

## **Notice of Mining Location - Placer Claim**

Notice is hereby given that the **WHITE CLIFFS 150** placer mining claim has been located by Phoenix Cement Company, a Division of the Salt River Pima Maricopa Indian Community, a Federally-recognized Indian Tribe, doing business as Salt River Materials Group, whose current mailing address is: P.O. Box 428, Clarkdale, AZ 86324.

The claim is located in the Mammoth Mining District, Pinal County, Arizona, and lies within the southwest quarter of Section 20 and the northwest quarter of Section 29, Township 9 South, Range 18 East of the Gila and Salt River Meridian. The course of the claim is North to South.

The claim is marked by five substantial posts; one post at the location monument and one post at each corner. All monuments are appropriately labeled  $1\,\%$ " x  $1\,\%$ " wood posts extending 4 feet above the ground. The location monument is set inside the southwest corner of the claim, approximately 3.5 feet east of the West line and 3.5 feet north of the South line of the claim.

The claim is 1,320 feet or less in the North South direction and 660 feet or less in the East West direction and more particularly described as follows:

Commencing at a 1939 GLO brass cap at the northwest corner of said section 29, thence N89°20'46"E a distance of 625.62 feet along the north line of section 29 thence S00°00'00"E a distance of 1,146.81 feet to a post, the location monument, thence S45°00'00"W a distance of 5.00 feet to a post at the southwest corner of the claim and THE POINT OF BEGINNING; thence N88°38'57"E a distance of 660.00 feet to a post; thence N01°29'35"W a distance of 1,318.92 feet to a post; thence S88°36'07"W a distance of 660.00 feet to a post; thence S01°29'36"E a distance of 1,318.38 feet to THE POINT OF BEGINNING. Said claim has an area of 19.98 Acres+/more or less.

The undersigned agent claims the ground as described above and set forth on the attached map of White Cliffs 150 in Section 20 and Section 29, Township 9 South, Range 18 East of the Gila and Salt River Meridian.

Located and posted on the ground this _	S     day of June, 2017	CHISOHG	2017 AUG	BLM AZ
Locator Phoenix Cement Company (Owner)	Medn & Telling Martin T. Etcheverry, RLS (Agent)	X. ARIZOHA I	-3 A II: IC	STATE OFFICE

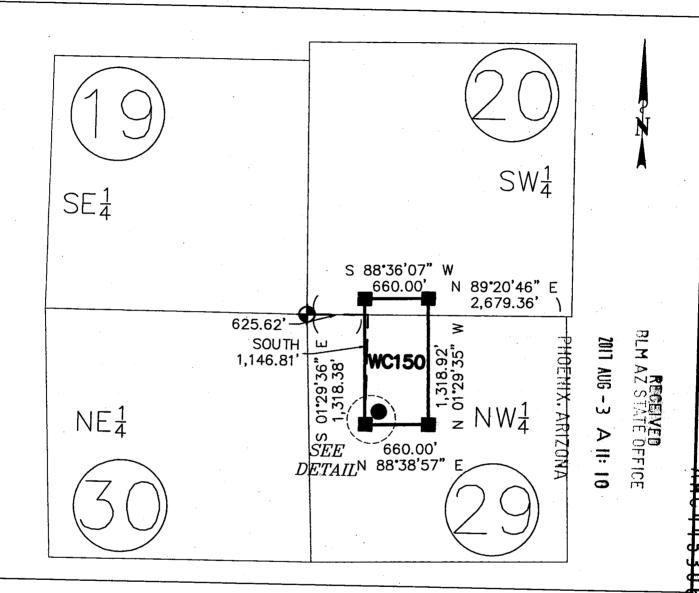
PLACER MINING CLAIM

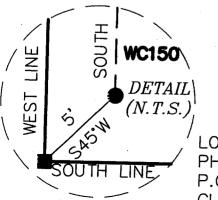
MAMMOTH MINING DISTRICT, PINAL COUNTY, ARIZONA

LOCATED IN THE SW<sup>1</sup><sub>4</sub>, OF SECTION 20, AND THE NW<sup>1</sup><sub>4</sub>, OF SECTION 29,

TOWNSHIP 9 SOUTH, RANGE 18 EAST OF THE GILA AND SALT RIVER

MERIDIAN, ARIZONA





\*\*\* LEGEND \*\*\*

- LOCATION MONUMENT 1.5"X1.5" POST WITH PLASTIC BOTTLE ATTACHED CONTAINING THE LOCATION NOTICE

- 1.5"X1.5" WOOD POST

- 1939 GLO BRASS CAP NW CORNER SECTION 29

CLAIM ACREAGE = 19.98+/- ACRES

LOCATOR
PHOENIX CEMENT COMPANY
P.O. BOX 428
CLARKDALE, ARIZONA 86324

SCALE: 1" = 1000' 0 500 1000 2000

## **Notice of Mining Location - Placer Claim**

Notice is hereby given that the **WHITE CLIFFS 151** placer mining claim has been located by Phoenix Cement Company, a Division of the Salt River Pima Maricopa Indian Community, a Federally-recognized Indian Tribe, doing business as Salt River Materials Group, whose current mailing address is: P.O. Box 428, Clarkdale, AZ 86324.

The claim is located in the Mammoth Mining District, Pinal County, Arizona, and lies within the southwest quarter of Section 20 and the northwest quarter of Section 29, Township 9 South, Range 18 East of the Gila and Salt River Meridian. The course of the claim is North to South.

The claim is marked by five substantial posts; one post at the location monument and one post at each corner. All monuments are appropriately labeled  $1\,\%$ " x  $1\,\%$ " wood posts extending 4 feet above the ground. The location monument is set inside the southeast corner of the claim, approximately 3.5 feet west of the East line and 3.5 feet north of the South line of the claim.

The claim is 1,320 feet or less in the North South direction and 660 feet or less in the East West direction and more particularly described as follows:

Commencing at a 1939 GLO brass cap at the northwest corner of said section 29, thence N89°20'46"E a distance of 1,938.26 feet along the north line of section 29 thence S00°00'00"E a distance of 1,130.67 feet to a post, the location monument, thence S45°00'00"E a distance of 5.00 feet to a post at the southeast corner of the claim and THE POINT OF BEGINNING; thence N01°29'35"W a distance of 1,319.46 feet to a post; thence S88°36'07"W a distance of 660.00 feet to a post; thence S01°29'35"E a distance of 1,318.92 feet to a post; thence N88°38'57"E a distance of 660.00 feet to THE POINT OF BEGINNING. Said claim has an area of 19.99 Acres+/-more or less.

The undersigned agent claims the ground as described above and set forth on the attached map of White Cliffs 151 in Section 20 and Section 29, Township 9 South, Range 18 East of the Gila and Salt River Meridian.

Located and posted on the ground this day of June, 2017	<u>.                                    </u>	20	ျာ
Phoenix Cement Company (Owner)  Martin T. Etcheverry, R.S. (Agent)	HOEMIX. ARIZONA	11 AUG -3 A II: []	MAZ STATE OFFICE

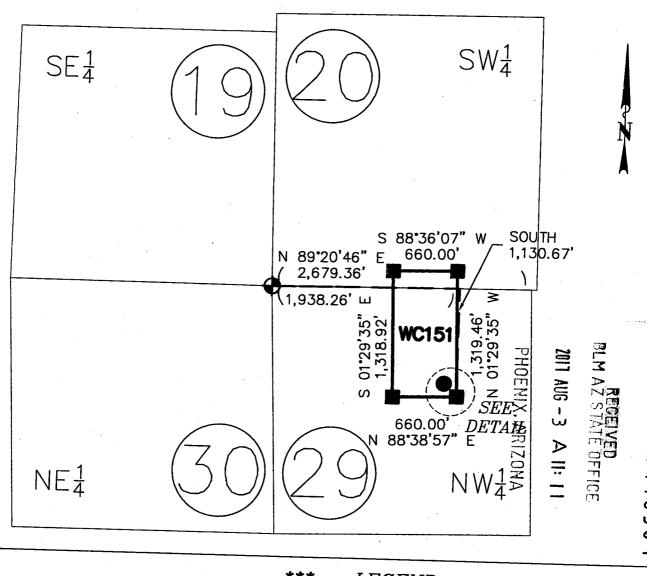
PLACER MINING CLAIM

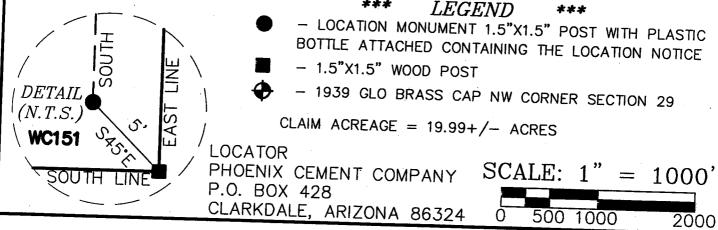
MAMMOTH MINING DISTRICT, PINAL COUNTY, ARIZONA

LOCATED IN THE SW4, OF SECTION 20, AND THE NW4, OF SECTION 29,

TOWNSHIP 9 SOUTH, RANGE 18 EAST OF THE GILA AND SALT RIVER

MERIDIAN, ARIZONA





# Notice of Mining Location - Placer Claim

Notice is hereby given that the **WHITE CLIFFS 152** placer mining claim has been located by Phoenix Cement Company, a Division of the Salt River Pima Maricopa Indian Community, a Federally-recognized Indian Tribe, doing business as Salt River Materials Group, whose current mailing address is: P.O. Box 428, Clarkdale, AZ 86324.

The claim is located in the Mammoth Mining District, Pinal County, Arizona, and lies within the southwest quarter of Section 20 and the northwest quarter of Section 29, Township 9 South, Range 18 East of the Gila and Salt River Meridian. The course of the claim is North to South.

The claim is marked by five substantial posts; one post at the location monument and one post at each corner. All monuments are appropriately labeled  $1 \frac{1}{2}$ " x  $1 \frac{1}{2}$ " wood posts extending 4 feet above the ground. The location monument is set inside the southwest corner of the claim, approximately 3.5 feet east of the West line and 3.5 feet north of the South line of the claim.

The claim is 1,320 feet or less in the North South direction and 660 feet or less in the East West direction and more particularly described as follows:

Commencing at a 1939 GLO brass cap at the northwest corner of said section 29, thence N89°20'46"E a distance of 1,945.34 feet along the north line of section 29 thence S00°00'00"W a distance of 1,130.75 feet to a post, the location monument, thence S45°00'00"W a distance of 5.00 feet to a post at the southwest corner of the claim and THE POINT OF BEGINNING; thence N88°38'57"E a distance of 660.00 feet to a post; thence N01°29'35"W a distance of 1,320.00 feet to a post; thence S88°36'07"W a distance of 660.00 feet to a post; thence S01°29'35"E a distance of 1,319.46 feet to THE POINT OF BEGINNING. Said claim has an area of 20.00 Acres+/-more or less.

The undersigned agent claims the ground as described above and set forth on the attached map of White Cliffs 152 in Section 20 and Section 29, Township 9 South, Range 18 East of the Gila and Salt River Meridian.

Located and posted on the ground this	day of June, 2017	PHOEM	2017 AUG	BLM AZ
Locator Phoenix Cement Company (Owner)	Martin T. Etcheverry, RLS (Agent)	X. ARIZONA	-3 A II: []	STATE OFFICE

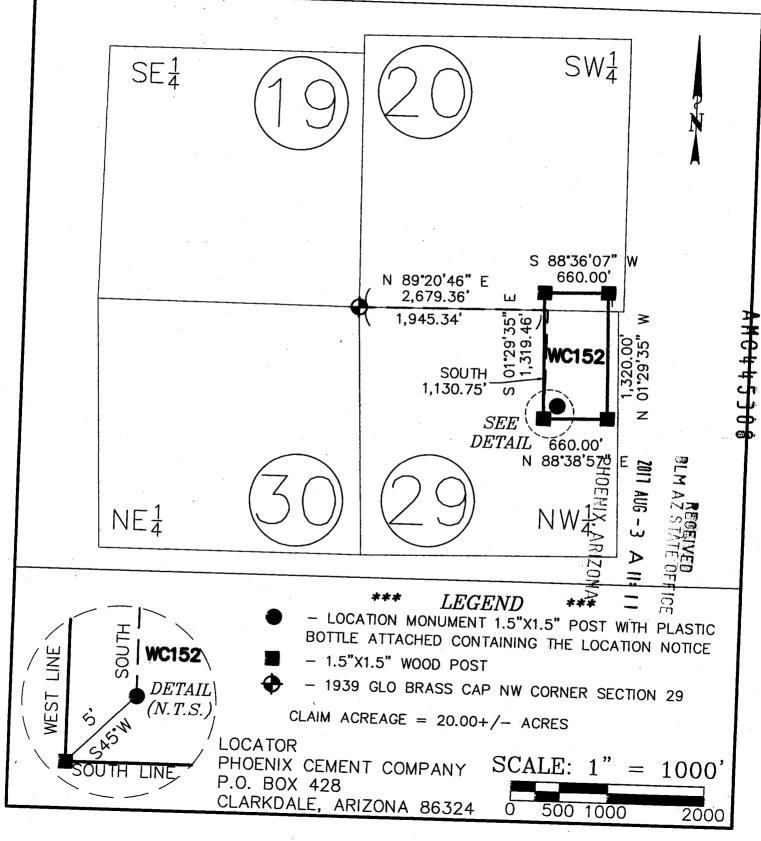
PLACER MINING CLAIM

MAMMOTH MINING DISTRICT, PINAL COUNTY, ARIZONA

LOCATED IN THE SW4, OF SECTION 20, AND THE NW4, OF SECTION 29,

TOWNSHIP 9 SOUTH, RANGE 18 EAST OF THE GILA AND SALT RIVER

MERIDIAN, ARIZONA



# **Notice of Mining Location - Placer Claim**

Notice is hereby given that the **WHITE CLIFFS 153** placer mining claim has been located by Phoenix Cement Company, a Division of the Salt River Pima Maricopa Indian Community, a Federally-recognized Indian Tribe, doing business as Salt River Materials Group, whose current mailing address is: P.O. Box 428, Clarkdale, AZ 86324.

The claim is located in the Mammoth Mining District, Pinal County, Arizona, and lies within the northwest quarter of Section 30, Township 9 South, Range 18 East of the Gila and Salt River Meridian. The course of the claim is North to South.

The claim is marked by five substantial posts; one post at the location monument and one post at each corner. All monuments are appropriately labeled 1 %" x 1 %" wood posts extending 4 feet above the ground. The location monument is set inside the northeast corner of the claim, approximately 3.5 feet west of the East line and 3.5 feet south of the North line of the claim.

The claim is 1,320 feet or less in the North South direction and 660 feet or less in the East West direction and more particularly described as follows:

Commencing at a 1939 GLO brass cap at the north quarter corner of said section 30, thence N89°31'11"W a distance of 1,963.62 feet along the north line of section 30 thence S00°00'00"E a distance of 1,295.23 feet to a post, the location monument, thence N45°00'00"E a distance of 5.00 feet to a post at the northeast corner of the claim and THE POINT OF BEGINNING; thence S88°38'57"W a distance of 660.00 feet to a post; thence S03°25'40"E a distance of 1,314.39 feet to a post; thence N88°41'23"E a distance of 660.00 feet to a post; thence N03°25'37"W a distance of 1,314.85 feet to THE POINT OF BEGINNING. Said claim has an area of 19.91 Acres+/-more or less.

The undersigned agent claims the ground as described above and set forth on the attached map of White Cliffs 153 in Section 30, Township 9 South, Range 18 East of the Gila and Salt River Meridian.

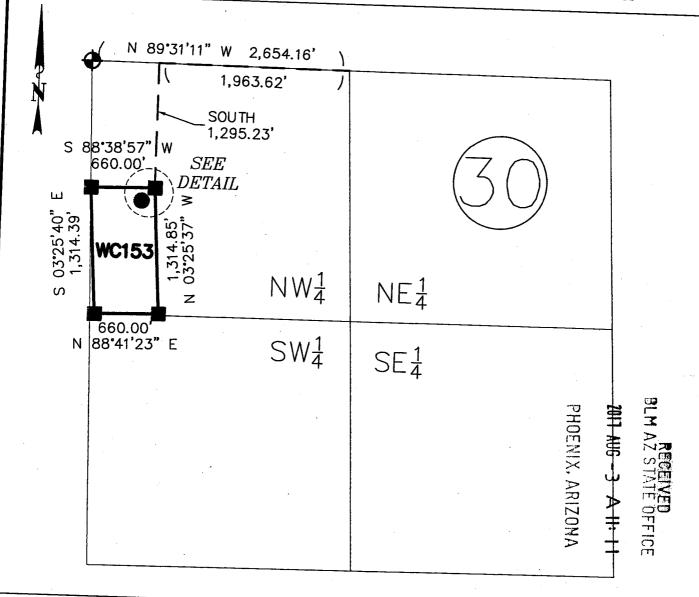
Located and posted on the ground this _	말 day of June, 2017	PHOEN	2017 AUG	BLM AZ
Locator Phoenix Cement Company (Owner)	Martin T. Etcheverry, RLS (Agent)	IX. ARIZONA	3 A II: II	STATE OFFICE

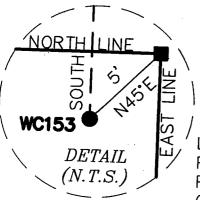
PLACER MINING CLAIM

MAMMOTH MINING DISTRICT, PINAL COUNTY, ARIZONA

LOCATED IN THE NW<sup>1</sup><sub>4</sub>, OF SECTION 30, TOWNSHIP 9 SOUTH, RANGE 18

EAST OF THE GILA AND SALT RIVER MERIDIAN, ARIZONA





#### \*\*\* LEGEND \*\*\*

- LOCATION MONUMENT 1.5"X1.5" POST WITH PLASTIC BOTTLE ATTACHED CONTAINING THE LOCATION NOTICE
- 1.5"X1.5" WOOD POST
- 1939 GLO BRASS CAP N1/4 CORNER SECTION 30

CLAIM ACREAGE = 19.91+/- ACRES

LOCATOR
PHOENIX CEMENT COMPANY

P.O. BOX 428
CLARKDALE, ARIZONA 86324

SCALE: 1" = 1000' 0 500 1000 2000

# **Notice of Mining Location - Placer Claim**

Notice is hereby given that the **WHITE CLIFFS 154** placer mining claim has been located by Phoenix Cement Company, a Division of the Salt River Pima Maricopa Indian Community, a Federally-recognized Indian Tribe, doing business as Salt River Materials Group, whose current mailing address is: P.O. Box 428, Clarkdale, AZ 86324.

The claim is located in the Mammoth Mining District, Pinal County, Arizona, and lies within the northwest quarter of Section 30, Township 9 South, Range 18 East of the Gila and Salt River Meridian. The course of the claim is North to South.

The claim is marked by five substantial posts; one post at the location monument and one post at each corner. All monuments are appropriately labeled  $1 \frac{1}{2}$ " x  $1 \frac{1}{2}$ " wood posts extending 4 feet above the ground. The location monument is set inside the northwest corner of the claim, approximately 3.5 feet east of the West line and 3.5 feet south of the North line of the claim.

The claim is 1,320 feet or less in the North South direction and 660 feet or less in the East West direction and more particularly described as follows:

Commencing at a 1939 GLO brass cap at the north quarter corner of said section 30, thence N89°31'11"W a distance of 1,956.55 feet along the north line of section 30 thence S00°00'00"E a distance of 1,295.18 feet to a post, the location monument, thence N45°00'00"W a distance of 5.00 feet to a post at the northwest corner of the claim and THE POINT OF BEGINNING; thence S03°25'37"E a distance of 1,314.85 feet to a post; thence N88°41'23"E a distance of 660.00 feet to a post; thence N03°25'35"W a distance of 1,315.32 feet to a post; thence S88°38'57"W a distance of 660.00 feet to THE POINT OF BEGINNING. Said claim has an area of 19.91 Acres+/- more or less.

The undersigned agent claims the ground as described above and set forth on the attached map of White Cliffs 154 in Section 30, Township 9 South, Range 18 East of the Gila and Salt River Meridian.

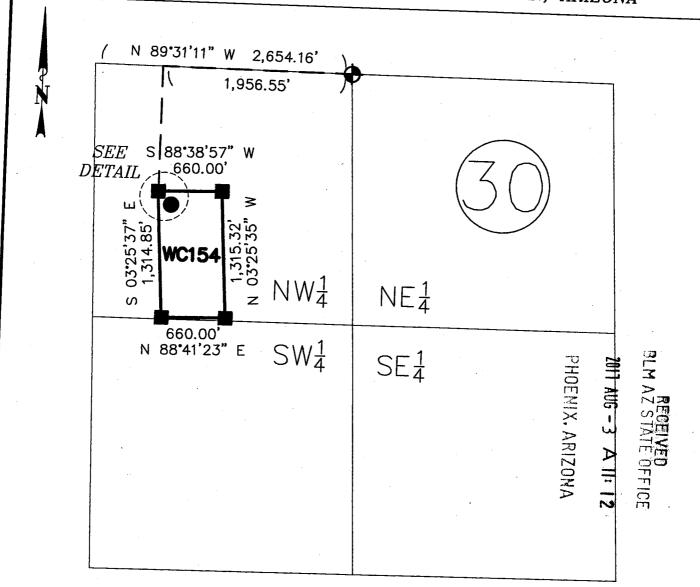
Located and posted on the ground this _	(3 day of June, 2017	30Hc	2017 A	BLM A
Locator Phoenix Cement Company (Owner)	Martin T. Etchwarze Black	NIX. AF	U6 - 3	ZSTATI
	Martin T. Etcheverry, RLS (Agent)	ANOZIS	A II: 12	EOFFICE

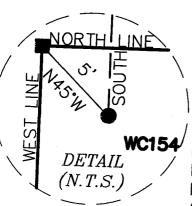
PLACER MINING CLAIM

MAMMOTH MINING DISTRICT, PINAL COUNTY, ARIZONA

LOCATED IN THE NW<sup>1</sup><sub>4</sub>, OF SECTION 30, TOWNSHIP 9 SOUTH, RANGE 18

EAST OF THE GILA AND SALT RIVER MERIDIAN, ARIZONA





- LOCATION MONUMENT 1.5"X1.5" POST WITH PLASTIC BOTTLE ATTACHED CONTAINING THE LOCATION NOTICE

- 1.5"X1.5" WOOD POST

→ - 1939 GLO BRASS CAP N1/4 CORNER SECTION 30

CLAIM ACREAGE = 19.91+/- ACRES

LOCATOR
PHOENIX CEMENT COMPANY
P.O. BOX 428
CLARKDALE, ARIZONA 86324

SCALE: 1" = 1000'

0 500 1000 2000

# Notice of Mining Location - Placer Claim

Notice is hereby given that the **WHITE CLIFFS 155** placer mining claim has been located by Phoenix Cement Company, a Division of the Salt River Pima Maricopa Indian Community, a Federally-recognized Indian Tribe, doing business as Salt River Materials Group, whose current mailing address is: P.O. Box 428, Clarkdale, AZ 86324.

The claim is located in the Mammoth Mining District, Pinal County, Arizona, and lies within the northwest quarter of Section 30, Township 9 South, Range 18 East of the Gila and Salt River Meridian. The course of the claim is North to South.

The claim is marked by five substantial posts; one post at the location monument and one post at each corner. All monuments are appropriately labeled  $1\,\%$ " x  $1\,\%$ " wood posts extending 4 feet above the ground. The location monument is set inside the northeast corner of the claim, approximately 3.5 feet west of the East line and 3.5 feet south of the North line of the claim.

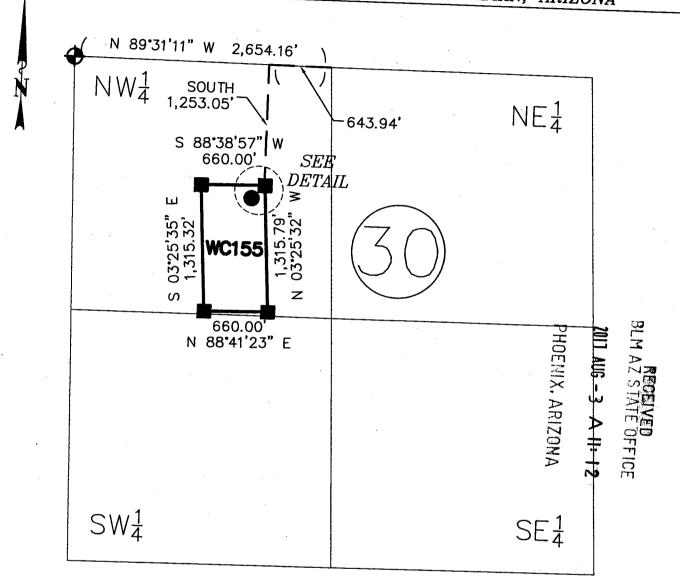
The claim is 1,320 feet or less in the North South direction and 660 feet or less in the East West direction and more particularly described as follows:

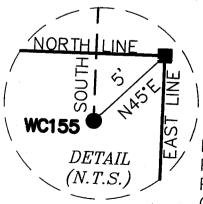
Commencing at a 1939 GLO brass cap at the north quarter corner of said section 30, thence N89°31'11"W a distance of 643.94 feet along the north line of section 30 thence S00°00'00"E a distance of 1,253.05 feet to a post, the location monument, thence N45°00'00"E a distance of 5.00 feet to a post at the northeast corner of the claim and THE POINT OF BEGINNING; thence S88°38'57"W a distance of 660.00 feet to a post; thence S03°25'35"E a distance of 1,315.32 feet to a post; thence N88°41'23"E a distance of 660.00 feet to a post; thence N03°25'32"W a distance of 1,315.79 feet to THE POINT OF BEGINNING. Said claim has an area of 19.92 Acres+/-more or less.

The undersigned agent claims the ground as described above and set forth on the attached map of White Cliffs 155 in Section 30, Township 9 South, Range 18 East of the Gila and Salt River Meridian.

Located and posted on the ground this day of June, 2017	PHOENI	2017 AUG	BLM AZ
Locator Phoenix Cement Company (Owner)  Martin T. Etcheverry, RLS (Agent)	X. ARIZONA	-3 A II: 12	STATE OFFICE

PLACER MINING CLAIM MAMMOTH MINING DISTRICT, PINAL COUNTY, ARIZONA LOCATED IN THE NW1, OF SECTION 30, TOWNSHIP 9 SOUTH, RANGE 18 EAST OF THE GILA AND SALT RIVER MERIDIAN, ARIZONA





#### LEGEND

- LOCATION MONUMENT 1.5"X1.5" POST WITH PLASTIC BOTTLE ATTACHED CONTAINING THE LOCATION NOTICE
- 1.5"X1.5" WOOD POST
- 1939 GLO BRASS CAP N1/4 CORNER SECTION 30

CLAIM ACREAGE = 19.92+/- ACRES

LOCATOR PHOENIX CEMENT COMPANY P.O. BOX 428 CLARKDALE, ARIZONA 86324

SCALE: 1" = 1000'500 1000

<u>20</u>00

## Notice of Mining Location - Placer Claim

Notice is hereby given that the **WHITE CLIFFS 156** placer mining claim has been located by Phoenix Cement Company, a Division of the Salt River Pima Maricopa Indian Community, a Federally-recognized Indian Tribe, doing business as Salt River Materials Group, whose current mailing address is: P.O. Box 428, Clarkdale, AZ 86324.

The claim is located in the Mammoth Mining District, Pinal County, Arizona, and lies within the northwest quarter of Section 30, Township 9 South, Range 18 East of the Gila and Salt River Meridian. The course of the claim is North to South.

The claim is marked by five substantial posts; one post at the location monument and one post at each corner. All monuments are appropriately labeled 1 %" x 1 %" wood posts extending 4 feet above the ground. The location monument is set inside the northwest corner of the claim, approximately 3.5 feet east of the West line and 3.5 feet south of the North line of the claim.

The claim is 1,320 feet or less in the North South direction and 660 feet or less in the East West direction and more particularly described as follows:

Commencing at a 1939 GLO brass cap at the north quarter corner of said section 30, thence N89°31'11"W a distance of 636.87 feet along the north line of section 30 thence S00°00'00"E a distance of 1,252.99 feet to a post, the location monument, thence N45°00'00"W a distance of 5.00 feet to a post at the northwest corner of the claim and THE POINT OF BEGINNING; thence S03°25'32"E a distance of 1,315.79 feet to a post; thence N88°41'23"E a distance of 660.00 feet to a post; thence N03°25'29"W a distance of 1,316.26 feet to a post; thence S88°38'57"W a distance of 660.00 feet to THE POINT OF BEGINNING. Said claim has an area of 19.93 Acres+/-more or less.

The undersigned agent claims the ground as described above and set forth on the attached map of White Cliffs 156 in Section 30, Township 9 South, Range 18 East of the Gila and Salt River Meridian.

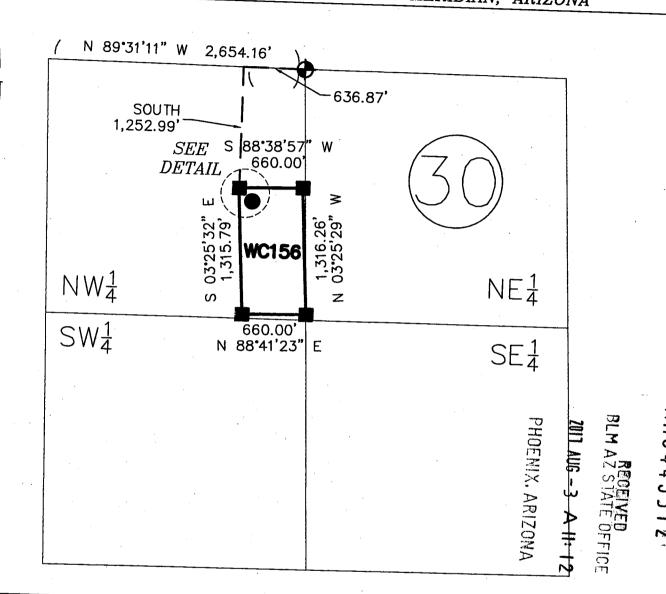
Located and posted on the ground this day of June, 2017	PHOENI	2017 AUG	BLM AZ
Phoenix Cement Company (Owner)  Martin T. Etcheverry, RLS (Agent)	ARIZONA	-3 A II: 12	STATE OFFICE

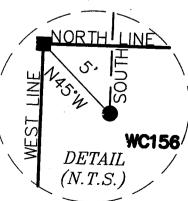
PLACER MINING CLAIM

MAMMOTH MINING DISTRICT, PINAL COUNTY, ARIZONA

LOCATED IN THE NW1, OF SECTION 30, TOWNSHIP 9 SOUTH, RANGE 18

EAST OF THE GILA AND SALT RIVER MERIDIAN, ARIZONA





- LOCATION MONUMENT 1.5"X1.5" POST WITH PLASTIC BOTTLE ATTACHED CONTAINING THE LOCATION NOTICE
- 1.5"X1.5" WOOD POST
- 1939 GLO BRASS CAP N1/4 CORNER SECTION 30

CLAIM ACREAGE = 19.93+/- ACRES

LOCATOR
PHOENIX CEMENT COMPANY
P.O. BOX 428
CLARKDALE, ARIZONA 86324

SCALE: 1" = 1000' 0 500 1000 2000

# Notice of Mining Location - Placer Claim

Notice is hereby given that the **WHITE CLIFFS 157** placer mining claim has been located by Phoenix Cement Company, a Division of the Salt River Pima Maricopa Indian Community, a Federally-recognized Indian Tribe, doing business as Salt River Materials Group, whose current mailing address is: P.O. Box 428, Clarkdale, AZ 86324.

The claim is located in the Mammoth Mining District, Pinal County, Arizona, and lies within the northwest quarter and northeast quarter of Section 30, Township 9 South, Range 18 East of the Gila and Salt River Meridian. The course of the claim is North to South.

The claim is marked by five substantial posts; one post at the location monument and one post at each corner. All monuments are appropriately labeled 1 %" x 1 %" wood posts extending 4 feet above the ground. The location monument is set inside the northeast corner of the claim, approximately 3.5 feet west of the East line and 3.5 feet south of the North line of the claim.

The claim is 1,320 feet or less in the North South direction and 660 feet or less in the East West direction and more particularly described as follows:

Commencing at a 1939 GLO brass cap at the north quarter corner of said section 30, thence S89°50'23"E a distance of 675.72 feet along the north line of section 30 thence S00°00'00"E a distance of 1,214.64 feet to a post, the location monument, thence N45°00'00"E a distance of 5.00 feet to a post at the northeast corner of the claim and THE POINT OF BEGINNING; thence S88°38'57"W a distance of 660.00 feet to a post; thence S03°25'29"E a distance of 1,316.26 feet to a post; thence N88°41'23"E a distance of 660.00 feet to a post; thence N03°25'27"W a distance of 1,316.73 feet to THE POINT OF BEGINNING. Said claim has an area of 19.93 Acres+/-more or less.

The undersigned agent claims the ground as described above and set forth on the attached map of White Cliffs 157 in Section 30, Township 9 South, Range 18 East of the Gila and Salt River Meridian.

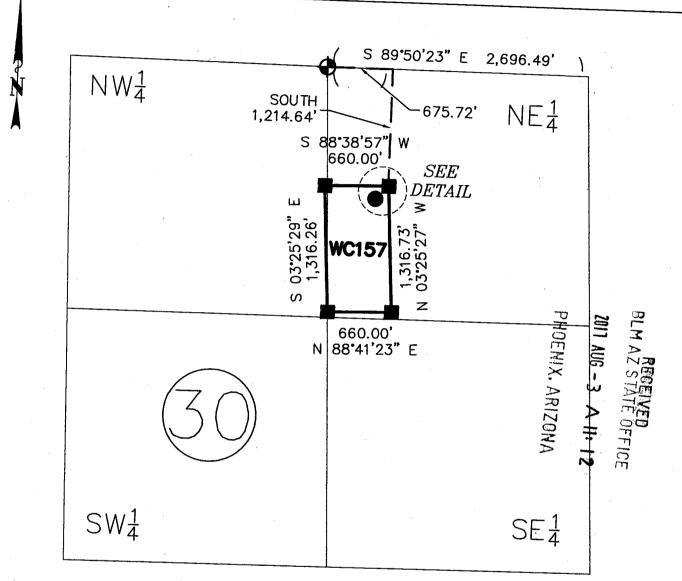
Located and posted on the ground this day of June, 2017	PHOEN	2017 AUG	BLM AZ
Phoenix Cement Company (Owner)  Martin T. Etcheverry, RLS (Agent)	X. ARIZONA	-3 A II: 12	STATE OFFICE

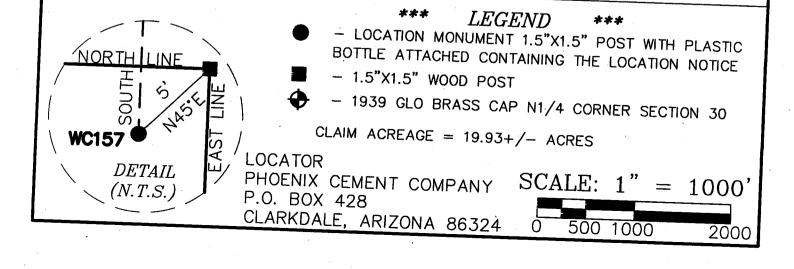
PLACER MINING CLAIM

MAMMOTH MINING DISTRICT, PINAL COUNTY, ARIZONA

LOCATED IN THE NW4, & NE4, OF SECTION 30, TOWNSHIP 9 SOUTH,

RANGE 18 EAST OF THE GILA AND SALT RIVER MERIDIAN, ARIZONA





# Notice of Mining Location - Placer Claim

Notice is hereby given that the **WHITE CLIFFS 158** placer mining claim has been located by Phoenix Cement Company, a Division of the Salt River Pima Maricopa Indian Community, a Federally-recognized Indian Tribe, doing business as Salt River Materials Group, whose current mailing address is: P.O. Box 428, Clarkdale, AZ 86324.

The claim is located in the Mammoth Mining District, Pinal County, Arizona, and lies within the northeast quarter of Section 30, Township 9 South, Range 18 East of the Gila and Salt River Meridian. The course of the claim is North to South.

The claim is marked by five substantial posts; one post at the location monument and one post at each corner. All monuments are appropriately labeled  $1 \frac{1}{2}$ " x  $1 \frac{1}{2}$ " wood posts extending 4 feet above the ground. The location monument is set inside the northwest corner of the claim, approximately 3.5 feet east of the West line and 3.5 feet south of the North line of the claim.

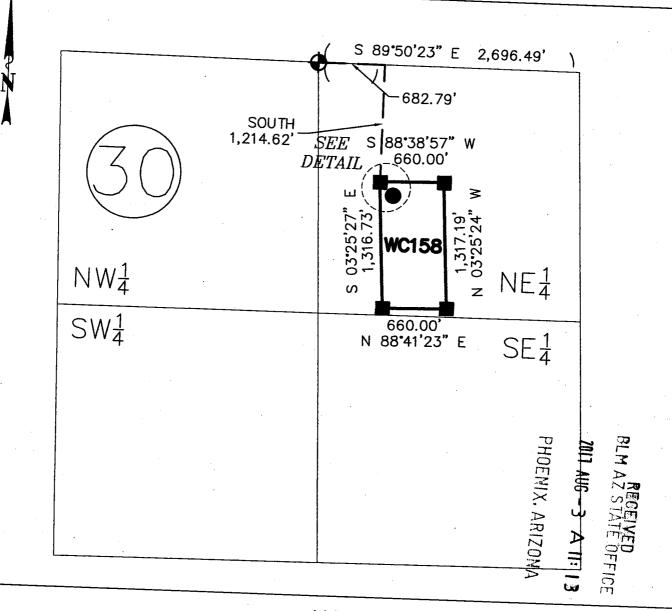
The claim is 1,320 feet or less in the North South direction and 660 feet or less in the East West direction and more particularly described as follows:

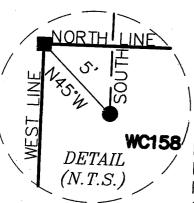
Commencing at a 1939 GLO brass cap at the north quarter corner of said section 30, thence S89°50'23"E a distance of 682.79 feet along the north line of section 30 thence S00°00'00"E a distance of 1,214.62 feet to a post, the location monument, thence N45°00'00"W a distance of 5.00 feet to a post at the northwest corner of the claim and THE POINT OF BEGINNING; thence S03°25'27"E a distance of 1,316.73 feet to a post; thence N88°41'23"E a distance of 660.00 feet to a post; thence N03°25'24"W a distance of 1,317.19 feet to a post; thence S88°38'57"W a distance of 660.00 feet to THE POINT OF BEGINNING. Said claim has an area of 19.94 Acres+/-more or less.

The undersigned agent claims the ground as described above and set forth on the attached map of White Cliffs 158 in Section 30, Township 9 South, Range 18 East of the Gila and Salt River Meridian.

Located and posted on the ground this day of June,	2017	2017 AUG	BLM AZ
Phoenix Cement Company (Owner)  Martin T. Etcheverry, F.	RLS (Agent)	-3 A II: 13	STATE OFFICE

PLACER MINING CLAIM MAMMOTH MINING DISTRICT, PINAL COUNTY, ARIZONA LOCATED IN THE NE4, OF SECTION 30, TOWNSHIP 9 SOUTH, RANGE 18 EAST OF THE GILA AND SALT RIVER MERIDIAN, ARIZONA





LEGEND

- LOCATION MONUMENT 1.5"X1.5" POST WITH PLASTIC BOTTLE ATTACHED CONTAINING THE LOCATION NOTICE


- 1.5"X1.5" WOOD POST

- 1939 GLO BRASS CAP N1/4 CORNER SECTION 30

CLAIM ACREAGE = 19.94+/- ACRES

LOCATOR PHOENIX CEMENT COMPANY P.O. BOX 428 CLARKDALE, ARIZONA 86324

SCALE: 1" = 1000'



# Notice of Mining Location - Placer Claim

Notice is hereby given that the **WHITE CLIFFS 159** placer mining claim has been located by Phoenix Cement Company, a Division of the Salt River Pima Maricopa Indian Community, a Federally-recognized Indian Tribe, doing business as Salt River Materials Group, whose current mailing address is: P.O. Box 428, Clarkdale, AZ 86324.

The claim is located in the Mammoth Mining District, Pinal County, Arizona, and lies within the northeast quarter of Section 30, Township 9 South, Range 18 East of the Gila and Salt River Meridian. The course of the claim is North to South.

The claim is marked by five substantial posts; one post at the location monument and one post at each corner. All monuments are appropriately labeled 1 %" x 1 %" wood posts extending 4 feet above the ground. The location monument is set inside the northeast corner of the claim, approximately 3.5 feet west of the East line and 3.5 feet south of the North line of the claim.

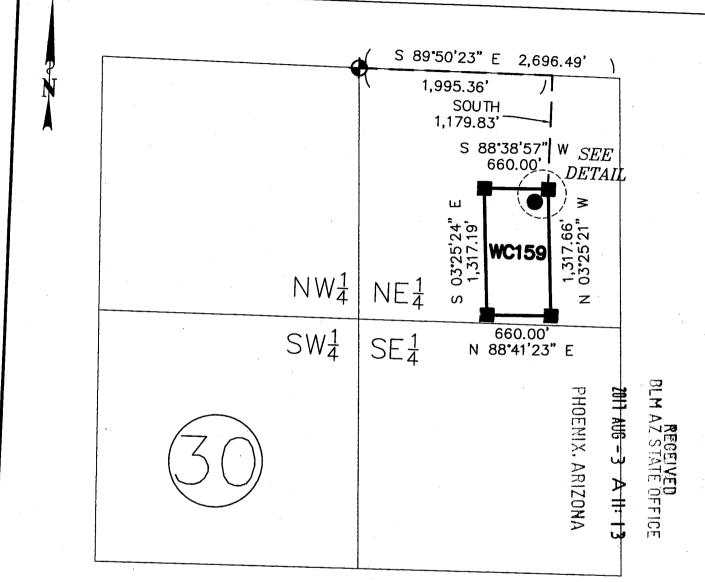
The claim is 1,320 feet or less in the North South direction and 660 feet or less in the East West direction and more particularly described as follows:

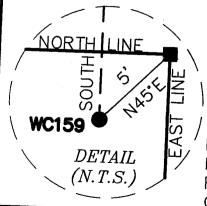
Commencing at a 1939 GLO brass cap at the north quarter corner of said section 30, thence S89°50'23"E a distance of 1,995.36 feet along the north line of section 30 thence S00°00'00"E a distance of 1,179.83 feet to a post, the location monument, thence N45°00'00"E a distance of 5.00 feet to a post at the northeast corner of the claim and THE POINT OF BEGINNING; thence S88°38'57"W a distance of 660.00 feet to a post; thence S03°25'24"E a distance of 1,317.19 feet to a post; thence N88°41'23"E a distance of 660.00 feet to a post; thence N03°25'21"W a distance of 1,317.66 feet to THE POINT OF BEGINNING. Said claim has an area of 19.95 Acres+/-more or less.

The undersigned agent claims the ground as described above and set forth on the attached map of White Cliffs 159 in Section 30, Township 9 South, Range 18 East of the Gila and Salt River Meridian.

Located and posted on the ground this _	의 day of June, 2017	PHOENIX	2017 AUG	BLM AZ S
Locator Phoenix Cement Company (Owner)	Martin T. Etcheverry, RLS (Agent)	(, ARIZONA	-3 A II: 13	TATE OFFICE

PLACER MINING CLAIM MAMMOTH MINING DISTRICT, PINAL COUNTY, ARIZONA LOCATED IN THE NE4, OF SECTION 30, TOWNSHIP 9 SOUTH, RANGE 18 EAST OF THE GILA AND SALT RIVER MERIDIAN, ARIZONA





#### **LEGEND**

- LOCATION MONUMENT 1.5"X1.5" POST WITH PLASTIC BOTTLE ATTACHED CONTAINING THE LOCATION NOTICE
- 1.5"X1.5" WOOD POST
- 1939 GLO BRASS CAP N1/4 CORNER SECTION 30

CLAIM ACREAGE = 19.95+/- ACRES

LOCATOR PHOENIX CEMENT COMPANY P.O. BOX 428 CLARKDALE, ARIZONA 86324

SCALE: 1" 1000' 500

1000

2000

#### **Notice of Mining Location - Placer Claim**

Notice is hereby given that the **WHITE CLIFFS 160** placer mining claim has been located by Phoenix Cement Company, a Division of the Salt River Pima Maricopa Indian Community, a Federally-recognized Indian Tribe, doing business as Salt River Materials Group, whose current mailing address is: P.O. Box 428, Clarkdale, AZ 86324.

The claim is located in the Mammoth Mining District, Pinal County, Arizona, and lies within the northeast quarter of Section 30, Township 9 South, Range 18 East of the Gila and Salt River Meridian. The course of the claim is North to South.

The claim is marked by five substantial posts; one post at the location monument and one post at each corner. All monuments are appropriately labeled 1 %" x 1 %" wood posts extending 4 feet above the ground. The location monument is set inside the northwest corner of the claim, approximately 3.5 feet east of the West line and 3.5 feet south of the North line of the claim.

The claim is 1,320 feet or less in the North South direction and 660 feet or less in the East West direction and more particularly described as follows:

Commencing at a 1939 GLO brass cap at the north quarter corner of said section 30, thence S89°50'23"E a distance of 2,002.43 feet along the north line of section 30 thence S00°00'00"E a distance of 1,179.81 feet to a post, the location monument, thence N45°00'00"W a distance of 5.00 feet to a post at the northwest corner of the claim and THE POINT OF BEGINNING; thence S03°25'21"E a distance of 1,317.66 feet to a post; thence N88°41'23"E a distance of 660.00 feet to a post; thence N03°25'19"W a distance of 1,318.13 feet to a post; thence S88°38'57"W a distance of 660.00 feet to THE POINT OF BEGINNING. Said claim has an area of 19.95 Acres+/more or less.

The undersigned agent claims the ground as described above and set forth on the attached map of White Cliffs 160 in Section 30, Township 9 South, Range 18 East of the Gila and Salt River Meridian.

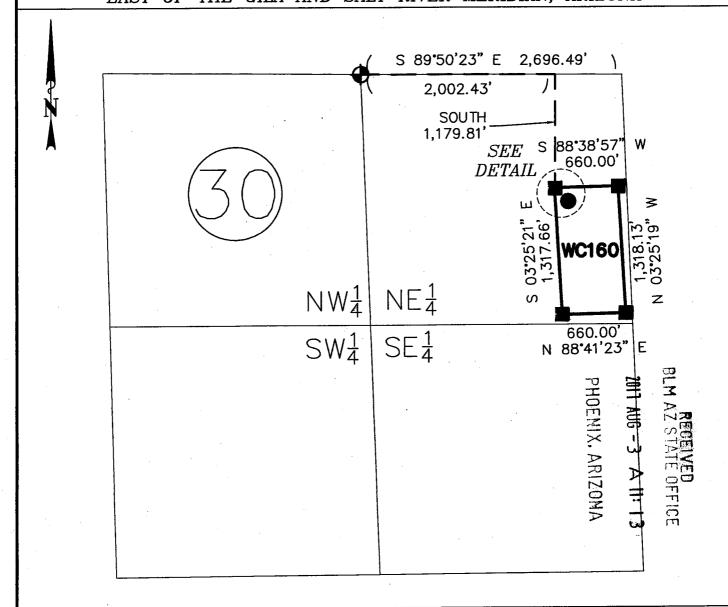
		3	$\equiv$	
Located and posted on the ground this	의 (19 day of June, 2017	NIX.	AUG -	
Locator	Matin to other	ARIZ	$\square$	
Phoenix Cement Company (Owner)	Martin T. Etcheverry, RLS (Agent)	AMOTA	=	

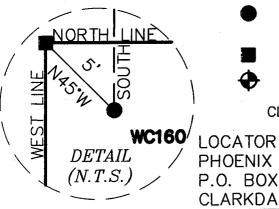
PLACER MINING CLAIM

MAMMOTH MINING DISTRICT, PINAL COUNTY, ARIZONA

LOCATED IN THE NE<sup>1</sup><sub>4</sub>, OF SECTION 30, TOWNSHIP 9 SOUTH, RANGE 18

EAST OF THE GILA AND SALT RIVER MERIDIAN, ARIZONA





#### \*\*\* LEGEND \*\*\*

- LOCATION MONUMENT 1.5"X1.5" POST WITH PLASTIC BOTTLE ATTACHED CONTAINING THE LOCATION NOTICE
- - 1.5"X1.5" WOOD POST
- 1939 GLO BRASS CAP N1/4 CORNER SECTION 30 CLAIM ACREAGE = 19.95+/- ACRES

LOCATOR
PHOENIX CEMENT COMPANY
P.O. BOX 428
CLARKDALE, ARIZONA 86324

SCALE: 1" = 1000' 0 500 1000 2000

#### **Notice of Mining Location - Placer Claim**

Notice is hereby given that the **WHITE CLIFFS 161** placer mining claim has been located by Phoenix Cement Company, a Division of the Salt River Pima Maricopa Indian Community, a Federally-recognized Indian Tribe, doing business as Salt River Materials Group, whose current mailing address is: P.O. Box 428, Clarkdale, AZ 86324.

The claim is located in the Mammoth Mining District, Pinal County, Arizona, and lies within the northeast quarter of Section 30 and the northwest quarter of Section 29, Township 9 South, Range 18 East of the Gila and Salt River Meridian. The course of the claim is North to South.

The claim is marked by five substantial posts; one post at the location monument and one post at each corner. All monuments are appropriately labeled  $1\,\%$ " x  $1\,\%$ " wood posts extending 4 feet above the ground. The location monument is set inside the northeast corner of the claim, approximately 3.5 feet west of the East line and 3.5 feet south of the North line of the claim.

The claim is 1,320 feet or less in the North South direction and 660 feet or less in the East West direction and more particularly described as follows:

Commencing at a 1939 GLO brass cap at the northwest corner of said section 29, thence N89°20'46"E a distance of 618.55 feet along the north line of section 29 thence S00°00'00"E a distance of 1,153.80 feet to a post, the location monument, thence N45°00'00"E a distance of 5.00 feet to a post at the northeast corner of the claim and THE POINT OF BEGINNING; thence S88°38'57"W a distance of 660.00 feet to a post; thence S03°25'19"E a distance of 1,318.13 feet to a post; thence N88°41'23"E a distance of 660.00 feet to a post; thence N03°25'16"W a distance of 1,318.60 feet to THE POINT OF BEGINNING. Said claim has an area of 19.96 Acres+/more or less.

The undersigned agent claims the ground as described above and set forth on the attached map of White Cliffs 161 in Section 30 and Section 29, Township 9 South, Range 18 East of the Gila and Salt River Meridian.

		云	Ξ
Located and posted on the ground this	day of June, 2017	) M	AUG
		×, >	ü
Locator	Waln to theun	R	$\triangleright$
Phoenix Cement Company (Owner)	Martin T. Etcheverry, RLS (Agent)	2	
		$\triangleright$	

# AMC445317

## WHITE CLIFFS 16□

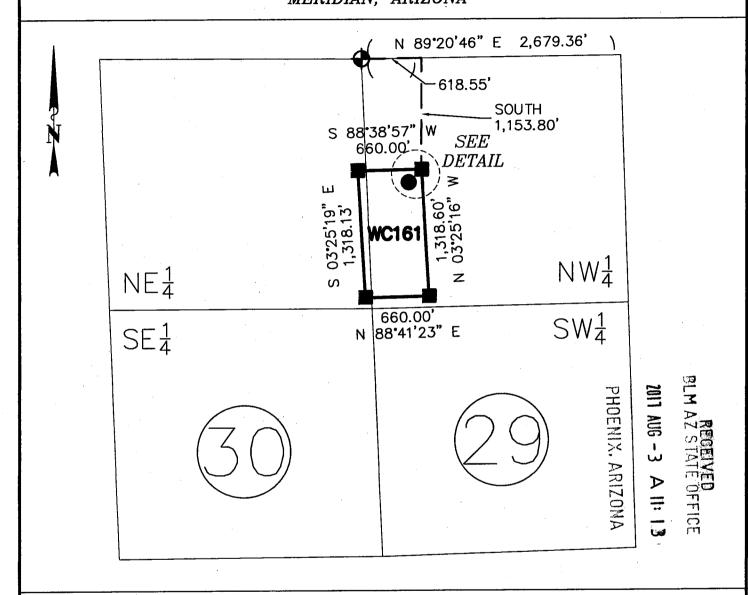
PLACER MINING CLAIM

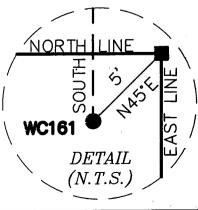
MAMMOTH MINING DISTRICT, PINAL COUNTY, ARIZONA

LOCATED IN THE NE<sup>1</sup><sub>4</sub>, OF SECTION 30, AND THE NW<sup>1</sup><sub>4</sub>, OF SECTION 29,

TOWNSHIP 9 SOUTH, RANGE 18 EAST OF THE GILA AND SALT RIVER

MERIDIAN. ARIZONA






#### \*\*\* LEGEND \*\*\*

- LOCATION MONUMENT 1.5"X1.5" POST WITH PLASTIC BOTTLE ATTACHED CONTAINING THE LOCATION NOTICE
- - 1.5"X1.5" WOOD POST
- → − 1939 GLO BRASS CAP NW CORNER SECTION 29

CLAIM ACREAGE = 19.96+/- ACRES

LOCATOR
PHOENIX CEMENT COMPANY
P.O. BOX 428
CLARKDALE, ARIZONA 86324

SCALE: 1" = 1000'



### **Notice of Mining Location - Placer Claim**

Notice is hereby given that the **WHITE CLIFFS 162** placer mining claim has been located by Phoenix Cement Company, a Division of the Salt River Pima Maricopa Indian Community, a Federally-recognized Indian Tribe, doing business as Salt River Materials Group, whose current mailing address is: P.O. Box 428, Clarkdale, AZ 86324.

The claim is located in the Mammoth Mining District, Pinal County, Arizona, and lies within the northwest quarter of Section 29, Township 9 South, Range 18 East of the Gila and Salt River Meridian. The course of the claim is North to South.

The claim is marked by five substantial posts; one post at the location monument and one post at each corner. All monuments are appropriately labeled  $1 \frac{1}{2}$ " x  $1 \frac{1}{2}$ " wood posts extending 4 feet above the ground. The location monument is set inside the northwest corner of the claim, approximately 3.5 feet east of the West line and 3.5 feet south of the North line of the claim.

The claim is 1,320 feet or less in the North South direction and 660 feet or less in the East West direction and more particularly described as follows:

Commencing at a 1939 GLO brass cap at the northwest corner of said section 29, thence N89°20'46"E a distance of 625.62 feet along the north line of section 29 thence S00°00'00"E a distance of 1,153.89 feet to a post, the location monument, thence N45°00'00"W a distance of 5.00 feet to a post at the northwest corner of the claim and THE POINT OF BEGINNING; thence S03°25'16"E a distance of 1,318.60 feet to a post; thence N88°41'23"E a distance of 660.00 feet to a post; thence N03°25'13"W a distance of 1,319.06 feet to a post; thence S88°38'57"W a distance of 660.00 feet to THE POINT OF BEGINNING. Said claim has an area of 19.97 Acres+/-more or less.

The undersigned agent claims the ground as described above and set forth on the attached map of White Cliffs 162 in Section 29, Township 9 South, Range 18 East of the Gila and Salt River Meridian.

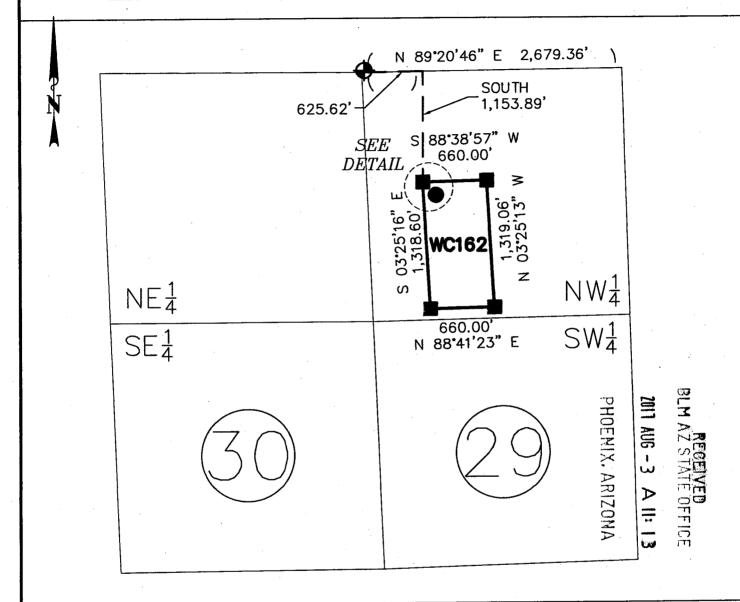
		HO	$\equiv$	
Located and posted on the ground this _	」	2	AUG	
		×, >	ż	
Locator	Matin t. Ebling	.RIZ	$\triangleright$	
Phoenix Cement Company (Owner)	Martin T. Etcheverry, RLS (Agent)	<u> </u>		
•		$\Rightarrow$	_	

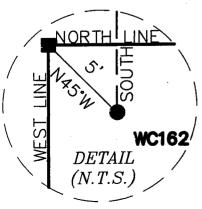
# AMCHIS31

## **對**HITE CLIFFS 16Æ

PLACER MINING CLAIM

MAMMOTH MINING DISTRICT, PINAL COUNTY, ARIZONA
LOCATED IN THE NW1, OF SECTION 29, TOWNSHIP 9 SOUTH, RANGE 18
EAST OF THE GILA AND SALT RIVER MERIDIAN, ARIZONA



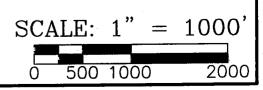


#### 

- LOCATION MONUMENT 1.5"X1.5" POST WITH PLASTIC BOTTLE ATTACHED CONTAINING THE LOCATION NOTICE
- - 1.5"X1.5" WOOD POST
- → 1939 GLO BRASS CAP NW CORNER SECTION 29

CLAIM ACREAGE = 19.97+/- ACRES

LOCATOR
PHOENIX CEMENT COMPANY
P.O. BOX 428
CLARKDALE, ARIZONA 86324



BLM AZ STATE OFFIC

When recorded, Mail to: Robert Prouty Phoenix Cement Company P.O. Box 428 Clarkdale, AZ 86324

# **Notice of Mining Location - Placer Claim**

Notice is hereby given that the **WHITE CLIFFS 163** placer mining claim has been located by Phoenix Cement Company, a Division of the Salt River Pima Maricopa Indian Community, a Federally-recognized Indian Tribe, doing business as Salt River Materials Group, whose current mailing address is: P.O. Box 428, Clarkdale, AZ 86324.

The claim is located in the Mammoth Mining District, Pinal County, Arizona, and lies within the northwest quarter of Section 29, Township 9 South, Range 18 East of the Gila and Salt River Meridian. The course of the claim is North to South.

The claim is marked by five substantial posts; one post at the location monument and one post at each corner. All monuments are appropriately labeled 1 %" x 1 %" wood posts extending 4 feet above the ground. The location monument is set inside the northeast corner of the claim, approximately 3.5 feet west of the East line and 3.5 feet south of the North line of the claim.

The claim is 1,320 feet or less in the North South direction and 660 feet or less in the East West direction and more particularly described as follows:

Commencing at a 1939 GLO brass cap at the northwest corner of said section 29, thence N89°20'46"E a distance of 1,938.26 feet along the north line of section 29 thence S00°00'00"E a distance of 1,137.74 feet to a post, the location monument, thence N45°00'00"E a distance of 5.00 feet to a post at the northeast corner of the claim and THE POINT OF BEGINNING; thence S88°38'57"W a distance of 660.00 feet to a post; thence S03°25'13"E a distance of 1,319.06 feet to a post; thence N88°41'23"E a distance of 660.00 feet to a post; thence N03°25'11"W a distance of 1,319.53 feet to THE POINT OF BEGINNING. Said claim has an area of 19.98 Acres+/more or less.

The undersigned agent claims the ground as described above and set forth on the attached map of White Cliffs 163 in Section 29, Township 9 South, Range 18 East of the Gila and Salt River Meridian.

\ \ \	
Located and posted on the ground this $\underline{\hspace{0.1in}}$	day of June, 2017

Locator
Phoenix Cement Company (Owner)

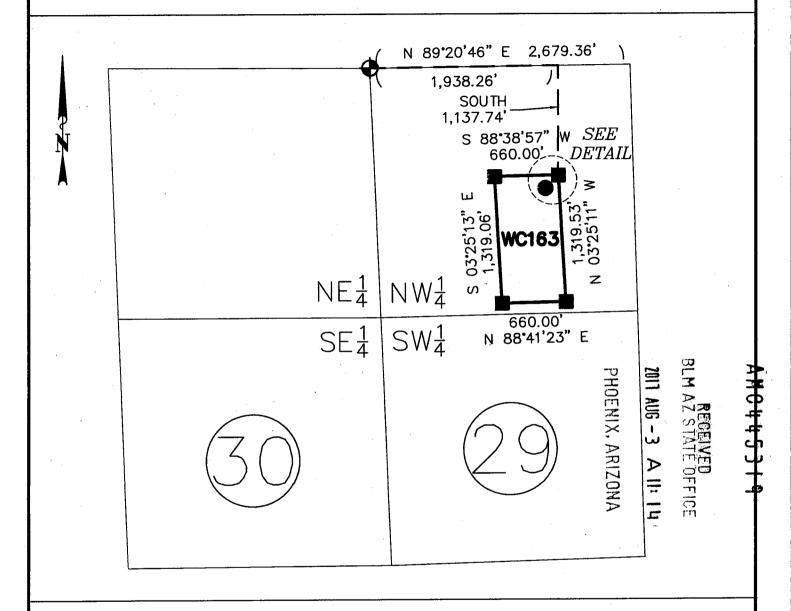
Martin T. Etcheverry, RLS (Agent)

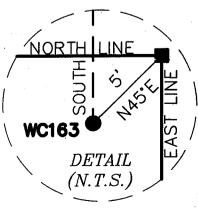
, ARIZON/

# ■ THITE CLIFFS 16

PLACER MINING CLAIM

MAMMOTH MINING DISTRICT, PINAL COUNTY, ARIZONA
LOCATED IN THE NW1, OF SECTION 29, TOWNSHIP 9 SOUTH, RANGE 18
EAST OF THE GILA AND SALT RIVER MERIDIAN, ARIZONA



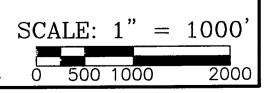


#### 

- LOCATION MONUMENT 1.5"X1.5" POST WITH PLASTIC
   BOTTLE ATTACHED CONTAINING THE LOCATION NOTICE
- - 1.5"X1.5" WOOD POST
- → − 1939 GLO BRASS CAP NW CORNER SECTION 29

CLAIM ACREAGE = 19.98+/- ACRES

LOCATOR
PHOENIX CEMENT COMPANY
P.O. BOX 428
CLARKDALE, ARIZONA 86324



# **Notice of Mining Location - Placer Claim**

Notice is hereby given that the **WHITE CLIFFS 164** placer mining claim has been located by Phoenix Cement Company, a Division of the Salt River Pima Maricopa Indian Community, a Federally-recognized Indian Tribe, doing business as Salt River Materials Group, whose current mailing address is: P.O. Box 428, Clarkdale, AZ 86324.

The claim is located in the Mammoth Mining District, Pinal County, Arizona, and lies within the southwest quarter of Section 29, Township 9 South, Range 18 East of the Gila and Salt River / Meridian. The course of the claim is North to South.

The claim is marked by five substantial posts; one post at the location monument and one post at each corner. All monuments are appropriately labeled  $1\,\%$ " x  $1\,\%$ " wood posts extending 4 feet above the ground. The location monument is set inside the northwest corner of the claim, approximately 3.5 feet east of the West line and 3.5 feet south of the North line of the claim.

The claim is 1,320 feet or less in the North South direction and 660 feet or less in the East West direction and more particularly described as follows:

Commencing at a 1939 GLO brass cap at the northwest corner of said section 29, thence N89°20'46"E a distance of 1,945.34 feet along the north line of section 29 thence S00°00'00"E a distance of 1,137.82 feet to a post, the location monument, thence N45°00'00"W a distance of 5.00 feet to a post at the northwest corner of the claim and THE POINT OF BEGINNING; thence S03°25'11"E a distance of 1,319.53 feet to a post; thence N88°41'23"E a distance of 660.00 feet to a post; thence N03°25'09"W a distance of 1,320.00 feet to a post; thence S88°38'57"W a distance of 660.00 feet to THE POINT OF BEGINNING. Said claim has an area of 19.98 Acres+/-more or less.

The undersigned agent claims the ground as described above and set forth on the attached map of White Cliffs 174 in Section 29, Township 9 South, Range 18 East of the Gila and Salt River Meridian.

	1 27	
Located and posted on the ground this		day of June, 2017

Locator
Phoenix Cement Company (Owner)

Martin T. Etcheverry, RLS (Agent)

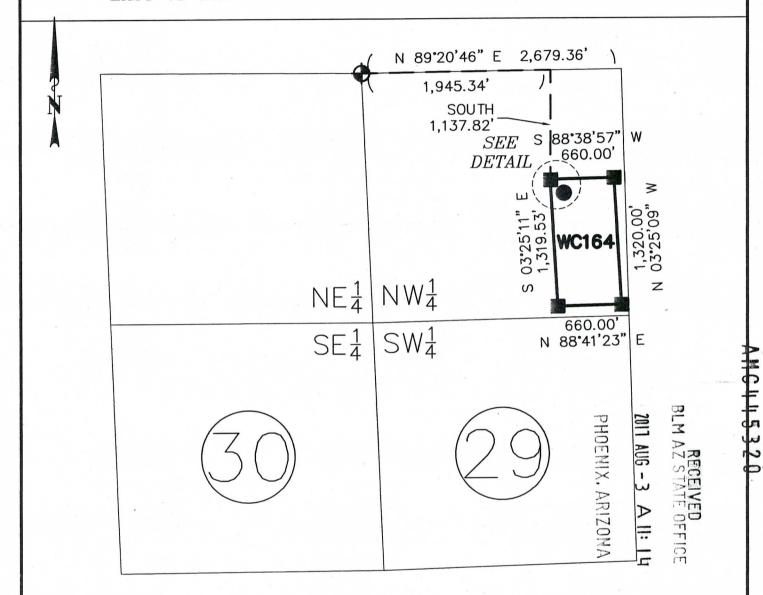
delinguished

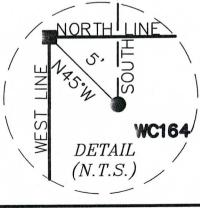
1017 AUG -3 A II:

# WHITE CLIFFS 164

PLACER MINING CLAIM
MAMMOTH MINING DISTRICT, PINAL COUNTY, ARIZONA

LOCATED IN THE NW<sup>1</sup><sub>4</sub>, OF SECTION 29, TOWNSHIP 9 SOUTH, RANGE 18
EAST OF THE GILA AND SALT RIVER MERIDIAN, ARIZONA



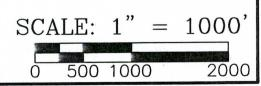


#### \*\*\* LEGEND \*\*\*

- LOCATION MONUMENT 1.5"X1.5" POST WITH PLASTIC BOTTLE ATTACHED CONTAINING THE LOCATION NOTICE
- 1.5"X1.5" WOOD POST
- → 1939 GLO BRASS CAP NW CORNER SECTION 29

CLAIM ACREAGE = 19.98+/- ACRES

LOCATOR
PHOENIX CEMENT COMPANY
P.O. BOX 428
CLARKDALE, ARIZONA 86324



# **Notice of Mining Location - Placer Claim**

Notice is hereby given that the **WHITE CLIFFS 165** placer mining claim has been located by Phoenix Cement Company, a Division of the Salt River Pima Maricopa Indian Community, a Federally-recognized Indian Tribe, doing business as Salt River Materials Group, whose current mailing address is: P.O. Box 428, Clarkdale, AZ 86324.

The claim is located in the Mammoth Mining District, Pinal County, Arizona, and lies within the northeast quarter and southeast quarter of Section 30, Township 9 South, Range 18 East of the Gila and Salt River Meridian. The course of the claim is North to South.

The claim is marked by five substantial posts; one post at the location monument and one post at each corner. All monuments are appropriately labeled  $1 \frac{1}{2}$ " x  $1 \frac{1}{2}$ " wood posts extending 4 feet above the ground. The location monument is set inside the southeast corner of the claim, approximately 3.5 feet west of the East line and 3.5 feet north of the South line of the claim.

The claim is 1,320 feet or less in the North South direction and 660 feet or less in the East West direction and more particularly described as follows:

Commencing at a 1939 GLO brass cap at the north quarter corner of said section 30, thence S89°50'23"E a distance of 872.22 feet along the north line of section 30 thence S00°00'00"E a distance of 3,833.96 feet to a post, the location monument, thence S45°00'00"E a distance of 5.00 feet to a post at the southeast corner of the claim and THE POINT OF BEGINNING; thence N05°07'52"W a distance of 1,317.84 feet to a post; thence S88°41'23"W a distance of 660.00 feet to a post; thence S05°07'52"E a distance of 1,317.77 feet to a post; thence N88°41'45"E a distance of 660.00 feet to THE POINT OF BEGINNING. Said claim has an area of 19.92 Acres+/more or less.

The undersigned agent claims the ground as described above and set forth on the attached map of White Cliffs 165 in Section 30, Township 9 South, Range 18 East of the Gila and Salt River Meridian.

	155		
Located and posted on the ground this		day of June,	2017

Locator
Phoenix Cement Company (Owner)

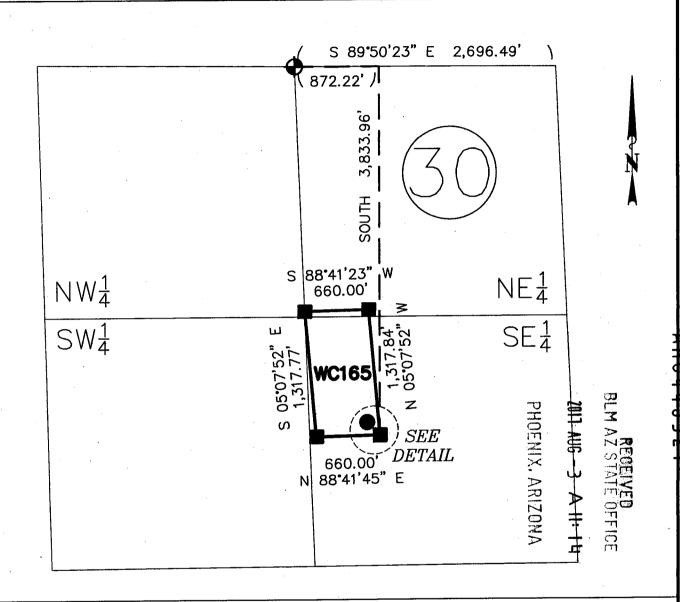
Martin T. Etcheverry, RLS (Agent)

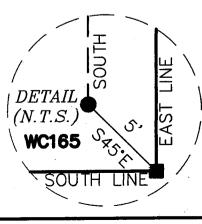
PHOENIX, ARIZONA

BLM AZ STATE OFFICE

PLACER MINING CLAIM

MAMMOTH MINING DISTRICT, PINAL COUNTY, ARIZONA LOCATED IN THE NE4, & SE4, OF SECTION 30, TOWNSHIP 9 SOUTH, RANGE 18 EAST OF THE GILA AND SALT RIVER MERIDIAN, ARIZONA





LEGEND - LOCATION MONUMENT 1.5"X1.5" POST WITH PLASTIC


BOTTLE ATTACHED CONTAINING THE LOCATION NOTICE

- 1.5"X1.5" WOOD POST
- 1939 GLO BRASS CAP N1/4 CORNER SECTION 30

CLAIM ACREAGE = 19.92+/- ACRES

LOCATOR PHOENIX CEMENT COMPANY P.O. BOX 428 CLARKDALE, ARIZONA 86324

1" = 1000'SCALE:



## **Notice of Mining Location - Placer Claim**

Notice is hereby given that the **WHITE CLIFFS 166** placer mining claim has been located by Phoenix Cement Company, a Division of the Salt River Pima Maricopa Indian Community, a Federally-recognized Indian Tribe, doing business as Salt River Materials Group, whose current mailing address is: P.O. Box 428, Clarkdale, AZ 86324.

The claim is located in the Mammoth Mining District, Pinal County, Arizona, and lies within the northeast quarter and southeast quarter of Section 30, Township 9 South, Range 18 East of the Gila and Salt River Meridian. The course of the claim is North to South.

The claim is marked by five substantial posts; one post at the location monument and one post at each corner. All monuments are appropriately labeled 1 %" x 1 %" wood posts extending 4 feet above the ground. The location monument is set inside the southwest corner of the claim, approximately 3.5 feet east of the West line and 3.5 feet north of the South line of the claim.

The claim is 1,320 feet or less in the North South direction and 660 feet or less in the East West direction and more particularly described as follows:

Commencing at a 1939 GLO brass cap at the north quarter corner of said section 30, thence S89°50'23"E a distance of 879.29 feet along the north line of section 30 thence S00°00'00"E a distance of 3,833.94 feet to a post, the location monument, thence S45°00'00"W a distance of 5.00 feet to a post at the southwest corner of the claim and THE POINT OF BEGINNING; thence N88°41'45"E a distance of 660.00 feet to a post; thence N05°07'51"W a distance of 1,317.91 feet to a post; thence S88°41'23"W a distance of 660.00 feet to a post; thence S05°07'52"E a distance of 1,317.84 feet to THE POINT OF BEGINNING. Said claim has an area of 19.92 Acres+/-more or less.

The undersigned agent claims the ground as described above and set forth on the attached map of White Cliffs 166 in Section 30, Township 9 South, Range 18 East of the Gila and Salt River Meridian.

Located and posted on the ground this \_\_\_\_\_ day of June, 2017

Locator
Phoenix Cement Company (Owner)

Martin T. Etcheverry, RLS (Agent)

2011 AUG -3 A II: 15

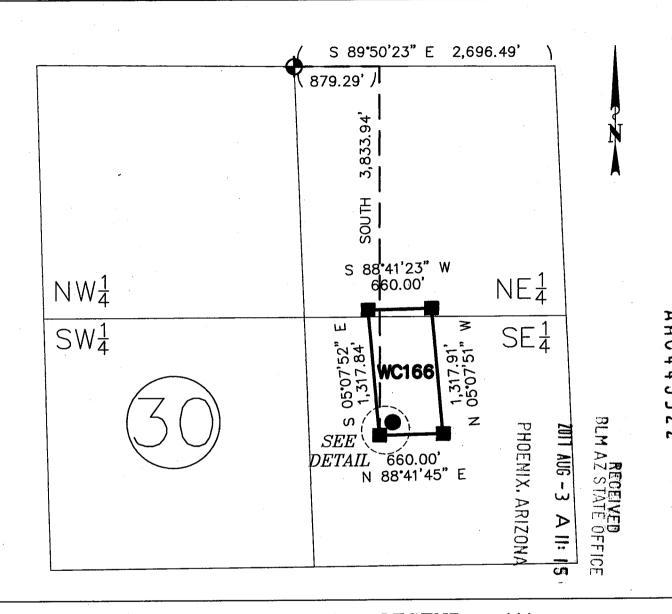
# **⇒**HITE CLIFFS 166

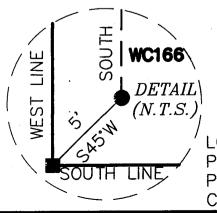
PLACER MINING CLAIM

MAMMOTH MINING DISTRICT, PINAL COUNTY, ARIZONA

LOCATED IN THE NE<sup>1</sup><sub>4</sub>, & SE<sup>1</sup><sub>4</sub>, OF SECTION 30, TOWNSHIP 9 SOUTH,

RANGE 18 EAST OF THE GILA AND SALT RIVER MERIDIAN, ARIZONA





LOCATION MONUMENT 1.5"X1.5" POST WITH PLASTIC
 BOTTLE ATTACHED CONTAINING THE LOCATION NOTICE

- 1.5"X1.5" WOOD POST

- 1939 GLO BRASS CAP N1/4 CORNER SECTION 30 CLAIM ACREAGE = 19.92+/- ACRES

LOCATOR
PHOENIX CEMENT COMPANY
P.O. BOX 428
CLARKDALE, ARIZONA 86324

SCALE: 1" = 1000' 0 500 1000 2000

# **Notice of Mining Location - Placer Claim**

Notice is hereby given that the **WHITE CLIFFS 167** placer mining claim has been located by Phoenix Cement Company, a Division of the Salt River Pima Maricopa Indian Community, a Federally-recognized Indian Tribe, doing business as Salt River Materials Group, whose current mailing address is: P.O. Box 428, Clarkdale, AZ 86324.

The claim is located in the Mammoth Mining District, Pinal County, Arizona, and lies within the northeast quarter and southeast quarter of Section 30, Township 9 South, Range 18 East of the Gila and Salt River Meridian. The course of the claim is North to South.

The claim is marked by five substantial posts; one post at the location monument and one post at each corner. All monuments are appropriately labeled 1 ½" x 1 ½" wood posts extending 4 feet above the ground. The location monument is set inside the southeast corner of the claim, approximately 3.5 feet west of the East line and 3.5 feet north of the South line of the claim. The claim is 1,320 feet or less in the North South direction and 660 feet or less in the East West direction and more particularly described as follows:

Commencing at a 1939 GLO brass cap at the north quarter corner of said section 30, thence S89°50'23"E a distance of 2,191.88 feet along the north line of section 30 thence S00°00'00"E a distance of 3,800.22 feet to a post, the location monument, thence S45°00'00"E a distance of 5.00 feet to a post at the southeast corner of the claim and THE POINT OF BEGINNING; thence N05°07'50"W a distance of 1,317.98 feet to a post; thence S88°41'23"W a distance of 660.00 feet to a post; thence S05°07'51"E a distance of 1,317.91 feet to a post; thence N88°41'45"E a distance of 660.00 feet to THE POINT OF BEGINNING. Said claim has an area of 19.92 Acres+/-more or less.

The undersigned agent claims the ground as described above and set forth on the attached map of White Cliffs 167 in Section 30, Township 9 South, Range 18 East of the Gila and Salt River Meridian.

Located and posted on the ground this \_\_\_\_\_ day of June, 2017

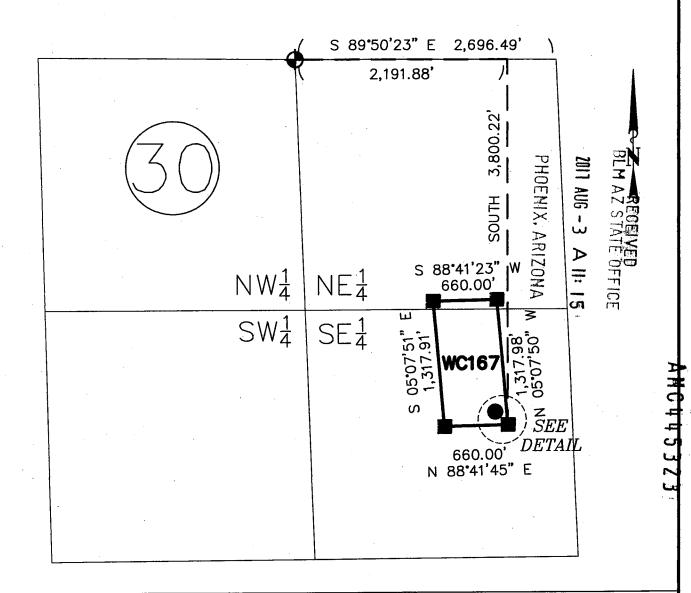
Locator
Phoenix Cement Company (Owner)

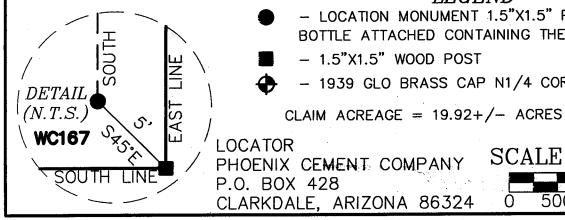
Martin T. Etcheverry, RLS (Agent)

2017 AUG - 3 A 11: 1

# WHITE CLIFFS 16=

PLACER MINING CLAIM MAMMOTH MINING DISTRICT, PINAL COUNTY, ARIZONA LOCATED IN THE  $NE_4^1$ , &  $SE_4^1$ , OF SECTION 30, TOWNSHIP 9 SOUTH, RANGE 18 EAST OF THE GILA AND SALT RIVER MERIDIAN, ARIZONA






LEGEND

 LOCATION MONUMENT 1.5"X1.5" POST WITH PLASTIC BOTTLE ATTACHED CONTAINING THE LOCATION NOTICE

- 1.5"X1.5" WOOD POST
- 1939 GLO BRASS CAP N1/4 CORNER SECTION 30

PHOENIX CEMENT COMPANY

P.O. BOX 428 CLARKDALE, ARIZONA 86324 SCALE: 1" = 1000'



 $\Box$ 

When recorded, Mail to: Robert Prouty Phoenix Cement Company P.O. Box 428 Clarkdale, AZ 86324

### **Notice of Mining Location - Placer Claim**

Notice is hereby given that the **WHITE CLIFFS 168** placer mining claim has been located by Phoenix Cement Company, a Division of the Salt River Pima Maricopa Indian Community, a Federally-recognized Indian Tribe, doing business as Salt River Materials Group, whose current mailing address is: P.O. Box 428, Clarkdale, AZ 86324.

The claim is located in the Mammoth Mining District, Pinal County, Arizona, and lies within the northeast quarter and southeast quarter of Section 30, Township 9 South, Range 18 East of the Gila and Salt River Meridian. The course of the claim is North to South.

The claim is marked by five substantial posts; one post at the location monument and one post at each corner. All monuments are appropriately labeled  $1 \frac{1}{2}$ " x  $1 \frac{1}{2}$ " wood posts extending 4 feet above the ground. The location monument is set inside the southwest corner of the claim, approximately 3.5 feet east of the West line and 3.5 feet north of the South line of the claim.

The claim is 1,320 feet or less in the North South direction and 660 feet or less in the East West direction and more particularly described as follows:

Commencing at a 1939 GLO brass cap at the north quarter corner of said section 30, thence S89°50'23"E a distance of 2,198.95 feet along the north line of section 30 thence S00°00'00"E a distance of 3,800.20 feet to a post, the location monument, thence S45°00'00"W a distance of 5.00 feet to a post at the southwest corner of the claim and THE POINT OF BEGINNING; thence N88°41'45"E a distance of 660.00 feet to a post; thence N05°07'50"W a distance of 1,318.05 feet to a post; thence S88°41'23"W a distance of 660.00 feet to a post; thence S05°07'50"E a distance of 1,317.98 feet to THE POINT OF BEGINNING. Said claim has an area of 19.93 Acres+/more or less.

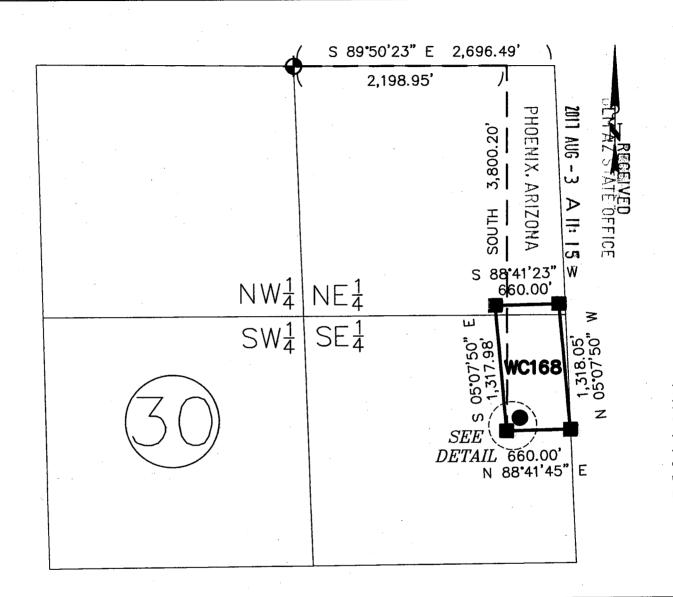
The undersigned agent claims the ground as described above and set forth on the attached map of White Cliffs 168 in Section 30, Township 9 South, Range 18 East of the Gila and Salt River Meridian.

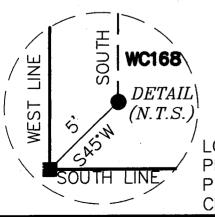
Located and posted on the ground this	ر <u>الحک</u> day of June, 2017	HOE	W L102	LW A.
	mit of the	<u> </u>	ენ. - ე	Z ST/
Locator Phoenix Cement Company (Owner)	Martin T. Etcheverry, RLS (Agent)	P.17	Þ	TE O
		VNO	=======================================	FFICE

## **■**HITE CLIFFS 16∈

PLACER MINING CLAIM
MAMMOTH MINING DISTRICT, PINAL COUNTY, ARIZONA
ID IN THE NE%. & SE%. OF SECTION 30, TOWNSHIP 9 SOUT

LOCATED IN THE NE<sub>4</sub>, & SE<sub>4</sub>, OF SECTION 30, TOWNSHIP 9 SOUTH, RANGE 18 EAST OF THE GILA AND SALT RIVER MERIDIAN, ARIZONA





#### \*\*\* LEGEND \*\*\*

- LOCATION MONUMENT 1.5"X1.5" POST WITH PLASTIC BOTTLE ATTACHED CONTAINING THE LOCATION NOTICE
- - 1.5"X1.5" WOOD POST
- → − 1939 GLO BRASS CAP N1/4 CORNER SECTION 30

CLAIM ACREAGE = 19.93+/- ACRES

LOCATOR
PHOENIX CEMENT COMPANY
P.O. BOX 428
CLARKDALE, ARIZONA 86324

SCALE: 1" = 1000' 0 500 1000 2000

BEIT ME STATE OFFICE

When recorded, Mail to: Robert Prouty Phoenix Cement Company P.O. Box 428 Clarkdale, AZ 86324

# **Notice of Mining Location - Placer Claim**

Notice is hereby given that the **WHITE CLIFFS 169** placer mining claim has been located by Phoenix Cement Company, a Division of the Salt River Pima Maricopa Indian Community, a Federally-recognized Indian Tribe, doing business as Salt River Materials Group, whose current mailing address is: P.O. Box 428, Clarkdale, AZ 86324.

The claim is located in the Mammoth Mining District, Pinal County, Arizona, and lies within the northeast quarter and southeast quarter of Section 30 and the northwest quarter and southwest quarter of Section 29, Township 9 South, Range 18 East of the Gila and Salt River Meridian. The course of the claim is North to South.

The claim is marked by five substantial posts; one post at the location monument and one post at each corner. All monuments are appropriately labeled 1 %" x 1 %" wood posts extending 4 feet above the ground. The location monument is set inside the southeast corner of the claim, approximately 3.5 feet west of the East line and 3.5 feet north of the South line of the claim.

The claim is 1,320 feet or less in the North South direction and 660 feet or less in the East West direction and more particularly described as follows:

Commencing at a 1939 GLO brass cap at the northwest corner of said section 29, thence N89°20'46"E a distance of 815.11 feet along the north line of section 29 thence S00°00'00"E a distance of 3,778.06 feet to a post, the location monument, thence S45°00'00"E a distance of 5.00 feet to a post at the southeast corner of the claim and THE POINT OF BEGINNING; thence N05°07'49"W a distance of 1,318.12 feet to a post; thence S88°41'23"W a distance of 660.00 feet to a post; thence S05°07'50"E a distance of 1,318.05 feet to a post; thence N88°41'45"E a distance of 660.00 feet to THE POINT OF BEGINNING. Said claim has an area of 19.93 Acres+/more or less.

The undersigned agent claims the ground as described above and set forth on the attached map of White Cliffs 169 in Section 30 and section 29, Township 9 South, Range 18 East of the Gila and Salt River Meridian.

Located and posted on the ground this \_\_\_\_\_ day of June, 2017

Locator
Phoenix Cement Company (Owner)

Martin T. Etcheverry, Bles (Agent)

2011 AUG - 3 A 11: 15

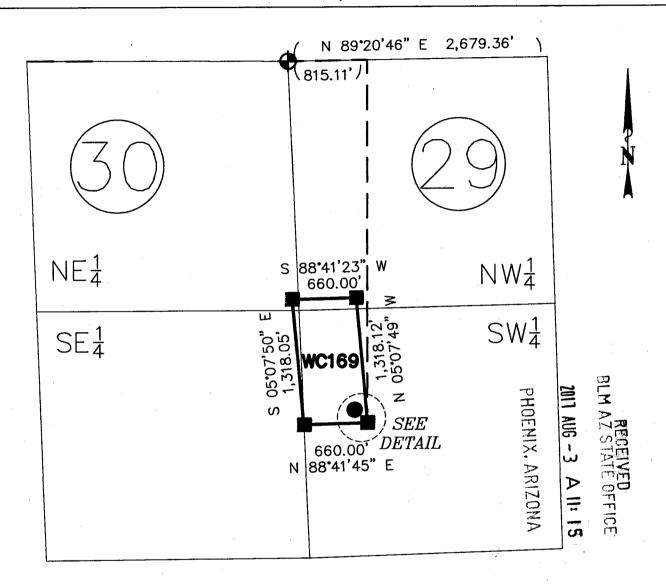
# AMC445325

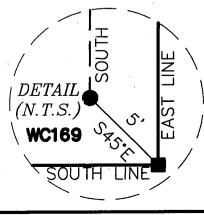
#### *WHITE CLIFFS 16*

PLACER MINING CLAIM

MAMMOTH MINING DISTRICT, PINAL COUNTY, ARIZONA

LOCATED IN THE  $NE_4^1$ , &  $SE_4^1$ , OF SECTION 30, AND THE  $NW_4^1$ , &  $SW_4^1$ , OF SECTION 29, TOWNSHIP 9 SOUTH, RANGE 18 EAST OF THE GILA AND SALT RIVER MERIDIAN, ARIZONA





#### \*\*\* LEGEND \*\*\*

- LOCATION MONUMENT 1.5"X1.5" POST WITH PLASTIC BOTTLE ATTACHED CONTAINING THE LOCATION NOTICE
- - 1.5"X1.5" WOOD POST
- 1939 GLO BRASS CAP NW CORNER SECTION 29

CLAIM ACREAGE = 19.93+/- ACRES

LOCATOR
PHOENIX CEMENT COMPANY
P.O. BOX 428
CLARKDALE, ARIZONA 86324

SCALE: 1" = 1000' 0 500 1000 2000

# **Notice of Mining Location - Placer Claim**

Notice is hereby given that the **WHITE CLIFFS 170** placer mining claim has been located by Phoenix Cement Company, a Division of the Salt River Pima Maricopa Indian Community, a Federally-recognized Indian Tribe, doing business as Salt River Materials Group, whose current mailing address is: P.O. Box 428, Clarkdale, AZ 86324.

The claim is located in the Mammoth Mining District, Pinal County, Arizona, and lies within the northwest quarter and southwest quarter of Section 29, Township 9 South, Range 18 East of the Gila and Salt River Meridian. The course of the claim is North to South.

The claim is marked by five substantial posts; one post at the location monument and one post at each corner. All monuments are appropriately labeled 1 %" x 1 %" wood posts extending 4 feet above the ground. The location monument is set inside the southwest corner of the claim, approximately 3.5 feet east of the West line and 3.5 feet north of the South line of the claim.

The claim is 1,320 feet or less in the North South direction and 660 feet or less in the East West direction and more particularly described as follows:

Commencing at a 1939 GLO brass cap at the northwest corner of said section 29, thence N89°20'46"E a distance of 822.18 feet along the north line of section 29 thence S00°00'00"E a distance of 3,778.15 feet to a post, the location monument, thence S45°00'00"W a distance of 5.00 feet to a post at the southwest corner of the claim and THE POINT OF BEGINNING; thence N88°41'45"E a distance of 660.00 feet to a post; thence N05°07'48"W a distance of 1,318.19 feet to a post; thence S88°41'23"W a distance of 660.00 feet to a post; thence S05°07'49"E a distance of 1,318.12 feet to THE POINT OF BEGINNING. Said claim has an area of 19.93 Acres+/more or less.

The undersigned agent claims the ground as described above and set forth on the attached map of White Cliffs 170 in Section 29, Township 9 South, Range 18 East of the Gila and Salt River Meridian.

Located and posted on the ground this _	\\ \frac{\sqrt{2}}{} \\ \ \ \ \ \ \ \ \ \ \ \ \ \ \ \ \	PHOEM	2017 AUG	BLM AZ
Locator Phoenix Cement Company (Owner)	Martin T. Etcheverry, RLS (Agent)	X, ARIZONA	-3 A II: 16	STATE OFFICE

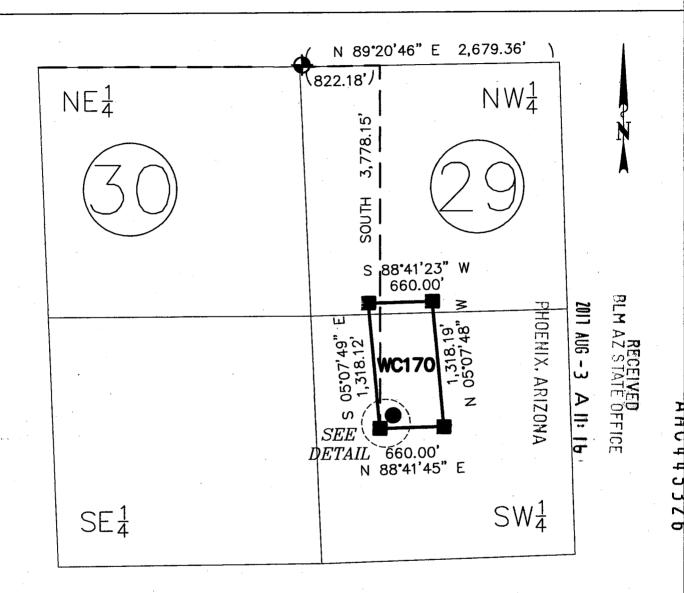
#### **■**YHITE CLIFFS 17⊂

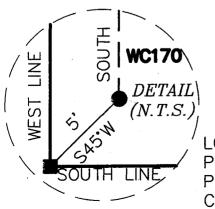
PLACER MINING CLAIM

MAMMOTH MINING DISTRICT, PINAL COUNTY, ARIZONA

LOCATED IN THE NW4, & SW4, OF SECTION 29, TOWNSHIP 9 SOUTH,

RANGE 18 EAST OF THE GILA AND SALT RIVER MERIDIAN, ARIZONA





- LOCATION MONUMENT 1.5"X1.5" POST WITH PLASTIC BOTTLE ATTACHED CONTAINING THE LOCATION NOTICE

■ - 1.5"X1.5" WOOD POST

→ 1939 GLO BRASS CAP NW CORNER SECTION 29

CLAIM ACREAGE = 19.93+/- ACRES

LOCATOR
PHOENIX CEMENT COMPANY
P.O. BOX 428
CLARKDALE, ARIZONA 86324

SCALE: 1" = 1000' 0 500 1000 2000

### **Notice of Mining Location - Placer Claim**

Notice is hereby given that the **WHITE CLIFFS 171** placer mining claim has been located by Phoenix Cement Company, a Division of the Salt River Pima Maricopa Indian Community, a Federally-recognized Indian Tribe, doing business as Salt River Materials Group, whose current mailing address is: P.O. Box 428, Clarkdale, AZ 86324.

The claim is located in the Mammoth Mining District, Pinal County, Arizona, and lies within the northwest quarter and southwest quarter of Section 29, Township 9 South, Range 18 East of the Gila and Salt River Meridian. The course of the claim is North to South.

The claim is marked by five substantial posts; one post at the location monument and one post at each corner. All monuments are appropriately labeled  $1 \frac{1}{2}$ " x  $1 \frac{1}{2}$ " wood posts extending 4 feet above the ground. The location monument is set inside the southeast corner of the claim, approximately 3.5 feet west of the East line and 3.5 feet north of the South line of the claim.

The claim is 1,320 feet or less in the North South direction and 660 feet or less in the East West direction and more particularly described as follows:

Commencing at a 1939 GLO brass cap at the northwest corner of said section 29, thence N89°20'46"E a distance of 2,132.30 feet along the north line of section 29 thence S00°00'00"E a distance of 3,763.11 feet to a post, the location monument, thence S45°00'00"E a distance of 5.00 feet to a post at the southeast corner of the claim and THE POINT OF BEGINNING; thence N05°01'09"W a distance of 1,318.09 feet to a post; thence S88°41'23"W a distance of 660.00 feet to a post; thence S05°07'48"E a distance of 1,318.19 feet to a post; thence N88°41'45"E a distance of 657.45 feet to THE POINT OF BEGINNING. Said claim has an area of 19.89 Acres+/more or less.

The undersigned agent claims the ground as described above and set forth on the attached map of White Cliffs 171 in Section 29, Township 9 South, Range 18 East of the Gila and Salt River Meridian.

Located and posted on the ground this \_\_\_\_\_ day of June, 2017

Locator
Phoenix Cement Company (Owner)

Martin T. Etcheverry, RLS (Agent)

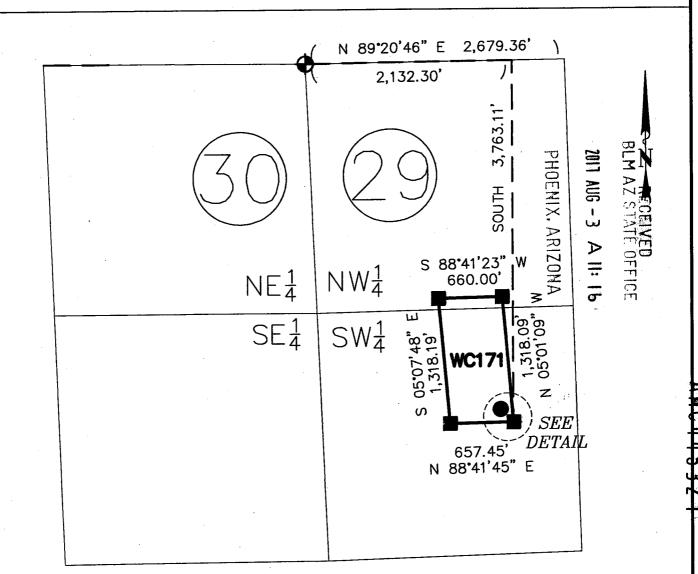
HOENIX, ARIZON

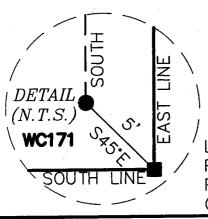
RECEIVED BLM AZ STATE OFFICE

### WHITE CLIFFS 17

PLACER MINING CLAIM

MAMMOTH MINING DISTRICT, PINAL COUNTY, ARIZONA LOCATED IN THE NW¼, & SW¼, OF SECTION 29, TOWNSHIP 9 SOUTH, RANGE 18 EAST OF THE GILA AND SALT RIVER MERIDIAN, ARIZONA





\*\*\* LEGEND \*\*\*

 LOCATION MONUMENT 1.5"X1.5" POST WITH PLASTIC BOTTLE ATTACHED CONTAINING THE LOCATION NOTICE

- 1.5"X1.5" WOOD POST
- 1939 GLO BRASS CAP NW CORNER SECTION 29

CLAIM ACREAGE = 19.89+/- ACRES

LOCATOR
PHOENIX CEMENT COMPANY
P.O. BOX 428
CLARKDALE, ARIZONA 86324

SCALE: 1" = 1000'

# **Notice of Mining Location - Placer Claim**

Notice is hereby given that the **WHITE CLIFFS 172** placer mining claim has been located by Phoenix Cement Company, a Division of the Salt River Pima Maricopa Indian Community, a Federally-recognized Indian Tribe, doing business as Salt River Materials Group, whose current mailing address is: P.O. Box 428, Clarkdale, AZ 86324.

The claim is located in the Mammoth Mining District, Pinal County, Arizona, and lies within the northwest quarter and southwest quarter of Section 29, Township 9 South, Range 18 East of the Gila and Salt River Meridian. The course of the claim is North to South.

The claim is marked by five substantial posts; one post at the location monument and one post at each corner. All monuments are appropriately labeled  $1\,\%$ " x  $1\,\%$ " wood posts extending 4 feet above the ground. The location monument is set inside the southwest corner of the claim, approximately 3.5 feet east of the West line and 3.5 feet north of the South line of the claim.

The claim is 1,320 feet or less in the North South direction and 660 feet or less in the East West direction and more particularly described as follows:

Commencing at a 1939 GLO brass cap at the northwest corner of said section 29, thence N89°20'46"E a distance of 2,139.37 feet along the north line of section 29 thence S00°00'00"E a distance of 3,763.19 feet to a post, the location monument, thence S45°00'00"W a distance of 5.00 feet to a post at the southwest corner of the claim and THE POINT OF BEGINNING; thence N88°41'45"E a distance of 657.45 feet to a post; thence N04°54'29"W a distance of 1,318.00 feet to a post; thence S88°41'23"W a distance of 660.00 feet to a post; thence S05°01'09"E a distance of 1,318.09 feet to THE POINT OF BEGINNING. Said claim has an area of 19.89 Acres+/more or less.

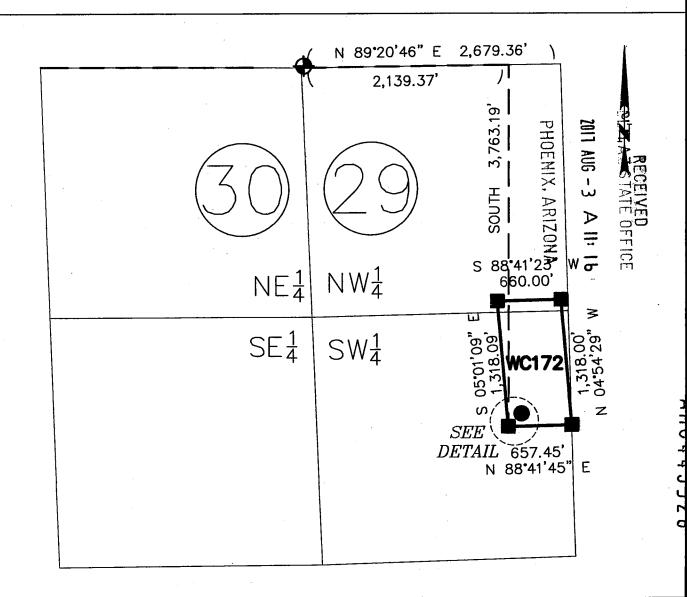
The undersigned agent claims the ground as described above and set forth on the attached map of White Cliffs 172 in Section 29, Township 9 South, Range 18 East of the Gila and Salt River Meridian.

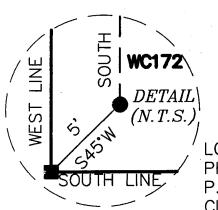
	154	0Hd	2017
Located and posted on the ground this _	day of June, 2017		AUG
		><	L.
Locator	Malin 1. Elling	ARIZ	$\triangleright$
Phoenix Cement Company (Owner)	Martin T. Etcheverry, RLS (Agent)	0.	==
		D	_

## ■HITE CLIFFS 17Æ

PLACER MINING CLAIM

MAMMOTH MINING DISTRICT, PINAL COUNTY, ARIZONA
LOCATED IN THE NW1, & SW1, OF SECTION 29, TOWNSHIP 9 SOUTH,
RANGE 18 EAST OF THE GILA AND SALT RIVER MERIDIAN, ARIZONA





\*\*\* *LEGEND* \*\*\*

- LOCATION MONUMENT 1.5"X1.5" POST WITH PLASTIC
   BOTTLE ATTACHED CONTAINING THE LOCATION NOTICE
- - 1.5"X1.5" WOOD POST
- → 1939 GLO BRASS CAP NW CORNER SECTION 29

CLAIM ACREAGE = 19.89+/- ACRES

LOCATOR
PHOENIX CEMENT COMPANY
P.O. BOX 428
CLARKDALE, ARIZONA 86324

SCALE: 1" = 1000' 0 500 1000 2000

# **Notice of Mining Location - Placer Claim**

Notice is hereby given that the **WHITE CLIFFS 173** placer mining claim has been located by Phoenix Cement Company, a Division of the Salt River Pima Maricopa Indian Community, a Federally-recognized Indian Tribe, doing business as Salt River Materials Group, whose current mailing address is: P.O. Box 428, Clarkdale, AZ 86324.

The claim is located in the Mammoth Mining District, Pinal County, Arizona, and lies within the southwest quarter of Section 29, Township 9 South, Range 18 East of the Gila and Salt River Meridian. The course of the claim is North to South.

The claim is marked by five substantial posts; one post at the location monument and one post at each corner. All monuments are appropriately labeled  $1 \frac{1}{2}$ " x  $1 \frac{1}{2}$ " wood posts extending 4 feet above the ground. The location monument is set inside the northeast corner of the claim, approximately 3.5 feet west of the East line and 3.5 feet south of the North line of the claim.

The claim is 1,320 feet or less in the North South direction and 660 feet or less in the East West direction and more particularly described as follows:

Commencing at a 1939 GLO brass cap at the northwest corner of said section 29, thence N89°20'46"E a distance of 2,132.30 feet along the north line of section 29 thence S00°00'00"E a distance of 3,770.18 feet to a post, the location monument, thence N45°00'00"E a distance of 5.00 feet to a post at the northeast corner of the claim and THE POINT OF BEGINNING; thence S88°41'45"W a distance of 657.45 feet to a post; thence S02°04'26"E a distance of 1,320.00 feet to a post; thence N88°41'58"E a distance of 653.54 feet to a post; thence N01°54'15"W a distance of 1,319.99 feet to THE POINT OF BEGINNING. Said claim has an area of 19.86 Acres+/more or less.

The undersigned agent claims the ground as described above and set forth on the attached map of White Cliffs 173 in Section 29, Township 9 South, Range 18 East of the Gila and Salt River Meridian.

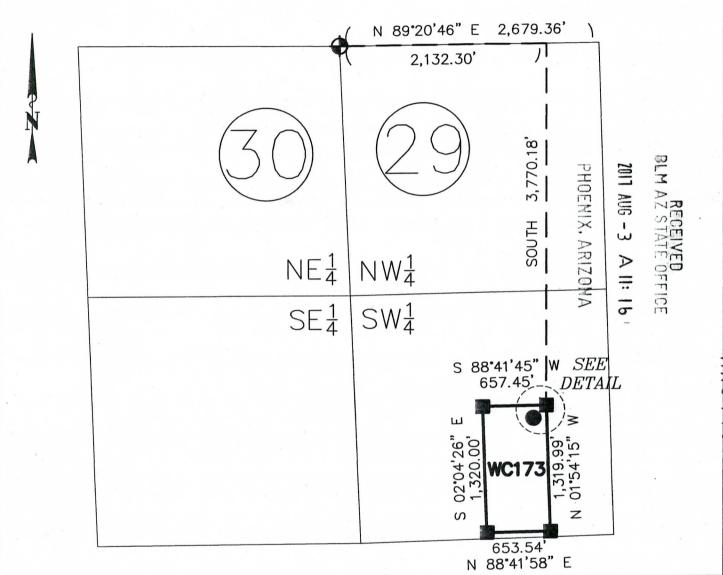
Located and posted on the ground this _	5±   day of June, 2017	PHOENI	2011 AUG	BLM AZ
Locator Phoenix Cement Company (Owner)	Matin T. Etcheverry, RLS (Agent)	X. ARIZ	-3 A	STATE 0
	(in-paished	OMA	<del>=</del>	FFICE

# VAUCTR 2326

# *VHITE CLIFFS 17*1

PLACER MINING CLAIM

MAMMOTH MINING DISTRICT, PINAL COUNTY, ARIZONA
LOCATED IN THE NW1, OF SECTION 29, TOWNSHIP 9 SOUTH, RANGE 18
EAST OF THE GILA AND SALT RIVER MERIDIAN, ARIZONA



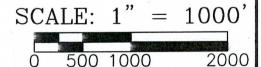


#### \*\*\* LEGEND \*\*\*

- LOCATION MONUMENT 1.5"X1.5" POST WITH PLASTIC BOTTLE ATTACHED CONTAINING THE LOCATION NOTICE
- 1.5"X1.5" WOOD POST
- 1939 GLO BRASS CAP NW CORNER SECTION 29

CLAIM ACREAGE = 19.86+/- ACRES

LOCATOR
PHOENIX CEMENT COMPANY
P.O. BOX 428
CLARKDALE, ARIZONA 86324



### **Notice of Mining Location - Placer Claim**

Notice is hereby given that the **WHITE CLIFFS 174** placer mining claim has been located by Phoenix Cement Company, a Division of the Salt River Pima Maricopa Indian Community, a Federally-recognized Indian Tribe, doing business as Salt River Materials Group, whose current mailing address is: P.O. Box 428, Clarkdale, AZ 86324.

The claim is located in the Mammoth Mining District, Pinal County, Arizona, and lies within the southwest quarter of Section 29, Township 9 South, Range 18 East of the Gila and Salt River Meridian. The course of the claim is North to South.

The claim is marked by five substantial posts; one post at the location monument and one post at each corner. All monuments are appropriately labeled  $1 \frac{1}{2}$ " x  $1 \frac{1}{2}$ " wood posts extending 4 feet above the ground. The location monument is set inside the northwest corner of the claim, approximately 3.5 feet east of the West line and 3.5 feet south of the North line of the claim.

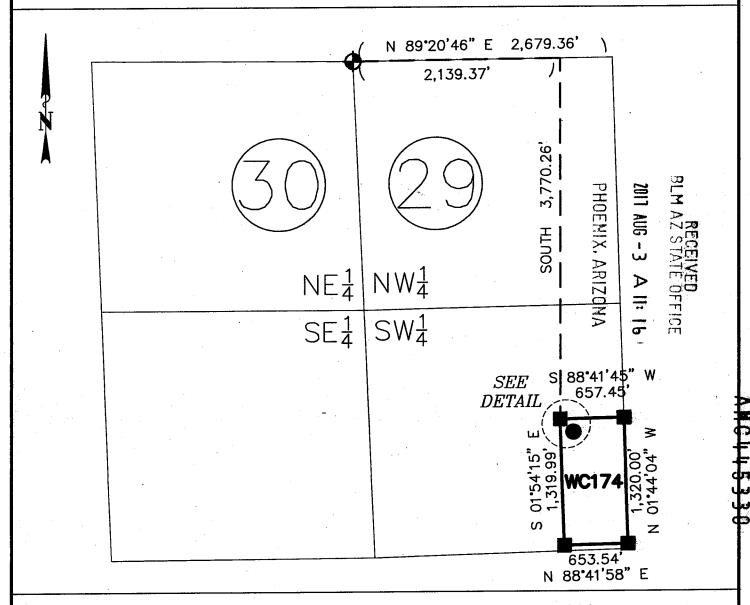
The claim is 1,320 feet or less in the North South direction and 660 feet or less in the East West direction and more particularly described as follows:

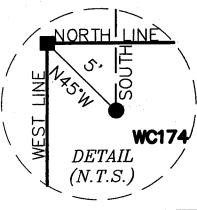
Commencing at a 1939 GLO brass cap at the northwest corner of said section 29, thence N89°20'46"E a distance of 2,139.37 feet along the north line of section 29 thence S00°00'00"E a distance of 3,770.26 feet to a post, the location monument, thence N45°00'00"W a distance of 5.00 feet to a post at the northwest corner of the claim and THE POINT OF BEGINNING; thence S01°54'15"E a distance of 1,319.99 feet to a post; thence N88°41'58"E a distance of 653.54 feet to a post; thence N01°44'04"W a distance of 1,320.00 feet to a post; thence S88°41'45"W a distance of 657.45 feet to THE POINT OF BEGINNING. Said claim has an area of 19.86 Acres+/-more or less.

The undersigned agent claims the ground as described above and set forth on the attached map of White Cliffs 174 in Section 29, Township 9 South, Range 18 East of the Gila and Salt River Meridian.

	; e\	OHG	2011	3
Located and posted on the ground this	day of June, 2017	EMIX	AUG -	AZ S
		· · · A	ώ	ZÄ.
Locator	Mater to the		$\triangleright$	EC
Phoenix Cement Company (Owner)	Martin T. Etcheverry, RLS (Agent)	0.4	=	7
		A	 	CE

PLACER MINING CLAIM MAMMOTH MINING DISTRICT, PINAL COUNTY, ARIZONA LOCATED IN THE SW1, OF SECTION 29, TOWNSHIP 9 SOUTH, RANGE 18 EAST OF THE GILA AND SALT RIVER MERIDIAN, ARIZONA





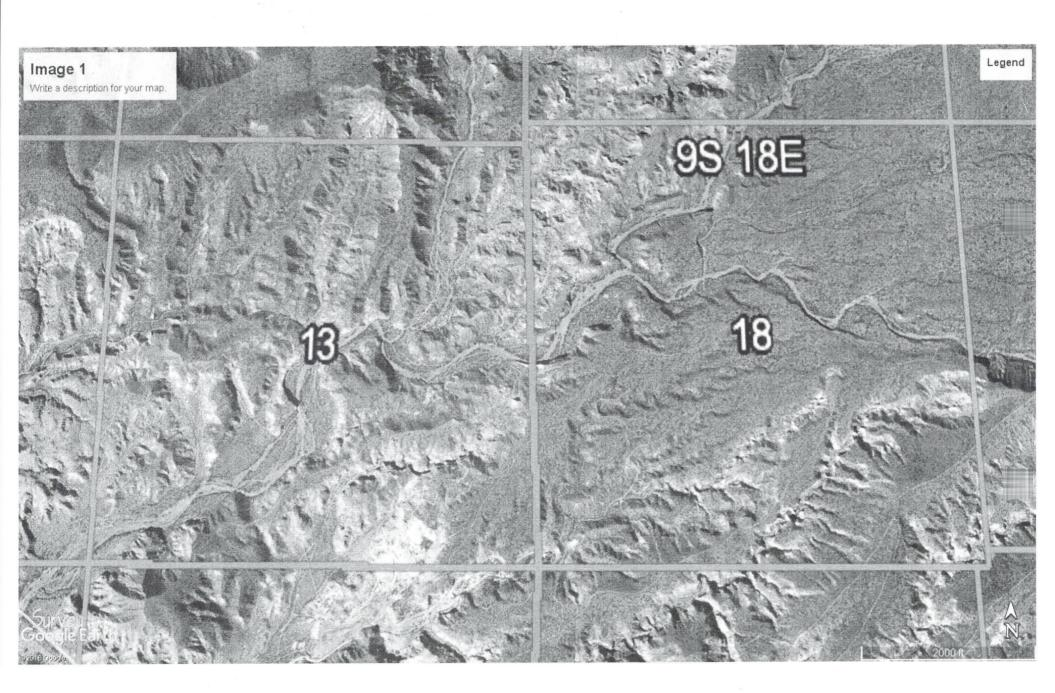
- LEGEND
- LOCATION MONUMENT 1.5"X1.5" POST WITH PLASTIC BOTTLE ATTACHED CONTAINING THE LOCATION NOTICE
- 1.5"X1.5" WOOD POST
- 1939 GLO BRASS CAP NW CORNER SECTION 29


CLAIM ACREAGE = 19.86+/- ACRES


LOCATOR PHOENIX CEMENT COMPANY P.O. BOX 428 CLARKDALE, ARIZONA 86324


SCALE: 1" = 1000' 1000 500

2000









# DEPARTMENT OF INTERIOR BUREAU OF LAND MANAGEMENT

**RUN DATE:** 

08/09/2017 Page 1 of 1

Input Parameters for Geographic Report with Land

System Id = CR

Admin State = AZ

Geo State =

**Casetype Begins With** 

Case Disp Txt = AUTHORIZED, CANCELLED, EXPIRED, PENDING, REJECTED, RELINQUISHED, WITHDRAWN

Mer Twp Rng =

Section =

Mtrs = 14 0090S 0170E 013, 14 0090S 0170E 024, 14 0090S 0170E 999, 14 0090S 0180E 017, 14 0090S 0180E 018, 14 0090S 0180E 019, 14 0090S 0180E 020, 14 0090S 0180E 029, 14 0090S 0180E 030, 14 0090S 0180E 999

Commodity =

Commodity Txt =

Pending Org =

Pend Org Decode =

**Total Rows Returned:** 

18

**RUN TIME: 11:22 AM** 

Adm State: AZ

#### **UNITED STATES DEPARTMENT OF INTERIOR BUREAU OF LAND MANAGEMENT GEOGRAPHIC REPORT WITH LAND Sorted by Serial Number**

**RUN DATE:** 

08/09/2017

Page 1 of 3

**Serial Number:** 

AZA 019149

**Total Case Acres:** 

1.000

STATE STATE	<u>Casetype</u>	Case Disp
-------------	-----------------	-----------

14 0090S 0170E

Sur Typ Sur Num Suff Sect

Subdivision

**Act Pend** 

282201

**AUTHORIZED** 

024 MNR

1 SWSWNWNW;

**Serial Number:** 

AZA 019149

**Total Case Acres:** 

1.000

<u>Casetype</u>	Case Disp	

14 0090S 0180E Sect Sur Typ Sur Num Suff **Subdivision** 

**Act Pend** 

282201

**AUTHORIZED** 

020 LOTS 029

030

ALIQ

5; NWSW:

LOTS

4.5:

S2NWNW,NESWNW,W2SENW;

MNR MNR SWNWSE, SENESE:

Serial Number:

221006

AZA 020347BF

**Total Case Acres:** 

70,956,170

14 0090S 0180E Sect Sur Typ Sur Num Suff 017 **ALIQ** 

020 **ALIQ**  E2,NW; N2SE;

> SE: 1,2,7,8;

Subdivision

6,7;

LOTS 029 ALIQ LOTS

**Serial Number:** 

AZA 021891

**Total Case Acres:** 

33.000

Case Disp Casetype

00908 14 0180E

Sect

Sur Typ Sur Num Suff

Subdivision

S2SESW,S2SE;

**Act Pend** 

Act Pend

281007

**AUTHORIZED** 

**AUTHORIZED** 

020 **ALIQ** ALIQ

1

SENESE;

029 ALIQ N2NENW, W2NW, NWSW;

RUN TIME: 11:22 AM

Adm State: AZ

UNITED STATES DEPARTMENT OF INTERIOR **BUREAU OF LAND MANAGEMENT** GEOGRAPHIC REPORT WITH LAND Sorted by Serial Number

**RUN DATE:** 

08/09/2017

Page 2 of 3

Serial Number:

AZA 032136

**Total Case Acres:** 

1.000

Casetype Case Disp 14 0090S

0180E

Sect Sur Typ Sur Num Suff

Subdivision

**Act Pend** 

293200

**EXPIRED** 

030 ALIQ NE;

Serial Number:

AZA 034500

**Total Case Acres:** 

2.200

14 0090S 0180E Sect

Sur Typ Sur Num Suff

Subdivision

**Act Pend** 

Casetype 285003

Case Disp PENDING

030 **ALIQ** 

LOTS

SENW: 1,2;

Υ Y

Serial Number:

AZAR 0032556

14

14

**Total Case Acres:** 

281.244

Casetype

Case Disp

0090S 0170E Sect Sur Typ Sur Num Suff

Subdivision

**Act Pend** 

Act Pend

285003

**EXPIRED** 

013 **ALIQ** 024 **ALIQ**  N2,SESW,N2SE; NENW;

Y Υ

Y

Y

Υ

Serial Number:

AZAR 0032556

**Total Case Acres:** 

281.244

Casetype 285003

Case Disp

**EXPIRED** 

0090S 0180E

Sect

018

019

029

030

Sur Typ Sur Num Suff LOTS

2-7; 1,3,4,5,8,9,11-14;

NWSW,E2SW;

Subdivision

ALIQ LOTS **ALIQ** 

LOTS

LOTS

4.5:

E2NE,NWNE,NENW,NESE; 1;

Y Y

Serial Number:

AZPHX 0086636

Total Case Acres:

147.510

Casetype Case Disp 14 0090S

0170E

Sect

Sur Typ Sur Num

Subdivision

**Act Pend** 

284200

**AUTHORIZED** 

024 **ALIQ**  N2SW;

Suff

**RUN TIME: 11:22 AM** 

Adm State: AZ

UNITED STATES DEPARTMENT OF INTERIOR
BUREAU OF LAND MANAGEMENT
GEOGRAPHIC REPORT WITH LAND
Sorted by Serial Number

**RUN DATE:** 

08/09/2017

Page 3 of 3

MNR

1

SWSWNW,NENESW,W2SWSE;

Serial Number:

**AZPHX 0086636** 

**Total Case Acres:** 

147.510

<u>Casetype</u>	Case Disp	14	00908	0180E	<u>Sect</u>	Sur Typ Sur Num Suff	<u>Subdivision</u>	Act Pend
284200	AUTHORIZED				030	ALIQ	SWNW,N2SW;	•

#### TOWNSHIP 9 SOUTH RANGE 17 EAST OF THE GILA AND SALT RIVER MERIDIAN, ARIZONA

PINAL COUNTY

				tog.		
4 39.28	3 39.72   2 40.01   1 40.31	4 40.48   3 40.50   2 40.52   1 40.54	4 40.52 3 40.45 2 40.38 1 40.31	40.27   3 40.28   2 40.30   1 40.31 1072937 0/C AN MIN	4 40.36   3 40.38   2 40.41   1 40.43	4 40.41 3 40.29 2 40.18 11 40.06
L				D/C All Min		
5 39.86				1		
6 39.76	6	5	1133528 D/C 94364 4 278	3	2	1
			[	979034 D/C		
7 39.67				<del>" -</del>		(Nn Only) 02-87-0038
			17 D/C 251		SG 2/14/1912	1111089 D/C Al Min
1 39.62				<u> </u>		
2 39.63			101	\		
				810		
3 39.63	7	8	9 9	10-	11	12
				tl I		
4 39.64				∜		
			1421 D/C 100	363 914391 DX	02-85-0040 D/C	
1 39,65						13 45 6 78
2 39.67				OUV ORES N		1' 1/01' 1/21 34 1 1
				PHX 086636		9 10 11 12 17 14 16
3 39.69	18	17	16	15 676	14 (Win Gray) 02-87-0038	
			<b>)</b>	538561 0/C	02-87-0038 1115334 0/C Al Lin	17 18 19 20 21 22 24
4 39,71	(Min Only) 02-87-0030			. b/c	Dyc Al Lin	
# 49 0/C	1112869 0/C AN Min		SG 2/14/1912	505235 0/t 624	1081891 D/C	25 26 27 30 31 32
			3.37.7			33 35 36 37 38 39 40
2 39.77						Notes de la constitución de la c
						41 49-43 44
3 39.80	19	20	21	22 0/2	23 291	24 26
						859014 0/C
4 39.83			(Min Int Only) 02-83-0045 0/C OC		(Win Int Only) 02-83-0045 0/C OG	
1 39.52			1112869 0/C AS Min		1108729 0/C AN Nin 529	
39.02						
2 59.79						0/2
١,						
3 39.75	30	29	28	27	26	557 467 25
L,				,	1	
4 39.72					(Nin Int Only) 02-83-0045 0/C OG	(Win Int Only) 02-83-0045 0/C OG
1 39.62					D/C OG 1114442 D/C AN Win	0/C 0C 1115334 0/C AN Nin 404
39.62						
2 39.47		1				]
	•				] [	,
3 39.31	31	32	. 33	34	35	36
	,		,		Ī	
4 39.16	02-85-0019	ł	(Win Int Only) 02-83-0045 0/C OG		(Uh hi Ony) (Uh hi Ony) U2-85-0045 U2-85-0045 0/C OC U/C OC	
l	1108729 0/C AN Win	56 2/14/1912	0/C 0G 1100729 0/C All No		0/C 0G 0/C 0G 1109039 1114102 0/C AN Win 0/C AN Win	SG 2/14/1912
			D/ S All Min	1	D/C AV Win D/C AV Win	30 2/14/1912

STATUS OF PUBLIC DOMAIN LAND AND MINERAL TITLES

				TED TRACTS
RESURVEY				UL SURVEY
RACT NO	τ	R	SEC	SUBDIVISION
		Ι-	l	
			L	
		$\vdash$		
			<del> </del> -	
		_	<del></del>	

FOR ORDERS AFFECTING DISPOSAL OR USE OF
UNIDENTIFIED LANDS WITHDRAWN FOR CLASSIFICATION,
MINERALS, WATER AND/OR OTHER PUBLIC PURPOSES,
REFER TO INDEX OF MISCELLANEOUS DOCUMENTS.
REPER TO MIDEX OF WISCELEAREDOS DOCUMENTS.
<del></del>

CURRENT TO NW GSR Mer
6-24-2014 ACAD T 9 S
R 17 E

											1(	JAI	NIA	SП	IP 09 30	UIT KANGE I	ENSI	FIRE GILA & SALI I			RIZUNA
										SU	BDI	VISI	ION	OR			Acres	Kind of Entry or Purpose	Serial Number or Order Number		Remarks
SECs		NE 1	/4		NW 1	4	Τ	SW	1/4				1/4		Lots	Other Description					
<u></u>	NE	NW S	W SE	NE	NW SI	V S	NE	NW	SW	SE	NE	NW	SW	SE	For orders affecting	ng disposal or use of unidentified l	ands withdrawn for o	assification, minerals, water, and/or other	public purposes, and Inc	lian treaties, ret	er to Index to Miscellaneous Documents
			<u> </u>	Ш					L	<u> </u>		_	L			ALL SECS 16 AND 36;		TERRITORIAL RESERVATION	ACT OF CONGRESS	2/24/1863	EXTENDS AND CONTINUES IN FORCE ACTS OF 9/9/1850 AND 7/22/1854;
14	Ш			Ш			_	X	-	-	L		L				160.00	тс	T-48	11/22/1878	CANC 12/18/1883;
10							X	X	Х	Х	L						160.00	тс	T-61	6/26/1880	CANC 7/23/1883;
4		x >	Κ	х		X		L				х	X	х			279.60	DLE	F-189	6/26/1880	CANC 8/16/1880;
9	Х		X			1			L		Х			Х			160.00	тс	T-140	3/23/1885	CANC 8/19/1885;
15																ALL;	640.00	DLE .	T-373	3/24/1885	CANC 3/30/1888;
9		)	<u> </u>			Х						х	х				160.00	HE	T-681	11/11/1886	CANC 9/24/1891;
4											Х	х	х	х			160.00	PATENT/CE	251	6/13/1888	
15		1,-	Ι	х	ХХ	X											160.00	HE	T-1118	9/12/1888	REL 7/8/1897;
14					Х	Х											80.00	тс	T-808	1/26/1889	CANC 3/28/1896;
25	П		Х								Х	Х		Х			160.00	PATENT/CE	404	5/21/1889	
4	П	)	(	П		1			Π			Π					40.00	PATENT/CE	278	5/21/1889	
4	П					X						Π	Γ		2,3		120.83	PATENT / MILITARY	94364	6/17/1889	
23	П			х	хх	X											160.00	PATENT/CE	425	7/15/1890	
14							x	х	х	х							160.00	PATENT/HE	314	1/13/1891	
23	х	x x	( X			Τ											160.00	PATENT/HE	294	1/13/1891	
9		1									Х	1.1		х			80.00	PATENT/HE	100	2/19/1891	
9		x		П				Γ									40.00	PATENT/HE	101	11/9/1891	8S 17E;
10			<b>—</b>	П			Х	х	Х	Х							160.00	PATENT/HE	363	1/11/1892	
23							П	Г			Х	х	Х	х			160.00	PATENT/CE	. 529	1/11/1892	
22	Х	ΧХ	( x	П			Π		Π								160.00	PATENT/CE	817	1/11/1892	
25	П	x x		х		Х		Π									160.00	PATENT/HE	461	4/29/1892	
24	$\Box$							x	х												
25				П	x x												160.00	PATENT/HE	531	12/20/1892	
9	х		x	П		1	T										80.00	PATENT / CURATIVE HE	99	9/28/1893	
15	$\Box$			П		10					Х	х	х	х			160.00	PATENT/HE	624	3/12/1894	
9	$\sqcap$	. x	1				Π							П			40.00	HE	T-2237	9/28/1894	REL 7/27/1897;
15	х	x x	( x	$\Box$						П							160.00	PATENT/HE	676	5/22/1895	
14	$\Box$		1	П	X	T	Π					1		П			40.00	PATENT/CE	571	5/7/1897	
3	$\sqcap$		1	$\Box$		1			Х	П				П					·		·
		- 1	•	' '	'	•	1	•	•		1	, ,				,			•	•	•

											SUE					. 00 00	,0111 111102 1.	Acres	Kind of Entry or Purpose	Serial Number or Order Number		v .
SECs	1	NE 1	1/4	T	NW	1/4			SW	1/4			SE 1	1/4		Lots	Other Description					
	NE	NW S	SW SE	NE	NW	SW	SE	NE	WI	SW	SE	NE	NW !	SW	SE	For orders affecti	ng disposal or use of unidentified.	ands withdrawn for c	lassification, minerals, water, and/or other	r public purposes, and Ind	ian treaties, ref	er to Index to Miscellaneous Documents
10	П				Х	Х	X											160.00	PATENT / HE	810	11/5/1897	2 2 2 2 2 2 2 2 2 2 2 2 2 2 2 2 2 2 2 2
24								-			Х			Х	Х						- '	
25	Х		1 3															160.00	PATENT / HE	809	11/5/1897	
15							187	X			260	$\exists$	-117	$\neg$				40.00	HE	T-3513	1/4/1901	CANC 6/5/1908;
15	П			X	Х		X					$\exists$						120.00	PATENT/CE	645	12/12/1901	
4	П																					
9	$\Box$	Ower, C					e de la composition della comp		2			$\exists$	* 111									
15	$\Box$						100%	-			P.				12.2							-
16																						
22			100																			*
23	П	1200													-100			4	4			-
24		to be					1		14711	alter fac	-115		-		Apr.							
25																			,	7 7 7	.O	•
26	П					Г											M&B SUBDIV UNDEF;		RW RR	PHX-086616	10/16/1902	8S 16E; REL 10/10/1904; REF PHX-086636, 10/10/1904; TERM AND CASE - CLOSED 2/5/1999;
3	$\forall$					$\vdash$						$\neg$										
4	$\Box$				1000	Т			31.			167	-11					-				
10	$\Box$	100	,		-RA						496				100							2 9
14	Н																					
15	$\forall$					$\vdash$						$\Box$					**					
23	$\Box$					T					312											
24	$\Box$	-	-																			
25	$\Box$	1000 E							100		3						M&B SUBDIV UNDEF;		RW RR	PHX-086636	10/10/1904	PERPETUAL; 8S 17E;
9			X				X						Х	Х				160.00	PATENT / HE	1421	1/30/1906	
4	$\forall$	1101						Х	Х	Х	Х	-	9H					160.00	PATENT / HE	17	6/30/1906	
6	$\sqcap$																ALL SECS 2, 16, 32, 36;		STATE GRANT	ACT OF CONGRESS	6/20/1910	TITLE TO STATE FIXED BY PROC 2/14/1912; SUBJECT TO PRIOR RIGHTS;
3							SAL.						04 H								-	
4	$\Box$	100																				
10	$\Box$		-											$\neg$								
14	$\Box$				110																	

Last revised: 6/26/2014

										SUE							Acres	Kind of Entry or Purpose	Serial Number or Order Number	I	
SECs	۱ ۱	E 1/4			W 1				1/4	1		SE			Lots	Other Description					
	NE N	W SW	/ SE	NE	W S	w s	E NE	NW	SW	SE	NE I	NW	SW	SE	For orders affecti	ng disposal or use of unidentified I	ands withdrawn for	dassification, minerals, water, and/or other	public purposes, and Inc	tian treaties, re	er to Index to Miscellaneous Documents
15	Ш	$\bot$		Ш		_	4	1_	Ш		4	4									
23	Ш	4				_	$\perp$	_	Ш		_	_		Ш							
24			1.3					_			_										
25	Ш			Ш		$\perp$	┸	上			$\dashv$		$\sqcup$			M&B SUBDIV UNDEF;		R/W RR	PHX-010880	2/23/1911	8S 17E; REL 7/23/1924;
24				Х	)	$\langle \cdot \rangle$	丄					х					160.00	HE	PHX-016489	1/30/1912	REL 8/14/1914;
24					)	( )	( x					х					160.00	HE	PHX-025594	8/14/1914	REL 6/22/1917;
15					)	(		х	х	х							160.00	PATENT / INDIAN RESERVATION X	505233	12/30/1915	15N 2W;
9	П			Х	х	T								-			80.00	HE	PHX-029872	3/27/1916	CANC 4/25/1922;
15							х	Π			Ţ						40.00	PATENT / CE	538561	7/17/1916	
3	П				· ,	₹ <u></u>	T	X		П	T										
4	П	Х	Х			T		T					$\neg$				160.00	HE	PHX-032858	2/12/1917	REL 12/17/1917;
4		$\top$		$\Box$		T		T	П		T	T	$\neg$		1	8S 17E;	40.3	HE	PHX-031663	2/16/1917	CANC 7/29/1919;
3	$\Box$	T		$\Box$	,	7		х					$\neg$	$\neg$		-					
4		x	X		十	1			П			7					160.00	HE	PHX-037226	12/7/1917	PART CANC; REL 10/11/1920;
6		1			$\top$		1		П		T	T			4-7		158.57				
7			T	T	T	1	1	T	П	H	T	7		$\neg$	1-4		158.52				
18	$\top$				$\top$		1	T			$\top$	7			1-4		158,72		49	1/24/1922	16S 21E;
24			Ħ		,	( x	: x	T	П		1	x					160.00	PATENT/DLE	859014	4/14/1922	
10	$\top$	1		$\dashv$		╈	1	Ħ	$\Box$	_	$\dashv$	$\mathbf{x}$	$\mathbf{x}$	$\dashv$			80.00	PATENT/HE	914391	8/20/1923	
3		$\top$	1	_	٦,		+	x	Н	1	十	7	寸								
4	$\top$	1	x		1	T	T	Ħ	$\Box$	1	寸	1	寸				120.00	PATENT/HE	979034	5/12/1926	
					1	1	T						1			ALL SECS 2, 16, 32, 36;	15.5141	STATE GRANT	ACT OF CONGRESS	1/25/1927	EXTENDS ACT OF 6/20/1910 TO MINERAL LANDS; SUBJECT TO PRIOR RIGHTS;
24	x z	ιx	X	$\dashv$		T	1	П	П		x	1	$\neg$			9S 18E;	200.00	PERMIT / POTASSIUM	PHX-061617	2/6/1928	CANC 12/10/1936;
3	-	( x	_	x	x T	<b>1</b> x	x			х	$\mathbf{x}^{\dagger}$	x	x	x			480.85				-
4	x	1	T		1	$\top$	1	$\Box$	П	-	$\dashv$	$\top$		1			40.31			<u> </u>	
10	x :	( x	x	х	$\top$	T	1	$\Box$	$  \neg  $		Х	7	7	х			280.00				
11		1		x	x x	t x	x		$  \cdot  $	х	+	7	1		-		240.00				
14	1	( x	-	_	x	X	+		$\vdash$	-	$\frac{1}{x}$	x	x	x			360.00				
23	+	+		$\dashv$	+	+	x			x	$\top$	$\dashv$	$\dashv$	$\dashv$			80.00				
1 20	ı	1	1 1	. 1	ı	ı	1.	1 1	ı I		1	- 1	1	ı			1	I	1	ı	'

											CH			ONO				Acres	Kind of Entry or Purpose	Serial Number or Order Number		
SEC	;	NE	1/4	1	N	W 1/4	4		SW	1/4				1/4		Lots	Other Description	Acies	Kind of Entry of 1 dipose	Oraci Italiasai	,	TO THE TOTAL PROPERTY OF THE TOTAL PROPERTY
	ÑĒ	NW	sw [	SE	VE N	W SW	/ SE	NE	NW	SW	SE	NE	NW	SW	SE	For orders affecting	ng disposal or use of unidentified I	ands withdrawn for o	lassification, minerals, water, and/or other	public purposes, and Inc	ian treaties, re	er to Index to Miscellaneous Documents
24					7;	K	1											40.00				
25	П		$\neg$	T			1	x	Х	Х	Х			х				200.00				
26	х	х	х	х	х		T					Х	Х	Х	х		8S 17E;	360.00	PERMIT/OG	PHX-063875	1/28/1929	CANC 12/6/1929;
4	$\Box$		$\neg \Gamma$				П									1	8S 17E;	40.31	HE	PHX-067679	2/25/1930	REL 1/22/1932;
3				$\Box$		Т										2-4	8S 17E;	120.85	ASRHE	PHX-067694	6/8/1931	REL 1/22/1932;
3			$\top$		T		120						L			2-4		120.85				
4				T												1		40.31	PATENT/SRHE	1072937	10/31/1934	8S 17E;
14			Ī				1			-				Х	Х			- 80.00	PATENT/HE	1081891	3/16/1936	
23			Ī				71.0	х	Х	Х	Х				4			160.00				
27					T		1.5						1				ALL;	640.00				
28		ř.					1						14				ALL;	640.00				
29				-	T	T				Г		Г					ALL;	. 640.00				
30				7			: .										ALL;	639.08		<u> </u>		
31					7									Γ			ALL;	637.56				
33				$\neg$								Γ	- 1	Τ	Γ		ALL;	640.00				
34	П			丁		T				Г				Γ			ALL;	640.00	PATENT/SX	1108729	6/29/1940	8S 29E;
35			$\neg \vdash$		x :	хx	X	х	Х	х	Х	Г		Τ				320.00	PATENT / SX	1109038	8/16/1940	OTHER TPS: 12S 17E, 15S 19E, 17S 13E, 18S 13E, 19S 21E;
1																	ALL;	. 640.94	PATENT / SX	1111089	4/23/1941	8S 17E;
5			$\neg$		ŀ			П					- - -				ALL;	642.04				
6	$\top$	П	х	x			X	х			Х	х	х	Ϊx	Х	1-3		480.04			· .	
7	х	х	х	х	х	T	Х	х			Х	Х	х	X	Х			480.00				
8					7			П			Π						ALL;	640.00				
9			$\top$		x :	х х		х	Х	х	Х			Π	Γ			280.00				
17	1			$\top$		7					1	Γ			Τ		ALL;	640.00				
18	х	х	х	х	x	11	Х	х			Х	х	х	X	х			480.00				
19	$\sqcap$	П	$\top$	$\exists$				П						T	Τ		ALL; ·	639.14				
20	$\prod$	П	1	1		T								Γ	T		ALL;	640.00				
21		П	7	1	$\top$		j.	П			Γ	Г	100				ALL;	640.00				
22				1	x :	x x	Х	х	х	х	Х	х	х	х	Х			480.00	PATENT / SX	1112869	1/19/1942	8S 10E;
26	х	х	x	x	7	T		П				х	1	+	x			320.00				

# Page 5 TOWNSHIP 09 SOUTH RANGE 17 FAST OF THE GILA & SALT RIVER MERIDIAN, ARIZONA Lastrevised: 6/26/2014

												U	AIA	<u> 211</u>	IL OR 20	JUIN KANGE I/	EASI U	FIHE GILA & SALI F			RIZUNA
										SI	HBL	oivis	SION	OR			Acres	Kind of Entry or Purpose	Serial Number or Order Number		Remarks
SECs		NE 1/	4		NW	1/4	T	S	W 1/		T		E 1/4		Lots	Other Description	710100				
1	NE	NW SI	N SE	NE	NW	SW	SE	NE N	W SV	V SE	N	E NV	V SW	SE	For orders affecti	ng disposal or use of unidentified la	ands withdrawn for o	lassification, minerals, water, and/or other p	public purposes, and Inc	lian treaties, ref	er to Index to Miscellaneous Documents
35	х	χХ	( x	Τ	2					Т	Х	×	Х	Х			320.00	PATENT/SX	1114102	6/4/1942	10S 17E;
26				Х	X	х	Х	x >	ΧX	×							320.00	PATENT/SX	1114442	8/26/1942	10N 6W;
14	х	х	( x	Х	х		х				X	X					360.00				
25								x >	×Χ	×			х				200.00	PATENT/SX	1115334	11/18/1942	9S 12E;
4						х									4		80.52	PATENT / PX	1133528	12/21/1951	8S 17E;
3			1					х		х			7.								
10				х										Х		8S 18E;		RW TRANSMISSION LINE	AR-05483	4/22/1954	TO TERM 4/21/2004; CASE CLOSED 9/22/2005;
3		Х	X						T		Х										
11		хх	Х	х					$oldsymbol{ol}}}}}}}}}}}}}}$	$oldsymbol{\mathbb{L}}$	X			Х							
12									X	x x	L		1			·					
13		хх	Х	Х									L			16S 25E;		R/W TRANSMISSION LINE AND ROAD	AR-032556	7/30/1963	TO TERM 7/29/2013; AMENDED 4/14/2003;
3		X	X				х	х		х	x	: x	X	x	1						
10	X	x x	×	х					$\perp$	$\perp$	X	:		X							
11								┸		$\perp$	L					ALL;					
12									$\perp$	丄		L				ALL;					
13																ALL;					
24	X	х	×	x	x						X					9S 6E;		O PROPOSED CL FOR MULTIPLE USE MANAGEMENT	A-2152	!	SEGREGATES THE PUBLIC LANDS FROM APPROPRIATION UNDER AGRICULTURAL LAND LAWS, PS, PUB IN FR 6/20/1968; O CL 12/13/1968; PUB IN FR 12/19/1968; CL TERM 10/7/1981;
24											х						40.00	PATENT/ME	02-71-0064	3/22/1971	(A-4487); NOT OPEN TO MINERAL ENTRY;
11									I.		Ι	L	Γ			ALL;					
12			T					. [								ALL;				·	
- 13																ALL;					
17			1.					Т	Т			Т				ALL;	2560.00	LEASE / OG	A-10728	4/13/1978	EFF 5/1/1978; TERM 5/2/1983; OG SIM SEP 1983;
20			T									-				ALL;		_			
21																ALL;					
26																ALL;					
27							$oldsymbol{\mathbb{I}}$									ALL;	2560.00	LEASE / OG	A-10729	4/13/1978	EFF 5/1/1978; TERM 5/2/1983; OG SIM SEP 1983;
28		$oxed{oxed}$														ALL;					
29																ALL;					

Γ	Τ-											_	1,		# 1 V	131	111	00 00	OIII IOMOL 11	27.51 0	FILL GILA & SALT	Serial Number or		
SECO												SU	BDI				!			Acres	Kind of Entry or Purpose	Order Number	Action Date	Remarks
SECs	1		1/4			NW 1				SW '					E 1/4			Lots	Other Description					
	NE	NW	SW	SE	NE	NW S	W S	Ε	NE N	W S	SW	SE	NE	NV	V SV	N S	E F	For orders affecting	ř	ands withdrawn for o	lassification, minerals, water, and/or other	public purposes, and In-	dian treaties, ret I	er to Index to Miscellaneous Documents
34	Ш		Ш		_		_ _	4	4	_	_		L	╽	1	_	1		ALL;			ļ		
35	Ш		Ц						$\perp$				L	L	$\perp$				ALL;	2560.00	LEASE / OG	A-10730	4/13/1978	EFF 5/1/1978; TERM 5/2/1983; OG SIM SEP 1983;
14	х	Х	х	х	х	х	1	x				٠,	х	X										
18	х	Х	х	х	х		];	x	x			Х	х	X	: <u> </u> x		(							
19	х	X	х	χ	Х		];	x	Х			Х	х	х	: x		(	1-4		1480.00	LEASE / OG	A-12474	7/25/1980	EFF 8/1/1980; TERM 8/1/1984; OG SIM FEB 1985; CASE CLOSED 5/1/1985;
1		100	X.	Х			x	x	Х	х	х	Х	х	X	: x	( )	(	1-4						
. 3		e de la companya de l																2-4				<u> </u>		
4		\$1		100								-						1						
23	П		П						Х	х	х	X		ľ										·
25	П		П	şî.					Х	Х	Х	χ			X					1162.12	LEASE / OG	A-12331	3/23/1981	EFF 4/1/1981; TERM 4/1/1985; OG SIM AUG 1985; CASE CLOSED 11/1/1985;
30	х	Х	х	Х	х			x	x			Χ	х	Х	: x	( )	(	1-4						
31	х	X	x	X	х			x	х			X	х	X	X		(	1-4						:
33	П	44	П				T	T	T					-		T			ALL,	1916.64	LEASE / OG	A-12332	3/23/1981	EFF 4/1/1981; TERM 4/1/1985; OG SIM OCT 1985; CASE CLOSED 1/1/1986;
5			х	Х			x :	x	х	х	х	Х	х	x	X	( )	(	1-4						
6	П		х	Х			1	x	Х		$\neg$	Х	х	X	: x	( )	<	1-3						
7	x	X	x	Х	х	T	1	x	х			Х	х	x	: x	( )								
8	П		П	13.7		丁		1			┨		Г		1		-		ALL;	2242.08	LEASE / OG	A-12475	4/7/1981	EFF 5/1/1981; TERM 5/1/1984; OG SIM OCT 1984; CASE CLOSED 1/2/1985;
3	П		x	Х			1	x	х	T		Х	x	Tx	X	( )	(	1						-
9	$\Box$		П		х	x	x	T	Х	х	х	х	Γ	T	1	1	T							
10	х	Х	x	Х	x	十	T	T	丁		╗		Х		T	7	7					:		
22	П		П		х	х	x	x	Х	x	х	х	х	x	x x	,	<del>(</del>							
24	x	Х	x			-	$\dagger$	1		1	$\neg$			†	╁	$\top$	T			1680.31	LEASE / OG	A-14630	5/29/1981	EFF 6/1/1981; TERM 6/1/1984; OG SIM OCT 1984; CASE CLOSED 1/2/1989
8	П		-	х	$\exists$	T		$\top$	х	x	х	Х	x	T <sub>x</sub>	X	( )	7							
9	П		П		x	х	x	_	х	_	$\rightarrow$		Г		T	1	T	<del></del>						
17	H			- 7	T	$\top$		十	7	1	7		Г	$\dagger$		+	T		ALL;					
19	$ _{x} $	х	х	х	х		1;	<del>,</del> †	x	寸	7	Х	х	X	:   x	1	7	1-4						
20	$  \cdot  $	-			┪	$\top$	+	$\top$	7	1	$\dashv$		Г	T	1	$\dagger$	1		ALL;	1		·		·
21	$\vdash$		$  \cdot  $		┪	$\dashv$		+	$\top$	T	7	_	T	†	T	$\dagger$			ALL;			`		
22	$\vdash \vdash$	_	$\vdash$		х	x	x   ;	$\mathbf{x}^{\dagger}$	x	x	$\frac{1}{x}$	Х	x	T <sub>x</sub>	x	( )								
23	$\vdash \vdash$	- 4	$\vdash$	$\dashv$			Ť	<del>-</del>	$\dashv$	-	X	х	<del>                                     </del>	+	T	$\dagger$	+		·					
1 -3	ı I		ıl		1	1	I	1	``	., 1	^ [	1 ^	١,	ı	.1	ı	1		1	1	ı	ı		

	1											1	U	7 I A	וטו	111	00 30	OTH KANGE 17	LASI U	T THE GILA & SALT			
											SI	JBD	IVIS	ION	IOR				Acres	Kind of Entry or Purpose	Serial Number or Order Number	Action Date	Remarks
SECs		NE 1	1/4	T	N	W 1/	4	Г	SV	<i>i 1/4</i>		Ī		E 1/4			Lots	Other Description			1		
	NE	NW :	SW S	ΕN	E N	N SV	/ SE	NE	NW	SW	SE	NE	ΝV	V SW	V SE	For c	orders affectir	ng disposal or use of unidentified l	ands withdrawn for	dassification, minerals, water, and/or other	public purposes, and Inc	lian treaties, ref	er to Index to Miscellaneous Documents
25								x	Х	х	Х			Х									<u> </u>
26															-			ALL;					·
27																		ALL;					
28						$\mathbb{T}$						L						ALL;					
29														Γ				ALL;					
30	x	х	хх	ر ز	<	7	x	X			х	х	Х	X	X		1-4						
31	х	х	хх	7	κ		X	х	Ī	Г	x		Τ	Τ	Т		1-4						
33				T	7		T	Τ		Π	Τ	Τ	Τ	Τ	Τ			ALL;					
34				T	T					Π				T				ALL;					
35	П	T		T									Τ	T				ALL;	9675.78	PATENT/CMI	02-83-0045	6/21/1983	OG RESERVED TO US; (A-18140); OTHER TPS: 9S 18E, 10S 17E;
10	П								Π	Г	Γ	Ī	Τ	Т	Τ			W2SESE;					
24	Ħ				T	T	Т		Π	П	Τ	Τ	1	Τ	1			SWSWNWNW;		R/W ROAD .	A-19149	4/10/1984	PERPETUAL; RS 2477; PART ADMIN JURIS TRFD OUT 4/17/1986;
31	П					Τ	T		Π			х	X	X	х				40.00	PATENT / CMI	02-85-0049	5/8/1985	(A-20269);
3	П		хх	7		Т	х	х	Π		Х	Х	Ţχ	x	X		1		400.31				
10	x	x	x x	7	<b>√</b>				Γ			Х			х				280.00				
11	П		$\top$			Т			Π		Π		T		1			ALL;	640.00				
12																		ALL;	640.00	NORA / SX	A-20347	9/20/1985	SEGREGATES THE LAND FROM THE MINING LAWS BUT NOT THE MINERAL LEASING LAWS; SEG TO TERM 9/19/1987;
10														Γ	х		-			FUP	A-21203	12/16/1985	TO TERM 12/16/1995; ADMIN JURIS TRFD TO AZ SLD 4/17/1986; EXPIRED AND CASE CLOSED 9/30/1992;
3	П		хх	7	Т	T	Х	Х	Π	Γ	Х	Х	х	X	X		1						
10	х	х	хх	( )	<			Г	Π		Π	Х	Τ	Π	X								
11				T		Т		Γ				Π	Т					ALL;					
12	П			T					Π		Γ	Т	T		T			ALL;		PATENT / SX	02-86-0040	4/17/1986	(A-20347-B);
1	П		хх	7	T	Х	х	Х	х	х	Х	Х	Х	х	х		1-4		640.94				
5			хх		T	Х	х	х	х	х	Х	х	Х	Х	Х		1-4		642.04				
6	П	$\top$	x x		T		Х	х	-		Х	х	х	Х	х		1-3		480.04				
7	х	х	x x		(		х	Х	Π		Х	х	х	х	х				480.00				
8	х	х		,	( )	X	X				L				L				240.00				
14	х	x	x x	( )	( )		Х		Π		1	Х	Х	Τ	1				360.00				
		٠,	'	1	1	•	•	•	•	•	•	•	•	•	•	1		•	•	•	-	-	•

050											S	UBI	DIVIS	SION	IOR			Acres	Kind of Entry or Purpose	Serial Number or Order Number		Remarks
SEC	S	NE	1/4			NW	1/4		S	W 1	/4		S	E 1/	4	Lots	Other Description					
	N	E NW	SW	SE	NE	NW	SW S	E N	E N	WS	WS	EN	IE N	W SI	V SE	For orders affect	ing disposal or use of unidentified I	ands withdrawn for	classification, minerals, water, and/or other	public purposes, and In	dian treaties, ref	er to Index to Miscellaneous Documents
18	>	X	Х	х	Х			x   ;	X		7	X	x >	( )	X			480.00	NORA/SX	A-21081		SEGREGATES THE LAND FROM THE PUBLIC LAND LAWS, INCLUDING THE MINING LAWS, BUT NOT THE MINERAL LEASING LAWS OR GEOTHERMAL STEAM ACT; SEG TO TERM 5/7/1988;
1			Х	Х			X :	x )	x )	X I	x ;	x :	x )	( )	Х	1-4		640.94				
5			Х	Х			X :	x >	x )	X I	x   ;	X :	x >	( )	X	1-4		642.04				
6	1		Х	Х				x >	X		)	x :	x )	( )	X	1-3		480.04				
7	>	x x	Х	Х	Х			x >	X		)	x	x >	()	X			480.00				
8	>	X			Х	Х	X Z	X										240.00				
14	>	X	Х	Х	Х	Х		x	80,500		1000		x )	(				360.00		12.		
18	>	X	Х	Х	х			x	x		)	x	x >	( )	X		LD TP: 3S 29E;		PATENT / SX	02-87-0038	7/30/1987	(A-21081);
13	T		П				8				100				1		ALL;					
24	>	X	Х	Х	Х	X											LD TP: 6S 16E;		NORA/SX	A-23098	12/7/1987	SEGREGATES THE LAND FROM THE MINING LAWS BUT NOT THE MINERAL LEASING LAWS; SEG TO TERM 12/6/1989;

### TOWNSHIP 9 SOUTH RANGE 18 EAST OF THE GILA AND SALT RIVER MERIDIAN, ARIZONA

SCALE in choins

STATUS OF PUBLIC DOMAIN LAND AND MINERAL TITLES

ESURVEY			ORIGINA	L SURVEY
RACT NO	Т	R	SEC	NOSTNICENS
			<del>├</del> ─├	
	$\dashv$		$\vdash$	
		_		
	-		$\vdash$	
	- 1			

FOR ORDERS AFFECTING DISPOSAL OR USE OF
UNIDENTIFIED LANDS WITHDRAWN FOR CLASSIFICATION,
UNIDENTIFIED LANDS WITHDRAWY FOR CLASSFICATION,
MINERALS, WATER AND/OR OTHER PUBLIC PURPOSES,
REFER TO INDEX OF MISCELLANEOUS DOCUMENTS.
<del></del>

32'35'56"N 110'26'54"W

WARNING STATEMENT
plot is the Burea's Record of Hills, and should be used as a graphic display of the Iomethy survey data. Recribered do not reflect title changes which may have been talled by fattered movements of rivers or other backs of water.

CURRENT TO NW GSR Mer
5-8-2017 ACAD T 9 S
R 18 E

Γ													***	0.	05 00	JOHN HOLL TO		FINE GILA & SALT	Serial Number or		
SECs											UB	DIVI			<del></del>	1 2 2	Acres	Kind of Entry or Purpose	Order Number	Action Date	Remarks
J.C.		IE 1/4			W 1/		1		1/4		L_		1/4		Lots	Other Description				<u> </u>	
	NE N	W SW	SE	NE	W S	V SE	_		_		-	NW	SW	SE	For orders affecti	ng disposal or use of unidentified la		classification, minerals, water, and/or other	<del>~~~~~~~~~~~~~~~~~~~~~~~~~~~~~~~~~~~~~</del>		er to Index to Miscellaneous Documents
30					┙	L	X	X	X	X	L		L		L		157.96	PATENT / CE	239	6/12/1885	
32								x	х	х							120.00	тс	308	5/27/1886	REL 9/20/1886;
32								X	х	Х							120.00	HE	T-657	9/20/1886	CANC 1/16/1896;
31												х	x	х			120.00	PATENT / CE	321	4/16/1890	10S 18E;
31				Х		X	х								1		159.03	PATENT / CE	324	4/16/1890	
29									х												
30					-								x	х							
31	Х																160.00	PATENT / CE	933	4/23/1892	
31	7	K X	Х								Х						160.00	PATENT / HE	566	3/27/1893	
30																					·
31																M&B SUBDIV UNDEF;		RW RR	PHX-086636	10/10/1904	PERPETUAL; 8S 17E;
31																M&B SUBDIV UNDEF;		RW RR	PHX-086642	11/5/1904	PERPETUAL; OTHER TPS: 10S 18E, 11S 18E; REF PHX-086619;
																ALL SECS 2, 16, 32, 36;		STATE GRANT	ACT OF CONGRESS	6/20/1910	TITLE TO STATE FIXED BY PROC 2/14/1912, SUBJECT TO PRIOR RIGHTS;
																ALL SECS 2, 16, 32, 36;		STATE GRANT	ACT OF CONGRESS	6/20/1910	TITLE TO STATE TO FIX ON APPROVAL OF SURVEY; SUBJECT TO PRIOR RIGHTS;
30																					
31																					
32						Γ				1.0						M&B SUBDIV UNDEF;		RW RR	PHX-010880	2/23/1911	8S 17E; REL 7/23/1924;
																ALL SECS 2, 16, 32, 36;		STATE GRANT	ACT OF CONGRESS	1/25/1927	EXTENDS ACT OF 6/20/1910 TO MINERAL LANDS; SUBJECT TO PRIOR RIGHTS;
18									Х								40.00				
19				х	х	х	Х	х	Х	Х	х	Х	Х	х			480.00				
30	X 3			х	х											9S 17E;	160.00	PERMIT / POTASH	PHX-061617	2/6/1928	CANC 12/10/1936;
31										Х					2-4		157.17	PATENT / SX	1114102	6/4/1942	10S 17E;
1							x	Х	Х	х	x	х	х	х							

		•										BDI				<u> </u>	Acres	Kind of Entry or Purpose	Serial Number or Order Number		
SECs		NE 1		Т	NW				SW 1			S	E 1/	4	Lots	Other Description					
<u> </u>								NE I	WV S	w :	SE N	IE N	W S	W SE	For orders affecting	g disposal or use of unidentified la		lassification, minerals, water, and/or other p			er to Index to Miscellaneous Documents
12	x	Х	x x	X	Х	x	х										640.00	PATENT / SRHE	1125452	4/19/1949	
30				х			х								1, 2			RAW TRANSMISSION LINE	AR-016625	2/10/1958	TO TERM 2/9/2008; CASE CLOSED 2/13/2008;
18															2-5		<u> </u>				
19															4, 5, 8, 9, 11-14						
29			į					х	х		X	ľ									
30	х		×	: <u> </u> .									$\perp$			16S 25E;		R/W TRANSMISSION LINE	AR-032556	7/30/1963	TO TERM 7/29/2013;
																ALL TP DEFICIT;	38.96	IL BASE	324	1/15/1965	41N 2W:
1		-	х			Х	Х								1-4						
3																ALL;					
4																ALL;					
5																ALL,					
6																ALL; -					
7							<i>^</i> .									ALL;					
8						,										ALL;					
9													*			ALL;					
10	П		T	Τ												ALL;					
11				Τ												ALL;					
12					Τ			х	х	х	х	x .	x	x x							
13																ALL;					
14			f													ALL;		:			
15			1	T							T	T				ALL;					
17				T	Τ	П				1		T				ALL;					
18	П		T	T												ALL;					·
19				T	T			$\Box$								ALL;					

													11	JY	AIA	OI.	וור טט כ	OUTH KANGE 10	EASI	F THE GILA & SALT F			
	SUBDIVISION           NE 1/4         NW 1/4         SW 1/4         SE 1/4         Lots         Other Description													ועום	ISIO	N			Acres	Kind of Entry or Purpose	Serial Number or Order Number		Remarks
Cs	ř	VE 1/	14	T	N	W 1	14	Т	S	W	1/4						Lots	Other Description	1.0.00	,,,,,,,,,,,,,,,,,,,,,,,,,,,,,,,,,,,,,,,			· ·
	NE N	W S	w s	E	NE N	W S	N S	ΕI	VE N	W	SW	SE	NE	NW	SW	V SE	For orders aff	ecting disposal or use of unidentified l	ands withdrawn for	classification, minerals, water, and/or other p	public purposes, and Inc	dan treaties, refe	er to Index to Miscellaneous Documents
0				1						1								ALL;					
1	T						T	1		1								ALL;					
2	ľ			T	T	T	T	T	1					Π	Γ			ALL;					
3																		ALL;					
•																		ALL;					
; <u> </u>																		ALL;					
																		ALL;					
					$\perp$		1							L		L		ALL,					
									$\perp$									ALL;					
									x	X		Х		ļ	₩	х	1-8						
	x	x   >		X	× L		]:	<u> </u>	╧	╛			Х	Х	L	L	1, 2						
							_								L			ALL					
																		ALL;					
5														1				ALL, 9S 6E,		O PROPOSED CL FOR MULTIPLE USE MANAGEMENT	A-2152	6/13/1968	SEGREGATES THE PUBLIC LANDS FROM APPROPRIATION UNDER AGRICULTURAL LAND LAWS, PS; PUB IN FR 6/20/1968; O CL 12/13/1968 PUB IN FR 12/19/1968; CL TERM 10/7/1981;
		)	( x	x									_		_	X							
		<u> </u>	( )	x												х	1						
		_	(L)	_		,		-		x	_				_	х	<u></u>						
			$\perp$				ᆚ	$\perp$	_	_				_	_	X	1	-	2432.71	LEASE / OG	A-10762	4/14/1978	EFF 5/1/1978; REL 3/27/1986; NO OG SIM; CASE CLOSED 8/1/1986;
	X Z	X X	(   ×	X :	x L		]	<u> </u>	×_			Х	X	Х	Х	Х	1-4						
1	1	1	$\perp$	1	$\perp$	$\perp$	$\perp$	$\perp$	1	$\perp$	_			L	L			ALL;					
1	_		$\perp$	4	$\perp$	_	$\perp$	$\perp$	_	_					_	_	ļ	ALL;	1937.88	LEASE / OG	A-10763	4/14/1978	EFF 5/1/1978; REL 3/27/1986, NO OG SIM; CASE CLOSED 8/1/1986;
1	_	$\perp$		1		$\perp$			1	_				L	L	L		ALL;					
	<b>X</b>	x x	( x	x   :	x		;		x	-			Х	Х			1-7						

	_		_												ION		· · ·	-	Acres	Kind of Entry or Purpose	Serial Number or Order Number		Remarks
SECs	1	IE 1/	4	Т	ŃΝ	1 1/4			SW	1/4		1		E 1		Т	Lots	Other Description	Acies	Kind of Endy of 1 dipose	Order Hamber	Action But	·
	NE N	W SI	W SE	NE	NW	SW	SE	NE	NW	SW	SE	NE	E N	WS	w s	SE	For orders affecting	g disposal or use of unidentified la	inds withdrawn for c	lassification, minerals, water, and/or other p	oublic purposes, and Ind	ian treaties, ref	er to Index to Miscellaneous Documents
19								х			Х						1-14		1943.57	LEASE / OG	A-10764	4/14/1978	EFF 5/1/1978; REL 3/27/1986; IN PART OG SIM AUG 1986; CASE CLOSED 8/1/1986;
20	х	x. >	∢ x	х			X	х	٠.			Х	; ;	×			1-7				·		
21	х	x   >	∢ x	Х	х	Х	х	х	Х			X	( )	x	-		1-4						
23			4.									1	100	1		1		ALL;	1981.88	LEASE / OG	A-10765	4/14/1978	EFF 5/1/1978; REL 3/27/1986; IN PART OG SIM AUG 1986; CASE CLOSED 8/1/1986;
13				T	T			Г		Γ		T	T	1	T			ALL;					
14			-	Γ									Ι					ALL;					
15			.,	Π														ALL;					
22															Ì			ALL;	2560.00	LEASE / OG	A-10821	5/22/1978	EFF 6/1/1978; TEM 6/1/1983; OG SIM SEP 1983;
24							-											ALL;				. ,	
25																		ALL;					
26 .																		ALL;				<u>-</u> .	
27							1							4				ALL;	2560.00	LEASE / OG	A-10822	5/22/1978	EFF 6/1/1978; TERM 6/1/1983; OG SIM SEP 1983;
28	Х	x		х	Х			х	Х	X	Х	X	(   )	x	х	Х	1-4 .						
29								х	х	Ŀ	Х	X		×	х	X	1-8						
30	Х	x   )	k   x	X	ľ		х					×		×	١	1	1, 2			,			
31	Ī							Γ		Γ	X	T	T	T			2-4		1770.84	LEASE / OG	A-10823	5/22/1978	EFF 6/1/1978; TERM 6/1/1983; OG SIM SEP 1983;
33	-													7				ALL:					
34			1.	Т														ALL;					
35												Ι						ALL;	1920.00	LEASE / OG	A-10793	5/23/1978	EFF 6/1/1978; REL 3/27/1986; NO OG SIM; CASE CLOSED 8/2/1986;
1		,	x x			х	х	Х	Х	Х	Х	Х		x [	х	х	1-4						
10																		ALL;					
11				Γ														ALL;					
12				Τ		Π		Γ	Γ			1	12					ALL,	2519.28	LEASE / OG	A-10820	5/23/1978	EFF 6/1/1978; TERM 6/1/1983; OG SIM SEP 1983;

			IE 1/4 NW 1/4								s			SIO		<u></u>		Acres	Kind of Entry or Purpose	Serial Number or Order Number		
SECs	-	NE 1/	4		NW	1/4			SW	1/4				1/4		Lots	Other Description					
	NE I	W S	W SE	NE	NW	SW	SE	NE	NW	SW	SE	ΝE	NW	SW	SE	For orders affection		ands withdrawn for o	classification, minerals, water, and/or other	public purposes, and Inc	ian treaties, ref	er to Index to Miscellaneous Documents
34													i				SESESE;		·		-	
35										Х	х						SENESW, S2N2SE, NESWSE, NWSESE;		RW ROAD	A-17846	5/26/1982	PERPETUAL; FS;
31											Х	ı				2-4	9S 17E;	157.17	PATENT / MINERAL INTEREST	02-83-0045	6/21/1983	(A-18140); OG RESERVED TO US;
10															х		SESWSE;					
11		X.					Х		Х								SENENW, SESWNW, NWSWSW;					
15		х							Х								S2NENW, W2SENW, NWNESW;					
20																5-7						·
21							Х		х								NWNWNENE, E2NWNE, N2SWNE, NWNWNESW;					
29			T	T					х			$\neg$				4, 5						
30																	S2NWNW, NESWNW, W2SENW, SWNWSE, SENESE;		RW ROAD	A-19149	4/9/1984	PERPETUAL; RS 2477; AMENDED 4/11/1985;
20	$\Box$	Т	7													5						
29	T		1	T-				T	Х							4, 5						
30																	S2NWNW, NESWNW, W2SENW, SWNWSE, SENESE;		R/W ROAD AMENDED	A-19149	4/11/1985	PERPETUAL; RS 2477;
1		×	( x			х	х									1-4		279.21				
3		×	х			Х	Х	x	х	х	х	х	Х	Х	х	1-4		602.00				
4		×	X			х	х	х	х	х	х	х	х	Х	Х	1-4		602.48				
5	T	×	Х	T		х	х	х	х	Х	х	х	х	х	х	1-4		604.56				
6	1	Х	X	T			х	х			х	х	Х	х	Х	1-7		623.67				
7	Х	x x	х	х			Х	х			х	х	Х	Х	х	1-4		657.88				
8																	ALL;	640.00				
9			1														ALL:	640.00				
10																	ALL;	640.00				

# Page 6 TOWNSHIP 09 SOUTH RANGE 18 EAST OF THE GILA & SALT RIVER MERIDIAN, ARIZONA Last revised: 5/16/2017

Serial Number or Order Number Action Date Kind of Entry or Purpose Remarks SUBDIVISION SECs NE 1/4 NW 1/4 SW 1/4 SE 1/4 Lots Other Description 640.00 12 320.00 ALL; 640.00 13 ALL; 640.00 14 ALL; 15 640.00 xxxxx XX 480.00 17 XX 20 6, 7 171.90 x x x x x x x x XX 633.52 21 1-4 ALL; 640.00 22 23 ALL; 640.00 ALL; 640.00 24 25 ALL; 640.00 26 ALL; 640.00 ALL: 640.00 27 x x x x x x x 1-4 623.64 28 XXXX 29 1, 2, 7, 8 314.38 ALL: 640.00 33 ALL: 640.00 34 ALL: A-20347 SEGREGATES THE LANDS FROM THE MINING LAWS BUT NOT THE 35 640.00 NORA / SX MINERAL LEASING LAWS; SEG TO TERM 9/19/1987; PATENT 02-86-0040, XX S2SWNE, W2SESE; RW ROAD A-21412 12/4/1985 PERPETUAL; 6S 16E; 21 10 SESWSE; NWSWSW; 11 NWNESW;

		SUBDIVISION ACRO															10		03 00	OIII INAIIOL IO	LAUIU	THE OILA GOALT	Serial Number or		
_													s	UB	DIV	ISI	ON				Acres	Kind of Entry or Purpose	Order Number	Action Date	e Remarks
ECs		NE 1				NW					N 1					E 1			Lots	Other Description					
$\neg$	NE }	W :	SW	SE	NE	NW	SW	SE	NE	NV	V S	W	SE	NE	NV		_	_	For orders affecting	1	inds withdrawn for o	lassification, minerals, water, and/or other	public purposes, and Inc	ian treaties, ret I	fer to Index to Miscellaneous Documents
20				W.		Ç. S.				L		┙				1	×   :	X L		S2SESW, SENESE;					
21		х	х	S.			х	х		X										NWNENE;					
9						Х	Х			х										N2NENW;	33.00	RW ROAD	A-21891	3/21/1986	PERPPETUAL; FS;
2									L											NENESE;	<u>.</u>				
3			x	Х				14-	X		1	x	Х	_	Х						<del></del>				
2									L	L		$\perp$			L		1	1		SESESE;					
3	$\perp$		х	X				_	X	X	1	×			L					SENENE, NWNWSE;					
4	$\perp$											╽						$\perp$		W2NWNW;					
7	х	_	x							L	$\perp$	_	Х	Х	×			1		N2SWSE;					
3			х						Х	x		1			L	1		1		S2NENE, NWNWSE;					
4	$\bot$	╛	_		X	х			L	L	$\perp$	1			L	1		1			46.60	RW ROAD	A-21892	3/21/1986	PERPETUAL; FS;
0			$\perp$							L	1				L		$\perp$			SESESE;					
1	_		_						L	L	1	1		Х	1	4	<u>(</u>  )	× L		W2SWSW;					
2	$\perp$	$\perp$	$\perp$						X	<u> </u> x	1	4		Х	×	1	$\perp$								
١	ŀ				Х	Х			L						ļ.					NWNWNE;					
,	Х	х	х	X																	25.40	R/W ROAD	A-21893	3/21/1986	PERPETUAL; FS;
			х	X			Х		L							$\perp$			1-4						
			х	Х			х		_			_			L.,	Ш.			1-4						
			х	Х			X		_						_		_		1-4						
	1		х	_			х		1	-	1	_			_		_		1-4			,,			
_	$\perp$		х			. :		Х	x	L	1	_			١X	ㅗ	ㅗ		1-7						
	х	x	x	Х	х	200		x	х		┸	$\perp$	X	х	X	;	4	x L	1-4						
			$\perp$								1	┙			L	l	$\perp$	$\perp$		ALL;					
															1	1				ALL;				İ	

	SUBDIVISION NE 1/4 NW 1/4 SW 1/4 SE 1/4											SU	BD	IVIS	SIO	N			Acres	Kind of Entry or Purpose	Serial Number or Order Number		Remarks
ECs				T							4	T	- ;	SE	1/4		Lots	Other Description					
_	NE I	W S	W S	SE N	E N	N SW	SE	NE	NW	SW	/ SI	N	Εİ	NW	SW	SE	For orders affecti		ands withdrawn for	classification, minerals, water, and/or other	r public purposes, and Inc	ian treaties, ref	er to Index to Miscellaneous Documents
10																		ALL;					
11																		ALL;					
2								Х	Х	Х	. X	; [ ]	x	Х	Х	х							
3			T									T						ALL;					
4	$\Box$		T								T				•			ALL;					
5		T									Ī							ALL;					
7	Х	x	x .	x	x >	¢χ	X					,	x	Х	х	Х							
)												1	x	Х		Ľ.	6, 7						
1	х	х	<b>x</b> .	Х	x >	( x	Х	Х	Х			;	x	Х			1-4						
2			T								ŀ							ALL;					
3	$\neg$				T		T	Π		Γ	T	T				3.1		ALL;					
4	1		-				Τ	Π										ALL;					
5		T									Τ	Τ						ALL;					
6	$\Box$		T		-				Γ		Τ	T						ALL;					
7								Ī	Γ		T	T						ALL;					·
3	x	x			x ,	(		x	Х	Х	×	( )	x	Х	х	x	1-4						
}	7	1							Γ	T	T	7	x	χ	Х	х	1, 2, 7, 8						·
3		1					1	T	Γ	T	T	T				Г		ALL;					
4	Ť								T	T	T			:				ALL;					
5	T	1	1	T			Τ	Ī	Γ	T	T	T	1			Γ		ALL;		PATENT / SX	02-86-0040	4/17/1986	(A-20347-B);
1	1						T			T	T	7	x	Х		х			120.00	WD TO US	A-21969	3/16/1987	OTHER TP: 10S 18E;
1																		N2SE, SESE EXCEPT CONVEYED 100 FT WIDE RW;		O OPENING TO ENTRY	A-21969	3/27/1987	AT 9:00 AM ON 4/26/1987 THE LAND WILL BE OPEN TO ENTRY UNDER THE PUBLIC LAND LAWS, MINING LAWS AND MINERAL LEASING LAWS 10S 18E;
7		I	T					х	Х	Х	X	1	T	٠ <u> </u>									

											sı	UBD	IVIS	ION			Acres	Kind of Entry or Purpose	Serial Number or Order Number		Remarks
SEC		NE 1		Т		N 1/4		ı .	SW		- 1		SE 1		Lots	Other Description					
	NE	NW S	sw s	E N	E N	N SW	SE	NE	NW	SW	SE	NE I	NW S	SW SE	For orders affecti	ng disposal or use of unidentified la	ands withdrawn for o	classification, minerals, water, and/or other	public purposes, and Inc	ian treaties, ref	er to Index to Miscellaneous Documents
18	х	Х	x :	x   ;	x		х	х				х	х		1-7						
19	П		T			T		х			Х				1-14						
20	х	х	x 3	x ;	x	1	х	х	П			$\exists$			1-5						
29	П		T	1				х	х		х				3-6						
30	×	х	x ;	x	x		Х					х	х		1, 2	LD TP: 6S 16E;		NORA / SX	A-23098		SEGREGATES THE LANDS FROM THE MINING LAWS BUT NOT THE MINERAL LEASING LAWS; SEG TO TERM 12/6/1989;
31																S2SESE;	1.94	RW EASEMENT	AZA-35716	7/19/2011	PERPETUAL;